ceined by Coch: Appropriate District: 2	1 PM State of New Mexico	Form <i>C-303</i> of 1
Office District I – (575) 393-6161	Energy, Minerals and Natural Resources	Revised July 18, 2013
1625 N. French Dr., Hobbs, NM 88240		WELL API NO. 30-015-50181
<u>District II</u> – (575) 748-1283 811 S. First St., Artesia, NM 88210	OIL CONSERVATION DIVISION	MULTIPLE (SEE LIST)
District III - (505) 334-6178	1220 South St. Francis Dr.	5. Indicate Type of Lease
1000 Rio Brazos Rd., Aztec, NM 87410	Santa Fe, NM 87505	STATE FEE 6. State Oil & Gas Lease No.
<u>District IV</u> – (505) 476-3460 1220 S. St. Francis Dr., Santa Fe, NM	Santa 1 6, 1414 07505	6. State Oil & Gas Lease No.
87505	WORD AND DEDODING ON WITH A	
	TICES AND REPORTS ON WELLS DISALS TO DRILL OR TO DEEPEN OR PLUG BACK TO A	7. Lease Name or Unit Agreement Name MACALLAN 12 1 FED ST COM 23
	ICATION FOR PERMIT" (FORM C-101) FOR SUCH	CICADA UNIT
PROPOSALS.)	C WII COI	8 Well Number 1H
1. Type of Well: Oil Well X	Gas Well Other	9. OGRID Number
<ol><li>Name of Operator CHEVRON U</li></ol>	ISA INC	4323
3. Address of Operator	oon, ive.	10. Pool name or Wildcat WELCH; BONE SPRING
6301 DEAUVILLE BLVD, MIDLAN	ID TEXAS 79706	DELAWARE RIVER;BONE SPRING
4. Well Location	ID, IEAA3 73700	DELAWARE RIVER, DOINE SPRING
	feet from the NORTH line and	
Section 13	Township 26S Range 27E	NMPM County EDDY
Section 13	11. Elevation (Show whether DR, RKB, RT, GR.	, i
	3181'	, 616.1)
	Appropriate Box to Indicate Nature of Not	•
		SUBSEQUENT REPORT OF:
PERFORM REMEDIAL WORK	PLUG AND ABANDON   REMEDIAL \( \) CHANGE PLANS   COMMENCE	
TEMPORARILY ABANDON $igsqcup$	CHANGE PLANS COMMENCE MULTIPLE COMPL CASING/CEI	<del></del>
DOWNHOLE COMMINGLE	MOLTIFLE COMFL CASING/CEI	WEINT JOB
CLOSED-LOOP SYSTEM		
OTHER:	CICADA UNIT EXPANSION 🛛 OTHER:	
		s, and give pertinent dates, including estimated date
	ork). SEE RULE 19.15.7.14 NMAC. For Multiple	e Completions: Attach wellbore diagram of
proposed completion or re	-	
CHEVRON USA, INC. REQUESTS TH	HE EXPANSION OF THE CICADA UNIT TO ADD THE F	OLLOWING WELLS:
Chevron will allocate production of	of these wells via well test method as outlined in Ci	cada Unit Order No. is R-22488 Case No. 22873
30-015-50181 Bone Spring	MACALLAN 12 1 FED ST COM 23 1H HNN	И СТВ 12
30-015-50182 Bone Spring		И СТВ 10
30-015-50183 Bone Spring		И СТВ 10
80-015-53225 Bone Spring		// CTB 12
30-015-53224 Bone Spring		Λ CTB 12
30-015-53226 Bone Spring 30-015-53393 Bone Spring		Λ CTB 12
30-015-53393 Bone Spring 30-015-53599 Bone Spring		Л СТВ 12 Л СТВ 12
Doile Spring	BOTTALO TRACE II 14 TED 31 211 TIMB	N CTB 12
pud Date:	Rig Release Date:	
L		
hereby certify that the information	above is true and complete to the best of my know	rledge and belief.
IGNATURE Carol Add	TITLE CALLET DOGULATANTA	effoire Coordinator DATE 6/42/2022
IONATURE <u>(ANOU M</u> AL	ITTLE Sr. HSE REGUIATORY A	offairs Coordinator DATE 6/13/2023
Type or print name <u>Carol Adler</u>	E-mail address: _caroladler@	Ochevron.com PHONE: _(432) 687-7148
For State Use Only		\\\\\\\\\\\\\\\\\\\\\\\\\\\\\\\\\\\\\\
19. 19	. Mollure TITLE Petroleum Eng	ineer 06/13/2023
APPROVED BY:	. Mollure TITLE Petroleum Eng	DATE
Conditions of Approval (if any):		

<u>District I</u> 1625 N. French Dr., Hobbs, NM 88240

640

**DEFINING** 

Phone: (575) 393-6161 Fax: (575) 393-0720 <u>District II</u> 811 S. First St., Artesia, NM 88210 Phone: (575) 748-1283 Fax: (575) 748-9720

<u>District III</u> 1000 Rio Brazos Road, Aztec, NM 87410 Phone: (505) 334-6178 Fax: (505) 334-6170 District IV

1220 S. St. Francis Dr., Santa Fe, NM 87505 Phone: (505) 476-3460 Fax: (505) 476-3462

# State of New Mexico Energy, Minerals & Natural Resources Department OIL CONSERVATION DIVISION 1220 South St. Francis Dr. Santa Fe, NM 87505

Form C-102 Revised August 1, 2011 Submit one copy to appropriate District Office

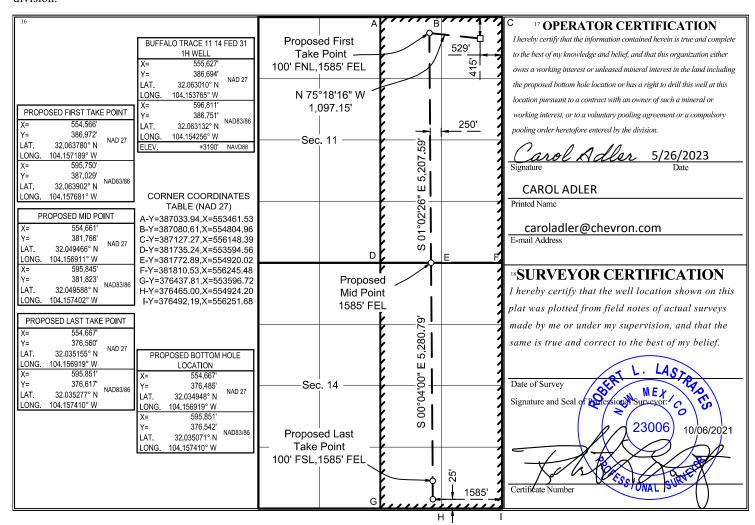
☐ AMENDED REPORT

#### WELL LOCATION AND ACREAGE DEDICATION PLAT

<sup>1</sup> API Number 30-015-53393		<sup>2</sup> Pool Code		
		16800	DELAWARE RIVER: BONE SI	PRING
<sup>4</sup> Property Code		<sup>5</sup> Pr	roperty Name	6 Well Number
333784		BUFFALO T	TRACE 11 14 FED 31	1H
<sup>7</sup> OGRID No.		<sup>8</sup> O <sub>I</sub>	perator Name	<sup>9</sup> Elevation
4323		CHEVR	ON U.S.A. INC.	3190'

#### <sup>10</sup> Surface Location

	Surface Education											
UL or lot no.	L or lot no. Section Township Range		Lot Idn	Feet from the	North/South line	Feet from the	East/West line	County				
A	11	26 SOUTH	27 EAST, N.M.P.M.		415'	NORTH	529'	EAST	EDDY			
<sup>11</sup> Bottom Hole Location If Different From Surface												
UL or lot no.	Section	Township	Range	Lot Idn	Feet from the	North/South line	Feet from the	East/West line	County			
O 14 26 SOUTH 27 EAST, N.M.P		27 EAST, N.M.P.M.		25'	SOUTH	1585'	EAST	EDDY				
12 Dedicated A	cres 13 Joir	ıt or Infill	14 Consolidation Code	<sup>15</sup> Order No.								



District I 1625 N. French Dr., Hobbs, NM 88240 Phone: (575) 393-6161 Fax: (575) 393-0720

District II 811 S. First St., Artesia, NM 88210 Phone: (575) 748-1283 Fax: (575) 748-9720 District III

1000 Rio Brazos Road, Aztec, NM 87410 Phone: (505) 334-6178 Fax: (505) 334-6170 District IV

1220 S. St. Francis Dr., Santa Fe, NM 87505 Phone: (505) 476-3460 Fax: (505) 476-3462

### State of New Mexico Energy, Minerals & Natural Resources Department OIL CONSERVATION DIVISION 1220 South St. Francis Dr. Santa Fe, NM 87505

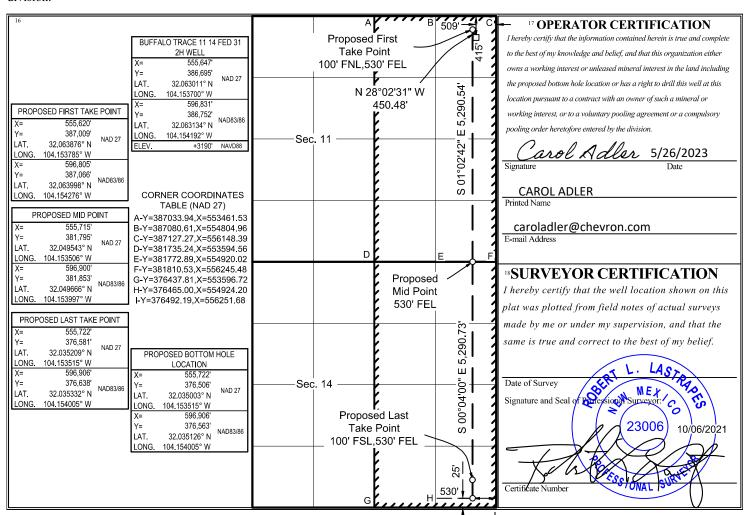
Form C-102 Revised August 1, 2011 Submit one copy to appropriate District Office

☐ AMENDED REPORT

#### WELL LOCATION AND ACREAGE DEDICATION PLAT

<sup>1</sup> API Number 30-015-53599		<sup>2</sup> Pool Code			
		16800	DELAWARE RIVER: BONE SI	PRING	
<sup>4</sup> Property Code		<sup>5</sup> Pr	operty Name	6 Well Number	
333784		BUFFALO T	TRACE 11 14 FED 31	2H	
<sup>7</sup> OGRID No.		<sup>8</sup> Operator Name			
4323		CHEVR	ON U.S.A. INC.	3190'	

	<sup>10</sup> Surface Location											
UL or lot no.	Section	Township	Range	Lot Idn	Feet from the	North/South line	Feet from the	East/West line	County			
A	11	26 SOUTH	27 EAST, N.M.P.M.		415'	NORTH	509'	EAST	EDDY			
	<sup>11</sup> Bottom Hole Location If Different From Surface											
UL or lot no.	Section	Township	Range	Lot Idn	Feet from the	North/South line	Feet from the	East/West line	County			
P	14	26 SOUTH	27 EAST, N.M.P.M.		25'	SOUTH	530'	EAST	EDDY			
<sup>12</sup> Dedicated Acres <sup>13</sup> Joint or Infill		nt or Infill	<sup>14</sup> Consolidation Code	<sup>5</sup> Order No.								
640 INFILL												



<u>District I</u> 1625 N. French Dr., Hobbs, NM 88240 Phone: (575) 393-6161 Fax: (575) 393-0720 District II

811 S. First St., Artesia, NM 88210 Phone: (575) 748-1283 Fax: (575) 748-9720 <u>District III</u>

1000 Rio Brazos Road, Aztec, NM 87410 Phone: (505) 334-6178 Fax: (505) 334-6170 <u>District IV</u> 1220 S. St. Francis Dr., Santa Fe, NM 87505

1220 S. St. Francis Dr., Santa Fe, NM 87505 Phone: (505) 476-3460 Fax: (505) 476-3462

# State of New Mexico Energy, Minerals & Natural Resources Department OIL CONSERVATION DIVISION 1220 South St. Francis Dr. Santa Fe, NM 87505

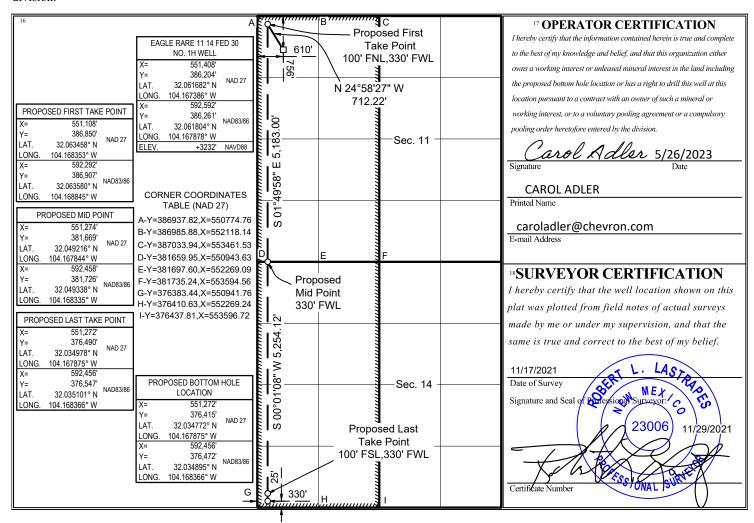
Form C-102 Revised August 1, 2011 Submit one copy to appropriate District Office

☐ AMENDED REPORT

#### WELL LOCATION AND ACREAGE DEDICATION PLAT

<sup>1</sup> API Number		<sup>2</sup> Pool Code	<sup>3</sup> Pool Name			
30-015-53225		16800	DELAWARE RIVER: BONE SI	PRING		
<sup>4</sup> Property Code		<sup>5</sup> Pr	operty Name	<sup>6</sup> Well Number		
333642		EAGLE RA	ARE 11 14 FED 30	1H		
<sup>7</sup> OGRID No.		8 O <sub>I</sub>	perator Name	<sup>9</sup> Elevation		
4323		CHEVR	ON U.S.A. INC.	3232'		

	<sup>10</sup> Surface Location											
UL or lot no.	Section	Township	Range	Lot Idn	Feet from the	North/South line	Feet from the	East/West line	County			
D	11	26 SOUTH	27 EAST, N.M.P.M.		756'	NORTH	610'	WEST	EDDY			
	<sup>11</sup> Bottom Hole Location If Different From Surface											
UL or lot no.	Section	Township	Range	Lot Idn	Feet from the	North/South line	Feet from the	East/West line	County			
M	14	26 SOUTH	27 EAST, N.M.P.M.		25'	SOUTH	330'	WEST	EDDY			
<sup>12</sup> Dedicated Acres <sup>13</sup> Joint or Infill		int or Infill	14 Consolidation Code 15	Order No.								
640		INFILL										



<u>District I</u> 1625 N. French Dr., Hobbs, NM 88240 Phone: (575) 393-6161 Fax: (575) 393-0720

District II

811 S. First St., Artesia, NM 88210 Phone: (575) 748-1283 Fax: (575) 748-9720 <u>District III</u> 1000 Rio Brazos Road, Aztec, NM 87410

Phone: (505) 334-6178 Fax: (505) 334-6170

<u>District IV</u>

1220 S. St. Francis Dr., Santa Fe, NM 87505

1220 S. St. Francis Dr., Santa Fe, NM 87505 Phone: (505) 476-3460 Fax: (505) 476-3462

# State of New Mexico Energy, Minerals & Natural Resources Department OIL CONSERVATION DIVISION 1220 South St. Francis Dr. Santa Fe, NM 87505

Form C-102 Revised August 1, 2011 Submit one copy to appropriate District Office

☐ AMENDED REPORT

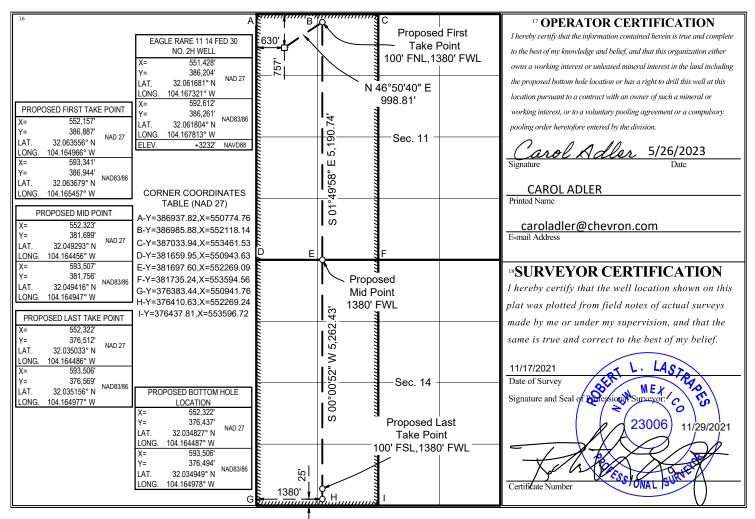
### WELL LOCATION AND ACREAGE DEDICATION PLAT

<sup>1</sup> API Number		<sup>2</sup> Pool Code						
30-015-53224		16800	DELAWARE RIVER: BONE SI	PRING				
<sup>4</sup> Property Code		<sup>5</sup> Pr	operty Name	6 Well Number				
333642		EAGLE RA	ARE 11 14 FED 30	2H				
<sup>7</sup> OGRID No.		8 Operator Name						
4323		CHEVRON U.S.A. INC.						

#### <sup>10</sup> Surface Location

Surface Document											
UL or lot no.	L or lot no. Section Township Range		Lot Idn	Feet from the	North/South line	Feet from the	East/West line	County			
D	11	26 SOUTH	27 EAST, N.M.P.M.		757'	NORTH	630'	WEST	EDDY		
<sup>11</sup> Bottom Hole Location If Different From Surface											
UL or lot no.	Section	Township	Range	Lot Idn	Feet from the	North/South line	Feet from the	East/West line	County		

UL or lot no.	Section	Township	Range	Lot Idn	Feet from the	North/South line	Feet from the	East/West line	County
M	14	26 SOUTH	27 EAST, N.M.P.M.		25'	SOUTH	1380'	WEST	EDDY
12 Dedicated A	cres 13 Joi	nt or Infill	<sup>14</sup> Consolidation Code 15	Order No.			•		
640	D	EFINING							



<u>District I</u> 1625 N. French Dr., Hobbs, NM 88240

District III

Phone: (575) 393-6161 Fax: (575) 393-0720 <u>District II</u>
811 S. First St., Artesia, NM 88210
Phone: (575) 748-1283 Fax: (575) 748-9720

1000 Rio Brazos Road, Aztec, NM 87410 Phone: (505) 334-6178 Fax: (505) 334-6170 District IV

1220 S. St. Francis Dr., Santa Fe, NM 87505 Phone: (505) 476-3460 Fax: (505) 476-3462 State of New Mexico
Energy, Minerals & Natural Resources Department
OIL CONSERVATION DIVISION
1220 South St. Francis Dr.
Santa Fe, NM 87505

Form C-102 Revised August 1, 2011 Submit one copy to appropriate District Office

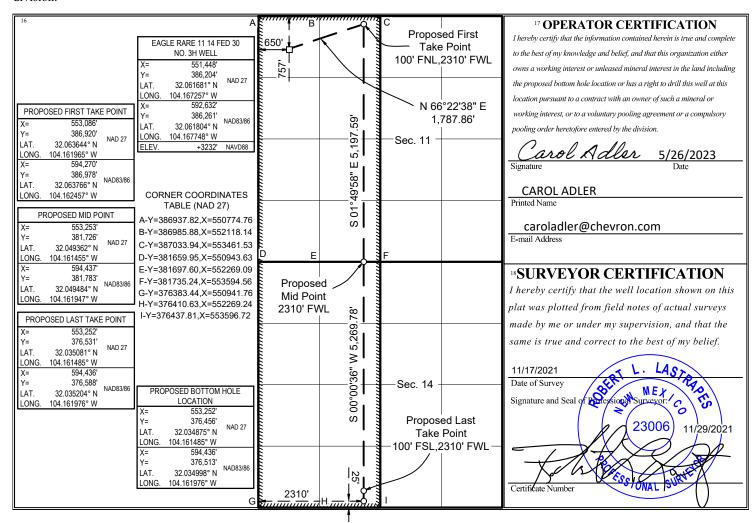
☐ AMENDED REPORT

#### WELL LOCATION AND ACREAGE DEDICATION PLAT

<sup>1</sup> API Number		<sup>2</sup> Pool Code <sup>3</sup> Pool Na						
30-015-53226		16800	DELAWARE RIVER: BONE SI	PRING				
<sup>4</sup> Property Code		<sup>5</sup> Pr	operty Name	6 Well Number				
333642		EAGLE R	ARE 11 14 FED 30	3H				
<sup>7</sup> OGRID No.		8 Operator Name						
4323		CHEVRON U.S.A. INC.						

<sup>10</sup> Surface Location

	<sup>10</sup> Surface Location											
UL or lot no.	Section	Township	Range	Lot Idn	Feet from the	North/South line	Feet from the	East/West line	County			
D	11	26 SOUTH	27 EAST, N.M.P.M.		757'	NORTH	650'	WEST	EDDY			
	Bottom Hole Location If Different From Surface											
UL or lot no.	Section	Township	Range	Lot Idn	Feet from the	North/South line	Feet from the	East/West line	County			
M	14	26 SOUTH	27 EAST, N.M.P.M.		25'	SOUTH	2310'	WEST	EDDY			
12 Dedicated A	cres 13 Joi	nt or Infill	<sup>14</sup> Consolidation Code 15	Order No.								
640	]	NFILL										



<u>District I</u>
1625 N. French Dr., Hobbs, NM 88240
Phone: (575) 393-6161 Fax: (575) 393-0720
<u>District II</u>

811 S. First St., Artesia, NM 88210 Phone: (575) 748-1283 Fax: (575) 748-9720 <u>District III</u> 1000 Rio Brazos Road, Aztec, NM 87410

Phone: (505) 334-6178 Fax: (505) 334-6170 <u>District IV</u>
1220 S. St. Francis Dr., Santa Fe, NM 87505 Phone: (505) 476-3460 Fax: (505) 476-3462 State of New Mexico
Energy, Minerals & Natural Resources Department
OIL CONSERVATION DIVISION
1220 South St. Francis Dr.
Santa Fe, NM 87505

Form C-102 Revised August 1, 2011 Submit one copy to appropriate District Office

☐ AMENDED REPORT

#### WELL LOCATION AND ACREAGE DEDICATION PLAT

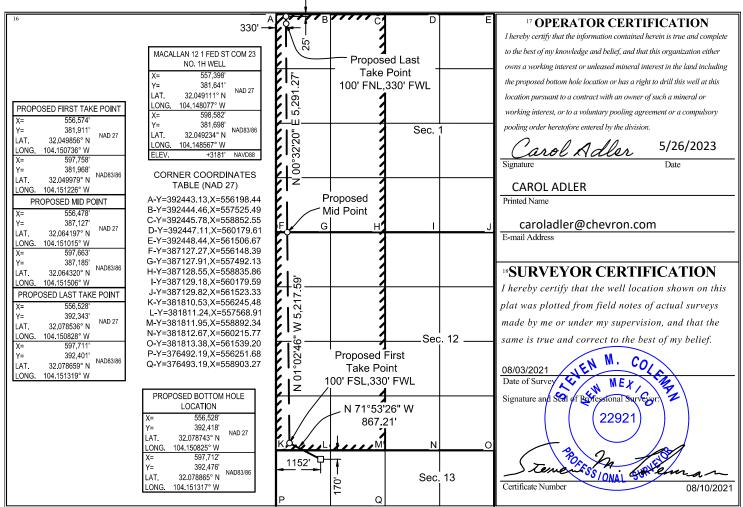
	<sup>1</sup> API Number		<sup>2</sup> Pool Code <sup>3</sup> Pool		ame		
	30-015-50181		16800 DELAWARE RIVER: BONE SPF		PRING		
	<sup>4</sup> Property Code		<sup>5</sup> Pr	6 Well Number			
	332912		MACALLAN	1H			
ĺ	<sup>7</sup> OGRID No.		8 O <sub>I</sub>	perator Name	<sup>9</sup> Elevation		
	4323	3181'					

<sup>10</sup> Surface Location

Detain Held Leading IS Different Francisco									
D	13	26 SOUTH	27 EAST, N.M.P.M.		170'	NORTH	1152'	WEST	EDDY
UL or lot no.	Section	Township	Range	Lot Idn	Feet from the	North/South line	Feet from the	East/West line	County

Bottom Hole Location If Different From Surface

UL or lot no.	Section	n Township	Range	Lot Idn	Feet from the	North/South line	Feet from the	East/West line	County
D	1	26 SOUTH	27 EAST, N.M.P.M.		25'	NORTH	330'	WEST	EDDY
12 Dedicated A	cres 13 J	oint or Infill	<sup>14</sup> Consolidation Code <sup>15</sup>	Order No.					
640		INFILL							



DEFINING

1625 N. French Dr., Hobbs, NM 88240 Phone: (575) 393-6161 Fax: (575) 393-0720 District II

811 S. First St., Artesia, NM 88210 Phone: (575) 748-1283 Fax: (575) 748-9720 District III 1000 Rio Brazos Road, Aztec, NM 87410 Phone: (505) 334-6178 Fax: (505) 334-6170

District IV 1220 S. St. Francis Dr., Santa Fe, NM 87505 Phone: (505) 476-3460 Fax: (505) 476-3462

640

State of New Mexico Energy, Minerals & Natural Resources Department OIL CONSERVATION DIVISION 1220 South St. Francis Dr. Santa Fe, NM 87505

Form C-102 Revised August 1, 2011 Submit one copy to appropriate District Office

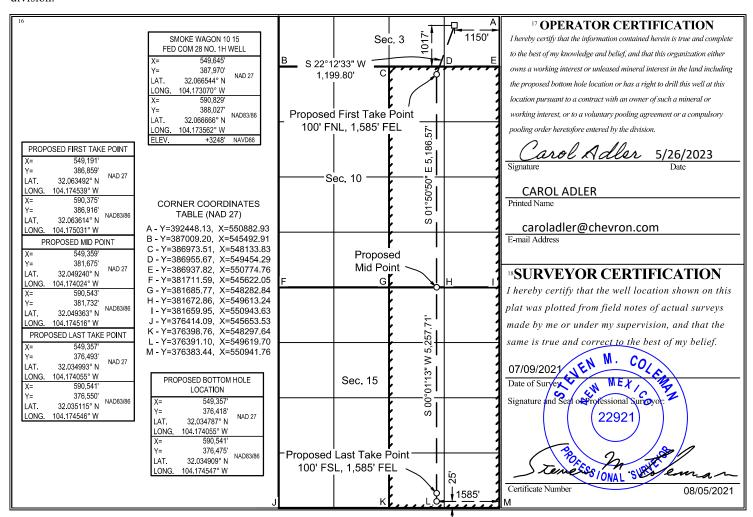
☐ AMENDED REPORT

#### WELL LOCATION AND ACREAGE DEDICATION PLAT

30-015-50182	<sup>1</sup> API Numbe	r	64010 Pool Code	<sup>3</sup> Pool Name			
333570         SMOKE WAGON 10 15 FED COM 28         1H           7 OGRID No.         8 Operator Name         9 Elevation	30-015-50182	30-015-50182		WELCH: BONE SPRING			
<sup>7</sup> OGRID No. <sup>8</sup> Operator Name <sup>9</sup> Elevation	<sup>4</sup> Property Code		<sup>5</sup> Pr	6 Well Number			
	333570		SMOKE WAG	ON 10 15 FED COM 28	1H		
4323 CHEVRON U.S.A. INC. 3248'	<sup>7</sup> OGRID No.		<sup>8</sup> O <sub>I</sub>	<sup>9</sup> Elevation			
	4323		3248'				

#### 10 Surface Location

UL or lot no.	Section	Township	Range	Lot Idn	Feet from the	North/South line	Feet from the	East/West line	County		
P	3	26 SOUTH	27 EAST, N.M.P.M.		1017'	SOUTH	1150'	EAST	EDDY		
	<sup>11</sup> Bottom Hole Location If Different From Surface										
UL or lot no.	Section	Township	Range	Lot Idn	Feet from the	North/South line	Feet from the	East/West line	County		
О	15	26 SOUTH	27 EAST, N.M.P.M.		25'	SOUTH	1585'	EAST	EDDY		
12 Dedicated Acres 13 Joint or Infill			14 Consolidation Code 15	Order No.							



<u>District I</u> 1625 N. French Dr., Hobbs, NM 88240 Phone: (575) 393-6161 Fax: (575) 393-0720 <u>District II</u>

811 S. First St., Artesia, NM 88210 Phone: (575) 748-1283 Fax: (575) 748-9720 <u>District III</u> 1000 Rio Brazos Road, Aztec, NM 87410

Phone: (505) 334-6178 Fax: (505) 334-6170 <u>District IV</u>
1220 S. St. Francis Dr., Santa Fe, NM 87505 Phone: (505) 476-3460 Fax: (505) 476-3462

640

**INFILL** 

State of New Mexico
Energy, Minerals & Natural Resources Department
OIL CONSERVATION DIVISION
1220 South St. Francis Dr.
Santa Fe, NM 87505

Form C-102 Revised August 1, 2011 Submit one copy to appropriate District Office

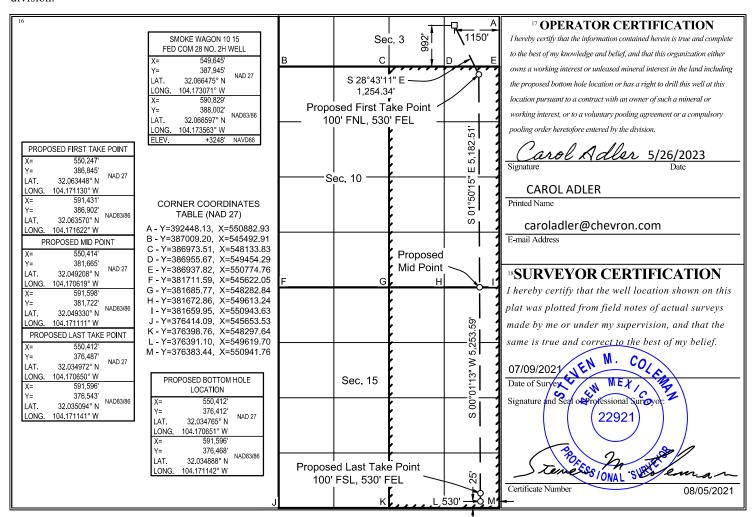
☐ AMENDED REPORT

#### WELL LOCATION AND ACREAGE DEDICATION PLAT

<sup>1</sup> API Number 30-015-50183		64010 Pool Code 3 Pool Name		
		<del>30215</del>	WELCH: BONE SPRING	
<sup>4</sup> Property Code		<sup>5</sup> Pr	6 Well Number	
333570		SMOKE WAG	ON 10 15 FED COM 28	2H
<sup>7</sup> OGRID No.		<sup>8</sup> O <sub>I</sub>	perator Name	<sup>9</sup> Elevation
4323		CHEVR	ON U.S.A. INC.	3248'

#### <sup>10</sup> Surface Location

		Surface Decardor								
	UL or lot no. Section Tow		Township	Range	Lot Idn	Feet from the	North/South line	Feet from the	East/West line	County
	P	3	26 SOUTH	27 EAST, N.M.P.M.		992'	SOUTH	1150'	EAST	EDDY
	<sup>11</sup> Bottom Hole Location If Different From Surface									
	UL or lot no.	Section	Township	Range	Lot Idn	Feet from the	North/South line	Feet from the	East/West line	County
	P	15	26 SOUTH	27 EAST, N.M.P.M.		25'	SOUTH	530'	EAST	EDDY
12 Dedicated Acres 13 Joint or Infil		nt or Infill	14 Consolidation Code 15	Order No.						



District I
1625 N. French Dr., Hobbs, NM 88240
Phone: (575) 393-6161 Fax: (575) 393-0720

District II 811 S. First St., Artesia, NM 88210 Phone: (575) 748-1283 Fax: (575) 748-9720

District III 1000 Rio Brazos Rd., Aztec, NM 87410 Phone:(505) 334-6178 Fax:(505) 334-6170

1220 S. St Francis Dr., Santa Fe, NM 87505 Phone:(505) 476-3470 Fax:(505) 476-3462

**State of New Mexico Energy, Minerals and Natural Resources Oil Conservation Division** 1220 S. St Francis Dr. **Santa Fe, NM 87505** 

CONDITIONS

Action 227112

#### **CONDITIONS**

Operator:	OGRID:
CHEVRON U S A INC	4323
6301 Deauville Blvd	Action Number:
Midland, TX 79706	227112
	Action Type:
	[C-103] Sub. General Sundry (C-103Z)

#### CONDITIONS

Created By	Condition	Condition Date
dmcclure	Please review the content of the order to ensure you are familiar with the authorities granted and any conditions of approval. If you have any questions regarding this matter, please contact me.	6/13/2023