

U.S. Department of the Interior BUREAU OF LAND MANAGEMENT Sundry Print Repor

Well Name: ALLEN B FEDERAL SWD Well Location: T24S / R32E / SEC 28 / County or Parish/State: LEA /

SWNE /

Well Number: 1 Type of Well: OTHER Allottee or Tribe Name:

Lease Number: **Unit or CA Name: Unit or CA Number:** 

US Well Number: 300252823700S1 Well Status: Plugged and Abandoned Operator: OWL SWD

**OPERATING LLC** 

NMOCD 8/17/23 × ≠



**Sundry ID: 2745186** 

Type of Action: Workover Operations Type of Submission: Subsequent Report

Date Sundry Submitted: 08/08/2023 Time Sundry Submitted: 04:11

**Date Operation Actually Began: 12/18/2022** 

Actual Procedure: This is a subsequent report for the work performed as proposed with sundry id #2707692. The following work was completed: 12/18/22 - MIRU WSU, FRAC TANKS AND EQUIPMENT. ND WH, NU BOP. TOOH W/ TBG. TBG PARTED 12/19/22 – FISH OUT REMAINING TBG AND PKR 12/20/22 – MAKE SCRAPER RUN THROUGH 5-1/2" CSG. PREP TO MAKE SCRAPER RUN TO BTM OF 4-1/2" CSG LINER. 12/21/22 - FINISH SCRAPER RUN 12/22/22 - TIH W/ NEW 2-7/8 & 2-3/8 TBG & PKR. SET PKR AT 6,033'. 12/23/22 - PERFORM MIT. RDMO

well Name: ALLEN B FEDERAL SWD Well Location: T24S / R32E / SEC 28 / County or Parish/State: LEA / 2 of

SWNE /

Type of Well: OTHER Allottee or Tribe Name:

Lease Number: Unit or CA Name: Unit or CA Number:

US Well Number: 300252823700S1 Well Status: Plugged and Abandoned Operator: OWL SWD

OPERATING LLC

# **Operator**

Well Number: 1

I certify that the foregoing is true and correct. Title 18 U.S.C. Section 1001 and Title 43 U.S.C. Section 1212, make it a crime for any person knowingly and willfully to make to any department or agency of the United States any false, fictitious or fraudulent statements or representations as to any matter within its jurisdiction. Electronic submission of Sundry Notices through this system satisfies regulations requiring a

Operator Electronic Signature: KELSI WELCH Signed on: AUG 08, 2023 04:10 PM

Name: OWL SWD OPERATING LLC

Title: Permitting and Compliance Manager

Street Address: 1707 COLE BLVD SUITE 200

City: GOLDEN State: CO

Phone: (303) 257-0107

Email address: KELSI.WELCH@IPTWELL.COM

## **Field**

**Representative Name:** 

**Street Address:** 

City: State: Zip:

Phone:

Email address:

# **BLM Point of Contact**

BLM POC Name: JONATHON W SHEPARD BLM POC Title: Petroleum Engineer

BLM POC Phone: 5752345972 BLM POC Email Address: jshepard@blm.gov

**Disposition:** Accepted **Disposition Date:** 08/09/2023

**Signature:** Jonathon Shepard

Page 2 of 2

Form 3160-5 (June 2019)

### **UNITED STATES** DEPARTMENT OF THE INTERIOR BUREAU OF LAND MANAGEMENT

FORM APPROVED
OMB No. 1004-0137
Expires: October 31, 202

5.	Lease	Serial	No

DUREAU OF LAND MANAGEMENT			
SUNDRY NOTICES AND REPORTS ON W Do not use this form for proposals to drill or to abandoned well. Use Form 3160-3 (APD) for suc	6. If Indian, Allottee of	or Tribe Name	
SUBMIT IN TRIPLICATE - Other instructions on page	e 2	7. If Unit of CA/Agre	ement, Name and/or No.
1. Type of Well	0.2		
Oil Well Gas Well Other		8. Well Name and No.	
2. Name of Operator		9. API Well No.	
3a. Address 3b. Phone No.	(include area code)	10. Field and Pool or	Exploratory Area
Su. Fiducis	(menuce area code)		
4. Location of Well (Footage, Sec., T.,R.,M., or Survey Description)		11. Country or Parish,	State
12. CHECK THE APPROPRIATE BOX(ES) TO INI	DICATE NATURE OF NOTI	CE, REPORT OR OTI	HER DATA
TYPE OF SUBMISSION	TYPE OF AC	ΓΙΟΝ	
Notice of Intent Acidize Deep Alter Casing Hydr	=	uction (Start/Resume)	Water Shut-Off Well Integrity
Cacing Papair Naw	~ =	mplete	Other
Subsequent Report	_	porarily Abandon	Other
		r Disposal	
the Bond under which the work will be perfonned or provide the Bond No. on a completion of the involved operations. If the operation results in a multiple concompleted. Final Abandonment Notices must be filed only after all requirement is ready for final inspection.)  14. I hereby certify that the foregoing is true and correct. Name ( <i>Printed/Typed</i> )	pletion or recompletion in a	new interval, a Form 3	160-4 must be filed once testing has been
14. I hereby certify that the foregoing is true and correct. Name ( <i>Printed/Typed</i> )			
	Title		
Signature	Date		
THE SPACE FOR FED	ERAL OR STATE OF	ICE USE	
Approved by			
	Title	]1	Date
Conditions of approval, if any, are attached. Approval of this notice does not warran certify that the applicant holds legal or equitable title to those rights in the subject lewhich would entitle the applicant to conduct operations thereon.	t or		
Title 18 U.S.C Section 1001 and Title 43 U.S.C Section 1212, make it a crime for an	ny person knowingly and will	fully to make to any de	epartment or agency of the United States

any false, fictitious or fraudulent statements or representations as to any matter within its jurisdiction.

(Instructions on page 2)

#### **GENERAL INSTRUCTIONS**

This form is designed for submitting proposals to perform certain well operations and reports of such operations when completed as indicated on Federal and Indian lands pursuant to applicable Federal law and regulations. Any necessary special instructions concerning the use of this form and the number of copies to be submitted, particularly with regard to local area or regional procedures and practices, are either shown below, will be issued by or may be obtained from the local Federal office.

#### **SPECIFIC INSTRUCTIONS**

*Item 4* - Locations on Federal or Indian land should be described in accordance with Federal requirements. Consult the local Federal office for specific instructions.

Item 13: Proposals to abandon a well and subsequent reports of abandonment should include such special information as is required by the local Federal office. In addition, such proposals and reports should include reasons for the abandonment; data on any former or present productive zones or other zones with present significant fluid contents not sealed off by cement or otherwise; depths (top and bottom) and method of placement of cement plugs; mud or other material placed below, between and above plugs; amount, size, method of parting of any casing, liner or tubing pulled and the depth to the top of any tubing left in the hole; method of closing top of well and date well site conditioned for final inspection looking for approval of the abandonment. If the proposal will involve **hydraulic fracturing operations**, you must comply with 43 CFR 3162.3-3, including providing information about the protection of usable water. Operators should provide the best available information about all formations containing water and their depths. This information could include data and interpretation of resistivity logs run on nearby wells. Information may also be obtained from state or tribal regulatory agencies and from local BLM offices.

### **NOTICES**

The privacy Act of 1974 and the regulation in 43 CFR 2.48(d) provide that you be furnished the following information in connection with information required by this application.

AUTHORITY: 30 U.S.C. 181 et seq., 351 et seq., 25 U.S.C. 396; 43 CFR 3160.

PRINCIPAL PURPOSE: The information is used to: (1) Evaluate, when appropriate, approve applications, and report completion of subsequent well operations, on a Federal or Indian lease; and (2) document for administrative use, information for the management, disposal and use of National Resource lands and resources, such as: (a) evaluating the equipment and procedures to be used during a proposed subsequent well operation and reviewing the completed well operations for compliance with the approved plan; (b) requesting and granting approval to perform those actions covered by 43 CFR 3162.3-2, 3162.3-3, and 3162.3-4; (c) reporting the beginning or resumption of production, as required by 43 CFR 3162.4-1(c)and (d) analyzing future applications to drill or modify operations in light of data obtained and methods used.

ROUTINE USES: Information from the record and/or the record will be transferred to appropriate Federal, State, local or foreign agencies, when relevant to civil, criminal or regulatory investigations or prosecutions in connection with congressional inquiries or to consumer reporting agencies to facilitate collection of debts owed the Government.

EFFECT OF NOT PROVIDING THE INFORMATION: Filing of this notice and report and disclosure of the information is mandatory for those subsequent well operations specified in 43 CFR 3162.3-2, 3162.3-3, 3162.3-4.

The Paperwork Reduction Act of 1995 requires us to inform you that:

The BLM collects this information to evaluate proposed and/or completed subsequent well operations on Federal or Indian oil and gas leases.

Response to this request is mandatory.

The BLM would like you to know that you do not have to respond to this or any other Federal agency-sponsored information collection unless it displays a currently valid OMB control number.

**BURDEN HOURS STATEMENT:** Public reporting burden for this form is estimated to average 8 hours per response, including the time for reviewing instructions, gathering and maintaining data, and completing and reviewing the form. Direct comments regarding the burden estimate or any other aspect of this form to U.S. Department of the Interior, Bureau of Land Management (1004-0137), Bureau Information Collection Clearance Officer (WO-630), 1849 C St., N.W., Mail Stop 401 LS, Washington, D.C. 20240

(Form 3160-5, page 2)

## **Additional Information**

### **Location of Well**

 $0. \, SHL: \, SWNE \, / \, 1980 \, FNL \, / \, 1980 \, FEL \, / \, TWSP: \, 24S \, / \, RANGE: \, 32E \, / \, SECTION: \, 28 \, / \, LAT: \, 0.0 \, / \, LONG: \, 0.0 \, ( \, TVD: \, 0 \, feet, \, MD: \, 0 \, feet \, )$   $PPP: \, SWNE \, / \, 1980 \, FNL \, / \, 1980 \, FEL \, / \, TWSP: \, 24S \, / \, RANGE: \, 32E \, / \, SECTION: \, 28 \, / \, LAT: \, 0.0 \, / \, LONG: \, 0.0 \, ( \, TVD: \, 0 \, feet, \, MD: \, 0 \, feet \, )$   $BHL: \, SWNE \, / \, 1980 \, FNL \, / \, 1980 \, FEL \, / \, TWSP: \, 24S \, / \, RANGE: \, 32E \, / \, SECTION: \, 28 \, / \, LAT: \, 0.0 \, / \, LONG: \, 0.0 \, ( \, TVD: \, 0 \, feet, \, MD: \, 0 \, feet \, )$ 

### Allen B Federal SWD #1

API# 30-025-28237

Sec. 28, TWP 24S, RNG 32E Unit G 1980' FNL & 1980' FEL Lea County, New Mexico



Current Wellbore Diagram SPUD

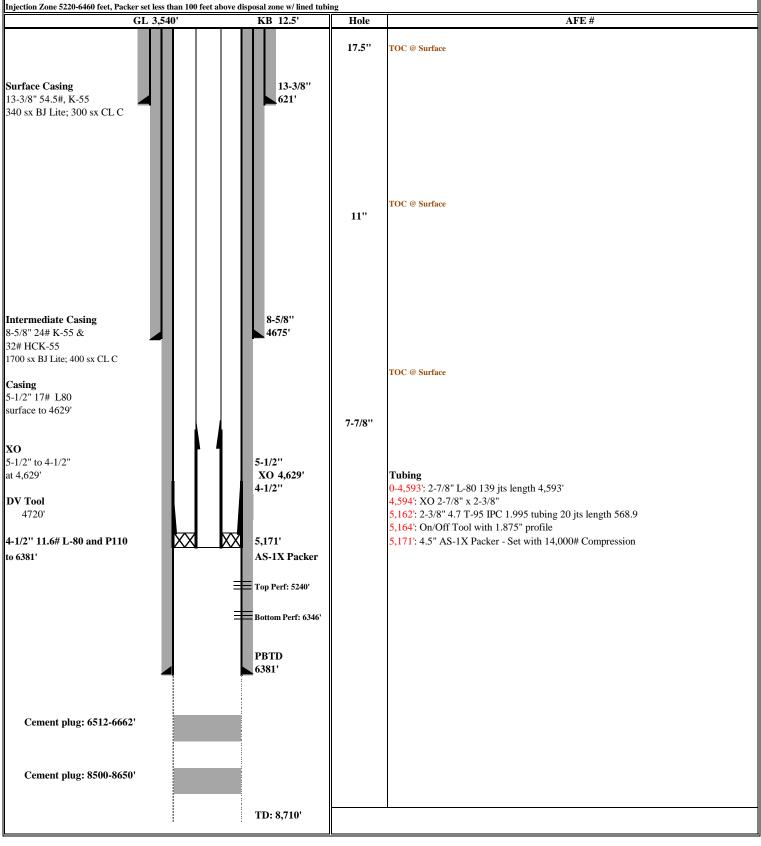
DRILLING 7/29/19

LAST REVISED

**SPUD RR** 7/29/1983 10/9/2013

10/23/2017 EJB 3/23/2020 OLD

UIC Class II into Bell Canyon and Cherry Canyon (DMG), MAOP 1044psi



District I
1625 N. French Dr., Hobbs, NM 88240
Phone: (575) 393-6161 Fax: (575) 393-0720 District II

811 S. First St., Artesia, NM 88210 Phone:(575) 748-1283 Fax:(575) 748-9720 District III

1000 Rio Brazos Rd., Aztec, NM 87410 Phone:(505) 334-6178 Fax:(505) 334-6170

1220 S. St Francis Dr., Santa Fe, NM 87505 Phone:(505) 476-3470 Fax:(505) 476-3462

**State of New Mexico Energy, Minerals and Natural Resources Oil Conservation Division** 1220 S. St Francis Dr. **Santa Fe, NM 87505** 

COMMENTS

Action 167878

#### **COMMENTS**

Operator:	OGRID:
OWL SWD OPERATING, LLC	308339
5005 Lyndon B Johnson Freeway	Action Number:
Dallas, TX 75244	167878
	Action Type:
	[C-103] NOI Workover (C-103G)

#### COMMENTS

Created E	V Comment	Comment Date
jagarci	Approved John Garcia	12/19/2022

District I
1625 N. French Dr., Hobbs, NM 88240
Phone: (575) 393-6161 Fax: (575) 393-0720

District II 811 S. First St., Artesia, NM 88210 Phone:(575) 748-1283 Fax:(575) 748-9720

District III 1000 Rio Brazos Rd., Aztec, NM 87410 Phone:(505) 334-6178 Fax:(505) 334-6170

1220 S. St Francis Dr., Santa Fe, NM 87505 Phone:(505) 476-3470 Fax:(505) 476-3462

**State of New Mexico Energy, Minerals and Natural Resources Oil Conservation Division** 1220 S. St Francis Dr. **Santa Fe, NM 87505** 

CONDITIONS

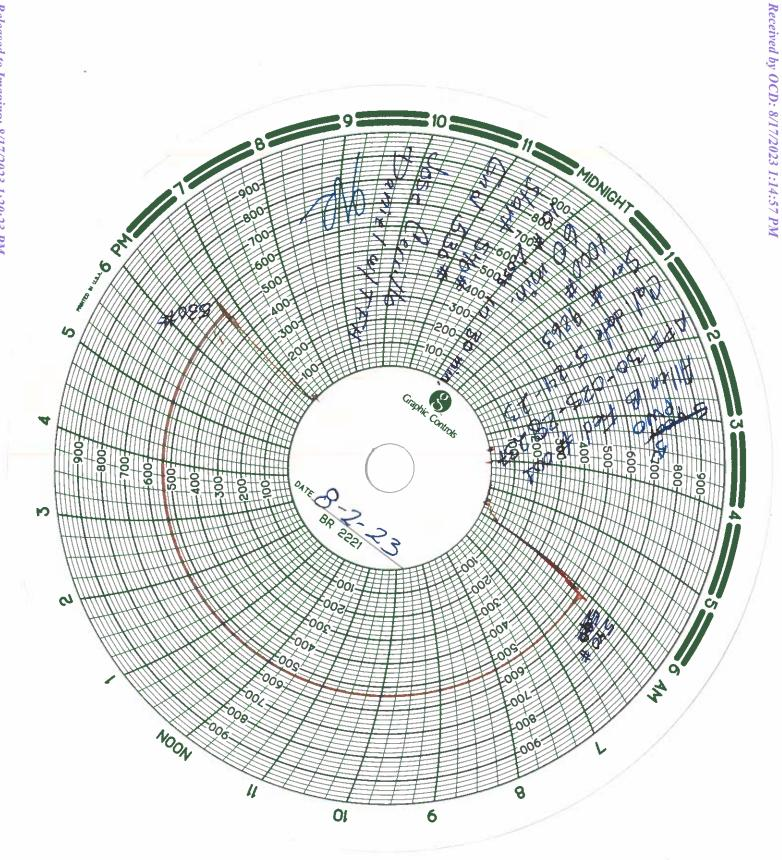
Action 167878

### **CONDITIONS**

Operator:	OGRID:
OWL SWD OPERATING, LLC	308339
5005 Lyndon B Johnson Freeway	Action Number:
Dallas, TX 75244	167878
	Action Type:
	[C-103] NOI Workover (C-103G)

#### CONDITIONS

Created By	Condition	Condition Date
jagarcia	Notify OCD office 24 hours prior to MIT	12/19/2022
jagarcia	Notify OCD UIC 24 hours prior to injection	12/19/2022



Allen B Federal SWD #1

API# 30-025-28237

Sec. 28, TWP 24S, RNG 32E Unit G 1980' FNL & 1980' FEL Lea County, New Mexico



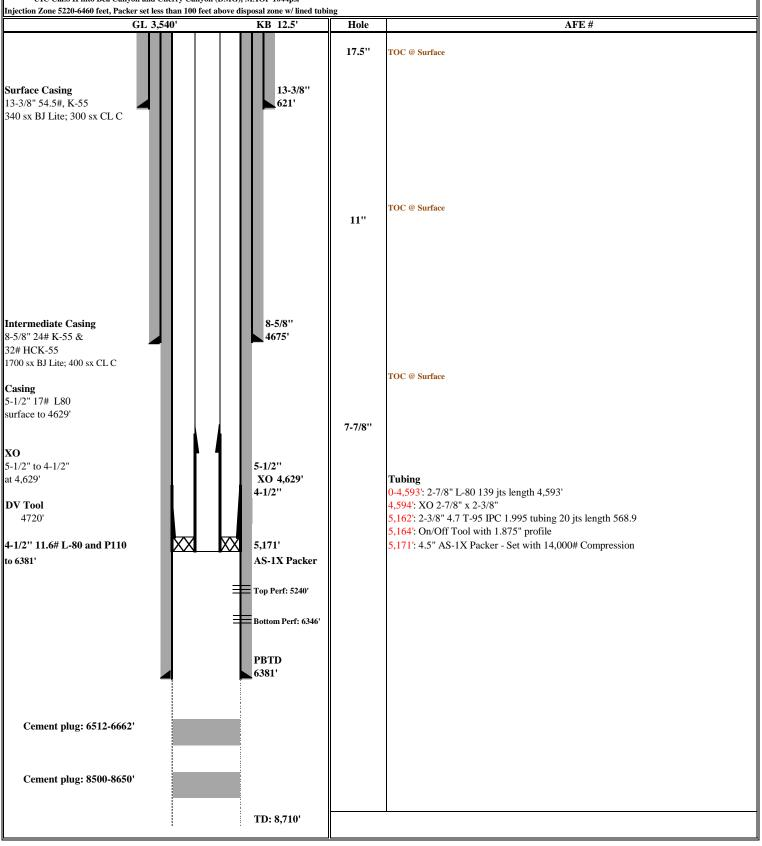
**Current Wellbore Diagram** 

 SPUD
 RR

 DRILLING
 7/29/1983
 10/9/2013

LAST REVISED 10/23/2017 EJB 3/23/2020 OLD

UIC Class II into Bell Canyon and Cherry Canyon (DMG), MAOP 1044psi



District I
1625 N. French Dr., Hobbs, NM 88240
Phone: (575) 393-6161 Fax: (575) 393-0720

District II 811 S. First St., Artesia, NM 88210 Phone:(575) 748-1283 Fax:(575) 748-9720

District III 1000 Rio Brazos Rd., Aztec, NM 87410 Phone:(505) 334-6178 Fax:(505) 334-6170

1220 S. St Francis Dr., Santa Fe, NM 87505 Phone:(505) 476-3470 Fax:(505) 476-3462

**State of New Mexico Energy, Minerals and Natural Resources Oil Conservation Division** 1220 S. St Francis Dr. **Santa Fe, NM 87505** 

CONDITIONS

Action 253185

### **CONDITIONS**

Operator:	OGRID:
OWL SWD OPERATING, LLC	308339
20 Greenway Plaza	Action Number:
Houston, TX 77046	253185
	Action Type:
	[C-103] Sub. Workover (C-103R)

#### CONDITIONS

Created By		Condition Date
kfortner	None	8/17/2023