U.S. Department of the Interior BUREAU OF LAND MANAGEMENT



Well Name	Well Number	US Well Number	Lease Number	Case Number	Operator
RIPPLE 32 FED	714H	3001550132	NMNM0437880	NMNM0437880	EOG
RIPPLE 32 FED	733H	3001550134	NMNM0437880	NMNM0437880	EOG
RIPPLE 32 FED	731H	3001550133	NMNM0437880	NMNM0437880	EOG
RIPPLE 32 FED	735H	3001550131	NMNM0437880	NMNM0437880	EOG

Subsequent Report

Sundry ID: 2765437

Type of Submission: Subsequent Report Type of Action: Other

Date Sundry Submitted: 12/11/2023 Time Sundry Submitted: 11:54

Date Operation Actually Began: 05/24/2023

Actual Procedure: Please reference the attached amended C-102 plats for these 4 wells depicting the new larger updated 1862-acre Spacing Unit boundary

SR Attachments

Actual Procedure

C_102_AMENDED_Ripple_32_Fed_Com_735H_As_Completed_20231211115333.pdf

C_102_AMENDED_Ripple_32_Fed_Com_733H_As_Completed_20231211115324.pdf

 $C_102_AMENDED_Ripple_32_Fed_Com_731H_As_Completed_20231211115312.pdf$

 $C_102_AMENDED_Ripple_32_Fed_Com_714H_As_Completed_20231211115303.pdf$

Operator

I certify that the foregoing is true and correct. Title 18 U.S.C. Section 1001 and Title 43 U.S.C. Section 1212, make it a crime for any person knowingly and willfully to make to any department or agency of the United States any false, fictitious or fraudulent statements or representations as to any matter within its jurisdiction. Electronic submission of Sundry Notices through this system satisfies regulations requiring a

Operator Electronic Signature: KAY MADDOX Signed on: DEC 11, 2023 11:54 AM

Name: EOG RESOURCES INCORPORATED

Title: Regulatory Specialist

Street Address: 5509 CHAMPIONS DR.

City: MIDLAND State: TX

Phone: (432) 638-8475

Email address: KAY_MADDOX@EOGRESOURCES.COM

Field

Representative Name:

Street Address:

City: State: Zip

Phone:

Email address:

BLM Point of Contact

BLM POC Name: KEITH P IMMATTY **BLM POC Title:** ENGINEER

BLM POC Phone: 5759884722 BLM POC Email Address: KIMMATTY@BLM.GOV

Disposition: Accepted **Disposition Date:** 12/13/2023

Signature: Keith Immatty

Form 3160-5 (June 2019)

UNITED STATES DEPARTMENT OF THE INTERIOR

FORM APPROVED OMB No. 1004-0137 Expires: October 31, 2021

BUR	EAU OF LAND MANAGEMENT	5. Lease Serial	5. Lease Serial No.		
Do not use this t	IOTICES AND REPORTS ON \ form for proposals to drill or t Use Form 3160-3 (APD) for su	6. If Indian, Alle	6. If Indian, Allottee or Tribe Name		
SUBMIT IN	TRIPLICATE - Other instructions on pa	ge 2	7. If Unit of CA	/Agreement, Name and/or No.	
1. Type of Well	<u> </u>	<u>-</u>			
Oil Well Gas W	Vell Other		8. Well Name a	nd No.	
2. Name of Operator			9. API Well No.		
3a. Address	3b. Phone No	o. (include area code)	10. Field and Po	ool or Exploratory Area	
4. Location of Well (Footage, Sec., T., R	,M., or Survey Description)		11. Country or I	Parish, State	
12. CHE	CK THE APPROPRIATE BOX(ES) TO IN	NDICATE NATURE (OF NOTICE, REPORT O	R OTHER DATA	
TYPE OF SUBMISSION	. ,	TVPF	E OF ACTION		
	Acidize Dee	epen [Production (Start/Res	sume) Water Shut-Off	
Notice of Intent		draulic Fracturing	Reclamation	Well Integrity	
Colorand Barret		w Construction	Recomplete	Other	
Subsequent Report		g and Abandon	Temporarily Abandor	<u> </u>	
Final Abandonment Notice	Convert to Injection Plug	g Back [Water Disposal		
is ready for final inspection.)					
14. I hereby certify that the foregoing is	true and correct. Name (Printed/Typed)				
		Title			
C:		Dete			
Signature		Date			
	THE SPACE FOR FED	DERAL OR STA	TE OFICE USE		
Approved by		Title		Date	_
	hed. Approval of this notice does not warra equitable title to those rights in the subject liduct operations thereon.	nt or			
Title 18 U.S.C Section 1001 and Title 4	3 U.S.C Section 1212, make it a crime for a	any person knowingly	and willfully to make to	any department or agency of the Ur	nited States

Title 18 U.S.C Section 1001 and Title 43 U.S.C Section 1212, make it a crime for any person knowingly and willfully to make to any department or agency of the United State any false, fictitious or fraudulent statements or representations as to any matter within its jurisdiction.

(Instructions on page 2)

GENERAL INSTRUCTIONS

This form is designed for submitting proposals to perform certain well operations and reports of such operations when completed as indicated on Federal and Indian lands pursuant to applicable Federal law and regulations. Any necessary special instructions concerning the use of this form and the number of copies to be submitted, particularly with regard to local area or regional procedures and practices, are either shown below, will be issued by or may be obtained from the local Federal office.

SPECIFIC INSTRUCTIONS

Item 4 - Locations on Federal or Indian land should be described in accordance with Federal requirements. Consult the local Federal office for specific instructions.

Item 13: Proposals to abandon a well and subsequent reports of abandonment should include such special information as is required by the local Federal office. In addition, such proposals and reports should include reasons for the abandonment; data on any former or present productive zones or other zones with present significant fluid contents not sealed off by cement or otherwise; depths (top and bottom) and method of placement of cement plugs; mud or other material placed below, between and above plugs; amount, size, method of parting of any casing, liner or tubing pulled and the depth to the top of any tubing left in the hole; method of closing top of well and date well site conditioned for final inspection looking for approval of the abandonment. If the proposal will involve **hydraulic fracturing operations**, you must comply with 43 CFR 3162.3-3, including providing information about the protection of usable water. Operators should provide the best available information about all formations containing water and their depths. This information could include data and interpretation of resistivity logs run on nearby wells. Information may also be obtained from state or tribal regulatory agencies and from local BLM offices.

NOTICES

The privacy Act of 1974 and the regulation in 43 CFR 2.48(d) provide that you be furnished the following information in connection with information required by this application.

AUTHORITY: 30 U.S.C. 181 et seq., 351 et seq., 25 U.S.C. 396; 43 CFR 3160.

PRINCIPAL PURPOSE: The information is used to: (1) Evaluate, when appropriate, approve applications, and report completion of subsequent well operations, on a Federal or Indian lease; and (2) document for administrative use, information for the management, disposal and use of National Resource lands and resources, such as: (a) evaluating the equipment and procedures to be used during a proposed subsequent well operation and reviewing the completed well operations for compliance with the approved plan; (b) requesting and granting approval to perform those actions covered by 43 CFR 3162.3-2, 3162.3-3, and 3162.3-4; (c) reporting the beginning or resumption of production, as required by 43 CFR 3162.4-1(c)and (d) analyzing future applications to drill or modify operations in light of data obtained and methods used.

ROUTINE USES: Information from the record and/or the record will be transferred to appropriate Federal, State, local or foreign agencies, when relevant to civil, criminal or regulatory investigations or prosecutions in connection with congressional inquiries or to consumer reporting agencies to facilitate collection of debts owed the Government.

EFFECT OF NOT PROVIDING THE INFORMATION: Filing of this notice and report and disclosure of the information is mandatory for those subsequent well operations specified in 43 CFR 3162.3-2, 3162.3-3, 3162.3-4.

The Paperwork Reduction Act of 1995 requires us to inform you that:

The BLM collects this information to evaluate proposed and/or completed subsequent well operations on Federal or Indian oil and gas leases.

Response to this request is mandatory.

The BLM would like you to know that you do not have to respond to this or any other Federal agency-sponsored information collection unless it displays a currently valid OMB control number.

BURDEN HOURS STATEMENT: Public reporting burden for this form is estimated to average 8 hours per response, including the time for reviewing instructions, gathering and maintaining data, and completing and reviewing the form. Direct comments regarding the burden estimate or any other aspect of this form to U.S. Department of the Interior, Bureau of Land Management (1004-0137), Bureau Information Collection Clearance Officer (WO-630), 1849 C St., N.W., Mail Stop 401 LS, Washington, D.C. 20240

(Form 3160-5, page 2)

Additional Information

Batch Well Data

RIPPLE 32 FED COM 731H, US Well Number: 3001550133, Case Number: NMNM0437880, Lease Number: NMNM0437880, Operator:EOG RESOURCES INCORPORATED

RIPPLE 32 FED COM 714H, US Well Number: 3001550132, Case Number: NMNM0437880, Lease Number: NMNM0437880, Operator:EOG RESOURCES INCORPORATED

RIPPLE 32 FED COM 733H, US Well Number: 3001550134, Case Number: NMNM0437880, Lease Number: NMNM0437880, Operator:EOG RESOURCES INCORPORATED

RIPPLE 32 FED COM 735H, US Well Number: 3001550131, Case Number: NMNM0437880, Lease Number: NMNM0437880 Operator:EOG RESOURCES INCORPORATED

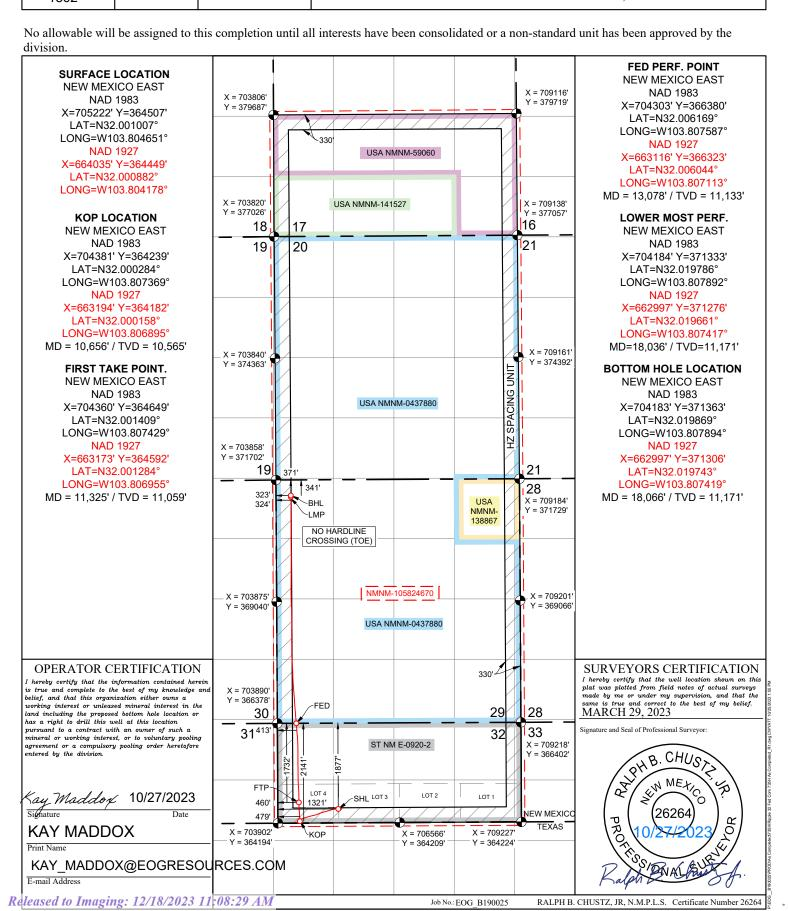
DISTRICT I
1625 N, French Dr., Hobbs, NM 88240
Phone: (575) 393-0161 Fax: (575) 393-0720
DISTRICT II
811 S. First St., Artesia, NM 88210
Phone: (575) 748-1283 Fax: (575) 748-9720
DISTRICT III
1060 Rio Brazos Rd., Aztec, NM 87410
Phone: (505) 334-6178 Fax: (505) 334-6170
DISTRICT IV

State of New Mexico Energy, Minerals & Natural Resources Department OIL CONSERVATION DIVISION 1220 South St. Francis Dr. Santa Fe, New Mexico 87505

Form C-102 Revised August 1, 2011 Submit one copy to appropriate District Office

AS-COMPLETED

API Number 30-015- 50131			9822	Pool Code		PURPLE SAGE; WOLFCAMP (GAS)					
Property Code 98220			Property Name Well Number RIPPLE 32 FED COM 735H								
OGRID N 7377			Operator Name Elevation EOG RESOURCES, INC. 3104'								
		Surface Location									
UL or lot no.	Section	Township	Range	Lot Idn	Feet fro	om the	North/South line	Feet from the	East/West line	County	
4	32	26 S	31 E		187	77	NORTH	1321	WEST	EDDY	
	-	•	Botte	om Hol	e Location	If Diffe	rent From Surfac	ce	•		
UL or lot no.	Section	Township	Range	Lot Idn	Feet fro	om the	North/South line	Feet from the	East/West line	County	
D	29	26 S	31 E		34	.1	NORTH	323	WEST	EDDY	
Dedicated Acres	Joint or	Infill	Consolidated Code Order No. PENDING COM AGREEMENT NMNM-105824670; NSP-2171								



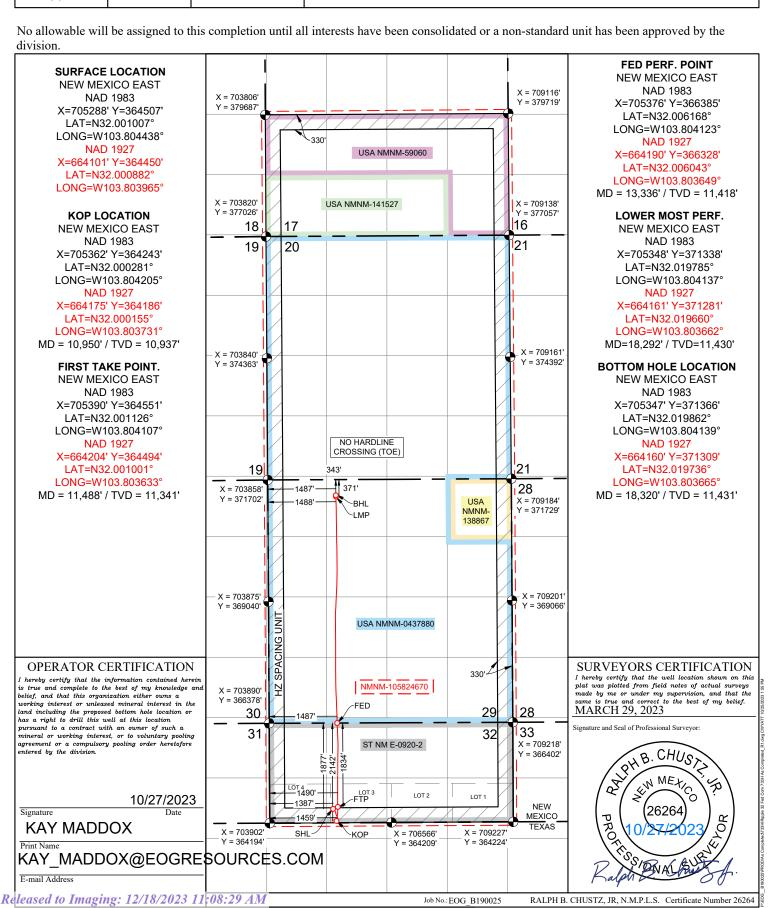
DISTRICT I
1625 N. French Dr., Hobbs, NM 88240
Phone: (575) 393-6161 Fax: (575) 393-0720
DISTRICT II
811 S. First St., Artesia, NM 88210
Phone: (575) 748-1283 Fax: (575) 748-9720
DISTRICT III
1000 Rio Brazos Rd., Aztec, NM 87410
Phone: (505) 334-6178 Fax: (505) 334-6170
DISTRICT IV

State of New Mexico Energy, Minerals & Natural Resources Department OIL CONSERVATION DIVISION 1220 South St. Francis Dr. Santa Fe, New Mexico 87505

Form C-102 Revised August 1, 2011 Submit one copy to appropriate District Office

XXX AMENDED REPORT AS-COMPLETED

30-015- 50134			98220 Pool Code PURPLE SAGE; WOLFCAMP (GAS)						
	Property Code 332916		Property Name Well Number RIPPLE 32 FED COM 733H						
3329	10				RIPPLE 32 FED	COM		733H	1
OGRID N	lo.				Operator Name			Elevat	ion
7377				EC	OG RESOURCE	ES, INC.		310	4'
Surface Location									
UL or lot no.	Section	Township	Range	Lot Idn	Feet from the	North/South line	Feet from the	East/West line	County
3	32	26 S	31 E		1877	NORTH	1387	WEST	EDDY
			Botte	om Hole	Location If Diff	erent From Surfac	ce	•	•
UL or lot no.	Section	Township	Range	Lot Idn	Feet from the	North/South line	Feet from the	East/West line	County
С	29	26 S	31 E		343	NORTH	1487	WEST	EDDY
Dedicated Acres	Joint or	Infill	Consolidated Coo	de Ord	er No.	•	•	•	•
1862	1862 PENDING COM AGREEMENT NMNM-105824670; NSP-2171								



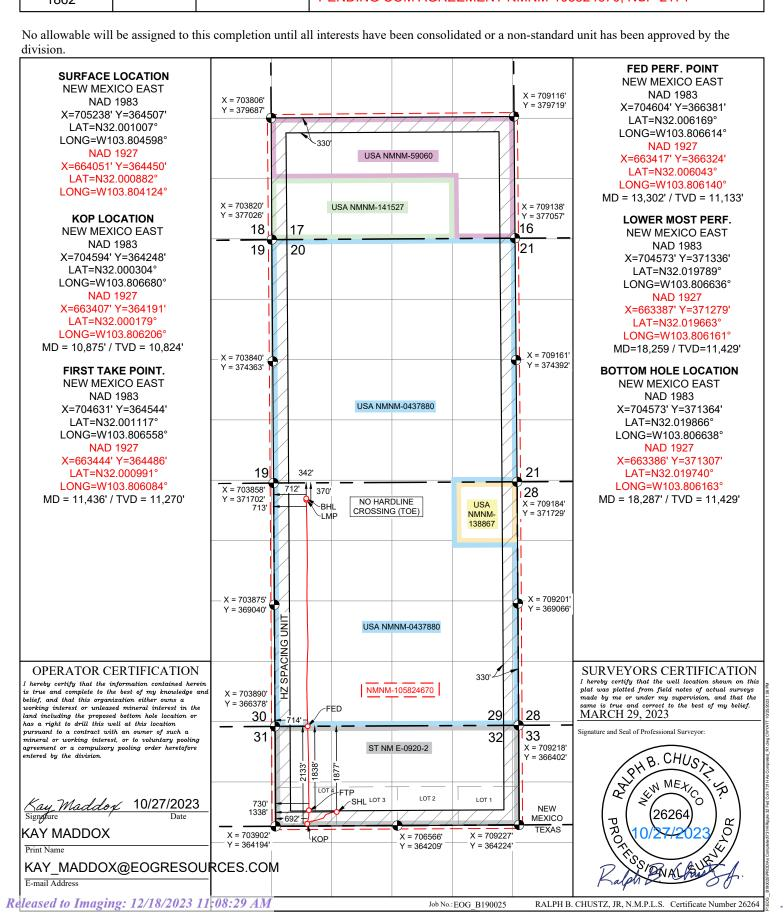
DISTRICT I
1625 N. French Dr., Hobbs, NM 88240
Phone: (575) 393-6161 Fax: (575) 393-0720
DISTRICT II
811 S. First St., Artesia, NM 88210
Phone: (575) 748-1283 Fax: (575) 748-9720
DISTRICT III
1000 Rio Brazos Rd., Aztec, NM 87410
Phone: (505) 334-6176 Fax: (505) 334-6170
DISTRICT IV

State of New Mexico Energy, Minerals & Natural Resources Department OIL CONSERVATION DIVISION 1220 South St. Francis Dr. Santa Fe, New Mexico 87505

Form C-102 Revised August 1, 2011 Submit one copy to appropriate District Office

XXX AMENDED REPORT
AS-COMPLETED

API Number 30-015- 50133			9	98220 PURPLE SAGE;WOLFCAM						
	Property Code 332916		Property Name Well Number RIPPLE 32 FED COM 731H							
0GRID N 7377			Operator Name Elevation EOG RESOURCES, INC. 3104'							
Surface Location										
UL or lot no.	Section	Township	Range	Lot Idn	Feet from the	North/South line	Feet from the	East/West line	County	
3	32	26 S	31 E		1877	NORTH	1338	WEST	EDDY	
		•	Bott	om Hole	Location If Diff	erent From Surfac	ce			
UL or lot no.	Section	Township	Range	Lot Idn	Feet from the	North/South line	Feet from the	East/West line	County	
D	29	26 S	31 E		342	NORTH	712	WEST	EDDY	
Dedicated Acres	Joint or	Infill	Consolidated Coo	de Ord	er No.			•		
1862			PENDING COM AGREEMENT NMNM-105824670; NSP-2171							



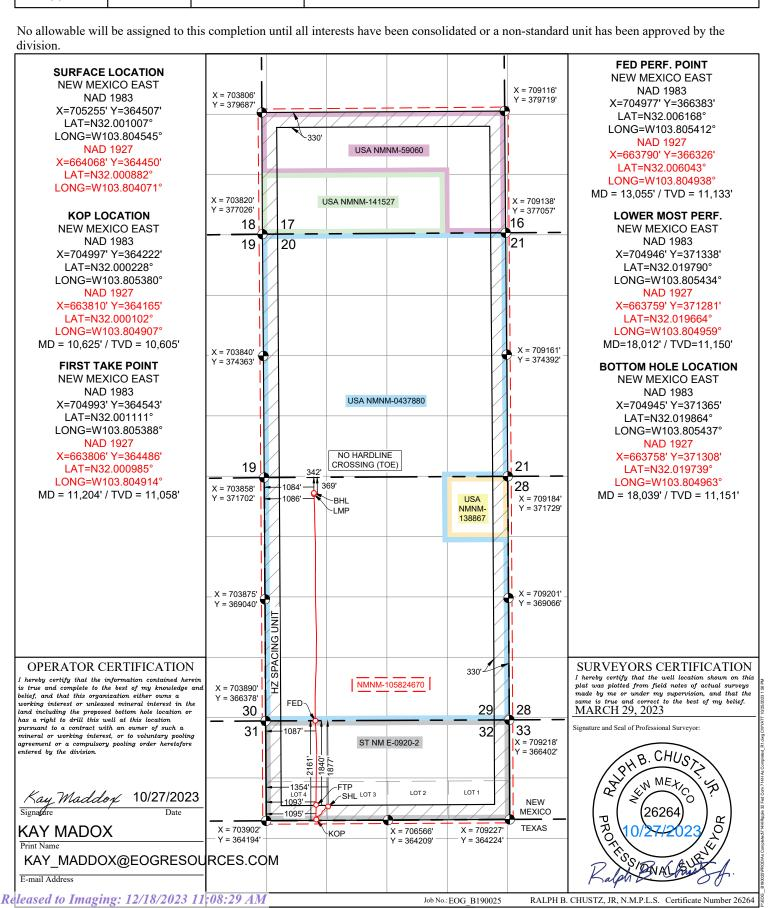
DISTRICT I
1625 N. French Dr., Hobbs, NM 88240
Phone: (575) 393-6161 Fax: (575) 393-0720
DISTRICT II
811 S. First St., Artesia, NM 88210
Phone: (575) 748-1283 Fax: (575) 748-9720
DISTRICT III
1000 Rio Brazos Rd., Aztec, NM 87410
Phone: (505) 334-6178 Fax: (505) 334-6170
DISTRICT IV

State of New Mexico
Energy, Minerals & Natural Resources Department
OIL CONSERVATION DIVISION
1220 South St. Francis Dr.
Santa Fe, New Mexico 87505

Form C-102 Revised August 1, 2011 Submit one copy to appropriate District Office

XXX AMENDED REPORT AS-COMPLETED

30-015- 50132			98	PURPLE SAGE; WOLFCAMP (GAS)					
Property C	ode		Property Name Well Number						
332916				ŀ	RIPPLE 32 FED	COM		714	1
OGRID N	lo.				Operator Name			Elevat	ion
7377			EOG RESOURCES, INC. 3104'						4'
Surface Location									
UL or lot no.	Section	Township	Range	Lot Idn	Feet from the	North/South line	Feet from the	East/West line	County
3	32	26 S	31 E		1877	NORTH	1354	WEST	EDDY
			Botte	om Hole	Location If Diff	erent From Surfac	ce	•	•
UL or lot no.	Section	Township	Range	Lot Idn	Feet from the	North/South line	Feet from the	East/West line	County
D	29	26 S	31 E		342	NORTH	1084	WEST	EDDY
Dedicated Acres	Joint or	Infill	Consolidated Coo	de Ord	ler No.	•	•	•	•
1862	1862 PENDING COM AGREEMENT NMNM-105824670; NSP-2171								



District I
1625 N. French Dr., Hobbs, NM 88240
Phone: (575) 393-6161 Fax: (575) 393-0720

District II 811 S. First St., Artesia, NM 88210 Phone: (575) 748-1283 Fax: (575) 748-9720

District III 1000 Rio Brazos Rd., Aztec, NM 87410 Phone:(505) 334-6178 Fax:(505) 334-6170

1220 S. St Francis Dr., Santa Fe, NM 87505 Phone:(505) 476-3470 Fax:(505) 476-3462

State of New Mexico Energy, Minerals and Natural Resources Oil Conservation Division 1220 S. St Francis Dr. **Santa Fe, NM 87505**

CONDITIONS

Action 295658

CONDITIONS

Operator:	OGRID:
EOG RESOURCES INC	7377
P.O. Box 2267	Action Number:
Midland, TX 79702	295658
	Action Type:
	[C-103] NOI Change of Plans (C-103A)

CONDITIONS

Created By	Condition	Condition Date
dmcclure	None	12/18/2023