

U.S. Department of the Interior
BUREAU OF LAND MANAGEMENT

Well Name	Well Number	US Well Number	Lease Number	Case Number	Operator
RIPPLE 32 FED	714H	3001550132	NMNM0437880	NMNM0437880	EOG
RIPPLE 32 FED	733H	3001550134	NMNM0437880	NMNM0437880	EOG
RIPPLE 32 FED	731H	3001550133	NMNM0437880	NMNM0437880	EOG
RIPPLE 32 FED	735H	3001550131	NMNM0437880	NMNM0437880	EOG

# **Subsequent Report**

Sundry ID: 2765437

Type of Submission: Subsequent Report Type of Action: Other

Date Sundry Submitted: 12/11/2023 Time Sundry Submitted: 11:54

**Date Operation Actually Began:** 05/24/2023

**Actual Procedure:** Please reference the attached amended C-102 plats for these 4 wells depicting the new larger updated 1862-acre Spacing Unit boundary

# **SR Attachments**

### **Actual Procedure**

C\_102\_AMENDED\_Ripple\_32\_Fed\_Com\_735H\_As\_Completed\_20231211115333.pdf

C\_102\_AMENDED\_Ripple\_32\_Fed\_Com\_733H\_As\_Completed\_20231211115324.pdf

 $C\_102\_AMENDED\_Ripple\_32\_Fed\_Com\_731H\_As\_Completed\_20231211115312.pdf$ 

 $C\_102\_AMENDED\_Ripple\_32\_Fed\_Com\_714H\_As\_Completed\_20231211115303.pdf$ 

# **Operator**

I certify that the foregoing is true and correct. Title 18 U.S.C. Section 1001 and Title 43 U.S.C. Section 1212, make it a crime for any person knowingly and willfully to make to any department or agency of the United States any false, fictitious or fraudulent statements or representations as to any matter within its jurisdiction. Electronic submission of Sundry Notices through this system satisfies regulations requiring a

Operator Electronic Signature: KAY MADDOX Signed on: DEC 11, 2023 11:54 AM

Name: EOG RESOURCES INCORPORATED

Title: Regulatory Specialist

Street Address: 5509 CHAMPIONS DR.

City: MIDLAND State: TX

Phone: (432) 638-8475

Email address: KAY\_MADDOX@EOGRESOURCES.COM

**Field** 

**Representative Name:** 

**Street Address:** 

City: State: Zip

Phone:

**Email address:** 

# **BLM Point of Contact**

**BLM POC Name:** KEITH P IMMATTY **BLM POC Title:** ENGINEER

BLM POC Phone: 5759884722 BLM POC Email Address: KIMMATTY@BLM.GOV

**Disposition:** Accepted **Disposition Date:** 12/13/2023

Signature: Keith Immatty

Form 3160-5 (June 2019)

# UNITED STATES DEPARTMENT OF THE INTERIOR

~		*
		Expires: October 31, 202
		FORM APPROVED OMB No. 1004-0137

5. Lease	e Serial	No.

BURE	AU OF LAND MANAGEMENT	6. If Indian, Allottee or Tribe Name				
	OTICES AND REPORTS ON Worm for proposals to drill or to					
	lse Form 3160-3 (APD) for suc					
	RIPLICATE - Other instructions on page	7. If Unit of CA/Agreement, Name and/or No.				
1. Type of Well  Oil Well  Gas We	ell Other		8. Well Name and No.			
2. Name of Operator			9. API Well No.			
3a. Address	3b. Phone No.	(include area code)	10. Field and Pool or I	Exploratory Area		
4. Location of Well (Footage, Sec., T.,R.	,M., or Survey Description)		11. Country or Parish,	State		
12. CHEC	CK THE APPROPRIATE BOX(ES) TO INC	DICATE NATURE OF NOTI	ICE, REPORT OR OTH	IER DATA		
TYPE OF SUBMISSION		TYPE OF AC	TION			
Notice of Intent	Acidize Deep Alter Casing Hydra	_	uction (Start/Resume) amation	Water Shut-Off Well Integrity		
Subsequent Report	Casing Repair New	Construction Reco	omplete	Other		
			porarily Abandon			
Final Abandonment Notice	Convert to Injection Plug Peration: Clearly state all pertinent details, in		er Disposal	1 1		
	ns. If the operation results in a multiple com ces must be filed only after all requirements					
14. I hereby certify that the foregoing is t	rue and correct. Name (Printed/Typed)	Title				
		1100				
Signature		Date				
	THE SPACE FOR FEDE	ERAL OR STATE OF	ICE USE			
Approved by						
		Title	I	Date		
	ed. Approval of this notice does not warrant quitable title to those rights in the subject leaduct operations thereon.		or			
	U.S.C Section 1212, make it a crime for an		Ifully to make to any de	partment or agency of the United States		

(Instructions on page 2)

#### **GENERAL INSTRUCTIONS**

This form is designed for submitting proposals to perform certain well operations and reports of such operations when completed as indicated on Federal and Indian lands pursuant to applicable Federal law and regulations. Any necessary special instructions concerning the use of this form and the number of copies to be submitted, particularly with regard to local area or regional procedures and practices, are either shown below, will be issued by or may be obtained from the local Federal office.

#### SPECIFIC INSTRUCTIONS

*Item 4* - Locations on Federal or Indian land should be described in accordance with Federal requirements. Consult the local Federal office for specific instructions.

Item 13: Proposals to abandon a well and subsequent reports of abandonment should include such special information as is required by the local Federal office. In addition, such proposals and reports should include reasons for the abandonment; data on any former or present productive zones or other zones with present significant fluid contents not sealed off by cement or otherwise; depths (top and bottom) and method of placement of cement plugs; mud or other material placed below, between and above plugs; amount, size, method of parting of any casing, liner or tubing pulled and the depth to the top of any tubing left in the hole; method of closing top of well and date well site conditioned for final inspection looking for approval of the abandonment. If the proposal will involve **hydraulic fracturing operations**, you must comply with 43 CFR 3162.3-3, including providing information about the protection of usable water. Operators should provide the best available information about all formations containing water and their depths. This information could include data and interpretation of resistivity logs run on nearby wells. Information may also be obtained from state or tribal regulatory agencies and from local BLM offices.

#### **NOTICES**

The privacy Act of 1974 and the regulation in 43 CFR 2.48(d) provide that you be furnished the following information in connection with information required by this application.

AUTHORITY: 30 U.S.C. 181 et seq., 351 et seq., 25 U.S.C. 396; 43 CFR 3160.

PRINCIPAL PURPOSE: The information is used to: (1) Evaluate, when appropriate, approve applications, and report completion of subsequent well operations, on a Federal or Indian lease; and (2) document for administrative use, information for the management, disposal and use of National Resource lands and resources, such as: (a) evaluating the equipment and procedures to be used during a proposed subsequent well operation and reviewing the completed well operations for compliance with the approved plan; (b) requesting and granting approval to perform those actions covered by 43 CFR 3162.3-2, 3162.3-3, and 3162.3-4; (c) reporting the beginning or resumption of production, as required by 43 CFR 3162.4-1(c)and (d) analyzing future applications to drill or modify operations in light of data obtained and methods used.

ROUTINE USES: Information from the record and/or the record will be transferred to appropriate Federal, State, local or foreign agencies, when relevant to civil, criminal or regulatory investigations or prosecutions in connection with congressional inquiries or to consumer reporting agencies to facilitate collection of debts owed the Government.

EFFECT OF NOT PROVIDING THE INFORMATION: Filing of this notice and report and disclosure of the information is mandatory for those subsequent well operations specified in 43 CFR 3162.3-2, 3162.3-3, 3162.3-4.

The Paperwork Reduction Act of 1995 requires us to inform you that:

The BLM collects this information to evaluate proposed and/or completed subsequent well operations on Federal or Indian oil and gas leases.

Response to this request is mandatory.

The BLM would like you to know that you do not have to respond to this or any other Federal agency-sponsored information collection unless it displays a currently valid OMB control number.

**BURDEN HOURS STATEMENT:** Public reporting burden for this form is estimated to average 8 hours per response, including the time for reviewing instructions, gathering and maintaining data, and completing and reviewing the form. Direct comments regarding the burden estimate or any other aspect of this form to U.S. Department of the Interior, Bureau of Land Management (1004-0137), Bureau Information Collection Clearance Officer (WO-630), 1849 C St., N.W., Mail Stop 401 LS, Washington, D.C. 20240

(Form 3160-5, page 2)

### **Additional Information**

### **Batch Well Data**

RIPPLE 32 FED COM 731H, US Well Number: 3001550133, Case Number: NMNM0437880, Lease Number: NMNM0437880, Operator:EOG RESOURCES INCORPORATED

RIPPLE 32 FED COM 714H, US Well Number: 3001550132, Case Number: NMNM0437880, Lease Number: NMNM0437880, Operator:EOG RESOURCES INCORPORATED

RIPPLE 32 FED COM 733H, US Well Number: 3001550134, Case Number: NMNM0437880, Lease Number: NMNM0437880, Operator:EOG RESOURCES INCORPORATED

RIPPLE 32 FED COM 735H, US Well Number: 3001550131, Case Number: NMNM0437880, Lease Number: NMNM0437880 Operator:EOG RESOURCES INCORPORATED

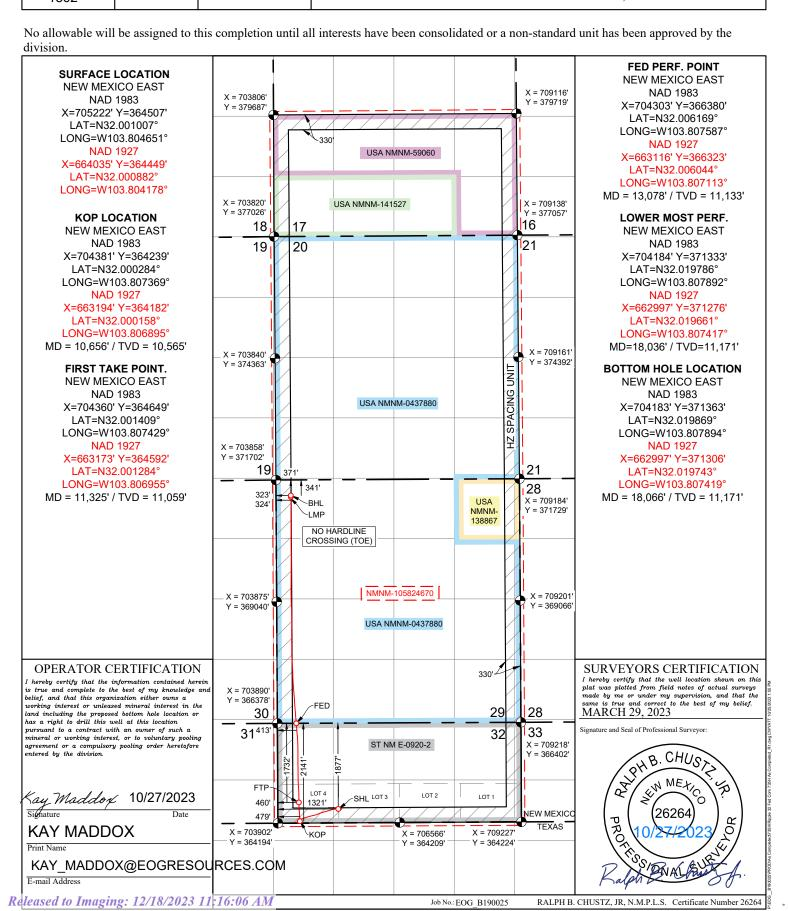
DISTRICT I
1625 N. French Dr., Hobbs, NM 88240
Phone: (575) 393-6161 Fax: (575) 393-0720
DISTRICT II
811 S. First St., Artesia, NM 88210
Phone: (575) 748-1283 Fax: (575) 748-9720
DISTRICT III
1000 Rio Brazos Rd., Aztec, NM 87410
Phone: (505) 334-6178 Fax: (505) 334-6170
DISTRICT IV

# State of New Mexico Energy, Minerals & Natural Resources Department OIL CONSERVATION DIVISION 1220 South St. Francis Dr. Santa Fe, New Mexico 87505

Form C-102 Revised August 1, 2011 Submit one copy to appropriate District Office

XXX AMENDED REPORT
AS-COMPLETED

30-015- 5	PI Number <b>50131</b>	98220 PURPLE SAGE; WOLFCAM					AMP (GAS)			
Property C <b>98220</b>			Property Name RIPPLE 32 FED COM					Well Number		
OGRID N 7377	lo.		Operator Name EOG RESOURCES, INC.						Elevation 3104'	
	Surface Location									
UL or lot no.	Section	Township	Range	Lot Idn	Feet from the	North/South line	Feet from the	East/West line	County	
4	32	26 S	31 E		1877	NORTH	1321	WEST	EDDY	
			Botte	om Hole	Location If Di	fferent From Surfa	ce	•	•	
UL or lot no.	Section	Township	Range	Lot Idn	Feet from the	North/South line	Feet from the	East/West line	County	
D	29	26 S	31 E		341	NORTH	323	WEST	EDDY	
Dedicated Acres	Joint or	Infill	Order No.  PENDING COM AGREEMENT NMNM-105824670; NSP-2171							



DISTRICT I

1625 N. French Dr., Hobbs, NM 88240

Phone: (575) 393-6161 Fax: (575) 393-0720

DISTRICT II

811 S. First St., Artesia, NM 88210

Phone: (575) 748-1283 Fax: (575) 748-9720

DISTRICT III

1000 Rio Brazos Rd., Aztec, NM 87410

Phone: (505) 334-6178 Fax: (505) 334-6170

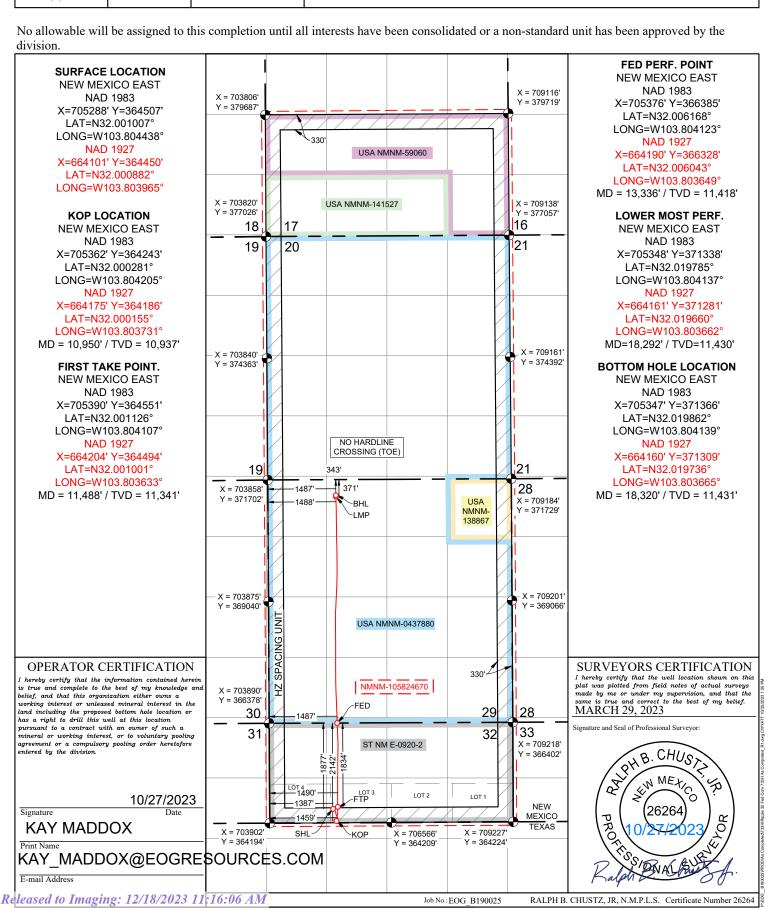
DISTRICT IV

# State of New Mexico Energy, Minerals & Natural Resources Department OIL CONSERVATION DIVISION 1220 South St. Francis Dr. Santa Fe, New Mexico 87505

Form C-102 Revised August 1, 2011 Submit one copy to appropriate District Office

XXX AMENDED REPORT AS-COMPLETED

30-015- 5	PI Number 0134		98220	Pool Code		PURPLE SAGE;WOLFCAMP (GAS)				
Property C 3329			Property Name RIPPLE 32 FED COM						mber	
OGRID N 7377			Operator Name EOG RESOURCES, INC.						733H  Elevation 3104'	
	Surface Location									
UL or lot no.	Section	Township	Range	Lot Idn	Feet from the	North/South line	Feet from the	East/West line	County	
3	32	26 S	31 E		1877	NORTH	1387	WEST	EDDY	
			Botto	om Hole	Location If Diff	erent From Surfac	e		•	
UL or lot no.	Section	Township	Range	Lot Idn	Feet from the	North/South line	Feet from the	East/West line	County	
С	29	26 S	31 E		343	NORTH	1487	WEST	EDDY	
Dedicated Acres	Joint or	Infill	fill Consolidated Code Order No. PENDING COM AGREEMENT NMNM-105824670; NSP-2171							



DISTRICT I

1625 N. French Dr., Hobbs, NM 88240

Phone: (575) 393-6161 Fax: (575) 393-0720

DISTRICT II

811 S. First St., Artesia, NM 88210

Phone: (575) 748-1283 Fax: (575) 748-9720

DISTRICT III

1000 Rio Brazos Rd., Aztec, NM 87410

Phone: (505) 334-6178 Fax: (505) 334-6170

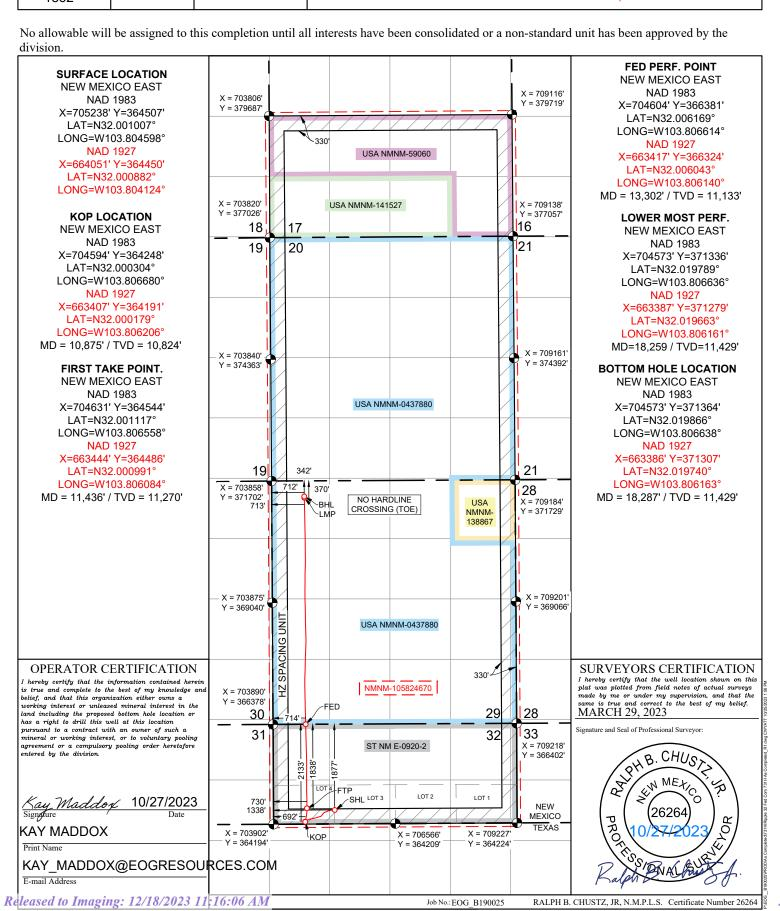
DISTRICT IV

# State of New Mexico Energy, Minerals & Natural Resources Department OIL CONSERVATION DIVISION 1220 South St. Francis Dr. Santa Fe, New Mexico 87505

Form C-102 Revised August 1, 2011 Submit one copy to appropriate District Office

XXX AMENDED REPORT
AS-COMPLETED

30-015- 5	PI Number 0133		98220 PURPLE SAGE;WOLFCAMP (GAS)							
Property C 33291			RIPPL				СОМ	Well Number 731H		
OGRID N 7377			Operator Name EOG RESOURCES, INC.					Elevation 3104'		
	Surface Location									
UL or lot no.	Section	Township	Range	Lot Idn	Feet from th	he	North/South line	Feet from the	East/West line	County
3	32	26 S	31 E		1877		NORTH	1338	WEST	EDDY
			Botto	om Hole	Location If	Differ	ent From Surfac	e	•	
UL or lot no.	Section	Township	Range	Lot Idn	Feet from th	he	North/South line	Feet from the	East/West line	County
D	29	26 S	31 E		342		NORTH	712	WEST	EDDY
Dedicated Acres	Joint or	Infill	Consolidated Code Order No. PENDING COM AGREEMENT NMNM-105824670; NSP-2171							



DISTRICT I

(525 N. French Dr., Hobbs, NM 88240
Phone: (575) 393-6161 Fax: (575) 393-0720

DISTRICT II

811 S. First St., Artesia, NM 88210
Phone: (575) 748-1283 Fax: (575) 748-9720

DISTRICT III

1000 Rio Brazzo Rd., Aztec, NM 87410
Phone: (505) 334-6176

DISTRICT IV

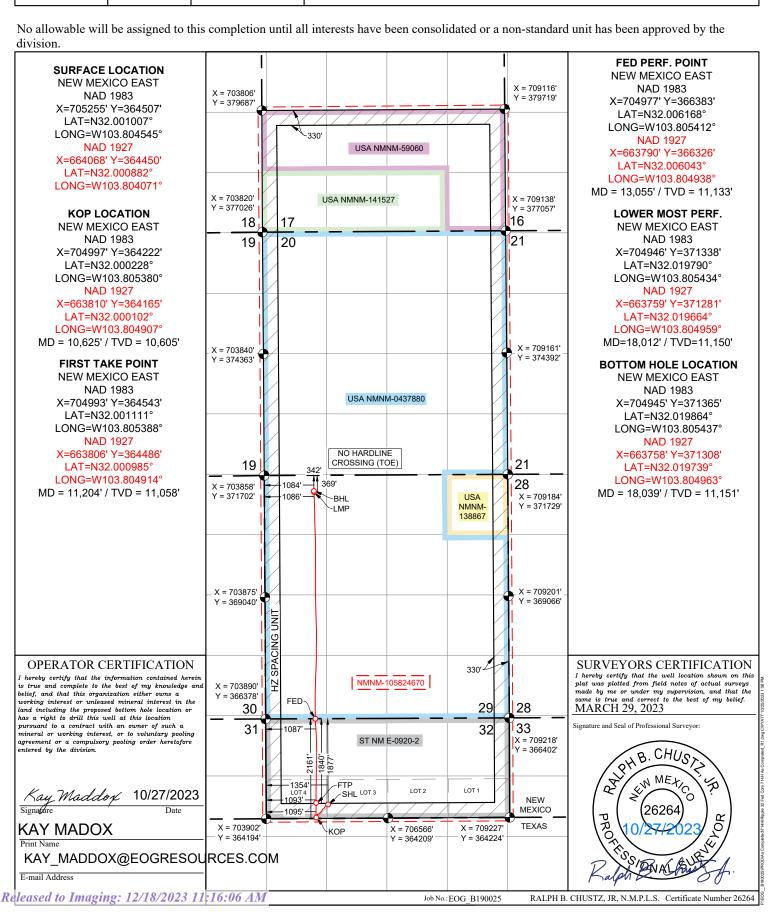
2120 S. St. Engeric Dr., Supt. Ed., NM 87505

# State of New Mexico Energy, Minerals & Natural Resources Department OIL CONSERVATION DIVISION 1220 South St. Francis Dr. Santa Fe, New Mexico 87505

Form C-102 Revised August 1, 2011 Submit one copy to appropriate District Office

XXX AMENDED REPORT AS-COMPLETED

30-015- <sup>A</sup>	PI Number 0132		98220 PURPLE SAGE;WOLFCAMP (GAS)							
Property Co	ode				Property Name	Well Number				
332916				F	RIPPLE 32 FED	COM		714H	1	
OGRID N	0.				Operator Name			Elevati	on	
7377				EC	OG RESOURC	ES, INC.		310	4'	
	Surface Location									
UL or lot no.	Section	Township	Range	Lot Idn	Feet from the	North/South line	Feet from the	East/West line	County	
3	32	26 S	31 E		1877	NORTH	1354	WEST	EDDY	
			Botto	om Hole	Location If Dif	ferent From Surfac	e	•		
UL or lot no.	Section	Township	Range	Lot Idn	Feet from the	North/South line	Feet from the	East/West line	County	
D	29	26 S	31 E		342	NORTH	1084	WEST	EDDY	
Dedicated Acres	Joint or	Infill	Consolidated Cod	le Ord	er No.	•	•		•	
1862			PENDING COM AGREEMENT NMNM-105824670; NSP-2171							



District I
1625 N. French Dr., Hobbs, NM 88240
Phone: (575) 393-6161 Fax: (575) 393-0720

District II 811 S. First St., Artesia, NM 88210 Phone:(575) 748-1283 Fax:(575) 748-9720

District III 1000 Rio Brazos Rd., Aztec, NM 87410

Phone:(505) 334-6178 Fax:(505) 334-6170 1220 S. St Francis Dr., Santa Fe, NM 87505 Phone:(505) 476-3470 Fax:(505) 476-3462 **Energy, Minerals and Natural Resources Oil Conservation Division** 1220 S. St Francis Dr. **Santa Fe, NM 87505** 

**State of New Mexico** 

CONDITIONS

Action 295649

### **CONDITIONS**

Operator:	OGRID:
EOG RESOURCES INC	7377
P.O. Box 2267	Action Number:
Midland, TX 79702	295649
	Action Type:
	[C-103] NOI Change of Plans (C-103A)

#### CONDITIONS

Created By	Condition	Condition Date
dmcclure	None	12/18/2023