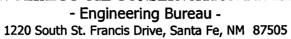
ABOVE THIS LINE FOR DIVISION USE ONLY

### NEW MEXICO OIL CONSERVATION DIVISION





### **ADMINISTRATIVE APPLICATION CHECKLIST**

	THIS CHECKLIST IS MANDATORY FOR ALL ADMINISTRATIVE APPLICATIONS FOR EXCEPTIONS TO DIVISION RULES AND REGULATIONS WHICH REQUIRE PROCESSING AT THE DIVISION LEVEL IN SANTA FE
Appl	ication Acronyms:  [NSL-Non-Standard Location] [NSP-Non-Standard Proration Unit] [SD-Simultaneous Dedication]  [DHC-Downhole Commingling] [CTB-Lease Commingling] [PLC-Pool/Lease Commingling]  [PC-Pool Commingling] [OLS - Off-Lease Storage] [OLM-Off-Lease Measurement]  [WFX-Waterflood Expansion] [PMX-Pressure Maintenance Expansion]  [SWD-Salt Water Disposal] [IPI-Injection Pressure Increase]  [EOR-Qualified Enhanced Oil Recovery Certification] [PPR-Positive Production Response]
[1]	TYPE OF APPLICATION - Check Those Which Apply for [A]  [A] Location - Spacing Unit - Simultaneous Dedication  [A] NSL NSP SD  APR - 7 2003
	Check One Only for [B] or [C]  [B] Commingling - Storage - Measurement  DHC CTB PLC PC OLS OLM
	[C] Injection - Disposal - Pressure Increase - Enhanced Oil Recovery  WFX PMX SWD IPI EOR PPR
	[D] Other: Specify
[2]	NOTIFICATION REQUIRED TO: - Check Those Which Apply, or Does Not Apply  [A] Working, Royalty or Overriding Royalty Interest Owners
	[B] Offset Operators, Leaseholders or Surface Owner
	[C] Application is One Which Requires Published Legal Notice
	[D] Notification and/or Concurrent Approval by BLM or SLO U.S. Bureau of Land Management - Commissioner of Public Lands, State Land Office
	[E] For all of the above, Proof of Notification or Publication is Attached, and/or,
	[F] Waivers are Attached
[3]	SUBMIT ACCURATE AND COMPLETE INFORMATION REQUIRED TO PROCESS THE TYPE OF APPLICATION INDICATED ABOVE.
	CERTIFICATION: I hereby certify that the information submitted with this application for administrative oval is accurate and complete to the best of my knowledge. I also understand that no action will be taken on this ication until the required information and notifications are submitted to the Division.
JE.	Note: Statement must be completed by ap individual with managerial and/or supervisory capacity.  1664 COLE MAN CALL REGULATORY Supv. 4-4-0
Prin	tor Type Name  Signature  Signature  Signature  Signature  Signature  A EGULATORY Supr. 4-4-0:  Title  Date  PCole & br-inc. Com  e-mail Address

SAN JUAN DIVISION

Sent Federal Express April 4, 2003

Mr. Michael Stogner New Mexico Oil Conservation Division 1220 South St. Francis Drive Santa Fe, New Mexico 87504

Re: Fee #100

2180'FNL, 870'FEL, Section 8, T-30-N, R-11-W, San Juan County

30-045-31178

Dear Mr. Stogner:

Burlington Resources is applying for administrative approval of an unorthodox gas well location for the Basin Fruitland Coal.

The subject well was staked at this location July 15, 2002 to be on-pattern for the Fruitland Coal which was prior to Order R-8768C dated October 15, 2002 authorizing increased density. Due to the surrounding densely populated area within the City of Aztec, New Mexico as shown on both the topographic and aerial maps, it is staked at a non-standard location. The dedicated spacing unit for this well is located entirely with the city; therefore, it is planned to utilize the existing Energen Resources Fee #8 Pictured Cliffs/Mesaverde wellpad (30-045-24694) located at 2280'FNL, 790'FEL of Section 8.

The Hartman #1 (30-045-09765) is an Aztec Pictured Cliffs well located at 846'FNL, 2024'FEL in Section 8 which was plugged and abandoned March 5, 1992. This abandoned location was not deemed acceptable due to the proximity to the school grounds as shown on the attached aerial photograph.

The Bird #1 (30-045-09710) is an Aztec Pictured Cliffs well located at 1950'FNL, 1452'FWL in Section 8 which was plugged and abandoned February 9, 1996. This abandoned location was not deemed acceptable due to the proximity to existing housing as shown on the attached aerial photograph.

The Energen Fee #8A (30-045-24693) is a Farmer Fruitland/Aztec Pictured Cliffs/Blanco Mesaverde well located at 950'FNL, 1450'FWL in Section 8 and is being considered for a Fruitland Coal location or recompletion in the northwest quarter in the future.

Production from the Fruitland Coal is to be included in a 320 acre gas spacing and proration unit comprising of the North half of Section 8.

Mr. Michael Stogner Page Two Fee #100

The following attachments are for your review:

- Application for Permit to Drill
- Completed C-102 at referenced location
- Offset operators/owners plat
- Aerial photograph of Section 8 and topographic map

Three copies of this application are being submitted to offset operators/owners by certified mail with a request that they furnish you with a Waiver of Objection, keep one copy for their files and return one copy to this office. Please let me know if you have any questions about this application.

Sincerely,

omos.ory,
BURLINGTON RESOURCES
Signy Cale
Peggy Cole Regulatory Supervisor
Xc: NMOCD – Aztec District Office
WAIVER
V V / 11 V Ing 1 V
The Carr Group hereby waives objection to Burlington Resources' application for a non-standard location for the Fee #100 as proposed above.
By: Date:

### District I 1625 N. French Dr., Hobbs, NM 88240-District II 1301 W. Grand Avenue, Artesia, NM 88210 District III 1000 Rio Brazos Road, Aztec, NM 87410 District IV 1220 S. St. Francis Dr., Santa Fe, NM 87505

### State of New Mexico **Energy Minerals and Natural Resources**

Form C-101 Revised March 17, 1999

Oil Conservation Division 18 1220 South St. Francis Dr. Santa Fe, NM 87505 AUG 2002

Submit to appropriate District Office State Lease - 6 Copies

Fee Lease - 5 Copies

	A DD	I ICATION	LEOD DEDA	ut to	nnii	וואסן פוס ז	F.,		THOMACK W			ENDED REPORT
	APP	. 1	Operator Name a on Resources Oil PO Box 4	und Addre & Gas Co	ess		10	SPEN, H		145	Number	
			Farmington, N					13 E	380 045 -	37	778	,
<sup>3</sup> Prope			<sup>5</sup> I	Property Name								
	7013	I			7 Su	rface Loc	ation		· · · · · · · ·	L	10	
UL or lot no.	Section	Township	Range	1		1		South line	Feet from the	East/West line		County
Н	8	30N	11W			2180	N	orth	870	East		San Juan
		8	Proposed I	Botton	n Hole	Location	If Diffe	rent Fr	om Surface			
UL or lot no.	Section	Township	Range	Lot	ldn			South line	Feet from the	East/We	st line	County
	<b>I</b>		roposed Pool 1						<sup>10</sup> Prop	osed Pool 2	2	- 1000
		Basi	n Fruitland Coal									
	Type Code		12 Well Type Code	2		13 Cable/Rotar	/Rotary 14 Lease Type Code P			15 Ground Level Elevation 5617'		
<sup>16</sup> N	fultiple N		<sup>17</sup> Proposed Depth 2059'	17 Proposed Depth		18 Formation Fruitland Coa			19 Contractor unknown		20 Spud Date unknown	
		······································		Propos		sing and (		Progra			-	
Hole S	ize	Casir	ng Size		g weight/	·	Setting D	_	Sacks of Ce	ment	-	Estimated TOC
9-7/			7"		20.0#		120		32 cu.			
6-1/	4"	4-1	4-1/2"		10.5#		2059'		317 cu.	Ft.	t. surface	
Describe the	blowout pr		ram, if any. Use				give the da	ta on the p	present productive z	one and pi	roposed i	new productive zone.
	$\overline{}$		given above is tr	ue and co	omplete to	o the	·	OIL (	CONSERVA	LION I	DIVIS	ION
best of my ki	nowledge a	nd belief.	ale			App	Approved by:					
Printed name	: Peggy Co	le				Titl	): 	- AFTIT	Y ME & GAS 18	and the	PINT.	A i
Title: Regulatory Supervisor							Approval Date: AUG 20 2002 Expiration Date UG 20 2003					
Date: 8-19-02 Phone: (505) 326-9700							Conditions of Approval:					
•	, ,					Atta	ched					

DISTRICT 1 1625 N. Franch Dr., Hobbs, N.M. 88240

### State of New Mexico Energy, Minerals & Natural Resources Department

Form C-102 Revised August 15, 2000

811 South First, Artesia, N.M. 88210

1000 Rio Brazos Rd., Astec, N.M. 87410

OIL CONSERVATION DIVISION 2040 South Pacheco Santa Fe, NM 87505

Submit to Appropriate District Office State Lease - 4 Copies Fee Lease - 3 Copies


☐ AMENDED REPORT

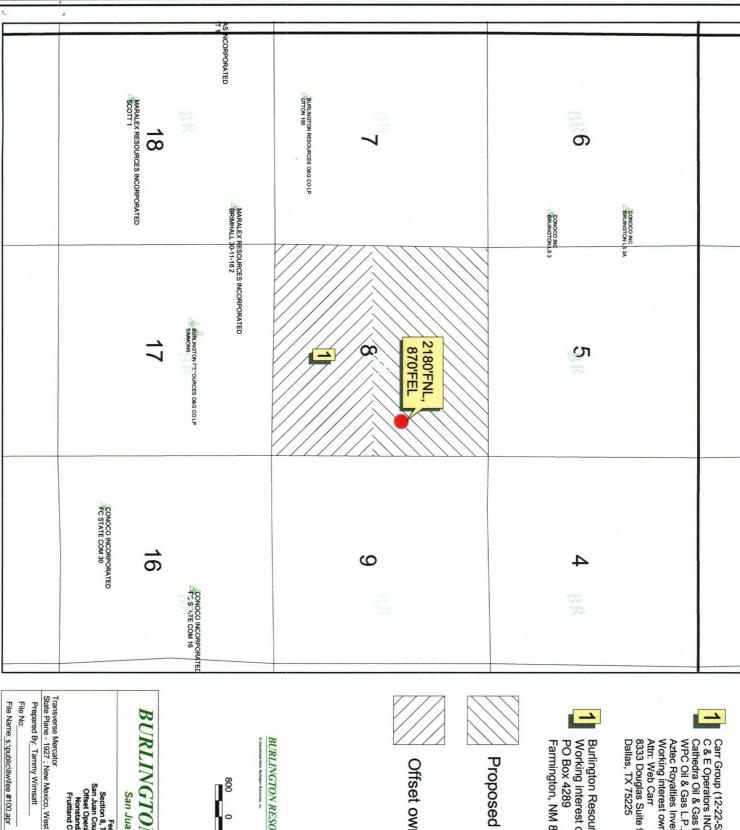
DISTRICT IV

MAN DOMEN LECTO	co, Banta	Fe, MM 670U	,							
		V	VELL L	OCATIO	N AND AC	REAGE DEDI	CATION PI	TA		
30-045-	Number		716	9						
<sup>4</sup> Property C	ode		Property Name							
7013	}		'	100						
OGRID No				Elevation						
14538		BURLINGTON RESOURCES OIL AND GAS, INC.							5617'	
					10 Surface	Location				
UL or lot no.	Section	Township	Range	Lot Idn	Feet from the	North/South line	Feet from the	East/West line	County	
Н	8	30-N	11-W		2180'	NORTH	870'	EAST	SAN JUAN	

					<sup>10</sup> Surface	Location		·_		
UL or lot no.	Section	Township	Range	Lot Idn	Feet from the	North/South line	Feet from the	East/West line	County	
H ·	8	30-N	11-W		2180'	NORTH	870'	EAST	SAN JUAN	
			11 Bott	om Hole	Location I	f Different Fr	om Surface		,	
UL or lot no.	Section	Township	Range	Lot idn	Feet from the	North/South line	Feet from the	Rest/West line	County	
Dedicated Acres District or Infill					<sup>34</sup> Consolidation (	Code	*Order No.			
N/320		•								
NO ALLOW	ABLE W	ILL BE	ASSIGNE		S COMPLETION	ON UNTIL ALL	INTERESTS		ONSOLIDATE	

OR A NON-STANDARD UNIT HAS BEEN APPROVED BY THE DIVISION





Carr Group (12-22-52 Corp., Sadaca L.C., C & E Operators INC., W. Plack Carr Company, Cathedra Oil & Gas LLC, Peregrine Royalties INC., WPC Oil & Gas L.P., CN Holdings INC., Aztec Royalties Investments INC.)
Working interest owners Attn: Web Carr 8333 Douglas Suite 950
Dallas, TX 75225

Working interest owner PO Box 4289 Farmington, NM 87499-4289 Burlington Resources Oil & Gas Company LP

Proposed well

Offset owner



BURLINGTON RESOURCES PLAT



### **BURLINGTON RESOURCES**

San Juan Division

Fee #100
Section 8, T-30-4, R-11-W
San Juan County, New Mexico
Offset Operator/Owner Plat
Nonstandard Location
Fruitland Coal Formation

1:28755

Revised: Date: 02/05/2003 Re:

Fee #100

2180'FNL, 870'FEL, Section 8, T-30-N, R-11-W, San Juan County

30-045-31178

I hereby certify that the following offset operators/owners have been mailed notification of our application for non-standard location.

Carr Group Working Interest Owners Att: Web Carr 8333 Douglas Suite 950 Dallas, TX 75225

Peggy Cole

Regulatory Supervisor Burlington Resources



# P2000 Wells By Formation FRUITLAND PICTURED CLIFFS MESAVERDE DAKOTA

- Sections
- 2180'FNL, 870'FEL
- Half-section line







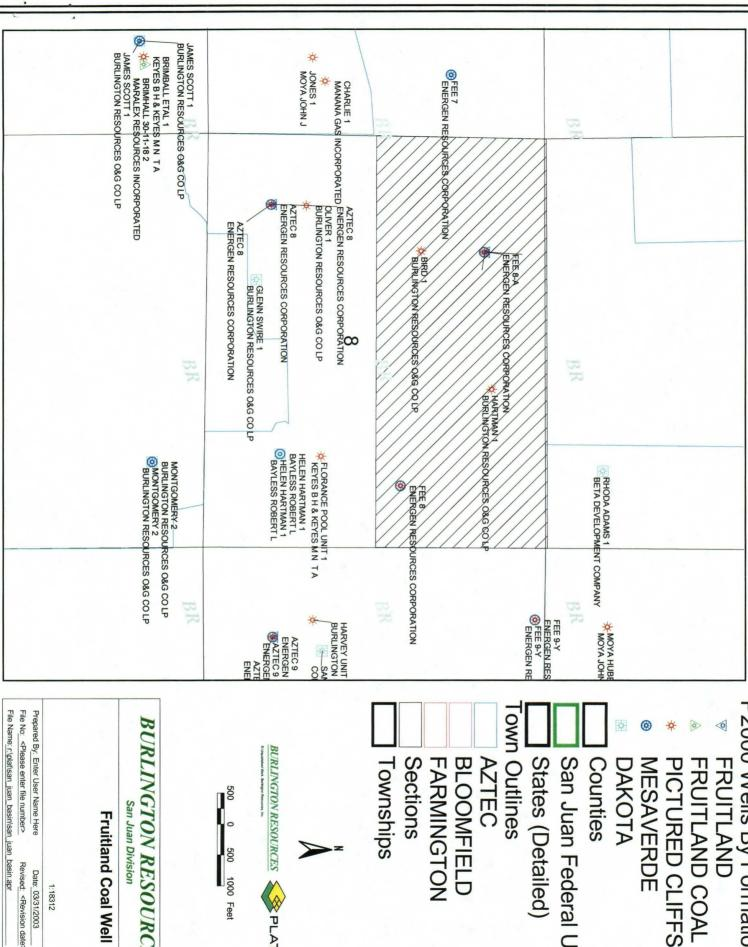
## BURLINGTON RESOURCES

San Juan Division

1:10146

Prepared By: Tammy Wimsatt Date: 03/06/2003

File Name: s:\public\tlw\fee100aerial.apr



## P2000 Wells By Formation

- FRUITLAND
- FRUITLAND COAL
- **MESAVERDE**
- San Juan Federal Units
- BLOOMFIELD
- Townships







1000 Feet

### **BURLINGTON RESOURCES**

San Juan Division

**Fruitland Coal Well** 

1:18312

Date: 03/31/2003

Revised: <Revision date>

