LOGGED IN /07/2013

TYPE NSL

ABOVE THIS LINE FOR DIVISION USE ONLY

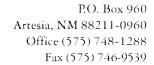
NEW MEXICO OIL CONSERVATION DIVISION - Engineering Bureau - 1220 South St. Francis Drive, Santa Fe

PRG1321960914

6848

		1220 South St. Flancis Drive, Sant	a Fe, NW 07505	
		ADMINISTRATIVE APPL	ICATION CHECKLIS	T
THI	S CHECKLIST IS MA	NDATORY FOR ALL ADMINISTRATIVE APPLICA WHICH REQUIRE PROCESSING AT TH		RULES AND REGULATIONS
A pplica	[DHC-Dow [PC-Po		roration Unit] [SD-Simultaneous mmingling] [PLC-Pool/Lease Co torage] [OLM-Off-Lease Measu ressure Maintenance Expansio njection Pressure Increase]	om m ingling] rement] n]
[1]	TYPE OF AP [A]	PLICATION - Check Those Which Ap Location - Spacing Unit - Simultaneo NSL NSP SD		Mack Energy Eexpired API No. 30-305-64098/ 31212011
	Check [B]	One Only for [B] or [C] Commingling - Storage - Measureme DHC CTB PLC	nt PC OLS OLM	
	[C]	Injection - Disposal - Pressure Increased WFX PMX SWD	se - Enhanced Oil Recovery IPI	
	[D]	Other: Specify	···	
[21	NOTIFICATI [A]	ON REQUIRED TO: - Check Those Working, Royalty or Overriding		ply -5 ⊃ 00D
	[B]	Offset Operators, Leaseholders of	or Surface Owner	2: 2 ^v
	[C]	Application is One Which Requi	res Published Legal Notice	<i>c</i>
	[D]	Notification and/or Concurrent A U.S. Bureau of Land Management - Commissioner		
	[E]	For all of the above, Proof of No	tification or Publication is Attacl	ned, and/or,
	[F]	Waivers are Attached		
[31		CURATE AND COMPLETE INFOR TION INDICATED ABOVE.	MATION REQUIRED TO PR	OCESS THE TYPE
	al is accurate a	FION: I hereby certify that the informand complete to the best of my knowled quired information and notifications are	lge. I also understand that no act	
	Note: S	Statement must be completed by an individua	l with managerial and/or supervisory	capacity.
	V. Sherrell Type Name	Signature W. Shenell	Production Clerk Title	8-2-20/3 Date

jerrys@mec.com e-mail Address





Oil Conservation Division Attn: David Brooks 1220 South St. Francis Dr. Santa Fe, NM 87505

Dear Mr. Brooks:

Mack Energy respectfully requests an administrative approval without notice and hearing of the following unorthodox well location.

The well location and legal description is as follows:

Calgary Federal #4 NMNM-4433 1537 FNL & 452 FEL Sec. 25, T15S, R28E Chaves County, New Mexico

The well will be drilled and completed in the San Andres formation in the Round Tank; San Andres Pool.

Attached to this application are the following exhibits.

- A.) Well location and acreage dedication plat (form C-102) (Exhibit A).
- B.) A plat showing the proposed unorthodox locations, the respective proration units, and the offsetting proration units (Exhibit B).

This well is located in the SENE of Sec.25 T15S R28E. The well is encroaching the NENE of Sec 25 T15S R28E, all of which is owned by Mack Energy Corporation. The location was moved at the request of BLM Surface Protection Specialist. The original location would have impacted an arroyo. This location was permitted and built in 2009. We are now in the process of re-permitting this location.

Thank you for your assistance in this matter. If you have any questions, please feel free to call.

Sincerely,

MACK ENERGY CORPORATION

Tung W. Shewell

Jerry W. Sherrell Production Clerk

JWS/ Enclosures DISTRICT I 1725 N. FRYNCH DM., HOBBS, NM 86240

Energy, Minerals and Natural Resources Department

Form C-102

Revised October 12, 2005 Submit to Appropriate District Office

DISTRICT II
1301 W. GRAND AVENUE, ARTESIA, NN 88210

OIL CONSERVATION DIVISION 1220 SOUTH ST. FRANCIS DR. Santa Fe, New Mexico 87505

State Lease - 4 Copies Fee Lease - 3 Copies

DISTRICT IV

DISTRICT III

1000 Rio Brazos Rd., Aztec, NM 87410

1220 S. ST. PRANCIS DR., SANTA PE, NM 875	WELL LOCATION AND	ACREAGE DEDICATION PLAT	☐ AMENDED REPORT	
API Number	Pool Code 52770			
Property Code	-	Property Name CALGARY FEDERAL		
OGRID No.	•	retor Name Y CORPORATION	Elevation 3699'	

Surface Location

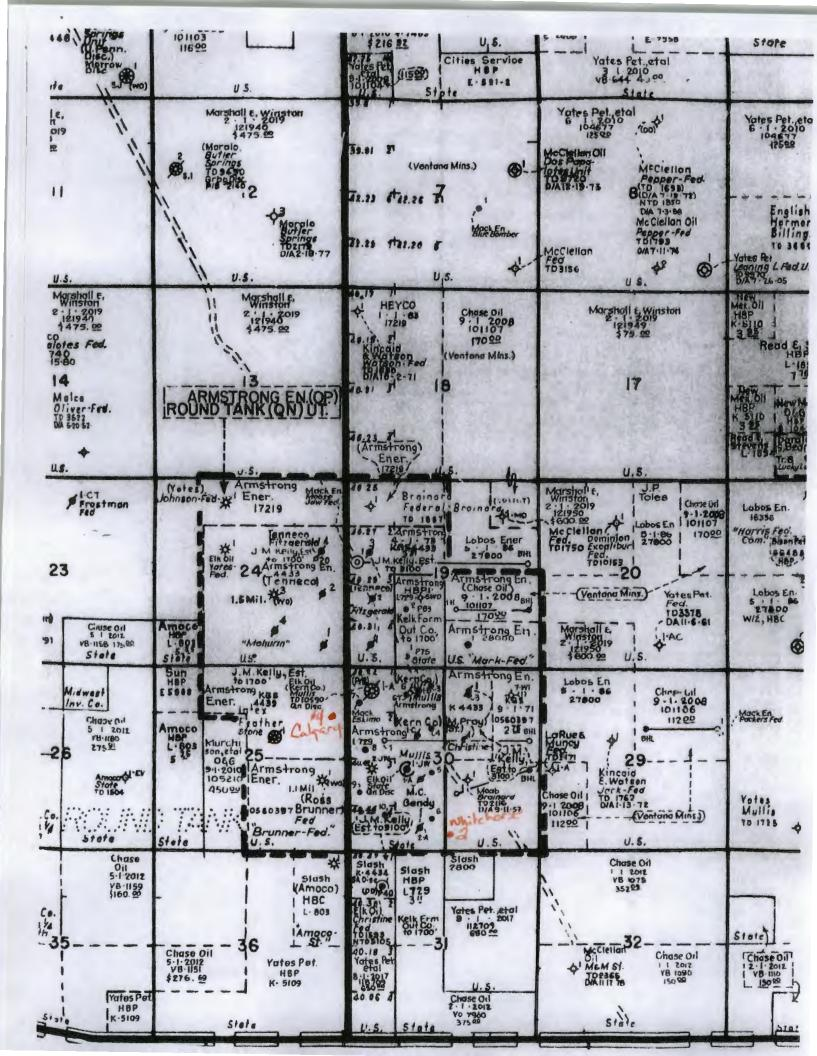
	UL or lot No.	Section	Township	Range	Lot Idn	Feet from the	North/South line	Feet from the	Bast/West line	County
1	Н	25	15-S	28-E		1537	NORTH	452	EAST	CHAVES

Bottom Hole Location If Different From Surface

	UL or lot No.	Section	Township	Range	Lot Idn	Feet from the	North/South line	Feet from the	East/West line	County
-	Dedicated Acres	Joint o	r Infill Co	nsolidation (Code Ore	ler No.				<u> </u>
	40									

NO ALLOWABLE WILL BE ASSIGNED TO THIS COMPLETION UNTIL ALL INTERESTS HAVE BEEN CONSOLIDATED OR A NON-STANDARD UNIT HAS BEEN APPROVED BY THE DIVISION

, , , , , , , , , , , , , , , , , , , 			
	GEODETIC COORDINATES NAD 27 NME Y=723893.5 N X=578417.3 E LAT.=32.989790' N LONG.=104.077585' W	3692.4' 3696.4' 	OPERATOR CERTIFICATION I hereby certify that the information herein is true and complete to the best of my knowledge and belief, and that this organisation either owns a working interest or unlessed mineral interest in the land including the proposed bottom hole location or has a right to drill this well at this location pursuant to a contract with an owner of such mineral or working interest, or to a voluntary pooling agreement or a compulsory pooling order heretofore entered by the division. Jerry W. Sherr! Printed Name Date
	-	_ i	RURALU 4. BIDSUN 3230
L			



Calgary Federal #4 & Whitehorse Federal #2 Interest Owners & Addresses

Office of Natural Resources (RI) P.O. Box 25627 Denver, CO 80225-0627

Armstrong Energy Corporation (ORRI) P.O. Box 1973 Roswell, NM 88202

Slash Exploration Limited Partnership (ORRI) P.O. Box 1973 Roswell, NM 88202

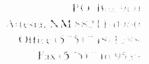
Chimney Rock Oil & Gas, LLC (ORRI) P.O. Box 1973 Roswell, NM 88202

Robert C. Chase (WI) P.O. Box 297 Artesia, NM 88211

Ventana Minerals LLC (WI) P.O. Box 359 Artesia, NM 88211

DiaKan Minerals LLC (WI) P.O. Box 693 Artesia, NM 88211

Chase Oil Corporation (WI) P.O. Box 1767 Artesia, NM 88211





VIA CERTIFIED MAIL 7013 0600 0001 7892 3252

Armstrong Energy Corporation P.O. Box 1973 Roswell, NM 88202

Dear Sir or Madam:

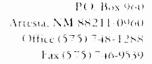
This letter will serve as a notice that Mack Energy Corporation has requested administrative approval from the NMOCD for an unorthodox San Andres oil well location for the Calgary Federal #4 under Rule 104.F. (3). The location for this well is 1537 FNL & 452 FEL of Section 25-T15S-R28E, Chaves County, New Mexico.

Should your company have any objection, it must be filed in writing within twenty (20) days from the date of this notice. The Division Director may approve the unorthodox location if no objection to the unorthodox location has been made within the 20 days after the application has been received.

Sincerely, Juny W. Shenoll

Jerry W. Sherrell Production Clerk

JWS/





VIA CERTIFIED MAIL 7013 0600 0001 7892 3283

Chimney Rock Oil & Gas, LLC P.O. Box 1973 Roswell, NM 88202

Dear Sir or Madam:

This letter will serve as a notice that Mack Energy Corporation has requested administrative approval from the NMOCD for an unorthodox San Andres oil well location for the Calgary Federal #4 under Rule 104.F. (3). The location for this well is 1537 FNL & 452 FEL of Section 25-T15S-R28E, Chaves County, New Mexico.

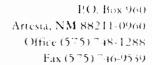
Should your company have any objection, it must be filed in writing within twenty (20) days from the date of this notice. The Division Director may approve the unorthodox location if no objection to the unorthodox location has been made within the 20 days after the application has been received.

Sincerely,

Jerry W. Sherrell Production Clerk

Juny W. Shenoll

JWS/





July 30, 2013

VIA CERTIFIED MAIL 7013 0600 0001 7892 3290

Bureau of Land Management 2909 West 2nd Street Roswell, NM 88201-2019

Dear Sir or Madam:

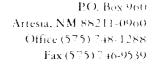
This letter will serve as a notice that Mack Energy Corporation has requested administrative approval from the NMOCD for an unorthodox San Andres oil well location for the Calgary Federal #4 under Rule 104.F. (3). The location for this well is 1537 FNL & 452 FEL of Section 25-T15S-R28E, Chaves County, New Mexico.

Should your company have any objection, it must be filed in writing within twenty (20) days from the date of this notice. The Division Director may approve the unorthodox location if no objection to the unorthodox location has been made within the 20 days after the application has been received.

Sincerely,

Jung W. Shenold Jerry W. Sherrell Production Clerk

JWS/





VIA CERTIFIED MAIL 7013 0600 0001 7892 3306

Slash Exploration Limited Partnership P.O. Box 1973 Roswell, NM 88202

Dear Sir or Madam:

This letter will serve as a notice that Mack Energy Corporation has requested administrative approval from the NMOCD for an unorthodox San Andres oil well location for the Calgary Federal #4 under Rule 104.F. (3). The location for this well is 1537 FNL & 452 FEL of Section 25-T15S-R28E, Chaves County, New Mexico.

Should your company have any objection, it must be filed in writing within twenty (20) days from the date of this notice. The Division Director may approve the unorthodox location if no objection to the unorthodox location has been made within the 20 days after the application has been received.

Sincerely,

Jerry W. Sherrell Production Clerk

Jung W. Shenell

JWS/