LOGGED IN 06/06/13

TYPE NSL

2PRG 1322053749

ABOVE THIS LINE FOR DIVISION USE ONLY

### NEW MEXICO OIL CONSERVATION DIVISION

- Engineering Bureau -

1220 South St. Francis Drive, Santa Fe, NM 87505





-		ADMINISTRATIVE APPLICATION CHECKLIS	Т
Т	HIS CHECKLIST IS MA	MANDATORY FOR ALL ADMINISTRATIVE APPLICATIONS FOR EXCEPTIONS TO DIVISION RU WHICH REQUIRE PROCESSING AT THE DIVISION LEVEL IN SANTA FE	LES AND REGULATIONS
Appli	[DHC-Dowr	ns: Indard Location] [NSP-Non-Standard Proration Unit] [SD-Simultaneous Indard Location] [NSP-Non-Standard Proration Unit] [SD-Simultaneous Inhole Commingling] [CTB-Lease Commingling] [PLC-Pool/Lease Cool Commingling] [OLS - Off-Lease Storage] [OLM-Off-Lease Measu INFX-Waterflood Expansion] [PMX-Pressure Maintenance Expansio INFX-Waterflood Expansion] [IPI-Injection Pressure Increase] Institute Indication [IPI-Injection Pressure Increase]	ommingling] urement] n]
[1]	TYPE OF AP [A]	PPLICATION - Check Those Which Apply for [A]  Location - Spacing Unit - Simultaneous Dedication  NSP □ SD	Encana 30-045-35341 Bisti H09-2510#1H
	Check [B]	Commingling - Storage - Measurement	Bisti H09-2510#1H
	[C]		를 <u>입</u> 과 집
	[D]	Other: Specify	
[2]	NOTIFICATI [A]	TION REQUIRED TO: - Check Those Which Apply, or Does Not App  Working, Royalty or Overriding Royalty Interest Owners	
	[B]	Offset Operators, Leaseholders or Surface Owner	
	[C]	Application is One Which Requires Published Legal Notice	
	[D]	Notification and/or Concurrent Approval by BLM or SLO U.S. Bureau of Land Management - Commissioner of Public Lands, State Land Office	
	[E]	For all of the above, Proof of Notification or Publication is Attache	ed, and/or,
	[F]	Waivers are Attached	
[3]		CURATE AND COMPLETE INFORMATION REQUIRED TO PROATION INDICATED ABOVE.	OCESS THE TYPE
	val is <b>accurate</b> ar	TION: I hereby certify that the information submitted with this application and <b>complete</b> to the best of my knowledge. I also understand that <b>no action</b> acquired information and notifications are submitted to the Division.	
. ^	Note:	Statement must be completed by an individual with managerial and/or supervisory c	<i>'</i>
Print	haef H. Ye	Signature Title	8/16/13 Date: 10/13
	. Type Hame	Mfeldewer 1 Ce e-mail Address	Pholland havt com



Michael H. Feldewert Recognized Specialist in the Area of Natural Resources - oil and gas law - New Mexico Board of Legal Specialization mfeldewert@hollandhart.com

August 6, 2013

#### VIA HAND DELIVERY

Jami Bailey
Oil Conservation Division
New Mexico Department of Energy,
Minerals and Natural Resources
1220 South Saint Francis Drive
Santa Fe, New Mexico 87505



Re: Application of Encana Oil & Gas (USA) Inc. for administrative approval of an unorthodox well location in the Gallegos-Gallup Associated Pool for its Bisti H09-2510 01H well in the N/2 of Section 9, Township 25 North, Range 10 West, N.M.P.M., San Juan County, New Mexico.

Dear Ms. Bailey:

Encana Oil & Gas (USA) Inc. (OGRID No. 282327) seeks administrative approval of an unorthodox well location for its Bisti H09-2510 01H well located in the N/2 of Section 9, Township 25 North, Range 10 West. This area is subject to the Special Rules and Regulations for the Gallegos-Gallup Oil Pool ("Gallegos-Gallup Rules") adopted by the Commission under R-3707 and the General Rules And Regulations For The Associated Oil And Gas Pools Of Northwest New Mexico And Southeast New Mexico ("General Associated Pool Rules") adopted by the Commission under Order R-5353. Since Rule 3(a) of the Gallegos-Gallup Rules and Rule 2 of the Special Rules provides for 80-acre oil spacing units, Rule 4(a) of the Gallegos-Gallup Rules and Rule 2(b) of the General Associated Pool Rules require any oil well to be located no closer than 790 feet to any quarter section line. Encana seeks an exception to this setback requirement for its Bisti H09-2510 01H horizontal well.

Enclosed as **Exhibit A** is an Amended C-102 reflecting the location of the Bisti H09-2510 01H horizontal well. It reflects that the completed interval encroaches on the quarter section lines to the South, Southeast, Southwest, East and West of the N/2 of Section 9, but remains at least 330 feet from these quarter section lines. Encana believes that this location is necessary to efficiently develop the Gallegos-Gallup oil reserves underlying this Section.

Rule 4(b) of the Gallegos-Gallup Rules and Rule 2(c) of the General Associated Pool Rules allows the "Secretary-Director of the Commission" to grant an exception to the well location requirements so long as no "offset operators" object to the application.

# HOLLAND&HART.

Enclosed as **Exhibit B** is a land plat showing the operators of existing Gallegos-Gallup wells, leases, and all working interest in these leases for the spacing units to the South, Southeast, Southwest, East and West of the N/2 of Section 9.

**Exhibit C** is a complete list of these parties. A copy of this application with all attachments has been sent by certified mail to each of these parties advising them that if they have an objection it must be filed in writing with the division within 20 days from the date the division receives this application.

Your attention to this application is appreciated.

Sincerely,

Michael H. Feldewert

ATTORNEYS FOR ENCANA OIL & GAS (USA).

cc: David K. Brooks, Oil Conservation Division

District 1
1625 N. French Dr., Hobbs, NM 88240
Phone: (575) 393-6161 Fax (575) 393-0720
District III
811 S. First St., Artesia, NM 88210
Phone: (575) 748-1283 Fax (575) 748-9720
District III
1000 Rio Brazos Road, Aztec, NM 87410
Phone: (505) 334-6178 Fax (505) 334-6170
District IV
1220 S. St. Francis Dr., Santa Fe, NM 87505
Phone: (505) 476-3460 Fax (505) 476-3462

## State of New Mexico Energy, Minerals & Natural Resources Department


#### OIL CONSERVATION DIVISION 1220 South St. Francis Dr. Santa Fe. NM 87505

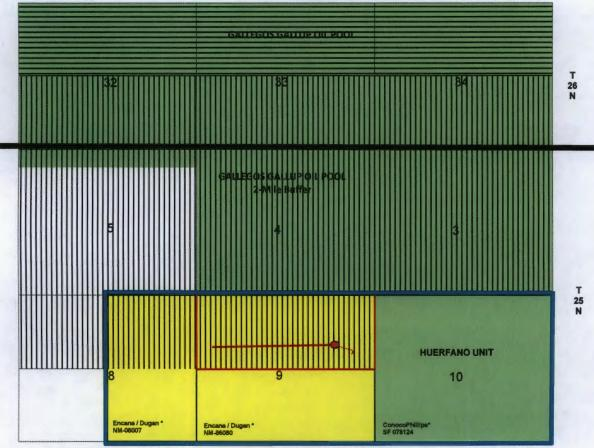
Form C-102
Revised August 1, 2011
Submit one copy to
appropriate
District Office

X AMENDED REPORT


WELL LOCATION AND ACREAGE DEDICATION PLAT

		ELL LOC	AHON	AND	AUF	REAGE DED				
API Numbe		Pool Code			<sup>9</sup> Pool Name					
30-045-353	41		2698	0	GALLEGOS-GALLUP (ASSOCIATED) POOL					
Property Code		*Property Name							Well Number	
39159		BISTI H09-2510							01H	
OGRID No.		*Operator Name							Elevation	
282327		ENCANA OIL & GAS (USA) INC.							6635.7	
				10 Sur	face	Location				
L or lot no. Section	Townsh	ip Range	Lot Idn	Feet from	the	North/South line	Feet from the	East/West	line County	
Н 9	25-1	25-N 10-W		2183		NORTH	475'	EAST	SAN JUAN	
		11 Bo	ttom Hol	e Locati	ion If	f Different Fron	n Surface			
IL or lot no. Secti	n Townsh	ip Range	Range Lot Idn	Feet from the		North/South line	Feet from the	East/West	line County	
E 9	25-1	10-W		2181	1'	NORTH	343'	WEST	SAN JUAN	
Dedicated Acres	11	Joint or Infill	14 Consolide	tion Code	18 Orde	er No.			1	
320 (N/2)										
020 (11/2)										
o allowable will be o	ssigned to	this completion	n until all	interest ho	ve be	en consolidated or	a non—standard	unit has be	en approved by the	





R 10 W



#### Exhibit B

Encana Oil & Gas (USA) Inc.

Application for Exception to Rule 4(a)

Non-Standard Location

Bisti H09 2510 01H

Gallegos Gallup Oil Pool San Juan County, New Mexico



#### Exhibit C

Notification List for Application for approval of an unorthodox well location in the Gallegos-Gallup Associated Pool: N/2 of Section 9, T-25-N, R-10-West

ConocoPhillips 3401 East 30th Street Farmington, NM 87402 Attention: Patrick H. Noah

Dugan Production Corp. 709 East Murray Drive Farmington, NM 87401-6649



Michael H. Feldewert Recognized Specialist in the Area of Natural Resources - oil and gas law - New Mexico Board of Legal Specialization mfeldewert@hollandhart.com

August 6, 2013

## VIA CERTIFIED MAIL RETURN RECEIPT REQUESTED

TO AFFECTED PARTIES

Re: Application of Encana Oil & Gas (USA) Inc. for administrative approval of an unorthodox well location in the Gallegos-Gallup Associated Pool for its Bisti H09-2510 01H well in the N/2 of Section 9, Township 25 North, Range 10 West, N.M.P.M., San Juan County, New Mexico.

#### Ladies and Gentlemen:

Enclosed is a copy of the above-referenced application which was filed with the New Mexico Oil Conservation Division on this date. Any objection to this application must be filed in writing within twenty days from this date with the applicant and the New Mexico Oil Conservation Division, 1220 South St. Francis Drive, Santa Fe, New Mexico, 87505. If no objection is received within this twenty-day period, this application may be approved administratively by the Division.

If you have any questions about this application, please contact the following:

Mona L. Binion Encana Oil & Gas (USA) Inc. 370 17th Street, Suite 1700 Denver, Colorado 80202 (720) 876-5325 mona.binion@encana.com

Sincerely,

Michael H. Feldewert

ATTORNEYS FOR ENCANA OIL & GAS (USA) INC.