
ABOVE THIS LINE FOR DIVISION USE ONLY

NEW MEXICO OIL CONSERVATION DIVISION

- Engineering Bureau -1220 South St. Francis Drive, Santa Fe, NM 87505



		ADMINISTRATIVE APPLIC	ATION CHECKLIST	
		MANDATORY FOR ALL ADMINISTRATIVE APPLICATION WHICH REQUIRE PROCESSING AT THE D		
Applic	ation Acronym: [NSL-Non-Sta]	IS: Indard Location] [NSP-Non-Standard Prora	ation Unit] [SD-Simultaneous De	edication] 4 Wells
	-		ingling] [PLC-Pool/Lease Cominge] [OLM-Off-Lease Measuren ssure Maintenance Expansion]	3-4-14-11-1
	[EOR-Qua	[SWD-Salt Water Disposal] [IPI-Inje		esponse) and Ranch
[1]	TYPE OF AI	PPLICATION - Check Those Which Apply Location - Spacing Unit - Simultaneous E NSL NSP SD		
	Check [B]	k One Only for [B] or [C] Commingling - Storage - Measurement DHC X CTB PLC	PC X OLS X OLM	REOG
	[C]	Injection - Disposal - Pressure Increase - WFX PMX SWD		
	[D]	Other: Specify		>> } }
[2]	NOTIFICAT [A]	TION REQUIRED TO: - Check Those Whi X Working, Royalty or Overriding Roy	• • •	30-025-40361
	[B]	Offset Operators, Leaseholders or Su	urface Owner	Quail 16 State #3H
	[C]	Application is One Which Requires	Published Legal Notice	30-025-4053/ Quai 16 State #4
	[D]	X Notification and/or Concurrent Appr U.S. Bureau of Land Management - Commissioner of Po	iblic Lands State Land Office ALOQUAT	30-025-)40492 Quail 16 State *
	[E]	X For all of the above, Proof of Notific	cation or Publication is Attached, a	and/or, 30-025 - Rendery
	[F]	Waivers are Attached	41366) Quail 16 State # 8
[3]		CCURATE AND COMPLETE INFORMA ATION INDICATED ABOVE.	ATION REQUIRED TO PROC	ESS THE TYPE
	val is accurate a	ATION: I hereby certify that the information and complete to the best of my knowledge. equired information and notifications are sub-	I also understand that no action v	
	Note	e: Statement must be completed by an individual wi	ith managerial and/or supervisory capa	city.
~~~	Tyson or Type Name	Signature Jam	Regulatory Analyst	8-20-2013 Date
			kimt@forl.com	

District I 1625 N. French Drive, Hobbs, NM 88240 District II 811 S. First St., Artesia, NM 88210 District III

District III

1000 Rio Brazos Road, Aztec, NM 87410

District IV

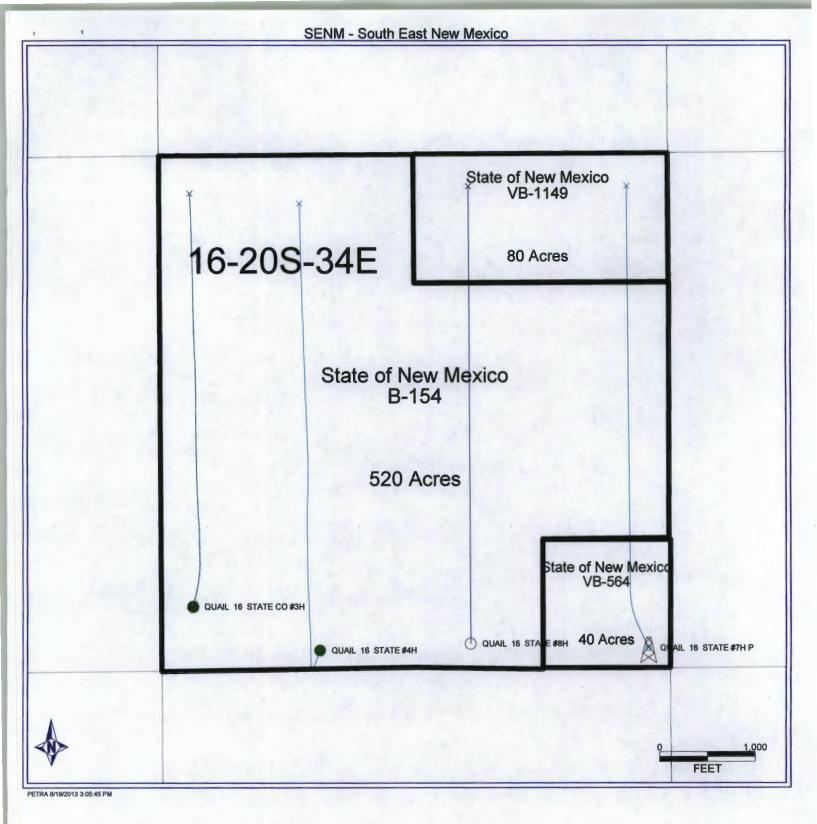
District IV 1220 S. St Francis Dr. Santa Fe, NM 87505 State of New Mexico
Energy, Mincrals and Natural Resources Department

Form C-107-B Revised August 1, 2011

#### OIL CONSERVATION DIVISION

1220 S. St Francis Drive Santa Fe, New Mexico 87505 Submit the original application to the Santa Fe office with one copy to the appropriate District Office.

APPLICATION	FOR SURFACE	COMMINGLING	(DIVERSE	OWNERSHIP)			
OPERATOR NAME: Fasken Oil and Ranch, Ltd.							
OPERATOR ADDRESS: 6101 Holiday Hill Road, Midland, TX 79707  APPLICATION TYPE:							
☐ Pool Commingling KLease Commingli	ng Pool and Lease Co	mmingling Doff-Lease	Storage and Measur	rement (Only if not Surface	e Commingled)		
	State						
Is this an Amendment to existing Orde Have the Bureau of Land Management	r? Yes No If (BLM) and State Land	"Yes", please include of office (SLO) been not	the appropriate C tified in writing o	Order No of the proposed comm	ingling		
X Yes □No	(A) PO(	N. COMMINCI IN					
		OL COMMINGLIN ts with the following in					
(1) Pool Names and Codes	Gravities / BTU of Non-Commingled Production	Calculated Gravities / BTU of Commingled Production		Calculated Value of Commingled Production	Volumes		
		_					
		-		-			
		-		-			
<ul> <li>(3) Has all interest owners been notified</li> <li>(4) Measurement type:  Metering</li> <li>(5) Will commingling decrease the value</li> </ul>	Other (Specify)		☐Yes ☐No.	ing should be approved			
		SE COMMINGLIN					
Please attach sheets with the following information  (1) Pool Name and Code. Lea; Bone Spring, South 37570  (2) Is all production from same source of supply? \(\text{\text{Yes}}\) \( \text{\text{DNO}}\)  (3) Has all interest owners been notified by certified mail of the proposed commingling? \(\text{\text{Yes}}\) \(\text{\text{DNO}}\)  (4) Measurement type: \( \text{\text{Metering}} \( \text{\text{\text{Specify}}} \) - \( \text{Monthly well tests.} \)							
		LEASE COMMIN					
(1) Complete Sections A and E.	Please attach snee	ts with the following i	погшанов				
(	D) OFF-LEASE S	TORAGE and MEA	SUREMENT				
``	Please attached she	ets with the following					
(1) Is all production from same source of (2) Include proof of notice to all interest	supply? Yes In owners. See atta	No ached certifie	d receipt	s.			
(E) ADDITIONAL INFORMATION (for all application types) Please attach sheets with the following information							
(1) A schematic diagram of facility, including legal location.							
(2) A plat with lease boundaries showing (3) Lease Names, Lease and Well Numb	all well and facility loca	tions. Include lease numb	ers if Federal or St	ate lands are involved.			
I hereby certify that the information above	is true and complete to th	e best of my knowledge ar	nd belief.				
SIGNATURE: Kim hom		TITLE: Regulator		DATE:_8-2	20-2013		
TYPE OR PRINT NAME Kim Ty	son		TEI	LEPHONE NO.: 432			
E-MAIL ADDRESS: kimt@for	1.com						



# Well Identification Information Attachment for Section E3

#### **Lease**

Quail "16" State

## **Well Identification Information**

Quail "16" State No. 3H

<u>API</u> <u>Number</u>	<u>Lease</u> <u>Number</u>	<u>Unit</u> <u>Letter</u>	Section	<u>Township</u>	Range	County
30 A2-025-40361	B-154	M	16	20S	34E	Lea

### Footages from lease lines

660' FSL & 300' FWL

## **Bottom Hole Location**

Unit Letter – D, 381' FNL & 379' FWL

Prod 2013 29 B/P

## **Well Identification Information**

Quail "16" State No. 4H

<u>API</u> Number	<u>Lease</u> <u>Number</u>	<u>Unit</u> <u>Letter</u>	Section	Township	Range	County
30-025-40531	B-154	N	16	20S	34E	Lea

## Footages from lease lines

200' FSL & 1650' FWL

### **Bottom Hole Location**

Unit Letter - C, 336' FNL & 1601' FWL

### **Well Identification Information**

Quail "16" State No. 7H

<u>API</u> <u>Number</u>	<u>Lease</u> <u>Number</u>	<u>Unit</u> <u>Letter</u>	Section	Township	Range	County
30-025-40942	VB-1149	P	16	20S	34E	Lea

74 not or produ

#### Footages from lease lines

200' FSL & 225' FEL

### **Proposed Bottom Hole Location**

Unit Letter - A, 330' FNL & 330' FEL

Production 709 BOPD

## Well Identification Information

Quail "16" State No. 8H

<u>API</u> <u>Number</u>	<u>Lease</u> <u>Number</u>	<u>Unit</u> <u>Letter</u>	Section	Township	Range	County
N/A	VB-1149	O	16	20S	34E	Lea

## Footages from lease lines

262' FSL & 2080' FEL

## **Proposed Bottom Hole Location**

330' FNL & 2080' FEL

The battery is located at the Mot reporting production.

# Fasken Oil and Ranch, Ltd. Surface Commingle Application for Quail "16" State No. 3H, 4H, 7H, & 8H List of Notified Parties

J. Cleo Thompson & James C. Thompson, Jr., L.P. 325 N. St. Paul, Suite 4300 Dallas, TX 75201 Attn: Wes Minshall

Marshall & Winston, Inc. P.O. Box 50880 Midland, TX 79710 Attn: Kevin Hammit


Read & Stevens, Inc. 400 N. Pennsylvania, Suite 1000 Roswell, NM 88202 Attn: Dianna Dosher

CLM Production Company P.O. Box 881 Roswell, NM 88202 Attn: John Maxey Lincoln Oil & Gas, LLC 701 Three Cross Roswell, NM 88201 Attn: Bill Bradshaw

Caza Petroleum 10077 Grogan's Mill Road, Suite 200 The Woodlands, TX 77380 Attn: Jay Brown

Chevron U.S.A. Inc. - ORR 1400 Smith Street Houston, TX 77002 Attn: Mr. Tommy Morris


New Mexico State Land Office -Royalty P.O. Box 1148 Santa Fe, NM 87504-1148 Attn: Mr. Pete Martinez Units and Commingling



















#### **Ezeanyim, Richard, EMNRD**

From: Kim Tyson <kimt@forl.com>

Sent: Thursday, September 19, 2013 8:27 AM

**To:** Ezeanyim, Richard, EMNRD

**Subject:** Quail "16" State - Surface Commigling Application

#### Richard,

Sorry it took so long getting this information to you. I have listed below the spud and completion date and the production for the Quail "16" State wells that are being surface commingled.

Quail "16" State #3H - Spud date - 4-19-2012 - Completion date - 9-19-2012 - This well is producing 181 bbls of oil per day.

Quail "16" State #4H - Spud date - 12-20-2012 - Completion date - 2-16-2013 - This well is producing 581 bbls of oil per day.

Quail "16" State #7H - Spud date - 7-31-2013 - This well is currently waiting on completion.

Quail "16" State #8H – Spud date – 9-3-2013 – This well is currently drilling.

If you need any additional information or have any questions please call me at 432-687-1777 or e-mail me at kimt@forl.com.

Thanks for your help concerning this matter.

Kim Tyson