DATE IN 9/10/13 SUSPENSE ENGINEER DB LOGGED IN 9/12/13 TYPE NSL PPRO.	G1325560888
ABOVE THIS LINE FOR DIVISION USE ONLY NEW MEXICO OIL CONSERVATION DIVISION - Engineering Bureau - 1220 South St. Francis Drive, Santa Fe, NM 87505	
ADMINISTRATIVE APPLICATION CHECKLIS	<u> </u>
THIS CHECKLIST IS MANDATORY FOR ALL ADMINISTRATIVE APPLICATIONS FOR EXCEPTIONS TO DIVISION RUL WHICH REQUIRE PROCESSING AT THE DIVISION LEVEL IN SANTA FE	ES AND REGULATIONS
Application Acronyms: [NSL-Non-Standard Location] [NSP-Non-Standard Proration Unit] [SD-Simultaneous [DHC-Downhole Commingling] [CTB-Lease Commingling] [PLC-Pool/Lease Co [PC-Pool Commingling] [OLS - Off-Lease Storage] [OLM-Off-Lease Measure [WFX-Waterflood Expansion] [PMX-Pressure Maintenance Expansion [SWD-Salt Water Disposal] [IPI-Injection Pressure Increase] [EOR-Qualified Enhanced Oil Recovery Certification] [PPR-Positive Production	rement]]
 TYPE OF APPLICATION - Check Those Which Apply for [A] [A] Location - Spacing Unit - Simultaneous Dedication NSL NSP SD NSL NSP SD Check One Only for [B] or [C] NSL-6835 [B] Commingling - Storage - Measurement DHC CTB PLC PC OLS OLM 	
 [C] Injection - Disposal - Pressure Increase - Enhanced Oil Recovery WFX PMX SWD IPI EOR PPR [D] Other: Specify	EOG Resources
 [2] NOTIFICATION REQUIRED TO: - Check Those Which Apply, or Does Not Apply [A] Working, Royalty or Overriding Royalty Interest Owners [B] X Offset Operators, Leaseholders or Surface Owner 	EOG Resources Diamond 5 Fed Com #8H API-pending
 [C] Application is One Which Requires Published Legal Notice [D] Notification and/or Concurrent Approval by BLM or SLO U.S. Bureau of Land Management - Commissioner of Public Lands, State Land Office 	
 [E] For all of the above, Proof of Notification or Publication is Attached [F] Waivers are Attached 	l, and/or,

[3] SUBMIT ACCURATE AND COMPLETE INFORMATION REQUIRED TO PROCESS THE TYPE OF APPLICATION INDICATED ABOVE.

[4] **CERTIFICATION:** I hereby certify that the information submitted with this application for administrative approval is **accurate** and **complete** to the best of my knowledge. I also understand that **no action** will be taken on this application until the required information and notifications are submitted to the Division.

Note: Statement must be completed by an individual with managerial and/or supervisory capacity.

Attorney <u>9/10/13</u> <u>Date</u> <u>Maldewerte</u> halanelhart com IVMUnae 1 Print or Type Name Signature



Michael H. Feldewert Recognized Specialist in the Area of Natural Resources - oil and gas law - New Mexico Board of Legal Specialization mfeldewert@hollandhart.com

September 10, 2013

VIA HAND DELIVERY

Jami Bailey Oil Conservation Division New Mexico Department of Energy, Minerals and Natural Resources 1220 South Saint Francis Drive Santa Fe, New Mexico 87505

Re: Application of EOG Resources, Inc. for Amendment of Administrative Order NSL-6835 approving an unorthodox well location for its Diamond 5 Fed Com 8H Well in Sections 5 and 8, Township 25 South, Range 34 East, N.M.P.M., Lea County, New Mexico.

Dear Ms. Bailey:

Administrative Order NSL-6835 approved an unorthodox well location for EOG Resources', Inc. (OGRID No. 7377) **Diamond 5 Federal Com 8H Well** in the W/2 E/2 of Section 8, Township 25 South, Range 34 East, N.M.P.M., Lea County, New Mexico. For engineering and geologic reasons, EOG Resources, Inc. now seeks to amend NSL-6835 to authorize an unorthodox location for this well in the E/2 E/2 of Section 8. Rather than drill the well in the W/2 E/2 of Section 8, EOG now intends to drill the well horizontally such that the first perforation will be within Unit A of Section 8 at a location 330 feet from the north line and 1254 feet from the east line. The terminus will be within Unit P of Section 8 at a location 230 feet from the south line and 1293 feet from the east line. A 160-acre project area comprised of the E/2 E/2 of Section 8 will be dedicated to this horizontal well.

Exhibit A is a revised land plat for Section 8 and surrounding sections showing the proposed non-standard location of the **Diamond 5 Fed Com 8H Well** in relation to adjoining units and existing wells. This location is unorthodox because the formation under this acreage is governed by the Division's statewide rules which provide for wells to be located no closer than 330 feet to the outer boundary of the spacing unit.

Exhibit B is a revised Well Location and Acreage Dedication Plat (Form C-102), which shows that the proposed **Diamond 5 Fed Com 8H Well** encroaches on the spacing and proration units to the West, Northwest, South and Southwest.

Holland & Hart LLP

Phone [505] 988-4421 Fax [505] 983-6043 www.hollandhart.com

110 North Guadalupe Suite 1 Santa Fe, NM 87501 Mailing Address P.O. Box 2208 Santa Fe, NM 87504-2208

Aspen Billings Boise Boulder Cheyenne Colorado Springs Denver Denver Tech Center Jackson Hole Salt Lake City Santa Fe Washington, D.C. 3



The entire E/2 of Section 8 is covered by two federal leases (NMNM-19625 and NMNM 14497) that are subject to a communitization agreement with the BLM. The operator of these combined federal leases is EOG. Since the affected ownership in the W/2 E/2 of Section 8 is common with the E/2 E/2 of Section 8, there are not affected parties in this acreage. However, as reflected on **Exhibit C**, notice has been provided to the affected parties in the encroached-upon spacing and proration units to the Northwest, South and Southwest. Each of these affected parties have been provided notice of this application by certified mail and informed that if they have an objection to this application, it must be filed with the Division within twenty days of the date of this application.

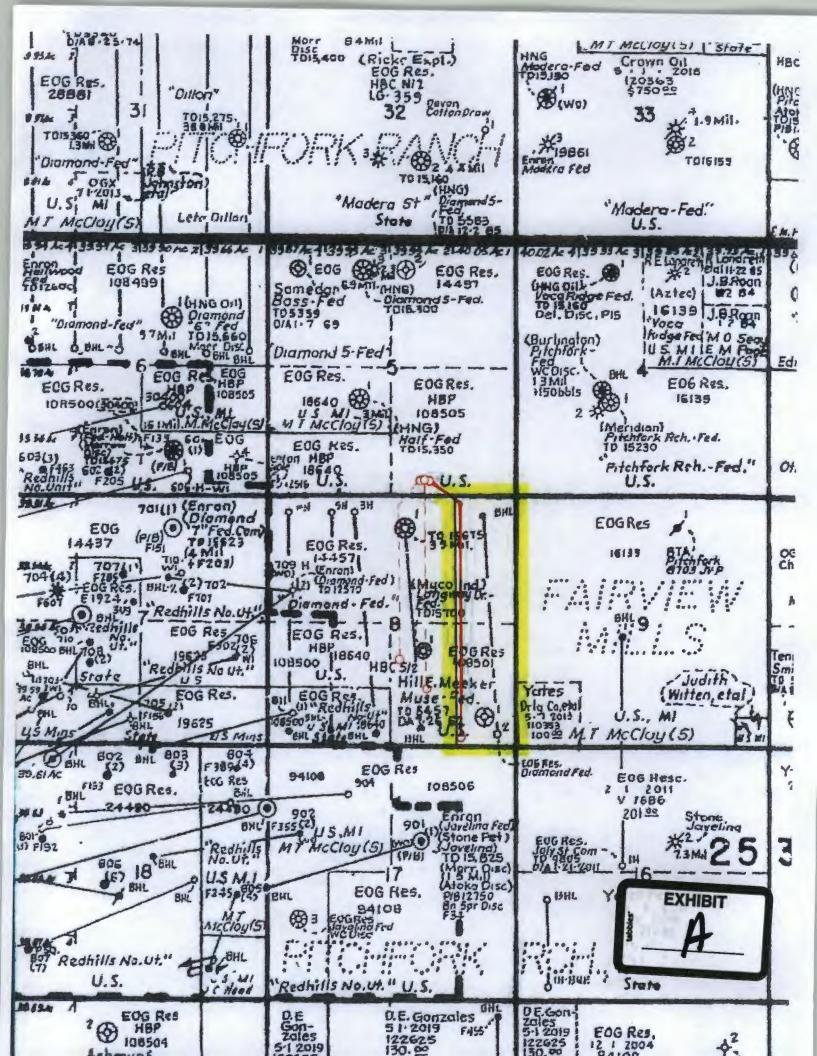
Attached as **Exhibit D** is a copy of Administrative Order NSL-6835, with the handwritten changes requested by this application.

Your attention to this matter is appreciated.

Sincerely

Michael H. Feldewert ATTORNEY FOR EOG RESOURCES, INC.

Enclosures



 District 1

 1625 N. French Dr., Hobbs, NM 88240

 Phone (575) 393-6161 Fax, (575) 393-6720

 DistrictIII

 811 S. First St. Anesia, NM 88210

 Phone (575) 748-1283 Fax: (575) 748-9720

 DistrictIII

 1000 Rio Brazos Road, Aztec, NM 87410

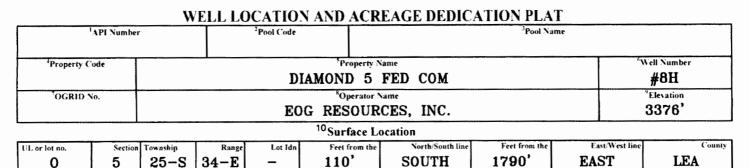
 Phone (595) 334-6178 Fax: (505) 334-6170

 DistrictIII

 1220 S. St. Francis Dr., Sante Fe, NM 87505

1220 S. St. Francis Dr., Sante Fe, NM 87505 Phone (565) 476-3460 Fax, (505) 476-3462 State of New Mexico Energy, Minerals & Natural Resources Department OIL CONSERVATION DIVISION 1220 South St. Francis Dr. Sante Fe, NM 87505 FORM C-102 Revised August 1, 2011 Submit one copy to appropriate District Office

AMENDED REPORT



LL or lot no. P	Section B	Township 25–S	Range 34–E	Lot Idn	Feet from the 230'	North South line	Feet from the 1293'	East/West line EAST	County LEA
¹² Dedicated Acres	¹³ Joint or I	nfill ¹⁴ Co	nsolidation Cod	e ¹⁵ Orde	r No.				

No allowable will be assigned to this completion until all interests have been consolidated or a non-standard unit has been approved by the division.

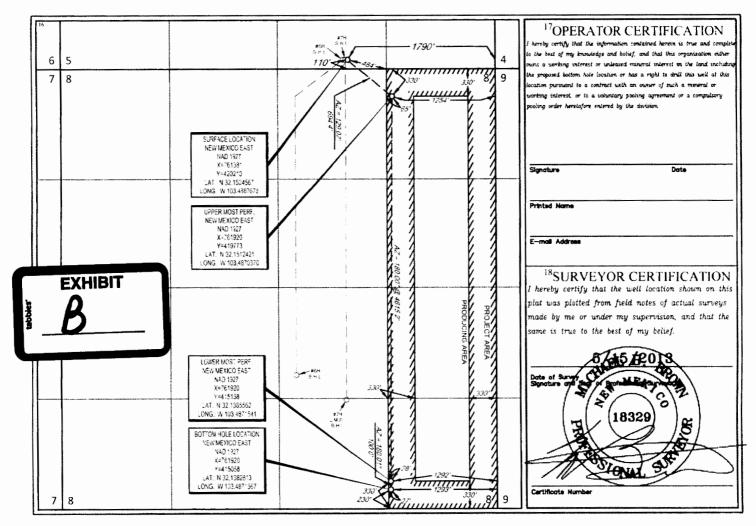


EXHIBIT C

EOG RESOURCES, INC. – NSL Application Diamond 5 Fed Com 8H Well

Roden Associates, Ltd. 2603 Augusta Drive, Suite 740 Houston, Texas 77057

.

Roden Participants, Ltd. 2603 Augusta Drive, Suite 740 Houston, Texas 77057

Bureau of Land Management 620 East Greene Street Carlsbad, NM 88220 Susana Martinez Governor

David Martin Cabinet Secretary-Designate

Brett F. Woods, Ph.D. Deputy Cabinet Secretary Jami Bailey, Division Director Oil Conservation Division



July 18, 2013

EOG Resources, Inc. Attn: Mr. Adam Rankin, Holland & Hart

ADMINISTRATIVE NON-STANDARD LOCATION ORDER

Administrative Order NSL-6835 Administrative Application Reference No. pAXK1317933242

EOG Resources, Inc. OGRID 7377 Diamond 5 Federal Com Well No. 8H API No. 30-025-Pending

Proposed Location:

-	Footages	Unit	Sec.	Twsp	Range	County_			
Surface	170 FSL & 1790 FEL	. 0	5	25S	34E	Lea			
Penetration Point	330 FNL & 1369 FEL	🕄 🗛	8	25S	34E	Lea			
Terminus	230 FSL & 130 FEL	<u>Я</u> Р	8	25S	34E	Lea			
Proposed Project Area: 1293'									
Description	Acres	Pool				Pool Code			
E2E/2	160	Red Hills; Lo	wer Bo	ne Sprin	g	51020			

Reference is made to your application received on June 25, 2013.

You have requested to drill this horizontal well at an unorthodox oil well location described above in the referenced pool or formation. This location is governed by Order R-10109, as amended, which provides for 80-acre units, with wells located no nearer than 330 feet to any governmental quarter-quarter section or lot, and Rule 15.16.14.B(2) [19.15.16.14.B(2) NMAC] concerning directional wells in designated project areas. This location is unorthodox because portions of the proposed completed interval are less than 330 feet from an outer boundary of the project area



July 18, 2013 Page 2

Your application has been duly filed under the provisions of Division Rules 15.13 [19.15.15.13 NMAC] and 4.12.A(2) [19.15.4.12.A(2) NMAC].

It is our understanding that you are seeking this location for engineering reasons.

It is also understood that you have given due notice of this application to all operators or owners who are "affected persons," as defined in Rule 4.12.A(2), in all adjoining units towards which the proposed location encroaches.

Pursuant to the authority conferred by Division Rule 15.13.B, the above-described unorthodox location is hereby approved.

This approval is subject to your being in compliance with all other applicable Division rules, including, but not limited to Division Rule 5.9 [19.15.15.9 NMAC].

Jurisdiction of this case is retained for the entry of such further orders as the Division may deem necessary.

Sincerely,

- Baly

Jami Bailey Director

JB/prg

cc: New Mexico Oil Conservation Division – Hobbs United States Bureau of Land Management - Carlsbad



Michael H. Feldewert Recognized Specialist in the Area of Natural Resources - oil and gas law - New Mexico Board of Legal Specialization mfeldewert@hollandhart.com

September 10, 2013

<u>CERTIFIED MAIL</u> <u>RETURN RECEIPT REQUESTED</u>

TO AFFECTED PARTIES

Re: Application of EOG RESOURCES, INC. for administrative approval of unorthodox well locations for its Diamond 5 Fed Com 8H Well in Sections 5 and 8, Township 25 South, Range 34 East, N.M.P.M., Lea County, New Mexico.

Ladies and Gentlemen:

Enclosed is a copy of the above-referenced application which was filed with the New Mexico Oil Conservation Division on this date. Any objection to this application must be filed in writing within twenty days from this date with the applicant and the New Mexico Oil Conservation Division, 1220 South St. Francis Drive, Santa Fe, New Mexico, 87505. If no objection is received within this twenty-day period, this application may be approved administratively by the Division.

If you have any questions about this application, please contact the following D.H. McCright, EOG Resources, Inc., (432) 686-3741, <u>dan_mccright@eogresources.com</u>.

Sincerely,

Michael H. Feldewert ATTORNEY FOR EOG RESOURCES, INC.

Phone [505] 988-4421 Fax [505] 983-6043 www.hollandhart.com

110 North Guadalupe Suite 1 Santa Fe, NM 87501 Mailing Address P.O. Box 2208 Santa Fe, NM 87504-2208