TYPE DHC

ABBG 13289 53975

ABOVE THIS LINE FOR DIVISION USE ONLY

NEW MEXICO OIL CONSERVATION DIVISION - Engineering Bureau -



2013 007 10 P 1: 5 '

		ADMINISTRATIVE AP	PLICATION CHECKL	IST
THI	S CHECKLIST IS M	IANDATORY FOR ALL ADMINISTRATIVE API	PLICATIONS FOR EXCEPTIONS TO DIVISION AT THE DIVISION LEVEL IN SANTA FE	N RULES AND REGULATIONS
Applic	[DHC-Dov [PC-P	s: Indard Location] [NSP-Non-Standa vnhole Commingling] [CTB-Lease ool Commingling] [OLS - Off-Lea [WFX-Waterflood Expansion] [PN	ord Proration Unit] [SD-Simultane • Commingling] [PLC-Pool/Lease se Storage] [OLM-Off-Lease Me 1X-Pressure Maintenance Expan [IPI-Injection Pressure Increase]	e Commingling] asurement] sion]
[1]	TYPE OF AI	PPLICATION - Check Those White Location - Spacing Unit - Simult NSL NSP SD	aneous Dedication	
	Check [B]	Cone Only for [B] or [C] Commingling - Storage - Measur DHC CTB PLO		M
	[C]	Injection - Disposal - Pressure In WFX PMX SW		PR
	[D]	Other: Specify		
[21	NOTIFICAT [A]	TION REQUIRED TO: - Check The Working, Royalty or Overri		
	[B]	Offset Operators, Leasehold	lers or Surface Owner	30-025-40128
	[C]	Application is One Which R	Requires Published Legal Notice	Mack Energy 30-025-40/28 OVS Rozorback Fed *
	[D]	Notification and/or Concurr U.S. Bureau of Land Management - Commis	ent Approval by BLM or SLO sioner of Public Lands, State Land Office	nuzorback rea
	[E]	For all of the above, Proof of	of Notification or Publication is Att	tached, and/or,
	[F]	Waivers are Attached		
[31		CCURATE AND COMPLETE IN ATION INDICATED ABOVE.	FORMATION REQUIRED TO	PROCESS THE TYPE
	al is accurate	TION: I hereby certify that the infand complete to the best of my know equired information and notification	owledge. I also understand that no	
	Note:	Statement must be completed by an indi	ividual with managerial and/or superviso	ory capacity.
	V. Sherrell r Type Name	Signature W. Ste	Production Clerk Title	10.8-2013 Date
			jerrys@mec.com	

State of New Mexico Energy, Minerals and Natural Resources Department

Form C-107A Revised June 10, 2003

District 11

1301 W. Grand Avenue, Artesia, NM 88210

District III 1000 Rio Brazos Road, Aztec, NM 874 1 0

District IV

1220 S. St Francis Dr., Santa Fe, NM 87505

Oil Conservation Division

1220 South St. Francis Dr. Santa Fe, New Mexico 87505 APPLICATION TYPE

X Single Well

Establish Pre-Approved Pools

EXISTING WELLBORE

APPLICATION FOR DOWNHOLE COMMINGLING

X Yes No

Mack Energy Corporation	P.	O. Box 960, Artesia, NM 88211	-0960
Operator		Iress	
Razorback Federal	5 E-3-18S Well No. Unit Letter-	Eddy County	
		Section-Township-Range	•
OGRID No. 013837 Property Co	API No. 30 -02.	$\frac{5-40928}{5-40928}$ Lease Type: $\frac{\Lambda}{2}$	_FederalStateFee
DATA ELEMENT	UPPER ZONE	INTERMEDIATE ZONE	LOWER ZONE
Pool Name	Tamano; San Andres	Tamano; Delaware	
PoolCode	58060	97270 /	
Top and Bottom of Pay Section (Perforated or Open-Hole Interval)	4200-4300'	4601-4681' ·	
Method of Production (Flowing or Artificial Lift) Bottomhole Pressure (Note: Pressure data will not be required ifthe bottom perforation in the lower zone is within 150% ofthe depth of the top perforation in the upper zone)	Artificial Lift	Artificial Lift /	
Oil Gravity or Gas BTU (Degree API or Gas BTU)	36.6	36.8	
Producing, Shut-In or New Zone	New Zone	Producing	
Date and Oil/Gas/Water Rates of Last Production. (Note: For new zones with no production history, applicant shall be required to attach production estimates and supporting data.)	Date: N/A Rates: N/A	Date: 9/29/2013 Rates: 6/16/88	Date:
Fixed Allocation Percentage (Note: If allocation is based upon something other	oil Gas	Oil Gas	0il Gas
than current or put production, supporting data or explanation will be required.)	% %	% %	% %
Are all working, royalty and overriding If not, have all working, royalty and over Are all produced fluids from all comm Will commingling decrease the value of If this well is on, or communitized with or the United States Bureau of Land M NMOCD Reference Case No. applicab Attachments: C- 1 02 for each zone to be comming the comming of the comming the	verriding royalty interest owners beingled zones compatible with each of production? h, state or federal lands, has either tranagement been notified in writing le to this well: PC-1256	en notified by certified mail? other? he Commissioner of Public Lands of this application? creage dedication.	Yes X No X Yes X No X Yes X No
For zones with no production histo Data to support allocation method Notification list of working, royalt	at least one year. (If not available, ory, estimated production rates and so or formula. y and overriding royalty interests for documents required to support com	supporting data. or uncommon interest cases.	
	PRE-APPRO	OVED POOLS	
If application is	s to establish Pre-Approved Pools, t	he following additional information wi	ll be required:
List of other orders approving downho List of all operators within the propose Proof that all operators within the prop Bottornhole pressure data.	ed Pre-Approved Pools	••	
l hereby certify that the information	n above is true and complete to	the best of my knowledge and beli	ief
SIGNATURE	TITLEPr	oduction Clerk	date <u>10-8-2013</u>
TYPE OR PRINT NAME Jerry W	. Sherrell	TELEPHONE NO. (575) 748-1288
E-MAIL ADDRESS jerrys@mec.	com		

DISTRICT |
1625 N. French Dr., Hobbs, NM 88240
Phone; (275) 393-6161 Faz; (375) 393-0720
DISTRICT; ||
811 S. First St., Artesia, NM 88230
Phone; (375) 748-1283 Fax; (575) 748-9720
DISTRICT; ||
1000 Riu Brazzo, Russi, Aztec, NM 87410
Phone; (305) 334-6178 Fax; (505) 334-6170
DISTRICT IV
1220 S. St. Francis Dr., Santa Fc, NM 87505
Phone; (305) 476-1460 Fax; (505) 476-3462

State of New Mexico Energy, Minerals & Natural Resources Department OIL CONSERVATION DIVISION 1220 South St. Francis Dr. Santa Fe, New Mexico 87505

Form C-102 Revised August 1, 2011 Submit one copy to appropriate District Office

DAMENDED REPORT

٨١	² 1 Number			Pool Code		The state of the s	Pool Name	egentario		
30-015-	40928		97270)		mano; Delawa	ire		A A C 1844 A B L C 1811 A B L C	
Property C	ode			DAT	Property Nami			We	ll Number	
38891				KAZ	ORBACK F			5		
OGRID 1 013837	NO.		N	IACK F	Operator Nam	RPORATIO!	V	Elevation 3747'		
			,,,,,,,,,,,,,,,,,,,,,,,,,,,,,,,,,,,,,,,	in tost E	Surface Locat					
UL or lot No.	Section	Township	Range	Lot Ida	Feet from the	North/South line	Feet from the	East/West inte	County	
E	3	18-S	31-E		1650	NORTH	330	WEST	EDDY	
				Dottom Hal		erent From Surface	***		• 1 * 100 WINNEY VARAGE	
UL or lot No.	Section	Township	Range	Lat Idn	Feet from the	North/South line	Feet from the	Fast/West line	County	
		. 44113714	, and a	12						
Dedicated Acres	Joint or	Infill (Consolidation C	ode Ord	er No.					
40										
					market in the color of the colo			The state of the s		
40.05 A	AC.	40.09	9 A <u>C.</u>	40	.11 AC.	40.15 AC.	of such times proling agre heretofore er	ocation pursuent to a contain or working interest, or ement in a compulsory is usered by the dission	to a volustary rding order	
SEE DET	AIL (COORDINATE 27 NME	s		11	Weaver		
	1/1/05 1/440		Y= 647	LOCATION 2481.2 N 1121.5 E		The same and the s	dweaye E-mail As	r@mec.com_	A TABLE TO MANY MAN AND LOCATION	
DETAIL 3747.6' 3746.2'		LAT. = 32.779139" N LONG. = 103.864411" W			,		t hereby cert was plotted t me or under	SURVEYOR CERTIFICAT Thereby cerufy that the well location shown was plotted from field notes of extinal surveys me or under my supervision, and that the sur- and correct to the best of my belief		
500' 3746.7'	3741.4'	CORN TO SURVINI (TO)		ļ		and the contract of the contra	Date of Sur Signature &	JUNE 6, 201.		
				RE	CEIVE	D		EN METO	Contraction of the contraction o	

JUL 13 2012

MAILROOM

DISTRICT 1
1625 N. French Dr., Hobbs, NM 88240
Phone: (575) 393-6161 Fax: (575) 393-0720
DISTRICT II
811 S. First St., Artesia, NM 88210
Phone: (575) 748-1283 Fax: (375) 748-9720
DISTRICT III
1600 Rio Brazoa Rond, Aztec, NM 87410
Phone: (503) 334-6176 Fax: (305) 334-6170
DISTRICT IV
1220 S. St. Francia Dr., Sants Fe, NM 87505
Phone: (503) 476-3460 Fax: (505) 476-3462

State of New Mexico Energy, Minerals & Natural Resources Department OIL CONSERVATION DIVISION 1220 South St. Francis Dr. Santa Fe, New Mexico 87505

Form C-102
Revised August 1, 2011
Submit one copy to appropriate
District Office

DAMENDED REPORT

WELL LOCATION AND ACREAGE DEDICATION PLAT

API Number	Pool Code 58060		
Property Code 38891	1	y Name K FEDERAL	Well Number 5
OGRID No. 013837		ORPORATION	Elevation 3747'

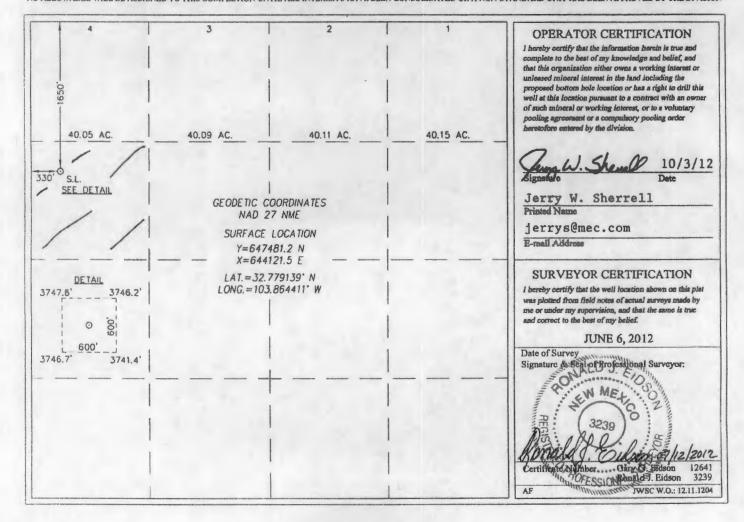
Surface Location

UL or lot No.	Section	Township	Range	Lot Idn	Feet from the	North/South line	Feet from the	Bast/West line	County
E	3	18-S	31-E		1650	NORTH	330	WEST	EDDY

Bottom Hole Location If Different From Surface

UL or lot No.	Section	Township	Range	Lot Idn	Feet from the	North/South line	Feet from the	East/West line	County
Dedicated Acres	Joint or	Infill C	onsolidation C	ode Ord	er No.				

NO ALLOWABLE WILL BE ASSIGNED TO THIS COMPLETION UNTIL ALL INTERESTS HAVE BEEN CONSOLIDATED OR A NON-STANDARD UNIT HAS BEEN APPROVED BY THE DIVISION



MEMO

DATE:

May 24, 2013

TO:

NMOCD

FROM:

STACI SANDERS

MACK ENERGY CORPORATION

RE:

RAZORBACK FEDERAL LEASE

NMNM-89882 T18S, R31E

SECTION 3: LOTS 3, 4, S/2NW/4 EDDY COUNTY, NEW MEXICO

Mack Energy Corporation respectfully requests approval to surface commingle production from our Razorback Federal Lease. The Razorback Federal Lease has production from the Delaware and San Andres formations and we would like to commingle the production at the Tank Battery. Allocation for the oil and gas will be done using periodic well tests at the Tank Battery.

All wells going into the Tank Battery have identical working and revenue interests.

Please do not hesitate to contact me should you require any further information.

Sincerely,

Mack Energy Corporation

Staci Sanders
Land Department

Razorback Federal - Interest Owners

Office of Natural Resources P.O. Box 25627 Denver, CO 80225-0627

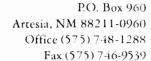
Marathon Oil Company P.O. Box 2069 Houston, TX 77252-2069

Chase Oil Corporation P.O. Box 1767 Artesia, NM 88211

Robert C. Chase P.O. Box 297 Artesia, NM 88211

Ventana Minerals LLC P.O. Box 359 Artesia, NM 88211

DiaKan Minerals LLC P.O. Box 693 Artesia, NM 88211





October 8, 2013

VIA CERTIFIED MAIL 7013 0600 0001 7892 4341

Commissioner of Public Lands PO Box 1148 Santa Fe, NM 87504-1148

Dear Sir or Madam:

Mack Energy Corporation is requesting administrative approval from the NMOCD for approval to Downhole Commingle the Tamano; San Andres (58060), Tamano; Delaware (97270) production in the Razorback Federal #5. Production will be commingled at a tank battery located in the NW/4 NW/4 Sec. 3 T18S R31E. There is currently a surface commingling order in place for this lease.

Ownership is common between the Razorback Lease.

Allocation for oil and gas will be done using the subtraction method. The Razorback Federal #5 has been producing for some time and production is steady. Each well will be tested periodically to insure accuracy Should you have any questions please contact me @ 575-748-1288.

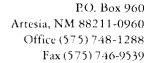
Sincerely,

Jerry W. Sherrell Production Clerk jerrys@mec.com

Jeny W. Shenall

JWS/

Enclosures





October 8, 2013

VIA CERTIFIED MAIL 7013 0600 0001 7892 4358

Marathon Oil Company PO Box 2069 Houston, TX 77252-2069

Dear Sir or Madam:

Mack Energy Corporation is requesting administrative approval from the NMOCD for approval to Downhole Commingle the Tamano; San Andres (58060), Tamano; Delaware (97270) production in the Razorback Federal #5. Production will be commingled at a tank battery located in the NW/4 NW/4 Sec. 3 T18S R31E. There is currently a surface commingling order in place for this lease.

Ownership is common between the Razorback Lease.

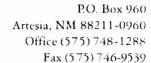
Allocation for oil and gas will be done using the subtraction method. The Razorback Federal #5 has been producing for some time and production is steady. Each well will be tested periodically to insure accuracy Should you have any questions please contact me @ 575-748-1288.

Sincerely,

Jerry W. Sherrell Production Clerk jerrys@mec.com

JWS/

Enclosures





October 8, 2013

VIA CERTIFIED MAIL 7013 0600 0001 7892 4365

Bureau of Land Management 620 E. Greene Street Carlsbad, NM 88220

Dear Sir or Madam:

Mack Energy Corporation is requesting administrative approval from the NMOCD for approval to Downhole Commingle the Tamano; San Andres (58060). Tamano; Delaware (97270) production in the Razorback Federal #5. Production will be commingled at a tank battery located in the NW/4 NW/4 Sec. 3 T18S R31E. There is currently a surface commingling order in place for this lease.

Ownership is common between the Razorback Lease.

Allocation for oil and gas will be done using the subtraction method. The Razorback Federal #5 has been producing for some time and production is steady. Each well will be tested periodically to insure accuracy Should you have any questions please contact me @ 575-748-1288.

Sincerely,

Jerry W. Sherrell Production Clerk jerrys@mec.com

JWS/

Enclosures