TYPE NSL


PPRG 1330155175

ABOVE THIS LINE FOR DIVISION USE ONLY

NEW MEXICO OIL CONSERVATION DIVISION

- Engineering Bureau -

1220 South St. Francis Drive, Santa Fe, NM 87505



		ADMINISTRATIVE APPL	ICATION CHECKLIST							
T⊦	HIS CHECKLIST IS N	MANDATORY FOR ALL ADMINISTRATIVE APPLICA WHICH REQUIRE PROCESSING AT T		AND REGULATIONS						
Applic	ation Acronym									
	[DHC-Dow [PC-Pe	andard Location] [NSP-Non-Standard P nhole Commingling] [CTB-Lease Co pol Commingling] [OLS - Off-Lease S [WFX-Waterflood Expansion] [PMX- [SWD-Salt Water Disposal] [IPI alified Enhanced Oil Recovery Certifica	mmingling] [PLC-Pool/Lease Comr torage] [OLM-Off-Lease Measuren Pressure Maintenance Expansion] -Injection Pressure Increase]	mingling] nent]						
[1]	TYPE OF A	Apache Corp. 30-025-412								
	[A]	us Dedication	30-025-412							
	Chec	k One Only for [B] or [C]		Bertha J. Barbe						
	[B]	Commingling - Storage - Measurement DHC CTB PLC		Mo E						
	[C]	Injection - Disposal - Pressure Increas WFX PMX SWD		150 miles 150 miles						
	[D]	Other: Specify								
[2]	NOTIFICAT [A]	TION REQUIRED TO: - Check Those Working, Royalty or Overriding		5 32						
	[B]	Offset Operators, Leaseholders of	r Surface Owner							
	[C]	Application is One Which Require	res Published Legal Notice							
	[D]	Notification and/or Concurrent A U.S. Bureau of Land Management - Commissioner	pproval by BLM or SLO of Public Lands, State Land Office							
	[E] For all of the above, Proof of Notification or Publication is Attached, and/or,									
	[F]	Waivers are Attached								
[3]		CURATE AND COMPLETE INFOR ATION INDICATED ABOVE.	RMATION REQUIRED TO PROCE	ESS THE TYPE						
	al is <mark>accurate</mark> a	TION: I hereby certify that the information complete to the best of my knowleds equired information and notifications are	ge. I also understand that no action w							
	Note	: Statement must be completed by an individu	al with managerial and/or supervisory capac	ity.						
	Catanach Type Name	Signature Lataut	Agent for Apache Corpo	Agent for Apache Corporation Title						
		10/28/13	drcatanach@netscape.co	<u>om</u>						

CERTIFIED MAIL RETURN RECEIPT REQUESTED

TO: Poco Partners, Ltd.

P.O. Box 2148

Midland, Texas 79702-2148

Re: Apache Corporation

Application for Unorthodox Well Locations

Bertha J. Barber No. 15 (API No. 30-025-41281) Surface Location: 590' FNL & 145' FEL (Unit A) Bottomhole Location: 467' FNL & 10' FEL (Unit A)

Bertha J. Barber No. 16 (API No. 30-025-41282) 1310' FNL & 853' FEL (Unit A) All in Section 7, Township 20 South, Range 37 East, NMPM, Lea County, New Mexico

Ladies and Gentlemen:

Enclosed please find a copy of the application filed by Apache Corporation ("Apache") for authorization to drill its Bertha J. Barber Wells No. 15 & 16 at the unorthodox well locations described above. The wells will be dedicated to an existing 40-acre spacing and proration unit in the Eunice Monument Grayburg-San Andres Pool comprising the NE/4 NE/4 of Section 7. This unit is currently dedicated to Apache's existing Bertha J. Barber Well No. 2. The unorthodox locations are necessary in order to effectively and efficiently drain the Bertha J. Barber Lease, and to complete a 40-acre five spot injection pattern at such time in the future as this lease may be subject to secondary recovery operations.

As the owner of an interest that may be affected by the proposed unorthodox oil well locations, you are being provided notice as per Division rules and regulations. Objections must be filed in writing at the Division's Santa Fe office within 20 days from the date this notice was sent to you. If no objection is received within twenty days after the filing of this application and proof of notice with the Division, the application may be approved.

If you should have any questions, please call me at (505) 690-9453.

Sincerely,

David Catanach

Agent-Apache Corporation 303 Veterans Airpark Lane

Suite 3000

Midland, Texas 79705

line. Both of these wells, if drilled, will also be dedicated to the NE/4 NE/4 of Section 7 in the Eunice Monument Grayburg-San Andres Pool.

The Eunice Monument Grayburg-San Andres Pool is currently governed by Division Rule 19.19.15.9 which requires standard 40-acre oil spacing and proration units with wells to be located no closer than 330 feet to the outer boundary of the spacing unit.

The NE/4 NE/4 of Section 7 is a part of the Bertha J. Barber Lease, which comprises the E/2 E/2 of Section 7, and the NW/4 NW/4 & NW/4 SW/4 of Section 8. This fee lease is owned 87.875% (WI) by LeaCo New Mexico Exploration & Production, LLC, which is an Apache entity, and 12.125% (WI) by Poco Partners, Ltd. The two offset 40-acre tracts that are affected by the unorthodox locations are the NW/4 NW/4 of Section 8, which is affected by the Bertha J. Barber No. 15, and the SE/4 NE/4 of Section 7, which is affected by the Bertha J. Barber No. 16. The affected NW/4 NW/4 of Section 8 is currently operated in the Eunice Monument Grayburg-San Andres Pool by Apache. The affected SE/4 NE/4 of Section 7 is currently not developed in the Eunice Monument Grayburg-San Andres Pool. Pursuant to Division rules, Apache is providing notice of this application, by certified mail return receipt, to Poco Partners, Ltd., the only working interest owner affected by these unorthodox well locations.

The attached map shows the current and proposed well development pattern within the NE/4 NE/4 of Section 7, and the NW/4 NW/4 of Section 8. The proposed unorthodox locations are necessary: i) in order to efficiently and effectively drain and develop the Bertha J. Barber Lease; and ii) to complete an efficient and effective 40-acre five spot injection pattern at such time in the future as this lease may be subject to a pilot of full-scale secondary recovery operations in the Grayburg-San Andres interval.

Attached are Form C-102's for each well showing the proposed well, well locations and dedicated acreage. Also attached is a map that shows the current and proposed well development pattern within the NE/4 NE/4 of Section 7 and the NW/4 NW/4 of Section 8. Also shown on this map is the affected offset acreage.

In summary, approval of the application will provide Apache Corporation the opportunity to recover additional oil and gas reserves from the Eunice Monument Grayburg-San Andres Pool underlying the NE/4 NE/4 of Section 7 that may otherwise not be recovered by the existing or proposed producing wells, thereby preventing waste, and will not violate correlative rights.

If you should have any questions, please call me at (505) 690-9453.

Apache Corporation Application for Unorthodox Well Locations Bertha J. Barber Wells No. 15 & 16 Page 3

Sincerely,

David Catanach, Agent Apache Corporation 303 Veterans Airpark Lane Suite 3000 Midland, Texas 79705

Xc: OCD-Hobbs

DISTRICT 1
1625 N. French Dr., Hobbs, NM 88240
Pilone (575) 393-6161 Fax: (575) 393-0720
DISTRICT II
811 S. Fizzi Si., Artesia, NM 88210
Phorte, (575) 748-1283 Fax: (575) 748-9720
DISTRICT III
1000 Rio Brazon Road, Aziec, NM 87410
Phone: (503) 334-6178 Fax: (505) 334-6170
DISTRICT III
220 S. S. Francis Dr., Santo Fe, NM 87505
Phone: (505) 476-3460 Fix: (505) 476-3462

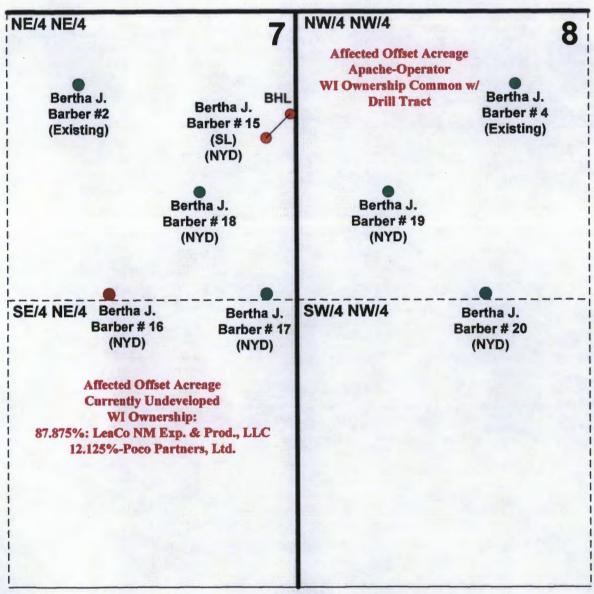
State of New Mexico Energy, Minerals & Natural Resources Department OIL CONSERVATION DIVISION 1220 South St. Francis Dr. Santa Fe, New Mexico 87505

Form C-102 Revised August 1, 2011 Submit one copy to appropriate District Office

□AMENDED REPORT

WELL LOCATION AND ACREAGE DEDICATION PLAT


Al	Pl Number		1	Pool Code		Pool Name					
30-025-						m	Monument, Grayburg / SAN-Andres Ty Name Well Number				
Property Code			Property Name BERTHA J BARBER					J 0	ľ		
000101	1-			BI						16	
OGRID No.			Operator Name APACHE CORPORATION						Elevation 3554'		
873				711711		e Locat				3334	
UL or lot No.	Section	Township	Range	Lot Idn	Feet fro		North/South line	Feet from the	East/West line	County	
A A	7	20-S	37-E	Lot tall	13		NORTH	853	EAST	LEA	
		20-5	J/-L						EAST	LEA	
							erent From Surface				
UL or let No.	Section	Township	Range	l zot ldn	Feet fro	an the	North/South line	Feel from the	East/West line	County	
		·					<u> </u>				
Dedicated Acres	Joint or	1000	Consolidation C	.ooe Oro	ler No						
ATTOWARTE W	HI DE ACCIO	יים פועד חד חשוע	OMBIEMIONIE	TTO ALL DUTT	DPCTC HAV	e deen (YONGOL IDATED OR A A	IOM_CTANTO A D D 1	INIT HAS BEEN APPROVE	אופועות פטד עם חי	
ALLOWADEE W	EL DE ABOIO	NOOD TO TILLS CO	OMI ESTION OF	ALEX MODE HALL	accoro in v	C DISEASE	ONSOLADATED OR AT	ישאקיואוטיוטי	AUI IIAS DECIVAI (ACVE	DBI INCDIVISIO	
	Т					-			ED ATOR OFFICE	O A TRION!	
	1		,			- 1		1	ERATOR CERTIFIC certify that the information he		
					- 1	complete to the bes			and belief, and		
	1					- (-,01		organization either owns a wo f mineral interest in the land in		
	1		i				<u>.</u>	propose	d bottom hole location or has a	s right to drill this	
	1								his location pursuant to a comb mineral or working interest, or		
	1		1	l			+1	pooling	agreement or a compulsory po		
							853	nereto)	re entered by the division.		
	l						.1				
	i			I		i	13.2	Signati	belle logen	7-23-/3	
	1			}		1		Signa		Date	
}			GEODETIC COORDINATES NAD 27 NME					Printer	Muhille Cooper Date Michelle Cooper michelle Cooper dapacheco mail Address		
	1		1000 2	7 NML		ĺ		11 /	/ 11	2	
I				LOCATION		1		Anic F-mail	Address	o apacheco	
				416.8 N 042.6 E		_			744.655		
	1					1		SUI	RVEYOR CERTIFIC	CATION	
LAT.=32.591292° N LONG.=103.284481° W					1		ŧ I	certify that the well location s			
	LUNG. = PUS).20440 i I	y	i			ted from field notes of actual s electory supervision, and that t				
	1			35' 29" N		1			ect to the bost of my belief.	are saute is troe	
	1		LONG.=103	17' 04"	W	1			JULY 9, 2013	3	
	I			,		1		Date of			
	i					- 1		Signatu	Survey	Surveyor	
	I			1		1				Surveyor C. C. M.	
	1			1				ا ا	W ME	· 02//	
									m! / 10		
	,			1		1		D.	3239	G	
	1			1		1		Mm	The state of	67/18/2013	
	1			1				Oertific	ato Manber Gary G	Hillian 12641	
	1					i			White Town Control of the Control of	Eidson 3239	
				1				ACK	What was the second	C W.O : 13.11.0787	



37E

Apache Corporation
Application for Unorthodox Well Locations
Bertha J. Barber Wells No. 15 & 16

208



U.S. Postal Service TM CERTIFIED MAILT RECEIPT 4832 (Domestic Mail Only; No Insurance Coverage Provided) For delivery information visit our website at www.usps.com@ BE VICE MIDLAND TX 79702-2148 8711 \$ Postage \$1.32 0507 Certified Fee 1000 \$3.10 68 Return Receipt Fee (Endorsement Required) Here \$2,55 Restricted Delivery Fee (Endorsement Required) OCT 28 2013 0600 \$0.00 Poco Partners, Ltd. 57 10/28/2013 Sent P.O. Box 2148 W 707 Stree Midland, Texas 79702-2148 or PC City, : PS Fo structions





CERTIFIED MAIL RECEIPT (Domestic Mail Only; No Insurance Coverage Provided) 7 DALLAS TX 75205 ĽΩ Postage 7 2013 40 Certified Fee \$3.10 Postmark 000 Return Receipt Fee (Endorsement Required) Here \$2.55 Restricted Delivery Fee (Endorsement Required) \$0.00 0600 Donald E. Richter & 97 11/07/2013 Sent To Glenda L. Richter 013 Street, #9 Willow Wood Street City, St. Dallas, Texas 75205-3829 PS Form uction

U.S. Postal Service ™ CERTIFIED MAILT RECEIPT (Domestic Mail Only; No Insurance Coverage Provided) For delivery information visit our website at www.usps.com LUBBOCK TX 79407 Postage \$1.32 0501 Certified Fee \$3.10 702013 Return Receipt Fee (Endorsement Required) \$2.55 Restricted Delivery Fee (Endorsement Required) \$0.00 Virginia A. Desmond 11/07/2013 5502 20th Street Street, or PO t Lubbock, Texas 79407-0951 City, St PS For uction

m

m

871

0001

090

701

