12/16/2013

PE CTB

PMAM 1335 0595 65

ABOVE THIS LINE FOR DIVISION USE ONLY

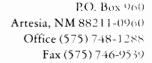
### NEW MEXICO OIL CONSERVATION DIVISION - Engineering Bureau -



1220 South St. Francis Drive, Santa Fe, NM 87505

#### **ADMINISTRATIVE APPLICATION CHECKLIST**

		ADMINISTRATIV	LAFFLICA	TION CHECKLIST							
THI	S CHECKLIST IS M			FOR EXCEPTIONS TO DIVISION RULES SION LEVEL IN SANTA FE	S AND REGULATIONS						
A pplic	[DHC-Dov [PC-P	andard Location] [NSP-Non wnhole Commingling] [CT ool Commingling] [OLS - [WFX-Waterflood Expans [SWD-Salt Water Dis	B-Lease Commin Off-Lease Storag ion] [PMX-Pressu sposal] [IPI-Inject	ion Unit] [SD-Simultaneous Degling] [PLC-Pool/Lease Comme] [PLC-Pool/Lease Comme] [PLM-Off-Lease Measureme] [PPR-Positive Production Re	ingling] ent]						
[1]	TYPE OF AI [A]	PPLICATION - Check The Location - Spacing Unit	ose Which Apply f - Simultaneous De	for [A] edication							
	Check [B]	One Only for [B] or [C] Commingling - Storage DHC		C OLS OLM	<b>2</b> 11						
	[C]	Injection - Disposal - Pre WFX PMX		nhanced Oil Recovery IPI	3 A						
	[D]	Other: Specify			0 6						
[21	NOTIFICAT [A]	TION REQUIRED TO: - C  Working, Royalty o		h Apply, or ☐ Does Not Apply lty Interest Owners	- E CO CO						
	[B]	Offset Operators, L	easeholders or Sur	face Owner							
	[C]	Application is One Which Requires Published Legal Notice									
	[D]	Notification and/or U.S. Bureau of Land Manageme	Concurrent Appro	val by BLM or SLO							
	[E]	For all of the above	, Proof of Notifica	tion or Publication is Attached,	and/or,						
	[F]	Waivers are Attache	ed								
[31		CCURATE AND COMPLATION INDICATED ABO		TION REQUIRED TO PROC	ESS THE TYPE						
	al is accurate		f my knowledge. I	submitted with this application also understand that no action mitted to the Division.							
	Note:	Statement must be completed	by an individual with	managerial and/or supervisory capa	city.						
	W. Sherrell	- Jangle	I Should	Production Clerk	12/9/13						
Print o	r Type Name	Signature		Title	Date						
				jerrys@mec.com e-mail Address							





December 9, 2013

Oil Conservation Division Attn: David Brooks 1220 South St. Francis Dr. Santa Fe, NM 87505

Dear Sir:

Mack Energy Corporation is requesting administrative approval from the NMOCD for approval of surface commingling of production from our Deep Jack #1 Lease(E-5014-6) and Black Jack State Lease(VB-1313). Production from the WC-025 G-06 S183518A, Bone Spring will be commingled at Black Jack State #1 Tank Battery located in the NE/4 SE/4 Sec. 18 T18S R35E. The Black Jack State #1 is currently producing and we are scheduled to drill the Deep Jack #1 this month.

Both leases have identical working interest ownership; however, a difference in royalty and overriding royalty ownership exists between the two leases. All interest owners have been notified of this Application via certified mail.

Allocation for oil and gas will be done using test heater and gas meter as shown in the facility diagram. Each well will be tested periodically to insure accurate allocation.

Should you have any questions please contact me @ 575-748-1288.

Sincerely,

Jerry W. Sherrell Production Clerk jerrys@mec.com

JWS/

<u>District I</u>
1625 N. French Drive, Hobbs, NM 88240
<u>District II</u>
811 S. First St., Artesia, NM 88210
<u>District III</u>
1000 Rio Brazos Road, Aztec, NM 87410
<u>District IV</u>

1220 S. St Francis Dr, Santa Fe, NM 87505

E-MAIL ADDRESS: \_\_jerrys@mec.com\_

State of New Mexico
Energy, Minerals and Natural Resources Department

Form C-107-B Revised August 1, 2011

#### OIL CONSERVATION DIVISION

1220 S. St Francis Drive Santa Fe, New Mexico 87505 Submit the original application to the Santa Fe office with one copy to the appropriate District Office.

APPLICA	ATION FOR ST	URFACE (	COMMINGLING	(DIVERSE	OWNERSHIP)			
OPERATOR NAME: MACK ENERGY CORPORATION								
OPERATOR ADDRESS: PO BOX 960 ARTESIA, NM 88211-0960								
APPLICATION TYPE:								
Pool Commingling X Lease Commingling Pool and Lease Commingling Off-Lease Storage and Measurement (Only if not Surface Commingled)								
LEASE TYPE:		☐ Federa	-					
Is this an Amendment to exist Have the Bureau of Land Mat X Yes  \text{No}	ting Order? [Ye nagement (BLM) a	s X No If" and State Land	'Yes", please include t l office (SLO) been not	he appropriate O tified in writing o	rder No of the proposed comm	ingling		
	Please		L COMMINGLIN s with the following in					
(I) Pool Names and Codes  Gravities / BTU of Non-Commingled Production  Calculated Gravities / BTU of Commingled Production  Calculated Value of Commingled Production  Calculated Value of Commingled Production								
(2) Are any wells producing a		Yes No						
(4) Measurement type:  (5) Will commingling decreas  (1) Pool Name and Code. WC (2) Is all production from sam (3) Has all interest owners beer	Please -025 G-06 S183518A e source of supply?	(B) LEAS attach sheets, Bone Spring	SE COMMINGLIN s with the following in	IG				
(4) Measurement type: $\square M$				<b>6</b> .03				
	(C)	POOL and	LEASE COMMIN	GLING				
		attach sheet	s with the following in	nformation		- 34 - 15		
(1) Complete Sections A and	Ε.							
	(D) OFF	-LEASE ST	ORAGE and MEA	SUREMENT				
			ets with the following					
<ul><li>(1) Is all production from sam</li><li>(2) Include proof of notice to</li></ul>		□Yes □N	0					
	(E) ADDITIO	NAL INFO	RMATION (for all	application ty	(pes)			
			s with the following in	nformation				
(1) A schematic diagram of fa (2) A plat with lease boundari (3) Lease Names, Lease and V	es showing all well an	nd facility locati	ons. Include lease number	ers if Federal or Sta	ate lands are involved.			
I hereby certify that the informa	ion above is true and	complete to the	best of my knowledge an	d belief.				
SIGNATURE: Jenny L	1 (1)		TLE:PRODUCTION (		DATE: 12.	9-2013		
TYPE OR PRINT NAME JER	RYW SHERRELL			TELEPHON	JE NO.: 575-748-1288			

District.1
1625 N. French Dr., Hobbs, NM 88240
Phone: (575) 393-0161 Fax. (575) 393-0720
District.10
811 S. First St., Artesia, NM 88210
Phone: (575) 748-1283 Fax: (575) 748-0720
District.111
1000 Rio Brazos Road, Aziec, NM 87410
Phone: (505) 334-6178 Fax: (505) 334-6170
District.11V
1220 S. St. Francis Dr., Santa Fe, NM 87505

Phone: (505) 476-3460 Fax: (505) 476-3462

# State of New Mexico Energy, Minerals & Natural Resources Department OIL CONSERVATION DIVISION 1220 South St. Francis Dr. Santa Fe, NM 87505

Form C-102 Revised August 1, 2011 Submit one copy to appropriate District Office

■ AMENDED REPORT

#### WELL LOCATION AND ACREAGE DEDICATION PLAT

30-025-41499			9	<sup>2</sup> Pool Code 7 <b>7930</b>	WC-025 6-06 5183518A; Bone Spring					ipring	
<sup>4</sup> Property Code			<sup>5</sup> Property Name							Vell Number	
40248		DEEP JACK								I	
OGRID No.		8 Operator Name								<sup>9</sup> Elevation	
13837		MACK ENERGY CORPORATION								3953.2	
<sup>10</sup> Surface Location											
UL or lot no.	Section	Township	Range	Lot Idn	Feet from the	North/South line	Feet from the	East/We	st line	County	
L	17	18 S	35 E		2310	SOUTH	990	WE	ST	LEA	
	" Bottom Hole Location If Different From Surface										
UL or lot no. Section T		Township	Range	Lot Idn	Feet from the	North/South line	Feet from the	East/West line		County	
12 Dedicated Acres	13 Joint o	r Infill 14 Con	solidation C	Code 15 Or	der No.						
40											

No allowable will be assigned to this completion until all interests have been consolidated or a non-standard unit has been approved by the division.

	N89'51'03"E	2648.36 FT	N89'49'48"E	2646.35 FT		"OPERATOR CERTIFICATION
	NW CORNER SEC. 17	N/4 CORNER SEC.		NE CORNER SEC. 17		Livereby certify that the information contained herein is true and complete
	LAT. = 32.7549626'N LONG. = 103.4878371'W	LAT. = 32 7549234 LONG. = 103.4792253		LAT. = 32.7548863'N LONG. = 103.4706198'W		to the best of my knowledge and belief, and that this organization either
	NMSP EAST (FT)	NMSP EAST (FT)		NMSP EAST (FT)		owns a working interest or unleased mineral increst in the land including
	N = 639404.07 E = 759933.05	N = 639411.06 E = 762580.83		N = 639419.02 E = 765226.60		the proposed bottom hole location or has a right to drill this well at this
NO0'42'22	E = 108800.00			2 = 700220.00	S00'42'06''	location pursuant to a contract with an owner of such a numeral or worsing
42			ĺ		42'0	interest, or to a voluntary pooling agreement or a compulsion, occuring
2 W		,			9	order nercusture entered by the division
2649.20 FT	W/4 CORNER SEC. 17 LAI. = 32.7476829'N	COORDIN USING T AMERICA (NAD27)	E AND LONGITUDE NATES ARE SHOWN HE NORTH NO DATUM OF 1927 , AND ARE IN DEGREE FORMAT.		2650.55 FT	Jerry W. Sherrell Printed Name  jerry Se mec. Com Eminal Address
	LONG. = 103.4877999'W NMSP EAST (FT) N = 636755.69 E = 759965.63			E/4 CORNER SEC. 17 LAT. = 32.7476029 N LONG. = 103.4705847 W		Perman Address  *SURVEYOR CERTIFICATION
N00"42"12"W	990'	SURFACE DEEP JACK ( LOCATION ELEV. = 3953 LAT. = 32.74 LONG. = 103 NMSP EAST ( N = 636420. E = 760959.6	3.2' 67389'N (NAD27 .4845761'W FT) 16	NMSP EAST (FT) N = 636769.28 E = 765258.98	500'36'12 <b>"</b> E	I hereby certify that the well location shown on this plat was plotted from field notes of actual surveys made by me or under my supervision, and that the same is true and correct to the best of my belief OCTOBER 24, 2013
2648.14 FT	LAT, LONG NMSF N =	ORNER SEC. 17 S/4 CORNER: = 32.7404062'N LAT. = 32.740 = 103.4877632'W LONG. = 103.4; EAST (FT) NNEP EAST 634108.38 N = 63411 759998.05 E = 76264	03647'N 791489'W (FT) 4.54	COMPUTED SE CORNER SEC. 17 LAT. = 32.7+03366'N LONG. = 103.4705514'N NMSP EAST (FT) N = 634125.70 E = 765290.73	2646.14 FT	Signature and Seal of Protestional Staryofor  Certificate Number FILIMOX F LAR MILLO, PLS 12797  SURVEY NO. 2,900
	\$89'52'08*W	2649.51 FT	S89'47'55"W	2640.36 FT		

DISTRICT I
1625 N. French Dr., Hobbs, NM 88240
Phone: (373) 393-6161 Fax: (575) 393-0720
DISTRICT II
811 S. First St., Ariesta, NM 88210
Phone: (575) 748-1283 Fax: (575) 748-9720
DISTRICT III
1000 Rio Brazos Road, Aztec, NM 87410
Phone. (505) 334-6178 Fax: (505) 334-6170
DISTRICT IV
DISTRICT IV
2720 S. St. Francis Dr., Santa Fe, NM 87505

٠ 🍗

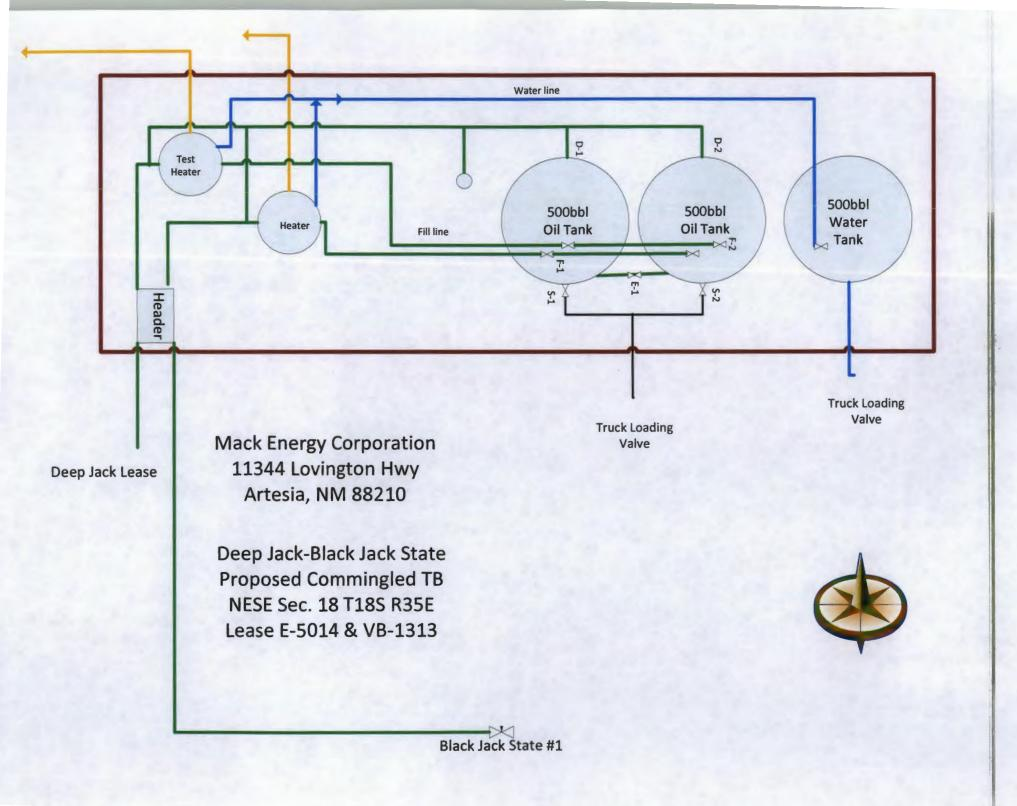
## State of New Mexico Energy, Minerals & Natural Resources Department OIL CONSERVATION DIVISION

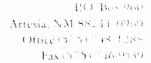
1220 South St. Francis Dr. Santa Fe, New Mexico 87505 Form C-102
Revised August 1, 2011
Submit one copy to appropriate
District Office

□ AMENDED REPORT

API Number 30-035-40533				Pool Code	7 7 W	-025 G-06	Pool Name 51835181		Spring	
Property Code 39176			97930 WC-025 G-06 5183518 A;  Property Name  BLACK JACK STATE						Well Number	
OGRID No. 013 837			Operator Name MACK ENERGY CORPORATION						Elevation 3956'	
	TOTAL TOTAL CONTROL OF THE STATE OF THE STAT				Surface Locat	ion				
UL or lot No.	Section 18	Township .	Range 35-E	Lot Idn	Feet from the 2285	North/South line SOUTH	Feet from the 330	East/West line EAST	Lea County	
	-	L	4-2	Buttom Hole	Location If Diff	erent From Surface		magnitude of the control of the cont	-	
UL or lot No.	Section	Township	Range	Lot Idn	Feet from the	North/South line	Feet from the	East/West line	County	
Dedicated Acres	Joint or	Infill C	onsolidation C	ode Ord	er No.					
ALLOWABLE W	/ILL BE ASSIG	NED TO THIS C	OMPLETION UI	VTIL ALL INTE	RESTS HAVE BEEN	CONSOLIDATED OR A 1	NON-STANDARD UNIT	HAS BEEN APPRO	VED BY THE DIVIS	
LOT	1							ATOR CERTII		
			GEODETIC C NAD 2	OORDINATES	5		complete to t	ify that the information the best of my knowled mization either owns a neral interest in the land	lge and belief, and working interest or	

proposed bottom bale location or has a right to drill this NAD 27 NML well at this location pursuant to a contract with an owner SURFACE LOCATION of such mineral or working interest, or to a voluntary pooling agreement or a compulsory pooling order Y = 636392.5 Nhardofore entered by the division X=759640.4 E 38 04 AC LOT 2 LAT = 32.746692' N LONG = 103 488867' W 8-30-2012 BOTTOM HOLE LOCATION Jerry W. Sherrell Printed Name Y=636379.9 N X= 755070.4 E Jerrys @mec. Con E-mail Address 38 12 AC (A) LOT 3 (1) SURVEYOR CERTIFICATION O 330 I hereby certify that the well location shown on this plat was plotted from field notes of actual surveys made by the or under my supervision, and that the same is true and correct to the best of my belief. MARCH 15, 2012 CORNER COORDINATES TABLE Date of Survey Signature & Scal of Professional Surveyor: 1 38 2C AC A) - Y=636742.0 N, X=7547371 E 0 RINALD J E/O LOT 4 1 - Y=636755.6 N, X=759966 O E (C) - Y=6354183 N X=7547493 E Y-635432 3 N. X-759982.0 E 4/2012 her Gary G. Eidson Ronald Y. Eadson 12641 Ronald 3- Caussian 12.11 0362 \* Amended 38 28 AC







December 9, 2013

Commissioner of Public Lands PO Box 1148 Santa Fe, NM 87504-1148

#### Dear Sir or Madam:

This letter will serve as notice, that Mack Energy Corporation has requested administrative approval from the NMOCD to surface commingle production from the Deep Jack Lease(E-5014-6) and the Black Jack State Lease(VB-1313). Production from the Bone Spring will be commingled at a central tank battery located in the NE/4 SE/4 Sec. 18 T18S R35E. The Black Jack State #1 currently produces at this facility and we are scheduled to drill the Deep Jack #1 soon.

Should your company have any objection, it must be filed in writing within twenty (20) days from the date of this notice. The Division Director may approve the application to surface commingle if no objection has been made within the 20 days after the application has been received.

Sincerely,

Jerry W. Sherrell Production Clerk jerrys@mec.com

JWS/

**Enclosures** 



P.O. Box 960 Acresia NM 88211 0860 Office 65551 06-1288 Fax (57577 16-0530

December 9, 2013

#### VIA CERTIFIED MAIL 7013 0600 0001 7892 4372

Plains Production, Inc. 1601 E. 19<sup>th</sup> Street Edmond, OK 73013

Dear Sir or Madam:

This letter will serve as notice, that Mack Energy Corporation has requested administrative approval from the NMOCD to surface commingle production from the Deep Jack Lease(E-5014-6) and the Black Jack State Lease(VB-1313). Production from the Bone Spring will be commingled at a central tank battery located in the NE/4 SE/4 Sec. 18 T18S R35E. The Black Jack State #1 currently produces at this facility and we are scheduled to drill the Deep Jack #1 soon.

Should your company have any objection, it must be filed in writing within twenty (20) days from the date of this notice. The Division Director may approve the application to surface commingle if no objection has been made within the 20 days after the application has been received.

Sincerely,

Jerry W. Sherrell Production Clerk

Jeny W. Shenell

JWS/

**Enclosures** 

#### MEMO

DATE:

October 11, 2013

TO:

**NMOCD** 

FROM:

STACI SANDERS

MACK ENERGY CORPORATION

RE:

SURFACE COMMINGLE / OFF LEASE STORAGE

**DEEP JACK STATE BLACK JACK STATE** 

ST NM E-5014-6

**ST NM VB-1313** 

NW/4SW/4 SEC. 17, T18S, R35E

SE/4 SEC. 18, T18S, R35E

LEA COUNTY, NEW MEXICO

LEA COUNTY, NEW MEXICO

Mack Energy Corporation respectfully requests approval to surface commingle production from our Deep Jack State Lease and Black Jack State Lease. Once the Deep Jack State #1 well is drilled it will produce from the Bone Springs formation. The Black Jack State #1 well also produces from the Bone Springs formation. Production from both leases will be commingled at the Black Jack State tank battery located in the NE/4 SE/4 of Sec. 18, T18S, R35E.

The working interests in these two leases are identical, but the net revenue interests are different due to an override and the royalty interests. See the attached lists.

Allocation for the oil and gas will be done using periodic well tests and a test gas meter.

Please do not hesitate to contact me should you require any further information.

Sincerely,

Mack Energy Corporation

Śtaci Sanders

**Land Department** 

#### Black Jack State - Interest Owners

Commissioner of Public La P.O. Box 25627 Denver, CO 80225-0627	ands	.00000000	.18750000 RI
Chase Oil Corporation P.O. Box 1767 Artesia, NM 88211		.85000000	.69062500 WI
Robert C. Chase P.O. Box 297 Artesia, NM 88211		.05000000	.04062500 WI
Ventana Minerals LLC P.O. Box 359 Artesia, NM 88211		.05000000	.04062500 WI
DiaKan Minerals LLC P.O. Box 693 Artesia, NM 88211		.05000000	.04062500 WI
	Totals	1.00000000	1.00000000

#### Deep Jack State - Interest Owners

Commissioner of Public La P.O. Box 25627 Denver, CO 80225-0627	ands	.00000000	.12500000 RI
Plains Production, Inc. 1601 E. 19 <sup>th</sup> Street Edmond, OK 73013		.00000000	.06000000 OR
Chase Oil Corporation P.O. Box 1767 Artesia, NM 88211		.85000000	.69275000 WI
Robert C. Chase P.O. Box 297 Artesia, NM 88211		.05000000	.04075000 WI
Ventana Minerals LLC P.O. Box 359 Artesia, NM 88211		.05000000	.04075000 WI
DiaKan Minerals LLC P.O. Box 693 Artesia, NM 88211		.05000000	.04075000 WI
	Totals	1.00000000	1.00000000