# Initial

# Application

## Part I

Received: <u>05/29/19</u>

This application is placed in file for record. It MAY or MAY NOT have been reviewed to be determined Administratively Complete

RECEIVED: 05/29/2019

REVIEWER:

MAM

PLC

APP NO:

pMAM1914954419

ABOVE THIS TABLE FOR OCD DIVISION USE ONLY

### **NEW MEXICO OIL CONSERVATION DIVISION**



- Geological & Engi	ineering Bureau – ((**********************************
1220 South St. Francis Driv	e, Santa Fe, NM 87505
ADMINISTRATIVE AP	PLICATION CHECKLIST
	IVE APPLICATIONS FOR EXCEPTIONS TO DIVISION RULES AND SING AT THE DIVISION LEVEL IN SANTA FE
Applicant: Hilcorp Energy Company	OGRID Number: 372171
Well Name: Canyon Largo Unit 3 & Canyon Largo Unit 131	IR <b>API:</b> 30-039-05543 / 30-039-23531
Pool: Ballard Pictured Cliffs & Devils Fork Gallup	Pool Code: 71439 & 17610
	N REQUIRED TO PROCESS THE TYPE OF APPLICATION FED BELOW
1) TYPE OF APPLICATION: Check those which app A. Location – Spacing Unit – Simultaneous De NSL NSP <sub>(PROJECT AREA)</sub>	
B. Check one only for [1] or [11]  [1] Commingling – Storage – Measureme  DHC DCTB PC  [11] Injection – Disposal – Pressure Increas	C DOLS DOLM e – Enhanced Oil Recovery
2) NOTIFICATION REQUIRED TO: Check those which A. Offset operators or lease holders  B. Royalty, overriding royalty owners, reversed. Application requires published notice  D. Notification and/or concurrent approved. Notification and/or concurrent approved. Surface owner  G. For all of the above, proof of notification to the notice required.	FOR OCD ONLY  Chapply.  Notice Complete  Application Content Complete  Val by SLO Val by BLM
3) <b>CERTIFICATION:</b> I hereby certify that the information administrative approval is <b>accurate</b> and <b>comp</b> understand that <b>no action</b> will be taken on this notifications are submitted to the Division.	lete to the best of my knowledge. I also
Note: Statement must be completed by an indi	vidual with managerial and/or supervisory capacity.
	5/29/2019
Nick Kunze - Operations Manager	Date
Print or Type Name	713-209-2449
	Phone Number
Signature	nkunze@hilcorp.com e-mail Address
)	o man na an oo

<u>District I</u> 1625 N. French Drive, Hobbs, NM 88240 District II 811 S. First St., Artesia, NM 88210

District III
1000 Rio Brazos Road, Aztec, NM 87410
District IV
1220 S. St Francis Dr, Santa Fe, NM
87505

State of New Mexico Energy, Minerals and Natural Resources Department

OIL CONSERVATION DIVISION

1220 S. St Francis Drive Santa Fe, New Mexico 87505

Form C-107-B Revised August 1, 2011

Submit the original application to the Santa Fe office with one copy to the appropriate District Office.

APPLICATION FOR SURFACE COMMINGLING (DIVERSE OWNERSHIP)							
	Energy Company						
OPERATOR ADDRESS: 382 Road	13100, Aztec, NM 87	410					
APPLICATION TYPE:	•						
Pool Commingling Lease Commingling	g Pool and Lease Co	mmingling Off-Lease	Storage and Measur	ement (Only if not Surface	e Commingled)		
LEASE TYPE:	State	ral					
Is this an Amendment to existing Order Have the Bureau of Land Management   ☐ Yes ☐ No	? □Yes ⊠No If (BLM) and State Land	"Yes", please include to d office (SLO) been not	the appropriate O tified in writing o	rder No f the proposed comm	ingling		
		OL COMMINGLIN s with the following in					
(1) Pool Names and Codes	Gravities / BTU of Non-Commingled Production	Calculated Gravities / BTU of Commingled Production		Calculated Value of Commingled Production	Volumes		
Devils Fork Gallup (17610)							
Ballard Pictured Cliffs (71439)							
<ul> <li>(2) Are any wells producing at top allowables?</li></ul>							
		SE COMMINGLIN s with the following in					
<ul> <li>(1) Pool Name and Code.</li> <li>(2) Is all production from same source of some same source of some same source of some same source of some some source of some some source of so</li></ul>	supply? Yes N certified mail of the prop	o	∐Yes ∏No	)			
		LEASE COMMIN s with the following in					
(1) Complete Sections A and E.							
				`			
(I		ORAGE and MEA					
(1) Is all production from same source of		ets with the following	information				
(2) Include proof of notice to all interest o		O					
(E) AI		RMATION (for all s with the following in		pes)			
(1) A schematic diagram of facility, include	ling legal location.						
<ul><li>(2) A plat with lease boundaries showing a</li><li>(3) Lease Names, Lease and Well Number</li></ul>	all well and facility locating and API Numbers.	ions. Include lease numbe	ers if Federal or Sta	te lands are involved.			
I hereby certify that the information above is	true and complete to the	best of my knowledge an	d belief.				
SIGNATURE:		TLE: Operations Man		ATE: 5/29/2019	9		
TYPE OR PRINT NAME Nick Kunz	e		TELEPH	ONE NO.: (713) 209-	2449		
E-MAIL ADDRESS:nkunze@hilcorp.com							

Well Location and Acresge Deligation Plat

Section A.

MARCH 18, 1958 Date

CANTON LARGO UNIT SP 078877 Operator EL PASO NATURAL GAS COMPANY 1.0080 Township 24-N Unit Letter P Section MPM Well No. Ranze SOUTH 1100 RAST Line 990 Feet From Line, Peer Prom Located 160 A . co Dedicate i Agresse. Counts G. L. Elevation OTERO PICTURED CLIFF EXTENSION PICTURED CLIFF Pool Name of Producing Formation

1. Is the Operator the only owner in the dedicate Lacronge outlined on the past below?

2. If the answer to question one is "no", have the interests of all the owners been massed the thy exchanging about . If answer is "yes" Type of consolitation, No agreement or otherwise? Yes

MAR 25 1958

3. If the answer to question two is "no", list all the ow respective interests below: Lant Description

Owner

Section B.

This is to certify that the information in Section A above is true and complete to the best of my knowledge and belief.

El Faso Hatural Gus Company

Operator

Original Signed D. C. Johnston Representative)

Box 997

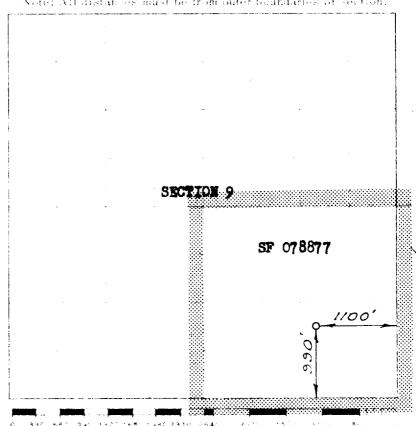
(Address)

Parmington, New Mexico

RECEIVED MAR 24 1958

U. S. GEOLOGICAL - TEY

FARMINGTON, NEW MEXICO



Scale 1 inches a part 1 rate

This is to certify told the above plat was be paired from their meters of actual surveys made by me or under my supervision and that the same are true and correct to the less of my knowledge and tellef.

Seal

### OIL CONSERVATION DIVISION

### STATE OF NEW MEXICO HERGY AND MINERALS DEPARTMENT

### P. O. BOX 2088

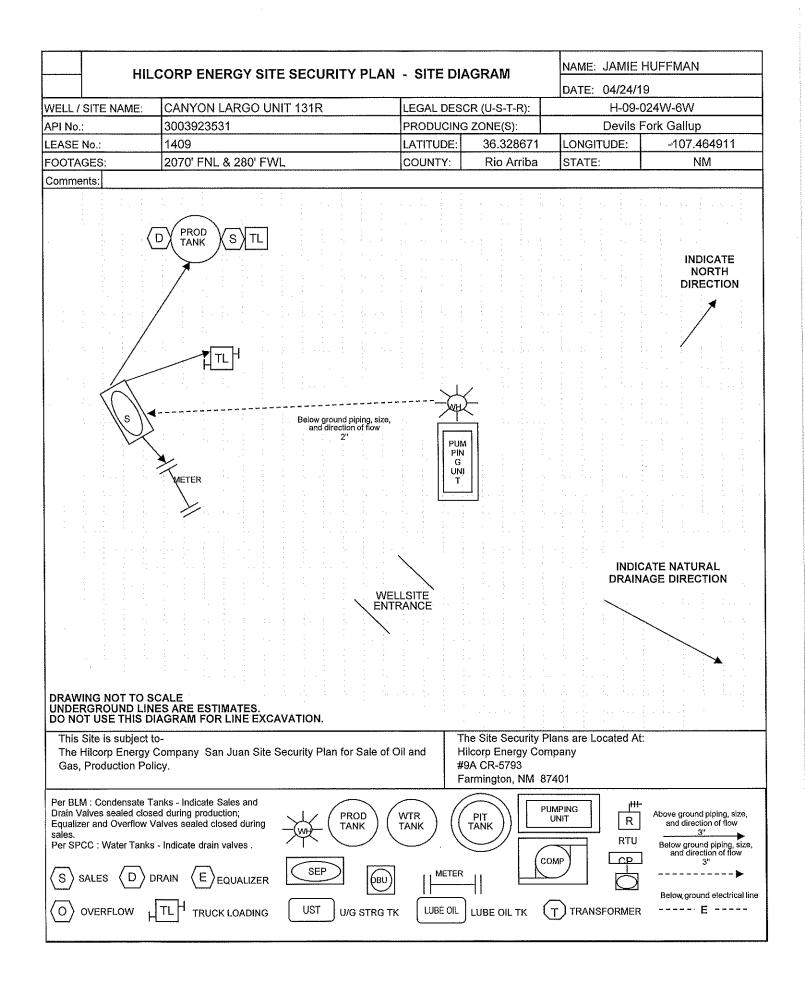
SANTA FE, NEW MEXICO 87501

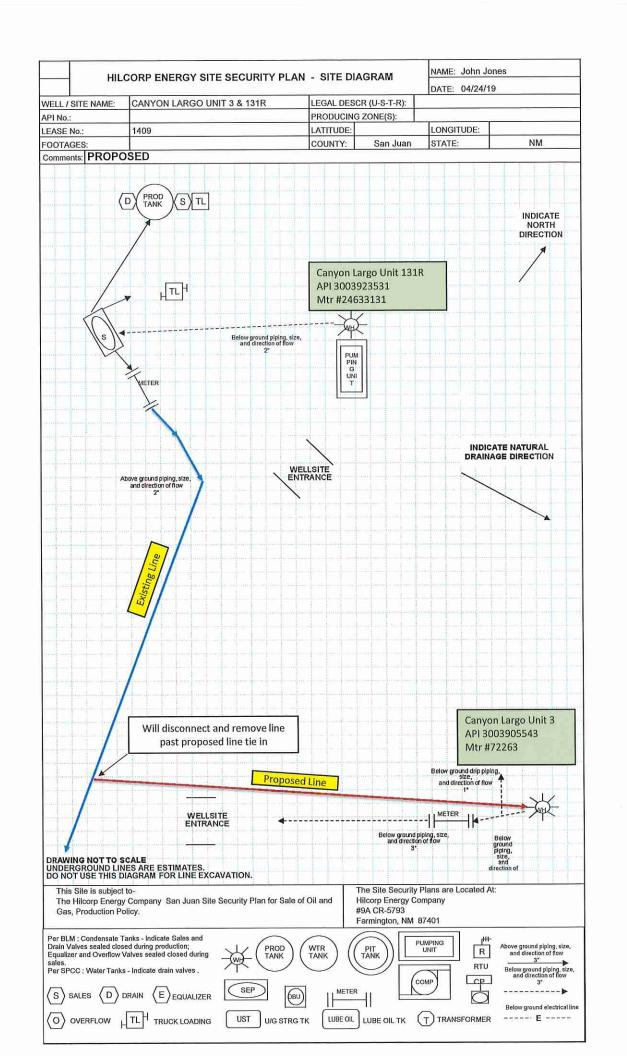
Form C-107 kerised 10-1-

All distances must be from the cuter houndaries of the Section.

			<del></del>	<del></del>		Thu as as
Operator  MEDDIAN ATT	& GAS CORPOR	ΔΤ ΤΩΝ	CANYON LARC	O UNITE		Well No. 131 R
Unit Letter	Section	Township	Range	County		
H Actual Footage Loc	9	24N	6w	Ric	Arriba	
2070		orth line and	280	feet from the	East	line
Ground Level Elev:	Producing For		P∞l			Dedicated Acreage:
6518		Llup	Devils Fo			160 Acres
	-	ated to the subject w				_
	nan one lease is nd royalty).	dedicated to the we	ll, outline each a	nd identify th	e ownership t	hereof (both as to working
		different ownership is unitization, force-pool		well, have th	e interests o	f all owners been consoli-
Yes	☐ No If a	inswer is "yes," type	of consolidation .			
If answer					been consolid	ated. (Use reverse side of
	f necessary.)					
						nmunitization, unitization, approved by the Commis-
sion.						
	1				7	CERTIFICATION
						and the shot she information one
	<u>,                                    </u>		<b>†</b>		11	certify that the information con- trein is true and complete to the
	i		i i	5	11 .	y knowledge and belief.
	i			20701	11 Ar	10-
	l t		1	~	None	
			i		Steve S	. Dunn
	j		į		Position	Varagas
	ŧ,		İ		Company	ons Manager
	ļ.		i	<b>_</b>	1 1	Oil & Gas Corporation
	l s	ec.	1	2801	Date	
		an 070	.077	28	07/09/8	4
		SF_078	18//		11	
			i i		1 hereby	certify that the well location
	1	9	RECEN	VED	shown or	this plat was plotted from field
	1	·	!		1 1	actual surveys made by me or supervision, and that the same
	1		JUL 137 19			and correct to the best of my
		BUT	REAU OF LAND	. NE 1 Ne KREA	1 1	e and belief.
	e a chi					
TD 1			l		2	
<b> </b>	Apg 2 9 19	84	1		Date Surve	2. 1984
	- April 2	way.			Registered	Professional Engineer
	Oll	7 C 2 C	ĺ		and Lan	d Surveyor
	Des :	•	İ		de	CAKEN!
					Centificate	Now are News
	S	cale: 1"=1000'			3950	

HIL	CORP ENERGY SITE SECURITY PLA	N - SITE DIAGRAM	NAME: JAMIE HUFFMAN  DATE: 04/24/19
/ELL / SITE NAME:	CANYON LARGO UNIT 3	LEGAL DESCR (U-S-T-R):	P-09-24N-06W
Pl No.:	3003905543	PRODUCING ZONE(S):	Ballard Pictured Cliffs
EASE No.:	1409	LATITUDE: 36.32268	LONGITUDE: -107.46785
OOTAGES:	990' FSL & 1100' FEL	COUNTY: San Juan	STATE: NM
omments:			
			INDICATE NORTH DIRECTION
		elow ground drip piping, size, and direction of flow	
v. 4. g.  . 4.	WELLSITE ENTRANCE		
	Below ground piping, size, and direction of flow 3"	Below ground piping, size, and direction of flow 3"	
	CALE ES ARE ESTIMATES. AGRAM FOR LINE EXCAVATION.		INDICATE NATURAL DRAINAGE DIRECTION
This Site is subject to The Hilcorp Energy ( Gas, Production Poli	Company San Juan Site Security Plan for Sale of		
Orain Valves sealed close	alves sealed closed during WH TANK	TANK PIT TANK	PUMPING UNIT  R  Above ground piping, size, and direction of flow 3"  RTU  Below ground piping, size and direction of flow and direc
S SALES (D) D	RAIN (E) EQUALIZER SEP BU	)   METER   C	Below ground electrical li





	Pumping Unit			Separator(s)	(		Compressor.	Compressor Information	
	i	Fuel Usage	Burners	Fuel Usage	Vented Gas	Manufacturer	Fnaine	Horse Power	Fuel Usage
Well	Engine	(IIIIcha)	(3/11)	(pdiolii)	(mdiolin)	Indial dotal of	200		
Canyon Largo Unit 3	AN	AA	z	¥.	AN	A'A	NA	NA	NA NA
Canyon Largo Unit 131R	Morris Fairbanks	4.8 mcf/d	≻	1.3 mcf/d	0	NA	NA	AA	NA

# WELL INFORMATION

Est Daily Gas Rate	12.90		38.80
BTU	1208.00	10000	13/3.00
Gravity	0 696	0 0	0.782
Permits Gravity BTU			
Agreement Number			
Lease Number	NIMSE078877	100000	NMSF078877
FEL/FWL	4400' EEI	100	280' FWL
FNL/FSL	000' EO!	300 I OF	/ 2070' FNL
S-T-R	1	Sec. 03, 12414, 1700VV	Sec. 09, T24N, R06W
Pool	1 1 1 1 1 1 1 1 1 1 1 1 1 1 1 1 1 1 1	30-039-05543 Ballard Pictured Cillis	Devils Fork Gallup
#Id V	07 220 000 00	30-039-05543	30-039-23531
Well Name	A LANGE	Canyon Largo Unit 3	Canyon Largo Unit 131R 30-039-23531 Devils Fork Gallup

Well	Canyon Largo Unit 3	Canyon Largo Unit 131R
Formation	Ballard Pictured Cliffs	Devils Fork Gallup
	Production (	mcfd)
October	16	37
November	14.5	36
December	13	34
January	10.3	39
February	9.75	50
March	13.7	43

### Canyon Largo Unit 3 Surface Commingle with Canyon Largo Unit 131R

Hilcorp Energy proposes to run a 2" surface line from the Canyon Largo Unit #131R (Meter #24633131) to the Canyon Largo Unit #3 (Meter #72263) to create a surface commingle (CDP) to Enterprise.

Allocation Meter #24633131 will remain at the Canyon Largo Unit #131R to measure gas. Enterprise sales meter 72263 will measure the total flow for the 2 wells.

The gas volume for the Canyon Largo Unit #3 will be calculated by subtracting the allocation meter volume from the sales meter.

Form 3160-5 (August 2007)

## UNITED STATES DEPARTMENT OF THE INTERIOR BUREAU OF LAND MANAGEMENT

FORM APPROVED
OMB No. 1004-0137
Expires: July 31, 2010

5. Lease Serial No.

6. If Indian, Allottee or Tribe Name

#### NMSF078877

SUNDRY NOTICES AND REPORTS ON WELLS

Do not use this form for proposals to drill or to re-enter an

	well. Use Form 3160-3 (				Canvo	n Largo Unit
	BMIT IN TRIPLICATE - Other in				7. If Unit of CA/Agreement, Na	
I. Type of Well						110
Oil Well	Gas Well Other				8. Well Name and No.	,
					Canyon	Largo Unit 3
2. Name of Operator	1111a.a.u. Faranan 0				9. API Well No.	
3a. Address	Hilcorp Energy Comp		No. (include area			39-05543
382 Road 3100, Aztec, N	IM 87410	SU. PHONE	146. (include area <b>505-599-34</b>	•	10. Field and Pool or Explorato	ry Area Pictured Cliffs
4. Location of Well (Footage, Sec., T., R			000 000 070		11. Country or Parish, State	i idialea Ollis
	E/SE) 990' FSL & 1100' F	EL, Sec.	09, T24N, R	06W	Rio Arriba ,	New Mexico
12. CHECK T	THE APPROPRIATE BOX(ES	S) TO IND	CATE NATUR	E OF NO	TICE, REPORT OR OTHE	R DATA
TYPE OF SUBMISSION			TYP	E OF AC	TION	
X Notice of Intent	Acidize	Deep	en		Production (Start/Resume)	Water Shut-Off
	Alter Casing	Fract	ure Treat		Reclamation	Well Integrity
Subsequent Report	Casing Repair	New	Construction	I	Recomplete	X Other
	Change Plans	Plug	and Abandon		Temporarily Abandon	Surface Commingle
Final Abandonment Notice	Convert to Injection	Plug	Back		Water Disposal	
Largo Unit #3 (Meter #7 Allocation Meter #24633 measure the total flow f	Canyon Largo Unit #3 w	e commir anyon La	igle (CDP) to	Enterpi	rise. easure gas. Enterprise	sales meter 72263 will
	strue and correct. Watte (17711160/1	уреиј				
Etta Trujillo			Title Ope	rations/I	Regulatory Technician - S	Sr.
Signature CHA	Drujllo His space F	OR EED!	Date Date	ATEOF	5/24/2019	
	WIIS SPACE F	יטא דבטו	CKAL OK SI	AIEUF	FIGE USE	
Approved by	•					
18			<sub></sub>	Title		Date
Conditions of approval, if any, are attact that the applicant holds legal or equitab entitle the applicant to conduct operation	le title to those rights in the subject ons thereon.	lease which	would	Office		
Title 18 U.S.C. Section 1001 and Title false, fictitious or fraudulent statements	43 U.S.C. Section 1212, make it a c s or representations as to any matter	orime for any within its ju	person knowingly risdiction.	and willful	ly to make to any department or a	agency of the United States any

Form 3160-5 (August 2007)

(Instruction on page 2)

## UNITED STATES DEPARTMENT OF THE INTERIOR BUREAU OF LAND MANAGEMENT

FORM APPROVED OMB No. 1004-0137 Expires: July 31, 2010

5. Lease Serial No.

6. If Indian, Allottee or Tribe Name

#### NMSF078877

SUNDRY NOTICES AND REPORTS ON WELLS

Do not use this form for proposals to drill or to re-enter an abandoned well. Use Form 3160.3 (APD) for such proposals

0-------

abandoned well. Use Form 3160-3 (APD) for such proposals.				Canyon Largo Unit		
SUI	BMIT IN TRIPLICATE - Other in	structions on page 2.		7. If Unit of CA/Agreement, Name and/or No.		
1. Type of Well						
Oil Well	X Gas Well Other			8. Well Name and No.  Canyor	n Largo Unit 131R	
2. Name of Operator				9. API Well No.		
	Hilcorp Energy Comp	1			-039-23531	
3a. Address	188 07440	3b. Phone No. (include are		10. Field and Pool or Explor		
382 Road 3100, Aztec, N 4. Location of Well (Footage, Sec., T.,R		505-599-34		1	ils Fork Gallup	
	SE/NE) 2070' FNL & 280' F	FWL, Sec. 9, T24N, R	06W	11. Country or Parish, State Rio Arriba	, New Mexico	
12. CHECK T	THE APPROPRIATE BOX(ES	S) TO INDICATE NATUR	RE OF NO	TICE, REPORT OR OTH	HER DATA	
TYPE OF SUBMISSION		TYF	E OF AC	TION		
X Notice of Intent	Acidize	Deepen	Р	roduction (Start/Resume)	Water Shut-Off	
<del></del>	Alter Casing	Fracture Treat	R	Reclamation	Well Integrity	
Subsequent Report	Casing Repair	New Construction	□ R	Recomplete	X Other	
	Change Plans	Plug and Abandon	=======================================	emporarily Abandon	Surface Commingle	
Final Abandonment Notice	Convert to Injection	Plug Back	·	Vater Disposal		
Largo Unit #3 (Meter #7) Allocation Meter #24633 measure the total flow f	es to run a 2" surface line 2263) to create a surface 3131 will remain at the Ca for the 2 wells.	commingle (CDP) to	o Enterpr	ise. easure gas. Enterpri	33131) to the Canyon ise sales meter 72263 will ter volume from the sales	
14. I hereby certify that the foregoing is	s true and correct. Name (Printed/T	yped)				
Etta Trujillo		Title <b>O</b> p	erations/F	Regulatory Technician	- Sr.	
Signature Ah	Drillo THIS SPACE E	Date OR FEDERAL OR S	TATE OF	5/24/20	)19	
A annual lui	INGO OF MOE I	ON I EDENAL OR 3	TALE OF	TIVE USE		
Approved by						
			Title	,	Date	
Conditions of approval, if any, are attact that the applicant holds legal or equitab entitle the applicant to conduct operation	ble title to those rights in the subject ons thereon.	lease which would	Office			
Title 18 U.S.C. Section 1001 and Title false, fictitious or fraudulent statements			y and willful	ly to make to any department	or agency of the United States any	



April 26, 2019

Transmitted Via Certified Mail

RE: Application for Surface Commingling

Canyon Largo Unit 131R (API # 30-039-23531) Canyon Largo Unit 003 (API # 30-039-05543)

Rio Arriba County, New Mexico

Hilcorp plans to surface commingle existing pay from the Canyon Largo 131R and Canyon Largo Unit 003. As required by Subsection C of 19.15.12.10 New Mexico Administrative Code, we have enclosed a copy of the Commingling Application for your review. No action is required by you unless you object our commingling proposal.

Any objection to this application must be filed in writing within twenty (20) days from this date with the applicant and the New Mexico Oil Conservation Division, 1220 South St. Francis Drive, Santa Fe, New Mexico, 87505. If the 20 day waiting period expires, the Division will conclude that your company has no objection to the application.

This letter represents a good faith effort to adhere with applicable notification requirements. However, if your ownership interest in the Subject Well has recently changed (i.e., new burdens created or you have sold or transferred your interest) please contact Hilcorp immediately to update your file.

Hilcorp appreciates this opportunity to enhance production from the Subject Wells and we are thankful for your support.

Regards,

### Etta Trujillo

Operations/Regulatory Technician Hilcorp Energy Company 505-324-5161

Encl.

Certified Number	Sender	Recipient	Date Mailed	Delivery Status
92148969009997901773220364	Brenda Guzman	, ALLAYNALEE K COYLE, 4800 PONDEROSA AVE NE, ALBUQUERQUE, NM, 87110 Code: Canyon Largo Unit 3_131R Surface Commingle	4/26/2019	Departed USPS Destination Facility April 29, 2019 Signature Pending
92148969009997901773220371	Brenda Guzman	, AMANDA BARCLAY, 10201 EDITH BLVD NE, ALBUQUERQUE, NM, 87113 Code: Canyon Largo Unit 3_131R Surface Commingle	4/26/2019	Departed USPS Destination Facility April 29, 2019 Signature Pending
92148969009997901773220388	Brenda Guzman	, AMMO INVESTMENTS LTD, 3161 WEBB AVE, DALLAS, TX, 75205 Code: Canyon Largo Unit 3_131R Surface Commingle	4/26/2019	Departed USPS Regional Facility April 29, 2019 Signature Pending
92148969009997901773220395	Brenda Guzman	, BANK ONE TEXAS NA, GMGF OIL ACCOUNT #3153 PO BOX 99084, FORT WORTH, TX, 76199 Code: Canyon Largo Unit 3_131R Surface Commingle	4/26/2019	Arrived at Unit April 29, 2019 Signature Pending
92148969009997901773220401	Brenda Guzman	, CAROLYN BEAMON TILLEY, 5225 PRESTON HAVEN, DALLAS, TX, 75229 Code: Canyon Largo Unit 3_131R Surface Commingle	4/26/2019	Departed USPS Regional Facility April 29, 2019 Signature Pending
92148969009997901773220418	Brenda Guzman	, CB LIFELINE PARTNERSHIP, 5225 PRESTON HAVEN DR, DALLAS, TX, 75229 Code: Canyon Largo Unit 3_131R Surface Commingle	4/26/2019	Departed USPS Regional Facility April 29, 2019 Signature Pending
92148969009997901773220425	Brenda Guzman	, CLAUDIA MARCIA LUNDELL GILMER, 723 W UNIVERSITY AVE STE 300-371, GEORGETOWN, TX, 78626 Code: Canyon Largo Unit 3_131R Surface Commingle	4/26/2019	In Transit, Arriving Late April 28, 2019 Signature Pending
92148969009997901773220432	Brenda Guzman	, DUGAN PRODUCTION CORP, PO BOX 420, FARMINGTON, NM, 87499 Code: Canyon Largo Unit 3_131R Surface Commingle	4/26/2019	Departed USPS Destination Facility April 28, 2019 Signature Pending
92148969009997901773220449	Brenda Guzman	, JAMES R BEAMON, 6140 HWY 6 SUITE 154, MISSOURI CITY, TX, 77459 Code: Canyon Largo Unit 3_131R Surface Commingle	4/26/2019	Departed USPS Regional Facility April 28, 2019 Signature Pending
92148969009997901773220456	Brenda Guzman	, JOE F ELLEDGE, PO BOX 111, FARMINGTON, NM, 87499 Code: Canyon Largo Unit 3_131R Surface Commingle	4/26/2019	In Transit, Arriving Late April 28, 2019 Signature Pending
92148969009997901773220463	Brenda Guzman	, KIMBELL OIL CO OF TEXAS, 777 TAYLOR ST, SUITE PII-A, FORT WORTH, TX, 76102 Code: Canyon Largo Unit 3_131R Surface Commingle	4/26/2019	In Transit, Arriving Late April 28, 2019 Signature Pending
92148969009997901773220470	Brenda Guzman	, LELAND FIKES FOUNDATION INC, 3161 WEBB AVE, DALLAS, TX, 75205 Code: Canyon Largo Unit 3_131R Surface Commingle	4/26/2019	Departed USPS Regional Facility April 29, 2019 Signature Pending
92148969009997901773220487	Brenda Guzman	, LINDA JEANNE LUNDELL LINDSEY, PO BOX 631565, NACOGDOCHES, TX, 75963 Code: Canyon Largo Unit 3_131R Surface Commingle	4/26/2019	Departed USPS Regional Facility April 28, 2019 Signature Pending
92148969009997901773220494	Brenda Guzman	, MERRION OIL and GAS CORP, 610 REILLY AVE, FARMINGTON, NM, 87401-2634 Code: Canyon Largo Unit 3_131R Surface Commingle	4/26/2019	Departed USPS Destination Facility April 28, 2019 Signature Pending
92148969009997901773220500	Brenda Guzman	, OMIMEX PETROLEUM, 7950 JOHN T WHITE ROAD, FORT WORTH, TX, 76120 Code: Canyon Largo Unit 3_131R Surface Commingle	4/26/2019	Departed USPS Regional Destination Facility April 28, 2019 Signature Pending
92148969009997901773220517	Brenda Guzman	, PATRICK LANCE, PO BOX 192, JEMEZ SPRINGS, NM, 87025 Code: Canyon Largo Unit 3_131R Surface Commingle	4/26/2019	Departed USPS Destination Facility April 28, 2019 Signature Pending
92148969009997901773220524	Brenda Guzman	, PAUL LANCE, 816 DOUGLAS MACARTHUR NW, ALBUQUERQUE, NM, 87107 Code: Canyon Largo Unit 3_131R Surface Commingle	4/26/2019	In Transit, Arriving Late April 28, 2019 Signature Pending
92148969009997901773220531	Brenda Guzman	, PHILLIP LANCE, 1459 ARROYO LN, BERNALILLO, NM, 87004 Code: Canyon Largo Unit 3_131R Surface Commingle	4/26/2019	In Transit, Arriving Late April 28, 2019 Signature Pending
92148969009997901773220548	Brenda Guzman	, ROBERT E BEAMON III, C/O JAMES R BEAMON 6140 HWY 6, SUITE 154, MISSOURI CITY, TX, 77459 Code: Canyon Largo Unit 3_131R Surface Commingle	4/26/2019	Departed USPS Regional Facility April 28, 2019 Signature Pending
92148969009997901773220555 <u>Request Signature</u> <u>via Email</u>	Brenda Guzman	, ROBERT WALTER LUNDELL, 2450 FONDREN STE 304, HOUSTON, TX, 77063-2318 Code: Canyon Largo Unit 3_131R Surface Commingle	4/26/2019	Delivered, Front Desk/Reception/Mail Room April 27, 2019 Signature Pending
92148969009997901773220562	Brenda Guzman	, SHARON BEAMON BURNS, 200 BISCAYNE BOULEVARD WAY APT 3411, MIAMI, FL, 33131 Code: Canyon Largo Unit 3_131R Surface Commingle	4/26/2019	In Transit, Arriving Late April 28, 2019 Signature Pending
92148969009997901773220579	Brenda Guzman	, SUSAN BEAMON PORTER, 319 KNIPP FOREST, HOUSTON, TX, 77024-5030 Code: Canyon Largo Unit 3_131R Surface Commingle	4/26/2019	Notice Left (No Authorized Recipient Available) April 27, 2019 Signature Pending
		, SYLVIA F LITTLE TRUST AGMT, 5 25 90 SYLVIA F LITTLE TRUST PO BOX 1258,		In Transit, Arriving Late

92148969009997901773220586	Brenda Guzman	FARMINGTON, NM, 87499-1258	4/26/2019	April 28, 2019
		Code: Canyon Largo Unit 3_131R Surface		Signature Pending
		Commingle		
92148969009997901773220593	Brenda Guzman	, WM TRUST, SAM HARVEY TRUSTEE 596 SHOSHONE ST, GRAND JUNCTION, CO, 81504 Code: Canyon Largo Unit 3_131R Surface Commingle	4/26/2019	In Transit, Arriving Late April 28, 2019 Signature Pending