# NSL

## Initial

# Application

### Received: 09/06/19

*This application is placed in file for record. It MAY or MAY NOT have been reviewed to be determined Administratively Complete* 

#### **NSL-7937**

Revised March 23, 2017

| RECEIVED: 09/06/19  | REVIEWER: LRL  | TYPE: NSL  | pLEL1925248795   |
|---|--|--|--|
| 1:  |  | ABOVE THIS TABLE FOR OCCD DIVISION US<br>DIL CONSERVATIO<br>& Engineering Bur<br>is Drive, Santa Fe, | n DIVISION<br>eau –  |
|   |  | VE APPLICATION O   |  |
|   | IS MANDATORY FOR ALL ADA<br>REGULATIONS WHICH REQUIRE  |  | FOR EXCEPTIONS TO DIVISION RULES AND<br>ON LEVEL IN SANTA FE   |
| oplicant: EOG Resources, Inc  |  |  | OGRID Number: 7377   |
| ell Name: Savage 2 State Co   |  |  | API: 30-025-45466  |
| WC-025 G-09 S253309P;UF   | PR WOLFCAMP  |  | Pool Code: 98180   |
| SUBMIT ACCURATE AN  |  | MATION REQUIRED 1  | O PROCESS THE TYPE OF APPLICATION  |
| NSL<br>B. Check one only<br>[1] Comminglir<br>DHC   | cing Unit – Simultane  | urement  | ☐OLM<br>d Oil Recovery<br>□ PPR  |
| B. Royalty, ove<br>C. Application<br>D. Notification<br>E. Notification<br>F. Surface own | tors or lease holders<br>rriding royalty owner<br>requires published n<br>and/or concurrent of<br>and/or concurrent of<br>rer<br>above, proof of not | rs, revenue owners<br>otice<br>approval by SLO<br>approval by BLM                                    | FOR OCD ONLY<br>Notice Complete<br>Application<br>Content<br>Complete  |
| administrative appro<br>understand that <b>no c</b><br>notifications are subr             | oval is <b>accurate</b> and<br><b>action</b> will be taken of<br>mitted to the Division  | complete to the be<br>on this application<br>n.  | ed with this application for<br>est of my knowledge. I also<br>until the required information and<br>gerial and/or supervisory capacity. |

Kaitlyn A. Luck

Print or Type Name

09/06/2019 Date

505-954-7286

Phone Number

kaluck@hollandhart.com e-mail Address

Signature



Kaitlyn A. Luck Phone (505) 954-7286 kaluck@hollandhart.com

September 6, 2019

#### **VIA ONLINE FILING**

Adrienne Sandoval Oil Conservation Division New Mexico Department of Energy, Minerals and Natural Resources 1220 South Saint Francis Drive Santa Fe, New Mexico 87505

## Re: Application of EOG Resources, Inc. for administrative approval of an unorthodox well location for its Savage 2 State Com #704H Well in the E/2 W/2 of Section 2, Township 25 South, Range 32 East, N.M.P.M., Lea County, New Mexico.

Dear Ms. Sandoval:

EOG Resources, Inc. (OGRID No. 7377) seeks administrative approval of an unorthodox well location for its **Savage 2 State Com #704H Well** (API No. pending) to be completed within the WC-025 G-09 S253309P;UPR WOLFCAMP (98180) underlying the E/2 W/2 of Section 2, Township 25 South, Range 32 East, N.M.P.M., Lea County, New Mexico.

This well will be drilled from a surface location 310 feet from the north line and 2,272 feet from the east line (Lot 2). The *first take point* will be located 100 feet from the north line and 2,385 feet from the west line (Lot 3) of Section 2, and the *last take point* will be 100 feet from the south line and 2,385 feet from the west line (Unit N) of Section 2. Since this acreage is governed by the Division's statewide rules, the completed interval for this well will be unorthodox because it is closer than the standard offsets to the eastern boundary of the spacing unit. Approval of the unorthodox completed interval will allow EOG to use their preferred well spacing plan for horizontal wells in this area and thereby prevent waste.

**Exhibit A** is a Well Location and Acreage Dedication Plat (Form C-102), which shows that the completed interval of the proposed **Savage 2 State Com #704H Well** encroaches on the tracts to the east.

**Exhibit B** is a land plat for Section 2 and the surrounding spacing units that shows the proposed **Savage 2 State Com #704H Well** in relation to adjoining units and existing wells.

**Exhibit C** is a list of the parties affected by the encroachment to the east. Each of the parties listed on Exhibit C have been provided notice of this application by certified mail. A copy of this application has been provided to the New Mexico State Land Office.

**Exhibit D** is statement from a petroleum engineer providing justification for the needed exception.

Your attention to this matter is appreciated.

Sincerely, Q

Kaitlyn A. Luck ATTORNEY FOR EOG RESOURCES, INC.



Kaitlyn A. Luck Phone (505) 954-7286 kaluck@hollandhart.com

September 6, 2019

#### VIA CERTIFIED MAIL RETURN RECEIPT REQUESTED

#### **TO AFFECTED PARTIES:**

Re: Application of EOG Resources, Inc. for administrative approval of an unorthodox well location for its Savage 2 State Com #704H Well in the E/2 W/2 of Section 2, Township 25 South, Range 32 East, N.M.P.M., Lea County, New Mexico.

Ladies and Gentlemen:

Enclosed is a copy of the above-referenced application which was filed with the New Mexico Oil Conservation Division on this date. Any objection to this application must be filed in writing within twenty days from this date with the applicant and the New Mexico Oil Conservation Division, 1220 South St. Francis Drive, Santa Fe, New Mexico, 87505. If no objection is received within this twenty-day period, this application may be approved administratively by the Division.

If you have any questions about this application, please contact the following:

Charles Moran EOG Resources, Inc. (432) 686-3720 Charles\_Moran@eogresources.com

Sincerely,

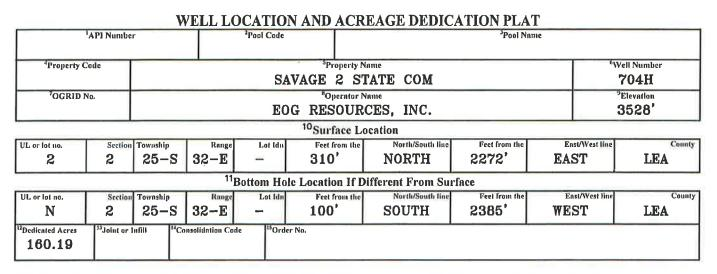
Kaitlyn A. Luck **ATTORNEY FOR EOG RESOURCES, INC.** 

13511580\_v1

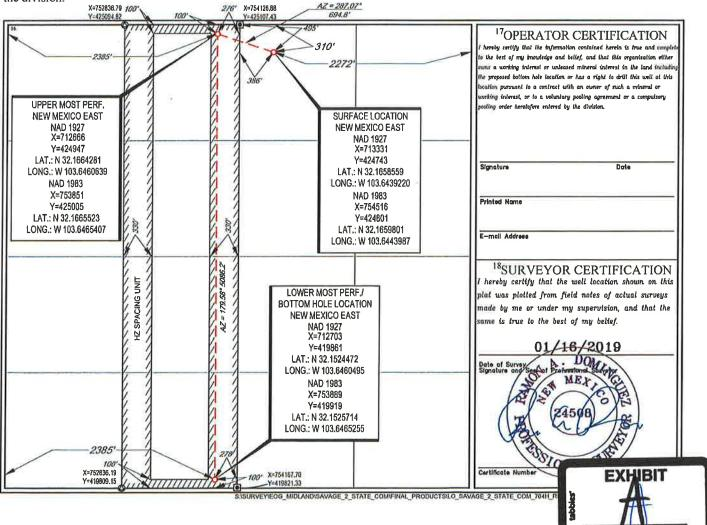
District 1 1625 N. French Dr., Hobbs, NM 88240 Phone: (575) 393-6161 Fax: (575) 393-0720 District 111 811 S. First St., Artesia, NM 88210 Phone: (575) 748-1283 Fax: (575) 748-9720 District 111 1000 Rio Brazos Road, Aztee, NM 87410 Phone: (505) 334-6178 Fox: (505) 334-6170 District 1V 1220 S. St. Francis Dr., Santa Fe, NM 87505 Phone: (505) 476-3460 Fax: (505) 476-3462

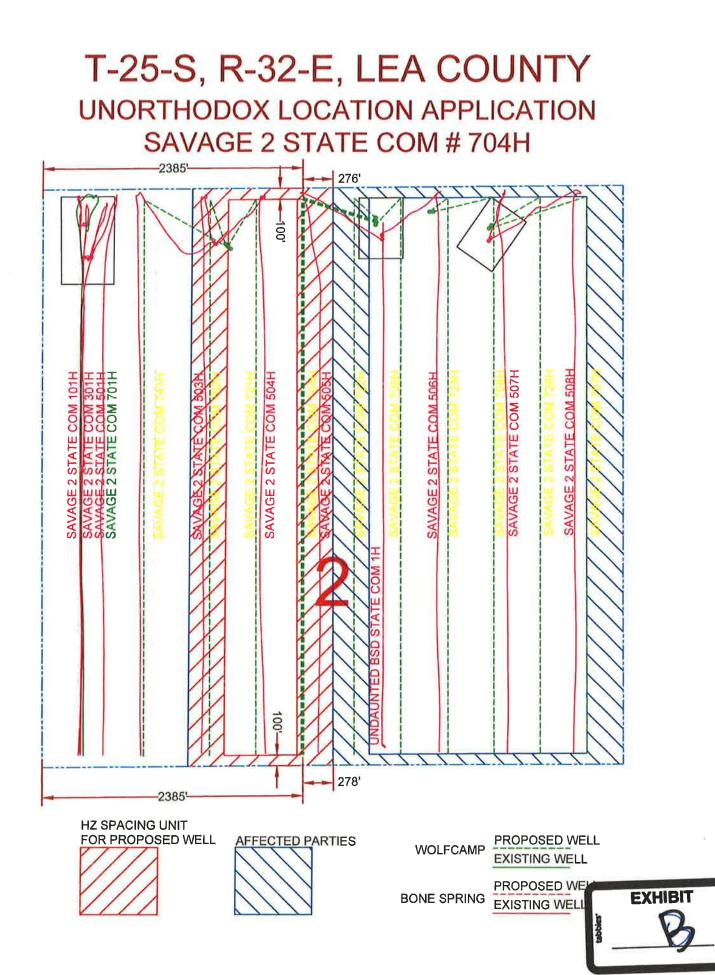
State of New Mexico Energy, Minerals & Natural Resources Department OIL CONSERVATION DIVISION 1220 South St. Francis Dr. Santa Fe, NM 87505 FORM C-102 Revised August 1, 2011 Submit one copy to appropriate District Office

AMENDED REPORT



No allowable will be assigned to this completion until all interests have been consolidated or a non-standard unit has been approved by the division.







#### **Certification of Ownership**

I have reviewed the ownership of the oil and gas leasehold in Section 2, T25S-R32E, Lea County, New Mexico, for purposes of the unorthodox locations for EOG Resources, Inc.'s Savage 2 State Com #702H, 704H wells in the E/2W/2 of Section 2-T25S-R32E and the Savage 2 State Com #722H well in the E/2 of Section 2-T25S-R32E. As of this date below, the affected parties are:

EOG Resources, Inc. 5509 Champions Drive Midland, Texas 79706

Oxy Y-1 Company Attn: Permian Land Manager – New Mexico P. O. Box 4294 Houston, Texas 77210-4294

New Mexico State Land Office P. O. Box 1148 Santa Fe, New Mexico 87504

EOG Resources, Inc.

Charles Moran Land Advisor September 4, 2019





Note to Mailer: The labels and volume associated to this form online, must match the labeled packages being presented to the USPS® employee with this form.

#### EOG/NSL - 44497.0001 Savage 2 State Com 702H, 704H, 722H

Shipment Date: 09/06/2019

#### Shipped From:

Name: HOLLAND & HART LLP

Address: 110 N GUADALUPE ST # 1

City: SANTA FE

State:\_NM ZIP+4<sup>®</sup> 87501

| Type of Mail                        | Volume |
|-------------------------------------|--------|
| Priority Mail Express <sup>®★</sup> |        |
| Priority Mail®                      | 0      |
| First-Class Package Service®        |        |
| Returns                             |        |
| International*                      |        |
| Other                               | 2      |
| Total                               | 2      |

\*Start time for products with service guarantees will begin when mail arrives at the local Post Office™ and items receive individual processing and acceptance scans.

#### **B. USPS Action**

Note to RSS Clerk:

- 1. Home screen > Mailing/Shipping > More 2. Select Shipment Confirm
- 3. 4. Scan or enter the barcode/label number from PS Form 5630
- Confirm the volume count message by selecting Yes or No
   Select Pay and End Visit to complete transaction

USPS EMPLOYEE: Please scan upon pickup or receipt of mail. Leave form with customer or in customer's mail receptacle.



9275 0901 1935 6200 0016 8552 66

**VINITED STATES** POSTAL SERVICE ®

|   |  |                                     |  |  |  |                  | Firm Mailing Book For Accountable Mail | ailing     | Bool         | <pre>K For</pre> | Acco        | unta   | ble M              | ail        |
|---|--|-------------------------------------|--|--|--|------------------|--|------------|--------------|------------------|-------------|--------|--------------------|------------|
| Name and Address of Sender<br>Holland & Hart LLP<br>110 N Guadalupe St # 1<br>Santa Fe NM 87501 | Check type of mail or service          Adult Signature Required       Priority Mail Express         Adult Signature Required       Priority Mail Express         Adult Signature Restricted Delivery       Registered Mail         X       Certified Mail         Certified Mail       Return Receipt for         Certified Mail Restricted Delivery       Merchandise         Certified Mail Restricted Delivery       Signature Confirmation         Insured Mail       Signature Confirmation | Affi)<br>(if iss<br>certif<br>addit | Affix Stamp Here<br>(if issued as an intern<br>certificate of mailing o<br>additional copies of th<br>Postmark with Date | Affix Stamp Here<br>(if issued as an intermational<br>certificate of mailing or for<br>additional copies of this receipt)<br><b>Postmark with Date of Receip</b> | Affix Stamp Here<br>(if issued as an international<br>certificate of mailing or for<br>additional copies of this receipt).<br>Postmark with Date of Receipt. |                  |  |            |              |                  |             |        |                    | 1          |
|   |  |                                     |  |  |  |                  |  |            |              |                  |             |        |                    |            |
| USPS Tracking/Article Number  | Addressee (Name, Street, City, State, & ZIP Code <sup>Tw</sup> )   | Postage                             | (Extra<br>Service)   | Handling<br>Charge   | Actual Value<br>if Registered  | Insured<br>Value | Due<br>Sender if                       | ASR<br>Fee | ASRD<br>Fee  | Fee              | RR<br>Fee   | Fee SC | SCRD SH<br>Fee Fee | <b>T</b> 8 |
| <ol> <li>9214 8901 9403 8389 4141 93</li> </ol>   | OXY Y-1 Company Attn: Permian Land Manager - New Mexico PO BOX   | 0.65                                | 3.50   |  |  |                  | COD                                    |            | T            |                  | 1 60        | +      |                    |            |
|   | 4294 Houston TX 77210-4294   |                                     |  |  |  |                  |  |            |              |                  | 8           |        |                    |            |
|   |  |                                     |  | ən   |  |                  |  |            |              |                  |             |        |                    |            |
| 2. 9214 8901 9403 8389 4142 09  | New Mexico Stele Land Office PO BOX 1148 Santa Fe NM 87504   | 0.65                                | 3.50   | Isv  |  |                  |  |            |              | -                | 1.60        | +      | _                  |            |
|   |  |                                     |  | ui 00  |  |                  |  |            |              |                  |             | ////01 | Err                |            |
|   |  | •                                   |  | d'(  |  |                  |  | T          | As           |                  | +           |        | 6 1 K 1            |            |
| 12  |  |                                     |  | 099  |  |                  |  |            | ə٨           |                  | -           | 00     | eric 1000          |            |
|   |  |                                     |  | 6L (   |  |                  |  | рә         | il9(         |                  |             |        | inn                |            |
|   |  |                                     |  | A  |  |                  |  | JI         | ] ]          | Á                | UI.         |        | 30                 |            |
|   |  |                                     |  | ) pu   |  |                  |  | hbəy       | otec         | 19Vi             | iem.<br>1di | 1158   | 6uil               |            |
|   |  |                                     |  | еp   |  |                  |  | 4 9.       | inte<br>inte | _                |             |        |                    |            |
|   |  |                                     |  | 9.   |  |                  |  | m          | ə            | -                | +           | -      | _                  |            |
|   |  |                                     |  | ətsi   |  |                  |  | tent       | re F         |                  | ujn<br>ujn  |        |                    |            |
|   |  |                                     |  | бəЯ  |  |                  |  | șis i      | njer         | nse              |             |        | bec                |            |
|   |  |                                     |  | lighter<br>P cross   |  |                  |  | Inp        | bis          | Я                | 110         | +      | -                  | 1          |
|   |  |                                     |  | - Ə  |  |                  |  | V          | 5 11         |                  | 2           | _      |                    |            |
|   |  |                                     |  | 616  |  |                  |  |            | np           |                  |             |        | - 8/2 - 0 - 9      |            |
|   |  |                                     |  | 40   |  |                  |  |            | V            |                  | +           | 1,262  |                    | Т          |
|   |  |                                     |  | бι   |  |                  |  |            |              |                  |             | 5      |                    |            |
|   |  |                                     |  | dlir   |  |                  |  |            |              | _                |             |        |                    |            |
|   |  |                                     |  | ue   |  |                  |  | Ī          |              |                  | -           | -      |                    |            |
|   |  |                                     |  |  |  |                  |  |            |              | _                |             |        |                    |            |
| - E   |  |                                     |  |  |  |                  |  |            |              |                  | _           | _      |                    |            |
| Total Number of Pieces<br>Listed by Sender<br>2   | Postmaster, Per (Name of receiving employee)   |                                     |  |  |  |                  |  |            |              |                  |             |        |                    | 1          |
| PS Form <b>3877</b> , April 2015 (Page 1 of 1)  | Complete in Ink  | Icy Notic                           | e: For I   | nore inf   | Privacy Notice: For more information on USPS privacy policies, visit usps.com/privacypolicy.   | n USP            | S privacy                              | / polici   | ies, vis     | sit usp          | s.com       | /priva | cypolic            | ١÷         |
| PSN 7530-02-000-9098  |  |                                     |  |  |  |                  |  |            |              |                  |             |        | 1                  | 1          |



September 4, 2019

Re: EOG Resources, Inc. NSL Application Savage 2 State Com #704H (Well) E/2W/2 Sec. 2, T25S-R32E Lea County, New Mexico

To Whom it may concern:

Considering the distance between wells in the development plan for the Wolfcamp formation as well as the location of the existing well in Section 2-T25S-R32E, EOG believes the non-standard location is necessary to develop the Wolfcamp resource in an economic fashion. Based on current Wolfcamp well in Section 2-T25S-R32E, placing the well at this location prevents completion energy distribution to be skewed into a region of lower pressure caused by offset depletion, negatively impacting well's production. Granting the exception will allow for more total production from the section and more efficient development of the asset therefore protecting correlative rights.

Sincerely

EOG Resources, Inc.

at Man

Matt Mason Reservoir Engineer II

| 1     | EXHIBIT |
|-------|---------|
| la la | T       |
| ŝ     | V       |
|       |         |