RECEIVED: 1/17/20 | REVIEWER: DM | TYPE: PLC | APP NO: pDM2006638989

ABOVE THIS TABLE FOR OCD DIVISION USE ONLY

NEW MEXICO OIL CONSERVATION DIVISION

- Geological & Engineering Bureau – 1220 South St. Francis Drive, Santa Fe, NM 87505



ADMINISTRATIVE APPLICATION CHECKLIST THIS CHECKLIST IS MANDATORY FOR ALL ADMINISTRATIVE APPLICATIONS FOR EXCEPTIONS TO DIV	VISION RULES AND
REGULATIONS WHICH REQUIRE PROCESSING AT THE DIVISION LEVEL IN SANTA FE	
	lumber:
Vell Name:API:	
Pool:Pool Cod	de:
SUBMIT ACCURATE AND COMPLETE INFORMATION REQUIRED TO PROCESS THE INDICATED BELOW	TYPE OF APPLICATION
1) TYPE OF APPLICATION: Check those which apply for [A] A. Location – Spacing Unit – Simultaneous Dedication NSL NSP(PROJECT AREA) NSP(PRORATION UNIT) SD	
B. Check one only for [1] or [1] [1] Commingling - Storage - Measurement DHC CTB PLC PC OLS OLM [11] Injection - Disposal - Pressure Increase - Enhanced Oil Recovery WFX PMX SWD IPI EOR PPR	FOR OCD ONLY
2) NOTIFICATION REQUIRED TO: Check those which apply. A. Offset operators or lease holders B. Royalty, overriding royalty owners, revenue owners C. Application requires published notice D. Notification and/or concurrent approval by SLO E. Notification and/or concurrent approval by BLM F. Surface owner G. For all of the above, proof of notification or publication is attached H. No notice required	Notice Complete Application Content Complete
3) CERTIFICATION: I hereby certify that the information submitted with this app administrative approval is accurate and complete to the best of my knowled understand that no action will be taken on this application until the required notifications are submitted to the Division.	edge. I also
Note: Statement must be completed by an individual with managerial and/or supervis	sory capacity.
Date	
Print or Type Name	
Phone Number	
Signature e-mail Address	

Submit 1 Copy To Appropriate District Office	State of New M	lexico	Form C-103
District I - (575) 393-6161	Energy, Minerals and Na	tural Resources	Revised July 18, 2013
1625 N. French Dr., Hobbs, NM 88240 <u>District II</u> – (575) 748-1283			WELL API NO. 30-015-44249
811 S. First St., Artesia, NM 88210	OIL CONSERVATIO		5. Indicate Type of Lease
<u>District III</u> – (505) 334-6178 1000 Rio Brazos Rd ₁ , Aztec, NM 87410	1220 South St. Fr	•	STATE FEE
<u>District IV</u> – (505) 476-3460	Santa Fe, NM	87505	6. State Oil & Gas Lease No.
1220 S. St. Francis Dr., Santa Fe, NM 87505			
	ICES AND REPORTS ON WELL		7. Lease Name or Unit Agreement Name
DIFFERENT RESERVOIR, USE "APPLI	OSALS TO DRILL OR TO DEEPEN OR P ICATION FOR PERMIT" (FORM C-101)	FOR SUCH	Remuda South 25 State
PROPOSALS.)			8. Well Number 105H
 Type of Well: Oil Well Name of Operator 	Gas Well Other		9. OGRID Number
XTO Energy, Inc			005380
3. Address of Operator			10. Pool name or Wildcat
6401 Holiday Hill Rd. Bldg 5, Mi	dland, TX 79707		Purple Sage; Wolfcamp
4. Well Location			
Unit Letter G	2279 feet from the North		feet from the East line
Section 25		Range 29E	NMPM County Eddy, NM
	11. Elevation (Show whether D. 3061'	R, RKB, RT, GR, etc.,	
	3001		AT THE RESIDENCE
12. Check	Appropriate Box to Indicate	Nature of Notice	Report or Other Data
		NVB.	•
	NTENTION TO:		SEQUENT REPORT OF:
PERFORM REMEDIAL WORK TEMPORARILY ABANDON	PLUG AND ABANDON ☐ CHANGE PLANS ☐	REMEDIAL WOR	
PULL OR ALTER CASING	_	CASING/CEMEN	
DOWNHOLE COMMINGLE		O/ COINC/CEMEN	
CLOSED-LOOP SYSTEM			
	Surface Commingle	OTHER:	
of starting any proposed w	ork) SEE PILLE 10.15.7.14 NM/	I pertinent details, and	d give pertinent dates, including estimated date impletions: Attach wellbore diagram of
proposed completion or re	completion.	c. For Muniple Cor	inpletions. Attach wendore diagram of
•	•		
XTO Operating, Inc. submits this	sundry notice to add the follow	ing wells to commir	gle order PLC-572 for the Remuda 100
tank battery.			
Remuda South 25 State 105H /			
Remuda South 25 State 125H / 3			
Remudua South 25 State 126H /			
Remuda South 25 State 166H / 3	30-015-44391		
Indonesia company of all all all all all all all all all al			
			current with this filing per 19.15.12.10C(4)
(g) and the requirements of the d	rder. Attached are C-102s of wo	ells to be added, lea	ase map of all wells and notice list.
Spud Date:	Rig Release I	Date:	
L			
,			
I hereby certify that the information	above is true and complete to the	best of my knowledge	e and belief.
1	11		
SIGNATURE SALVES	WARA TITLE Regu	latory Coordinator	DATE <i>DI</i> /17/19
9 11/10			01/1///
Type or print name Tracie J. Cher	F-mail addre	ss: tracie_cherry@	xtoenergy.cor PHONE: 432-221-7379
For State Use Only			
APPROVED BY:	TITLE		DATE
Conditions of Approval (if any):			*



District 1 1625 N. French Dr., Hobbs, NM 88240 Phone: (575) 393-6161 Fax: (575) 393-0720 District [] 811 S. First St., Artesia, NM 88210

Phone: (575) 748-1283 Fax: (575) 748-9720 District III 1000 Rio Brazos Road, Aztec, NM 87410 Phone: (505) 334-6178 Fax: (505) 334-6170

District IV 1220 S. St. Francis Dr., Santa Fe, NM 87505 Phone: (505) 476-3460 Fax: (505) 476-3462 State of New Mexico

JUN 1 8 2019

Form C-102

Energy, Minerals & Natural Resources Department

Revised August 1, 2011

OIL CONSERVATION DIVISION STRICT IL ARTES AO. C.D. Copy to appropriate 1220 South St. Francis Dr.

District Office

Santa Fe, NM 87505


AMENDED REPORT

WELL LOCATION AND ACREAGE DEDICATION PLAT

1	API Number 30-015-4		98220	² Pool Code	PURP	LE SAGE; WO	³ Pool Nar LFCAMP			
3/77	Code		is .	REMU	⁵ Property Na DA SOUTH			6 7	⁶ Well Number 105H	
⁷ OGRID 00538				⁸ Operator Name XTO ENERGY, INC.					⁹ Elevation 3,061'	
				10 S	urface L	ocation				
UL or lot no.	Section	Township	Range	Lot Idn Fo	eet from the	North/South line	Feet from the	East/West line	County	
G	25	23 S	29 E	ļ. :	2,279	NORTH	2,055	EAST	EDDY	
			" Bott	om Hole Loc	cation If	Different From	Surface			

UL or lot no. Section Township Range Lot Idn Feet from the North/South line Feet from the East/West line County 23 S 29 E 200 **SOUTH** 2,145 **EAST EDDY** 12 Dedicated Acres Joint or Infill 14 Consolidation Code 15 Order No. 480

No allowable will be assigned to this completion until all interests have been consolidated or a non-standard unit has been approved by the division.





District I 1625 N. French Dr., Hobbs, NM 88240 Phone: (575) 393-6161 Fax: (575) 393-0720 District II

811 S. First St., Artesia, NM 88210 Phone: (575) 748-1283 Fax: (575) 748-9720 District III

1000 Rio Brazos Road, Aztec, NM 87410 Phone: (505) 334-6178 Fax: (505) 334-6170 District IV

1220 S. St. Francis Dr., Santa Fe, NM 87505 Phone: (505) 476-3460 Fax: (505) 476-3462

State of New Mexico

Form C-102

Energy, Minerals & Natural Resources Department 1 7 2019 Revised August 1, 2011
OIL CONSERVATION DIVISION
District Office

1220 South St. Francis Dr. DISTRICTIL-ARTESIAO.C.D. Santa Fe, NM 87505

☐ AMENDED REPORT

WELL LOCATION AND ACREAGE DEDICATION PLAT

² Pool Code	³ Pool Nan	ne			
98220	PURPLE SAGE; WOLFCAMP				
	⁵ Property Name				
REMUDA SOUTH 25 STATE					
	⁸ Operator Name	, ⁹ Elevation			
XTO ENERGY, INC.					
	98220 REM	98220 PURPLE SAGE; WOLFCAMP Froperty Name REMUDA SOUTH 25 STATE Operator Name			


Surface Location

UL or lot no.	Section	Township	Range	Lot Idn	Feet from the	North/South line	Feet from the	East/West line	County
G	25	23 S	29 E	39	2,279	NORTH	2,025	EAST	EDDY

¹¹ Bottom Hole Location If Different From Surface

UL or lot no.	Section	Township	Range	Lot Idn	Feet from the	North/South line	Feet from the	East/West line	County
0	36	23 S	29 E		200	SOUTH	1,980	EAST	EDDY
12 Dedicated Acres 480	13 Joint or	r Infill 14 (Consolidation	Code 15 Or	der No.		8		

No allowable will be assigned to this completion until all interests have been consolidated or a non-standard unit has been approved by the division.



RECEIVED

District 1
1625 N. French Dr., Hobbs, NM 88240
Phone: (575) 393-6161 Fax: (575) 393-0720
District II
811 S. First St., Artesia, NM 88210

Phone: (575) 748-1283 Fax: (575) 748-9720 <u>District III</u> 1000 Rio Brazos Road, Aztec, NM 87410

Phone: (505) 334-6178 Fax: (505) 334-6170 <u>District IV</u> 1220 S. St. Francis Dr., Santa Fe, NM 87505 Phone: (505) 476-3460 Fax: (505) 476-3462 State of New Mexico

Form C-102

Energy, Minerals & Natural Resources Department 1 8 2019 Revised August 1, 2011
OIL CONSERVATION DIVISION

1220 South St. Francis Dr. DISTRICT II-ARTESIAO.C.D.


District Office

AMENDED REPORT

		W	ELL LO	CATION	N AND ACR	EAGE DEDIC	CATION PLA	T			
	¹ API Number ² Pool (30-015- 44392 98220					³ Pool Name PURPLE SAGE; WOLFCAMP					
Property Code Froperty Name REMUDA SOUTH 25 STATE								6	⁶ Well Number 126H		
~	⁷ OGRID No. 005380			⁸ Operator Name XTO ENERGY, INC.							
					¹⁰ Surface	Location		•			
UL or let no.	Section	Township	Range	Lot Idn	Feet from the	North/South line	Feet from the	East/West line	County		
G	25	23 S	29 E		2,280	NORTH	1,965	EAST	EDDY		

			" Bot	tom Hole	Location If	Different Fron	1 Surface		141
UL or lot no.	Section	Township	Range	Lot Idn	Feet from the	North/South line	Feet from the	East/West line	County
P	36	23 S	29 E		200	SOUTH	1,290	EAST	EDDY
12 Dedicated Acres	I3 Joint o	r Infill 14 C	onsolidation C	ode 15 Ord	er No.		*		•

No allowable will be assigned to this completion until all interests have been consolidated or a non-standard unit has been approved by the division.



District [1625 N. French Dr., Hobbs, NM 88240 Phone: (575) 393-6161 Fax: (575) 393-0720

District [811 S. First St., Artesia, NM 88210 Phone: (575) 748-1283 Fax: (575) 748-9720

District III 1000 Rio Brazos Road, Aztec, NM 87410 Phone: (505) 334-6178 Fax: (505) 334-6170 District IV

1220 S. St. Francis Dr., Santa Fe, NM 87505 Phone: (505) 476-3460 Fax; (505) 476-3462

State of New Mexico

RECEIVED

Form C-102

Energy, Minerals & Natural Resources Department

Revised August 1, 2011 OIL CONSERVATION DIVISION JUN 0 3 2019 Submit one copy to appropriate District Office

1220 South St. Francis Dr.

DISTRICT II-ARTESIA O.C. AMENDED REPORT Santa Fe, NM 87505

WELL: LOCATION AND ACREAGE DEDICATION PLAT

1 API Number	² Pool Code	1.00	ol Name			
30-015- 443	91 98220	PURPLE SAGE; WO	DLFCAMP			
⁴ Property Code		⁵ Property Name				
	I	REMUDA SOUTH 36 STATE				
7 OGRID No.		⁹ Elevation				
005380	XTO ENERGY, INC.					

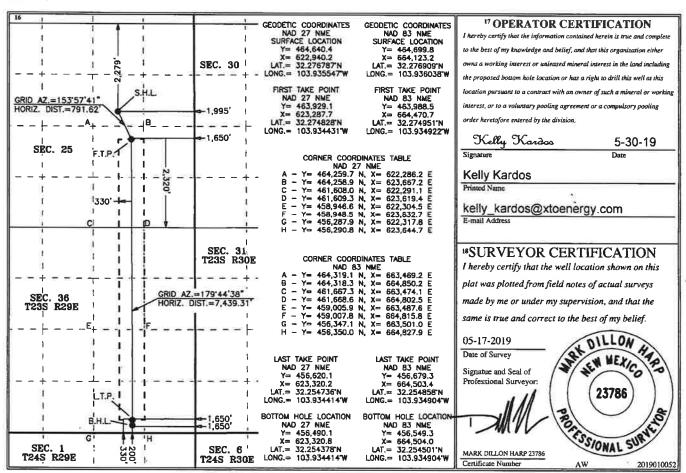
10 Surface Location

UL or lot no.	Section	Township	Range	Lot Idn	Feet from the	North/South line	Feet from the	East/West line	County
G	25	23 S	29 E		2,279	NORTH	1,995	EAST	EDDY
11.00		•	II Ro	ttom Hol	a Location If	Different From	n Curfoss		

Bottom Hole Location II Different From Surface

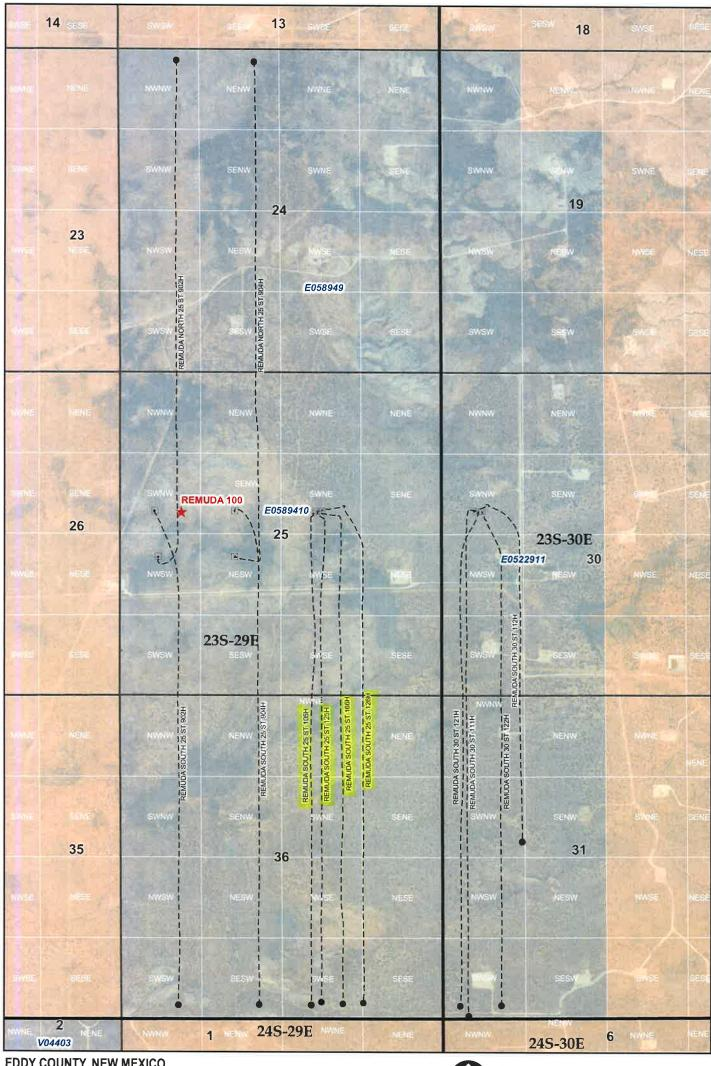
UL or lot no.	Sec	ion	Township	Range	Lot Idn	Feet from the	North/South line	Feet from the	East/West line	County
0	36		23 S	29 E		200	SOUTH	1,650	EAST	EDDY
12 Dedicated A	cres 13 Joi	nt or	Infill 14	Consolidation	Code 15 Or	der No.				
480										
		_								

No allowable will be assigned to this completion until all interests have been consolidated or a non-standard unit has been approved by the division.




Date: 1/17/2020

REMUDA 100 TANK BATTERY



EDDY COUNTY, NEW MEXICO NAD 1927 STATE PLANE NEW MEXICO EAST

STATE LEASE TANK BATTERY ------ WELLBORE
TOWNSHIP TO SURFACE
SECTION TANK BATTERY ------ WELLBORE
XTO SURFACE



CERTIFIED MAILING LIST XTO Energy Remuda Basin 100 Battery

Certified #7016 2070 0000 9005 6683

Smith Exploration, LLP 1416 J Avenue Plano, TX 75074

Certified #7016 2070 0000 9005 6676

Chevron USA 6301 Deauville Blvd Midland, TX 79706

Certified #7016 2070 0000 9005 6669

Devon Energy Production Co 333 West Sheridan Ave Oklahoma City, OK 73102-5015

Certified #7016 2070 0000 9005 6652

Penroc Oil Corporation PO Box 2769 Hobbs, NM 88241

Certified #7016 2070 0000 9005 6645

BEPCO, LP Hugh C. Montgomery 201 Main St, Suite Suite 3100 Ft. Worth, TX 76102

Certified #7016 2070 0000 2967 8269

New Mexico State Land Office 310 Old Santa Fe Trail Santa Fe, NM 87501

Certified #7016 2070 0000 2967 8252

BK Royalties, LLC PO Box 52098 Tulsa, OK 74152-0098

I, Tracie J Cherry, do hereby certify the interest owners for the wells in the Remuda 100 Battery were furnished, by certified mail, on the date signed below, a copy of the attached letter.

Signed:

Tracie J. Cherry

Title:

Regulatory Coordinator

Date:

Page 7 of



Tracie J Cherry Regulatory Coordinator XTO Energy Inc. 6401 Holiday Hill Road, Bldg 5 Midland, TX 79707 (432) 221-7379

January 17, 2020

Via certified mail # 7016 2070 0000 9005 6683

Smith Exploration, LLP 1416 J Avenue Plano, TX 75074

RE:

Application to Amend Lease/Pool Commingle

PLC-572

Remuda 100 Battery Eddy County, New Mexico

Dear Interest Owner:

XTO Energy, Inc (XTO) was granted approval to commingle production at a central tank battery and allocate production using well tests for the Remuda 100 facility. A copy of the application was sent to you when application was made as you have an interest in the well(s) being commingled. A copy of the original application and approval is attached for referenced.

XTO was also granted approval to add additional wells to the facility without submitting a new application however, owners in the new wells are to be given notice. This letter and the information attached are considered notice of these additions.

If you have any questions or would like additional information, please feel free to contact me at 432-221-7379 or by email at tracie_cherry@xtoenergy.com.

Any objections or requests for a hearing must be filed with the Oil Conservation Division, 1220 South St Frances Dr., Santa Fe, New Mexico 87505 within 20 days of this letter's date.



Tracie J Cherry Regulatory Coordinator

Attachments

ATTACHMENT TO CERTIFIED MAILING LIST REMUDA 100 Battery

Ann Hyatt Bass Management Trust
Samantha Sims Bass Management Trust
BMT I BPEOR NM LLC
BMT II BPEOR NM LLC
Keystone (CTAM) BPEOR NM LLC
Keystone (RMB) BPEOR NM LLC
LMBI I BPEOR NM LLC
LMBI II BPEOR NM LLC
SRBI II BPEOR NM LLC
SRBI II BPEOR NM LLC
Thru Line O&G NN LLC

Per the letter attached, interest owners associated with the Bass family of companies, have agreed to a single notice of application sent to Mr. Hugh C. Montgomery, Director of Land rather than be notified individually

BEPCO, L.P.

201 MAIN ST

FORT WORTH, TEXAS 76102-3131 817/390-8400

October 23, 2017

EMAIL/OVERNIGHT MAIL

XTO Energy Inc. 500 West Illinois, Suite 100 Midland, Texas 79701

Attn: Tracie J. Cherry

Re:

New Mexico Regulatory Notifications

Dear Tracie,

Pursuant to our recent discussions concerning notifications required under the rules and regulations of the New Mexico Oil Conservation Division, or any other regulatory body as such situations occur, this letter is to advise you that all notifications can be sent to the following address:

BEPCO, L.P.
201 Main Street, Suite 3100
Fort Worth, Texas 76102
Attn: Hugh C. Montgomery III
Director of Land

This will be the designated representative for each of the entities listed below:

32 MINERAL I BPEOR NM, LLC: 32 MINERAL II BPEOR NM, LLC; 820MT I BPEOR NM, LLC: 820MT II BPEOR NM, LLC; ACB BPEOR NM, LLC; ARBGT (SRB) I BPEOR NM, LLC; ARBGT (SRB) II BPEOR NM, LLC; ARB-LMB PC I BPEOR NM, LLC; ARB-LMB PC II BPEOR NM, LLC: ARB-RMB PC BPEOR NM, LLC; ARB-SRB PC I BPEOR NM, LLC: ARB-SRB PC II BPEOR NM, LLC: BMT I BPEOR NM, LLC; BMT II BPEOR NM, LLC; CAPITAL PARTNERSHIP (RMB) BPEOR, LLC: CAPITAL PARTNERSHIP (CTAM) BPEOR, LLC;

SRBI I BPEOR NM, LLC; SRBI II BPEOR NM, LLC; SRBMT I BPEOR NM, LLC; SRBMT II BPEOR NM, LLC; SSB 1993C I BPEOR NM, LLC: SSB 1993C II BPEOR NM, LLC; THRU LINE BPEOR NM, LLC; TRB BPEOR NM, LLC; WD I BPEOR NM, LLC; WD II BPEOR NM, LLC: BOPCO-LMB1 I BPEOR NM, LLC; BOPCO-LMBI II BPEOR NM, LLC: BOPCO-SRBI I BPEOR NM, LLC; BOPCO-SRBI II BPEOR NM, LLC; BOPCO-KEYSTONE (RMB) BPEOR NM, LLC; BOPCO-KEYSTONE (CTAM) BPEOR NM, LLC:

CAPITAL PARTNERSHIP II (CTAM) BPEOR NM, LLC; CMB BPEOR NM, LLC; CTV-LMB I BPEOR NM, LLC; CTV-LMB II BPEOR NM, LLC; CTV-CTAM BPEOR NM, LLC: CTV-SRB I BPEOR NM, LLC: CTV-SRB II BPEOR NM, LLC: EPB-PC BPEOR NM, LLC; FINE LINE BPEOR NM, LLC; GOLIAD- LMB I BPEOR NM, LLC; GOLIAD-LMB II BPEOR NM, LLC; GOLIAD-SRB I BPEOR NM, LLC; GOLIAD-SRB II BPEOR NM, LLC; KEYSTONE (RMB) BPEOR NM, LLC; KEYSTONE (CTAM) BPEOR NM, LLC: LMBI I BPEOR NM, LLC: LMBI II BPEOR NM, LLC; MLB BPEOR NM, LLC; PRB II 1993C I BPEOR NM, LLC: PRB II 1993C II BPEOR NM, LLC; RFB 1993C I BPEOR NM, LLC: RFB 1993C II BPEOR NM, LLC:

BOPCO-THRU LINE BPEOR NM, LLC; DELBASIN-SRB I BPEOR NM, LLC; DELBASIN-SRB II BPEOR NM, LLC; DELBASIN-LMB I BPEOR NM, LLC; DELBASIN-LMB II BPEOR NM, LLC; DELBASIN-RMB BPEOR NM, LLC; DELBASIN-RMB BPEOR NM, LLC; DELBASIN-EPB BPEOR NM, LLC; PRB II 1993A I BPEOR, LLC; PRB II 1993A II BPEOR, LLC; RFB 1993A II BPEOR, LLC; SSB 1993A II BPEOR, LLC; SSB 1993A I BPEOR, LLC; and SSB 1993A II BPEOR, LLC, all Texas limited liability companies

In an effort to cut down on unnecessary paper, whenever there is more than one of the entities listed above involved, please send one notification which can be addressed to the affected entities as a group.

Should you have any questions concerning the above, please feel free to contact me at (817)390-8584.

Very truly yours,

RMB BPEOR NM, LLC;

Hugh C. Montgomery III

Director of Land

BEPCO, L.P.