Application

Received: 10/30/2019

This application is placed in file for record. It MAY or MAY NOT have been reviewed to be determined Administratively Complete

RECEIVED: 10/30/19	REVIEWER: DM	TYPE: CTB	APP NO: pDM	1931237832
	- Geological 220 South St. Franc		N DIVISION reau – , NM 87505	
THIS CHECKLI	ADMINISIRAT ST IS MANDATORY FOR ALL AD REGULATIONS WHICH REQUIR		FOR EXCEPTIONS TO DIV	ISION RULES AND
Applicant: COG Operating, 1	LC			umber: 229137
Nell Name: SRO STATE C		=	API: 30-015-	41274/30-015-41739
Pool: RED BLUFF; BONE SPR	NGS, SOUTH		Pool Cod	e: 51010
1) TYPE OF APPLICATIO	I	NDICATED BELOW ich apply for [A] eous Dedication		TYPE OF APPLICATION
DHC [II] Injection - WFX 2) NOTIFICATION REQ A. Offset oper B. Royalty, ov C. Application D. Notification E. Notification F. Surface ow	ing – Storage – Meas CTB PLC Disposal – Pressure I PMX SWD JIRED TO: Check tho ators or lease holder erriding royalty owned requires published r and/or concurrent and/or concurrent ner e above, proof of no	PC OLS Increase – Enhance IPI EOR ese which apply. rs ers, revenue owners notice approval by SLO approval by BLM	PPR	FOR OCD ONLY Notice Complete Application Content Complete and/or,
administrative appr	reby certify that the oval is accurate and action will be taken	d complete to the b	est of my knowle	dge. I also

Note: Statement must be completed by an individual with managerial and/or supervisory capacity.

Jeanette Barron

Print or Type Name

(Jeanette Basson signature

notifications are submitted to the Division.

Date

130

575-746-6974

Phone Number

jbarron@concho.com e-mail Address



October 30, 2019

Attn: Dean McClure NM Oil Conservation Division 1220 South Saint Francis Drive Santa Fe, New Mexico 87505

Re: Application for Administrative Approval of Lease Commingle and CTB

Dear Mr. McClure,

COG Operating LLC respectfully requests approval for lease commingling for the following wells:

SRO State Com 20H	SRO State Com 41H
API# 30-015-41274	API# 30-015-41739
Red Bluff; Bone Springs, South	Red Bluff; Bone Springs, South
Ut. A, Sec. 3-T26S-R28E	Ut. B, Sec. 3-T26S-R28E
Eddy County, NM	Eddy County, NM

Oil Production:

The oil production from all wells will be measured separately on-lease by allocation meter prior to being commingled at the Central Tank Battery located off-lease in Ut. A, Sec. 3-T26S-R28E. In addition, the oil production from these wells may also be transported by truck to either the Red Hills Offload Station, located in Unit O, Section 4-T26S-R32E, or the Jal Offload Station, located in Unit D, Section 4-T26S-R37E, Lea County in the event the CTB on lease is over capacity or in the case of battery or pipeline repairs. In this case the oil will remain segregated and will be measured by lact meter when offloading at said stations.

Gas Production:

The gas production from all wells will be measured separately by allocation meter prior to being commingled at the Central Tank Battery located off-lease in Ut. A, Sec. 3-T26S-R28E.

All owners of interest have been notified by certified mail that should they have an objection to this surface commingling, they must file a formal protest with the NMOCD within 20 days of the date of this application. Proof of owner notification and copy of Public Notice is enclosed.

CORPORATE ADDRESS ONE CONCHO CENTER | 600 WEST ILLINOIS AVENUE | MIDLAND, TEXAS 79701 P 432.683.7443 | F 432.683.7441

ARTESIA WEST OFFICE



Please see the enclosed Administrative Application Checklist, C-107B Application for Surface Commingling, plats for referenced wells, site facility diagram, maps with lease boundaries showing wells and facility locations and prior six month's production.

Thank you for your attention to this matter.

Sincerely,

Jeanite Bonnon

Jeanette Barron Regulatory Technician II

Enclosures xc: Artesia OCD

ARTESIA WEST OFFICE

2208 MAIN STREET | ARTESIA, NEW MEXICO 88210 P 575.748.6940 | F 575.746.2096

District I 1625 N. French Drive, Hobbs, NM 88240 District II 811 S. First St., Artesia, NM 88210 District III 1000 Rio Brazos Road, Aztec, NM 87410 District IV 1220 S. St Francis Dr. Santa Fe, NM 87505

State of New Mexico Energy, Minerals and Natural Resources Department

OIL CONSERVATION DIVISION 1220 S. St Francis Drive Santa Fe, New Mexico 87505

Submit the original application to the Santa Fe office with one copy to the appropriate District Office.

APPLICATION FOR SURFACE COMMINGLING (DIVERSE OWNERSHIP)

OPERATOR NAME: COG Op	erating LLC		_		
OPERATOR ADDRESS: 2208 W1	Main Street, Artesia, N	lew Mexico 88210		-	
APPLICATION TYPE:		•••			
Pool Commingling ZLease Commingling	ig Pool and Lease Co	mmingling Doff-Lease	Storage and Measur	rement (Only if not Surfac	e Commingled)
LEASE TYPE: 🗌 Fee 🛛	State 🗌 Fede	ral			
Is this an Amendment to existing Order Have the Bureau of Land Management ⊠Yes □No					ingling
		DL COMMINGLIN s with the following in			
(1) Pool Names and Codes	Gravities / BTU of Non-Commingled Production	Calculated Gravities / BTU of Commingled Production		Calculated Value of Commingled Production	Volumes
		-			
	· · · ·				
······································		-)			
(2) Are any wells producing at top allowal	bles? TYes No		l		
(3) Has all interest owners been notified b		posed commingling?	□Yes □No.		
 (4) Measurement type: Metering [(5) Will commingling decrease the value of 		□No If "yes", descri	be why commingli	ng should be approved	
		SE COMMINCI IN			
	• •	SE COMMINGLIN s with the following ir			
(1) Pool Name and Code. 51010 Red Bluf					

(2) Is all production from same source of supply? Xes No

(3) Has all interest owners been notified by certified mail of the proposed commingling?

(4) Measurement type: Metering Other (Specify)

(C) POOL and LEASE COMMINGLING Please attach sheets with the following information

(1) Complete Sections A and E.

(D) OFF-LEASE STORAGE and MEASUREMENT Please attached sheets with the following information

Is all production from same source of supply? Yes No (1)(2)Include proof of notice to all interest owners.

(E) ADDITIONAL INFORMATION (for all application types) Please attach sheets with the following information
(1) A schematic diagram of facility, including legal location.
(2) A plat with lease boundaries showing all well and facility locations. Include lease numbers if Federal or State lands are involved.
(3) Lease Names, Lease and Well Numbers, and API Numbers.
I hereby certify that the information above is true and complete to the best of my knowledge and belief.
SIGNATURE: Jeante Basson TITLE: Regulatory Technician II DATE: 10/30/19
TYPE OR PRINT NAME Jeanette Barron TELEPHONE NO .: 575.748.6974

E-MAIL ADDRESS: jbarron@concho.com

Yes No

District I 1625 N. French Dr., Hobbs, NM 88240 Phone: (575) 393-6161 Fax: (575) 393-0720 District II 811 S. Furst St., Artesia, NM 88210 Phone: (575) 748-1283 Fax: (575) 748-9720 District III 1000 Rio Brazos Road, Aztec, NM 87410 Phone: (505) 334-6178 Fax: (505) 334-6170 District IV 1220 S. St. Francis Dr., Santa Fe, NM 87505 Phone: (505) 476-3460 Fax: (505) 476-3462

State of New Mexico Energy, Minerals & Natural Resources Department OIL CONSERVATION DIVISION 1220 South St. Francis Dr. Santa Fe, NM 87505

Form C-102 Revised August 1, 2011 Submit one copy to appropriate District Office

AMENDED REPORT

WELL LOCATION AND ACREAGE DEDICATION PLAT

30-015-	API Numb 41274	er	5	² Pool 0 1010	Code	RED B		Name PRING,SOUTH	
⁴ Property 40112	Code		• ·	SRC	* Proper O STATE COM	ty Name			* Well Number 20H
⁷ OGRID 229137	No.			CC	* Öperato OG OPERATING				* Elevation 2918'
					» Surface	e Location			
UL or lot no. A	Section 3	Township 26S	Range 28E	Lotidn	Fest from the 190	North/South line NORTH	Feet from the 1090	East/West line EAST	County EDDY
			" Bo	ottom H	ole Location	If Different Fr	om Surface	I .	f
UL or lot no. H	Section 3	Township 26S	Range 28E	Latidn	Feet from the 2296	North/South line NORTH	Feet from the 642	East/West line EAST	County EDDY
¹² Dedicated Acr 240	es ¹³ Joint (pr i mfill 14	Consolidatio	n Code	Order No.			- <u> </u>	

No allowable will be assigned to this completion until all interests have been consolidated or a non-standard unit has been approved by the division.

			-		-	
			190			" OPERATOR CERTIFICATION
				1090'		I hereby certify that the information contained herein is true and complete to the
			s	HL		best of my knowledge and belief, and that this organization either owns a
						working interest or unleased mineral interest in the land including the proposed
		[1 1			bottom hole location or has a right to drill this well at this location pursuant to
					1	a contract with an owner of such a mineral or working interest, or to a
	- 10 C					voluntary pooling agreement or a compulsory pooling order heretofore entered
		· ·			210	produision <u>pronette Basson 10/30/19</u> Officture Date
					- 8	Veanette Barron
SEC 3-T26S-R28E						Printed Name jbarron@concho.com E-mail Address
SEC 10-T26S-R28E			2296'			*SURVEYOR CERTIFICATION I hereby certify that the well location shown on this plat was plotted from field notes of actual surveys mede by me or under
				1		my supervision, and that the same is true and correct to the
				6	42'	best of my belief.
			BHL	- -		REFER TO ORIGINAL PLAT
		·			-	Date of Survey
						Signature and Seal of Professional Surveyor:
					_	
						Certificate Number

District I 1625 N. French Dr., Hobbs, NM 88240 Phone: (575) 393-6161 Fax: (575) 393-0720 District II 811 S. First St., Artesia, NM 88210 Phone: (575) 748-1283 Fax: (575) 748-9720 District III 1000 Rio Brazos Road, Aztec, NM 87410 Phone: (505) 334-6178 Fax: (505) 334-6170 District IV 1220 S. St. Francis Dr., Santa Fe, NM 87505 Phone: (505) 476-3460 Fax: (505) 476-3462

State of New Mexico Energy, Minerals & Natural Resources Department OIL CONSERVATION DIVISION 1220 South St. Francis Dr. Santa Fe, NM 87505

Form C-102 Revised August 1, 2011 Submit one copy to appropriate District Office

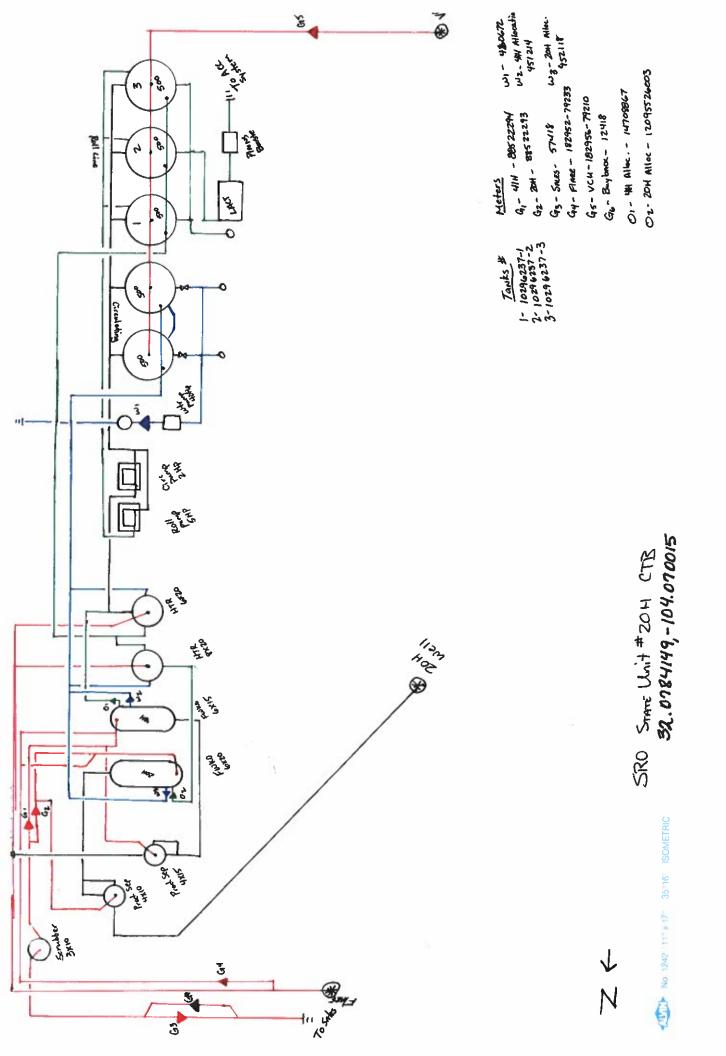
AMENDED REPORT

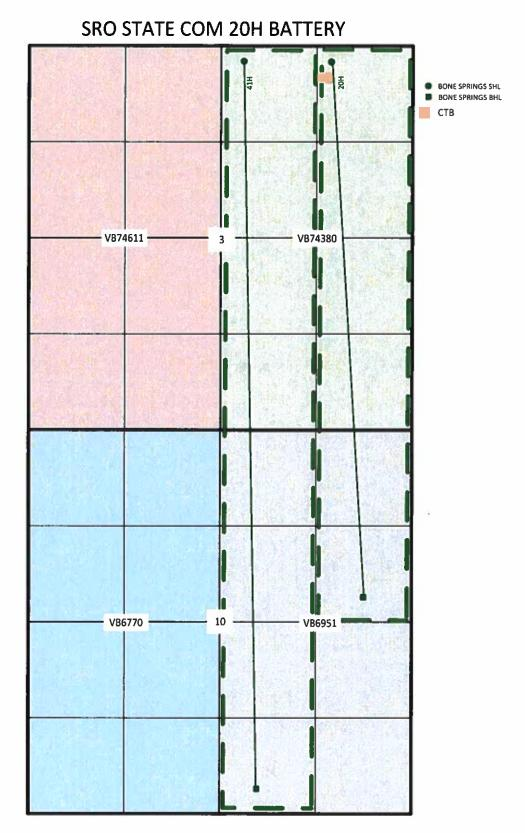
WELL LOCATION AND ACREAGE DEDICATION PLAT

1	API Numbe -41739	H ²		²⁸ Pool C 51010	Code	RED BLUF	³ Pool F; BONE SPR	Name ING, SOUTH	
⁴ Property 40112	Code				* Proper SRO STA	ty Name FE COM			⁶ Well Number 41H
229137	Na				COG OPERA	or Name			^a Elevation 3939'
					* Surfao	e Location			
UL or lot no. B	Section 3	Township 26S	Range 28E	Lot Idn	Feet from the 190	North/South line NORTH	Feet from the 2310	East/West line EAST	County EDDY
			" Bo	ttom H	oleLocation	If Different Fr	om Surface		•
UL or lot no. O	Section 10	Township 26S	Range 28E	Lotidn	Feet from the 330	North/South line	Feet from the 2174	East/West line EAST	County EDDY
¹² Dedicated Acre 320	is ¹³ Joint c	r Infill 14	Consolidation	Code 1	Order No.				-

No allowable will be assigned to this completion until all interests have been consolidated or a non-standard unit has been approved by the division.

	190			OPERATOR CERTIFICATION
	Iĭ		2310	I hereby certify that the information contained herein is true and complete to the
		SHL		best of my knowledge and belief, and that this organization either owns a
				working interest or unleased mineral interest in the land including the proposed
				bottom hole location or has a right to drill this well at this location pursuant to
				a contract with an owner of such a mineral or working interest, or to a
				voluntary pooling agreement or a compulsory pooling order heretafore entered
				Juante Barron 10/30/19 Septere Date
				Jeanette Barron
				Printed Name
	ļi			iberren@eenebe eem
				jbarron@concho.com
SEC 3-T26S-R28E				Ental Address
SEC 10-T26S-R28E				SURVEYOR CERTIFICATION
				I hereby certify that the well location shown on this plat was
				plotted from field notes of actual surveys mede by me or under
				my supervision, and that the same is true and correct to the
				best of my belief.
	Į :			REFER TO ORIGINAL PLAT
	 I			
				Date of Survey
	1			Signature and Seal of Professional Surveyor:
	 <u> </u>			4
		BHL		
			2174'	
	330'			Certificate Number

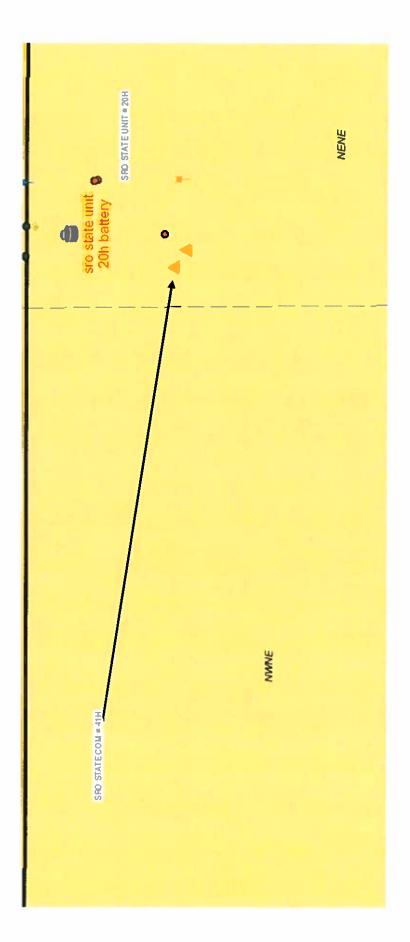




1

.

SEC 03,10 T26S-R28E EDDY COUNTY, NM



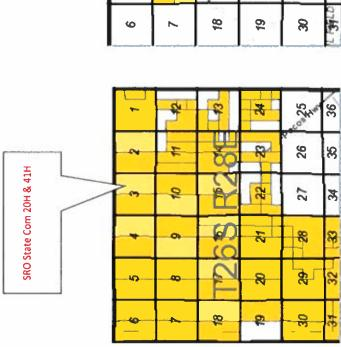
SRO STATE COM 20H BATTERY - 32.0784149,-104.070015

SRO STATE COM 41H - 32.0784035,-104.0739517

SRO STATE COM 20H & 41H

જ

Red Hills and Jal Offload Station Map



	1	12	13	24	25
	- 21	#	2E	23	26
ffload NM	- 07	10	R3	22	12
Red Hills Offload Station Lea County, NM	*	6	SC	21	28
	5		Τ2(20	29
	6	7	18	19	30

36

R

3

R

33

	-	12	13	24	25	36
	2	H	Ϋ́Π	33	58	R
	020 AT 3	10		18-m	27	R
Jal Offload Station Lea County, NM	TOBDS	Slate	60	21	28	33
lal Offioa Lea Cou	S.	80	12	50	8	R
	9	2	18	19	30	સ

Productio	Production Summary Report										
API: 30-015-41274	15-41274										
SRO STAT	SRO STATE COM #020H										
Printed O	Printed On: Tuesday, October 15 2019				-						
		Production					Injection				
Year	Pool	Month	Oil(BBLS)	Oil(BBLS) Gas(MCF) Water(BBL Days P/I	Water(BBL	Days P/I	Water(BBL	Co2(MCF)	Water(BBLCo2(MCF) Gas(MCF) Other	Other	Pressure
2019	2019 [51010] RED BLUFF;BONE SPRING, SOUTH	Mar	618	5328	2338	31	0	0	0	0	0
2015	2019 [51010] RED BLUFF;BONE SPRING, SOUTH	Apr	868	5845	5338	30	0	0	0	0	0
2019	2019 [51010] RED BLUFF;BONE SPRING, SOUTH	Мау	996	5321	3804	31	0	0	0	0	0
2019	2019 [51010] RED BLUFF;BONE SPRING, SOUTH	Jun	612	3387	2006	30	0	0	0	0	0
2015	2019 [51010] RED BLUFF;BONE SPRING, SOUTH	Int	810	5676	1353	31	0	0	0	0	0
2019	2019 [51010] RED BLUFF, BONE SPRING, SOUTH	Aug	1341	8571	5592	31	0	0	0	0	0
Productio	Production Summary Report										
API: 30-015-41739	15-41739										
111000								Ī			

Production	Production Summary Report										
API: 30-015-41739	5-41739										
SRO STATE	SRO STATE COM #041H										
Printed On	Printed On: Tuesday, October 15 2019										
		Production					Injection			1	
Year	Pool	Month	Oil(BBLS)	Gas(MCF)	Water(BBIDays P/I	ays P/I	Water(BBL	Water(BBLCo2(MCF) Gas(MCF)	Gas(MCF)	Other	Pressure
2019	2019 [51010] RED BLUFF, BONE SPRING, SOUTH	Mar	8820	59955	38035	31	0	0	0		0
2019	2019 [51010] RED BLUFF,BONE SPRING, SOUTH	Apr	8970	70483	38796	30	0	0	0	0	0
2019	2019 [51010] RED BLUFF;BONE SPRING, SOUTH	May	7852	72513	38162	31	0	0	0	0	0
2019	2019 [51010] RED BLUFF;BONE SPRING, SOUTH	Jun	5481	40522	25210	80	0	0	0	0	0
2019	2019 [51010] RED BLUFF;BONE SPRING, SOUTH	lut	8108	63432	37908	31	0	0	0	0	0
2019	2019 [51010] RED BLUFF;BONE SPRING, SOUTH	Aug	6511	29990	32981	31	0	0	0	0	0

			SRO STATE COM 20H					
			SRO STATE COM 41H					
Date Sent	Initials	Name	Address	ž	State	State ZipCode	Certified Return Receipt No.	Delivered
10.30.19	81	CHEVRON USA INC	P O BOX 730436	Dallas	ř	75373-0436	75373-0436 9414 8149 0246 9822 0387 30	
10.30.19	8ľ	COMMISSIONER OF PUBLIC LANDS	PO BOX 2308	SANTA FE	MN	87501	9414 8149 0246 9822 0387 47	
10.30.19	8(CORNERSTONE FAMILY TRUST	PO BOX 558	PEYTON	8	80831-0558	80831-0558 9414 8149 0246 9822 0387 54	
10.30.19	8ſ	CROWNROCK MINERALS LP	P.O. BOX 51933	MIDLAND	тх	79710	9414 8149 0246 9822 0387 61	
10.30.19	8ſ	EG3 INC	P O BOX 1567	GRAHAM	χĻ	76450-0000	76450-0000 9414 8149 0246 9822 0387 78	
10.30.19	JB	EOG RESOURCES INC	P O BOX 840321	DALLAS	ř	75284-0321	75284-0321 9414 8149 0246 9822 0387 85	
10.30.19	8	NEARBURG EXPLORATION CO LLC	PO BOX 823085	DALLAS	хт	75382-3085	75382-3085 9414 8149 0246 9822 0387 92	
10.30.19	ß	NESTEGG ENERGY CORP	2308 SIERRA VISTA RD	ARTESIA	WN	88210-9409	88210-9409 9414 8149 0246 9822 0388 08	
10.30.19	Яſ	OXY Y-1 COMPANY	P O BOX 841803	DALLAS	ř	75284	9414 8149 0246 9822 0388 15	
10.30.19	ß	SR03 LLC	600 W ILLINOIS AVE	MIDLAND	Ĕ	79701	9414 8149 0246 9822 0388 22	
10.30.19	Яſ	THE ALLAR COMPANY	P 0 B0X 1567	GRAHAM	Ĕ	76450-7567	76450-7567 2414 8140 0346 9823 0388 39	



October 30, 2019

Commissioner of Public Lands NM State Land Office P. O. Box 1148 Santa Fe, NM 87504-1148

RE: Application for CTB and Lease Commingle

SRO State Com 20H API# 30-015-41274 Red Bluff; Bone Springs, South Ut. A, Sec. 3-T26S-R28E Eddy County, NM SRO State Com 41H API# 30-015-41739 Red Bluff; Bone Springs, South Ut. B, Sec. 3-T26S-R28E Eddy County, NM

To Whom it May Concern:

Please find enclosed check in the amount of \$150.00, which constitutes payment of the required fee for the referenced Lease Commingling application.

If you have any questions, please do not hesitate to contact me at <u>ibarron@concho.com</u> or 575-748-6974.

Sincerely,

Jeanetle Barron

éanette Barron Regulatory Technician II

ARTESIA WEST OFFICE

2208 MAIN STREET | ARTESIA. NEW MEXICO 88210 P 575.748.6940 | F 575.746.2096

NEW MEXICO STATE LAND OFFICE

APPLICATION FOR <u>COMMINGLING AND OFF-LEASE STORAGE</u>

ON STATE TRUST LANDS



This application form is required for all commingling applications requiring approval by the Commissioner of Public Lands.

 Applicant:
 COG OPERATING, LLC
 OGRID #:
 229137

 Well Name:
 SRO STATE COM 20H
 API #:
 30-015-41274

 Pool:
 RED BLUFF; BONE SPRINGS, SOUTH
 API #:
 30-015-41274

OPERATOR NAME: COG OPERATING, LLC

OPERATOR ADDRESS: 2208 W. MAIN STREET, ARTESIA, NEW MEXICO

APPLICATION REQUIREMENTS – SUBMIT:

- 1. New Mexico Oil Conservation Division (NMOCD) application packet (or equivalent information if no application is required by NMOCD),
- 2. Commingling application fee of \$150.

CERTIFICATION: To the best of my knowledge,

- All business leases and rights-of-way necessary for conducting the proposed operation on State Trust lands have been applied for or obtained,
- The information submitted with this application is accurate and complete, and
- No loss will accrue to the state of New Mexico as a result of the proposed operation.

I also understand that **no action** will be taken on this application until the required information and fee are submitted to the State Land Office.

575.748.6974 Phone Number

e-mail Address

jbarron@concho.com

Note: Statement must be completed by an individual with managerial and/or supervisory capacity.

Jeanette Barron

Print ar Type Name

Date

Submit application to: Commissioner of Public Lands Attn: Commingling Manager PO Box 1148 Santa Fe, NM 87504-1148

Questions? Contact the Commingling Manager: 505.827.5791 Upon approval, the requesting organization will receive an acknowledgment letter from the Commissioner of Public Lands.

· · · · ·

NEW MEXICO STATE LAND OFFICE

APPLICATION FOR

COMMINGLING AND OFF-LEASE STORAGE

ON STATE TRUST LANDS



This application form is required for all commingling applications requiring approval by the Commissioner of Public Lands.

 Applicant:
 COG OPERATING, LLC
 OGRID #:
 229137

 Well Name:
 SRO STATE COM 41H
 API #:
 30-015-41739

 Pool:
 RED BLUFF; BONE SPRINGS, SOUTH
 API #:
 30-015-41739

OPERATOR NAME: COG OPERATING, LLC

OPERATOR ADDRESS: 2208 W. MAIN STREET, ARTESIA, NEW MEXICO

APPLICATION REQUIREMENTS – SUBMIT:

- 1. New Mexico Oil Conservation Division (NMOCD) application packet (or equivalent information if no application is required by NMOCD),
- 2. Commingling application fee of \$150.

CERTIFICATION: To the best of my knowledge,

- All business leases and rights-of-way necessary for conducting the proposed operation on State Trust lands have been applied for or obtained,
- The information submitted with this application is accurate and complete, and
- No loss will accrue to the state of New Mexico as a result of the proposed operation.

I also understand that **no action** will be taken on this application until the required information and fee are submitted to the State Land Office.

Note: Statement must be completed by an individual with managerial and/or supervisory capacity.

Jeanette Barron

Print or Type Name

Date

Submit application to: Commissioner of Public Lands Attn: Commingling Manager PO Box 1148 Santa Fe, NM 87504-1148

Questions? Contact the Commingling Manager: 505.827.5791 Upon approval, the requesting organization will receive an acknowledgment letter from the Commissioner of Public Lands.

575.748.6974

Phone Number

jbarron@concho.com

e-mail Address