Additional Information New Surface Location 6/30/2021

6/21/2021 New Mexico Oil Conservation Division 1220 South St. Francis Drive Santa Fe, New Mexico, 87505

Re: Amended Application of Anthem Water Solutions, LLC to permit for saltwater disposal in proposed Maxey Deep SWD 1 well to be location in Section 3, Township 22 South, Range 27 East, NMPM, Eddy County, New Mexico

To Whom it May Concern:

The original application states that the surface location of the Maxey Deep SWD 1 would be 250 feet from the North line and 760 from the West line, in Section 3, Township 22 South, Range 27 East, NMPM, Eddy County, New Mexico. The amended location will be 130 feet from the North line and 760 feet from the West line, in Section 3, Township 22 South, Range 27 East, NMPM, Eddy County, New Mexico. There are no other changes to the original application.

Enclosed is an amended for C-102 showing the correct footage call for the surface location along with the correct maps required for the C-108. This amendment is being made to satisfy concerns by Conoco Phillips. Their concerns have been addressed and Conoco Phillips has agreed to waived objections to this well given this change of location.

This change in location will not affect any other part of the application. The new AOR does not include and wells that were not addressed originally. Further, no additional adjacent operators were identified after the move, so no additional notifications are required. All other attachments to the original C-108 have not changed. The surface owner is NA, Anthem is copying them on this letter, so they are aware of the new location.

If you or your staff have any questions or require additional information, please do not hesitate to contact me.

Best Regards,

Marshall Tippen Anthem Water Solutions, LLC Director of Business Development and Engineering (972) 795-4201 <u>mtippen@anthemwsllc.com</u>

Attachments Table of Content:

C-103 New C-102 New Oil & Gas Map New Oil & Gas Lease Map New Mineral Ownership Map New Surface Ownership Map New Deep SWD Map New Potash Lease Map New Fresh Water Map ConocoPhillips Correspondence

Submit 1 Copy To Appropriate District Office District I – (575) 393-6161	State of New Me Energy, Minerals and Natu			Form C-103 Revised July 18, 2013
$\frac{District I}{1625 \text{ N. French Dr., Hobbs, NM 88240}}$ <u>District II</u> – (575) 748-1283			WELL API N	
811 S. First St., Artesia, NM 88210 <u>District III</u> – (505) 334-6178	OIL CONSERVATION 1220 South St. Fra		5. Indicate Ty STATE	
1000 Rio Brazos Rd., Aztec, NM 87410 <u>District IV</u> – (505) 476-3460 1220 S. St. Francis Dr., Santa Fe, NM	Santa Fe, NM 8'	7505		Gas Lease No.
(DO NOT USE THIS FORM FOR PROP	FICES AND REPORTS ON WELLS OSALS TO DRILL OR TO DEEPEN OR PL	UG BACK TO A	7. Lease Nam Maxey Dee	e or Unit Agreement Name p SWD
DIFFERENT RESERVOIR. USE "APPL PROPOSALS.) 1. Type of Well: Oil Well	ICATION FOR PERMIT" (FORM C-101) For Gas Well Other	OR SUCH	8. Well Numl	per 1
2. Name of Operator			9. OGRID Nu	umber
Anthem Water Solutions, LLC 3. Address of Operator			330069 10. Pool name	
5914 W Courtyard Dr., Suite 3204. Well Location	, Austin TX 78730		SWD; Devoni	an-Silurian
4. Wen Location Unit Letter <u>D</u> :	250 feet from the North	line and760	feet from the	West line
Section 3	Township22S11. Elevation (Show whether DR	0	27E NMI	PM County Eddy
	3123 Ground	, KKD, KI, OK, en	.)	
12. Check	Appropriate Box to Indicate N	lature of Notice	. Report or Oth	ner Data
	NTENTION TO:		1	REPORT OF:
	PLUG AND ABANDON	REMEDIAL WOR	rk [ALTERING CASING
TEMPORARILY ABANDON		COMMENCE DF CASING/CEMEN] PANDA 🗌
DOWNHOLE COMMINGLE]			J
CLOSED-LOOP SYSTEM]	OTHER:		П
	pleted operations. (Clearly state all			
of starting any proposed v proposed completion or re	vork). SEE RULE 19.15.7.14 NMA(C. For Multiple Co	ompletions: Attac	ch wellbore diagram of
in Section 3, Township 22 South, and 760 feet from the West line in	the surface location of the Maxey Deep S Range 27 East, NMPM, Eddy County, Ner Section 3, Township 22 South, Range 27 original application. This C-103 Form is i	w Mexico. The amen Fast_NMPM_Eddy (ded location will be County New Mexico	130 feet from the North line
mere are no other changes to the			Cubinission ID. 200	
Spud Date:	Rig Release Da	ate:		
Spud Date:	Rig Release Da	ate:		
	Rig Release Da		ge and belief.	
I hereby certify that the informatio	n above is true and complete to the b	est of my knowled;		
I hereby certify that the informatio	n above is true and complete to the b	est of my knowled;		 DATE 6/21/2021
I hereby certify that the informatio SIGNATURE	n above is true and complete to the b	est of my knowled; Director of E	ngineering	
I hereby certify that the information SIGNATURE	n above is true and complete to the b	est of my knowled; Director of E s:	ingineering	PHONE:

Attachment 1: Form C-102

District I

 1625 N. French Dr., Hobbs, NM 88240

 Phone: (575) 393-6161 Fax: (575) 393-0720

 <u>District III</u>

 811 S. First St., Artesia, NM 88210

 Phone: (575) 748-1283 Fax: (575) 748-9720

 <u>District III</u>

 1000 Rio Brazos Road, Aztec, NM 87410

 Phone: (505) 334-6178 Fax: (505) 334-6170

 <u>District IV</u>

 1220 S. St. Francis Dr., Santa Fe, NM 87505

 Phone: (505) 476-3460 Fax: (505) 476-3462

State of New Mexico Energy, Minerals & Natural Resources Department OIL CONSERVATION DIVISION 1220 South St. Francis Dr. Santa Fe, NM 87505

Form C-102 Revised August 1, 2011 Submit one copy to appropriate District Office

AMENDED REPORT

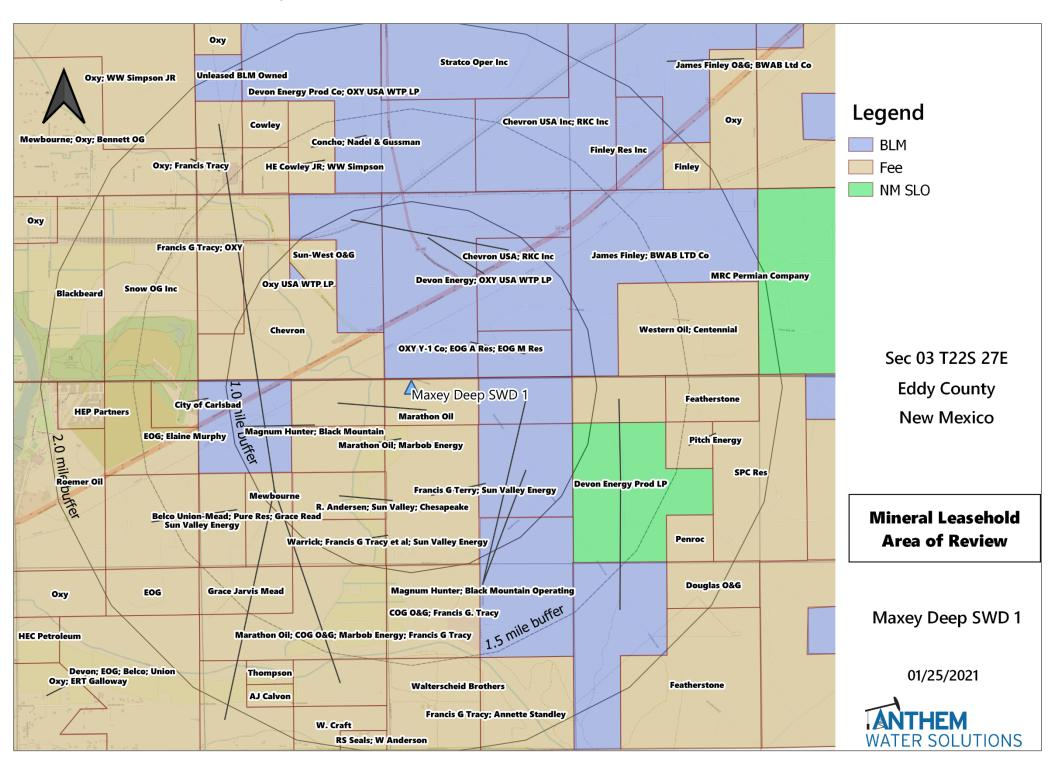
WELL LOCATION AND ACREAGE DEDICATION PLAT

¹ API Number				² Pool Code	•								
30-01	5-XXXX	XXX 97869 SWD; Devonian-Silurian											
⁴ Property C	Code	⁵ Property Name									⁶ Well Number		
		Maxey	Deep SWI)					1				
⁷ OGRID N	lo.				⁸ Operator 1	Name				⁹ Elevation			
330069		Anthem	Water So	lutions, LL	С				3123				
	¹⁰ Surface Location												
UL or lot no.	Section	Township	Range	Lot Idn	Feet from the	North/South line	Feet from the	Eas	t/West line		County		
D	3	228	27E		130	North	760	West		Eddy			
			пBo	ttom Hol	e Location If	Different From	n Surface						
UL or lot no.	Section	Township	Range	Lot Idn	Feet from the	North/South line	Feet from the	East/West line			County		
¹² Dedicated Acres ¹³ Joint or Infill ¹⁴ Consolidation Code				Code ¹⁵ Or	der No.		· · · · · ·						

No allowable will be assigned to this completion until all interests have been consolidated or a non-standard unit has been approved by the division.

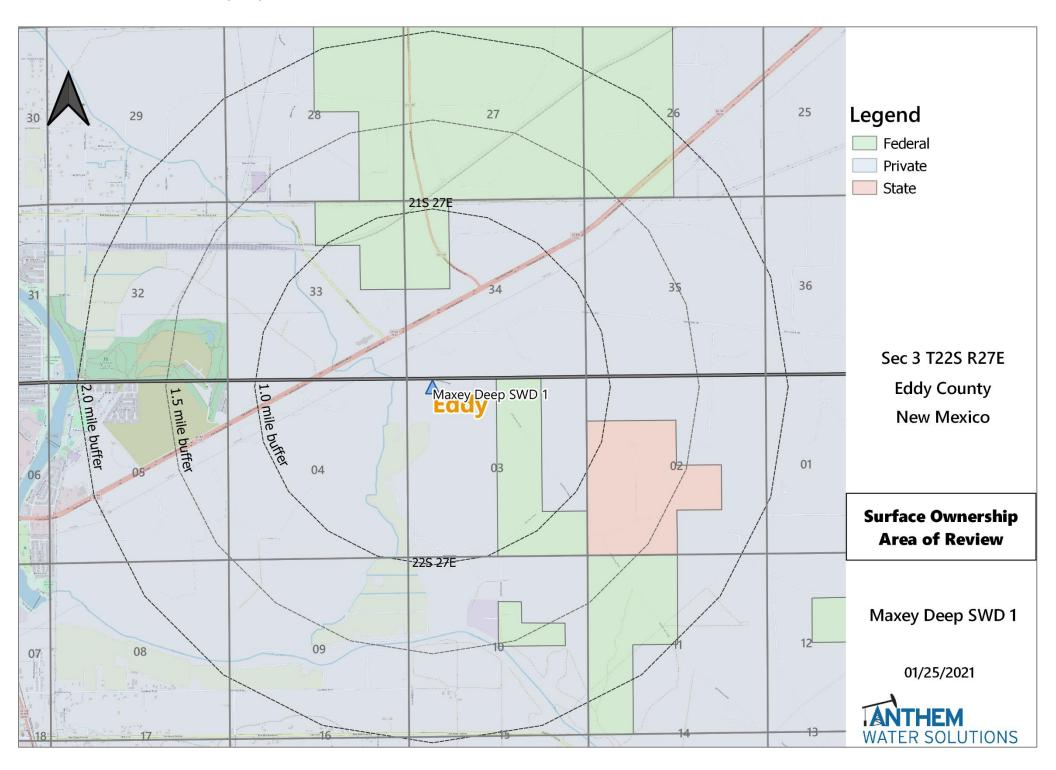
$\begin{array}{c} \bullet & \bullet & \bullet \\ \hline & \bullet & \bullet \\ \hline & & \bullet \\ \hline & & & \bullet \\ \hline & & & & \bullet \\ \hline & & & & & \bullet \\ \hline & & & & & & \bullet \\ \hline & & & & & & & \bullet \\ \hline & & & & & & & \bullet \\ \hline & & & & & & & \bullet \\ \hline & & & & & & & & \bullet \\ \hline & & & & & & & & \bullet \\ \hline & & & & & & & & \bullet \\ \hline & & & & & & & & \bullet \\ \hline & & & & & & & & \bullet \\ \hline & & & & & & & & & \bullet \\ \hline & & & & & & & & & \bullet \\ \hline & & & & & & & & & & \bullet \\ \hline & & & & & & & & & & \bullet \\ \hline & & & & & & & & & & & \bullet \\ \hline & & & & & & & & & & & & & \bullet \\ \hline & & & & & & & & & & & & & & & & & \\ \hline & & & &$		В	A	¹⁷ OPERATOR CERTIFICATION I hereby certify that the information contained herein is true and complete to the best of my knowledge and belief, and that this organization either owns a working interest or unleased mineral interest in the land including the proposed bottom hole location or has a right to drill this well at this location pursuant to a contract with an owner of such a mineral or working interest, or to a voluntary pooling agreement or a compulsory pooling order heretofore entered by the division.
E	F <u>GEODET</u> NAD 83 GRID		Η	Signature Date Printed Name
L	Maxey D	Jeep SWD 1	I	IsSURVEYOR CERTIFICATION I hereby certify that the well location shown on this plat was plotted from field notes of actual surveys made by me or under my supervision, and that the same is true and correct to the best of my belief.
М	N	0	Ρ	Date of Survey Signature and Seal of Professional Surveyor: PRELIMINARY Certified survey to be conducted and submitted upon C-108 approval Certificate Number

Attachment 2: 2-Mile Oil & Gas Lease Map



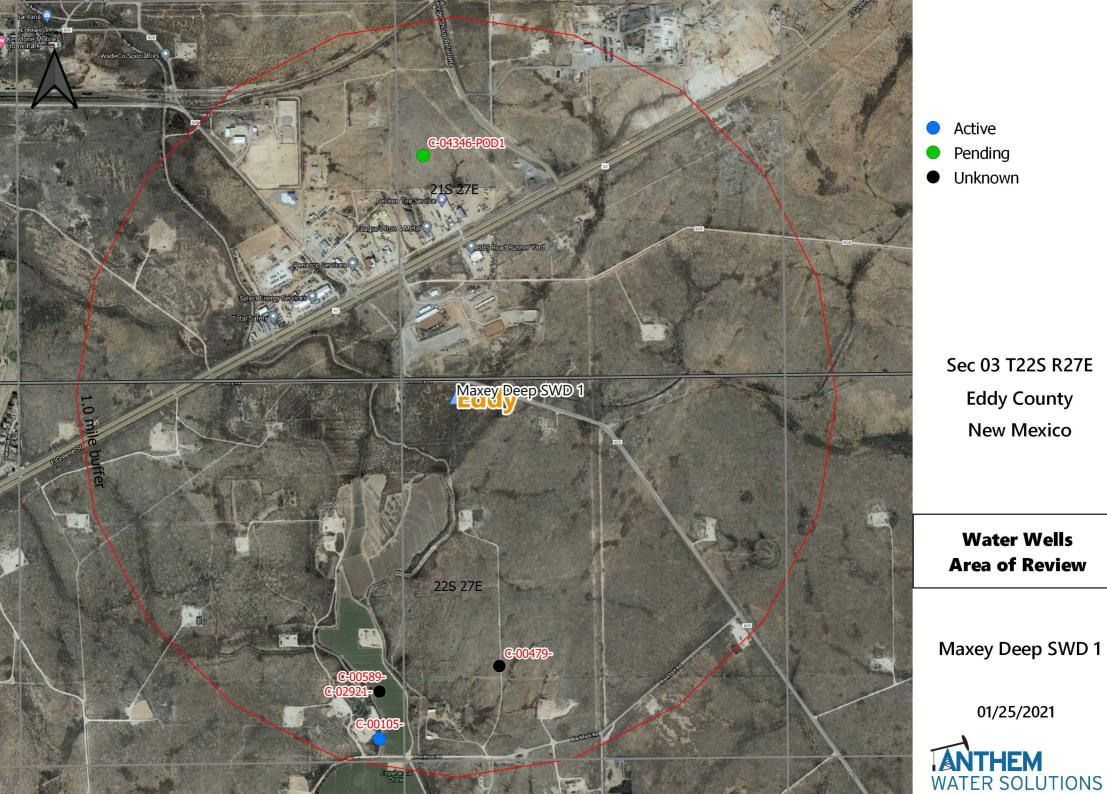
Attachment 2: Mineral Ownership Map







49	¥0	205 27E	20	2J		23	3 ² 05 28	E					3 ² 05 29			36	205,30E2	
32 :	33	20S 27E	35	36	31	32	3305 201	34	35	36	31	32	3500 25	34	22	30		
04	03	02	01	06	05	04	03	02	01	06	05	04	03	02	01	06	05 ⁽	Legend — Potash, Working Mines
09	10	11	12	07	08	09	10	11	12	07	08	09	10	11 (12	07	08	Potash, Ore Indicated Potash, Ore Measured
16	15	14 1S 26E	13	18	17	16 219	15 27E	14	13	18	17	16 215	15 28E	14	13	18 219	17 5 29E	Potash, Active Leases
21	22	23	24	19	20	21	22	23	24	19	20	21	22	23	24	19	20	
28	Lining Des 27	26	25		29	28	27	26	25	30	29	28	27	26	25	30	29	
33	34	35	36-	- 31	32	33	34	35	36	31	32	33	34	35	36	31	32	Sec 03 T22S R27E
04	03	02-	01	ar ad	05	04	Maxey 03			06	05	04	03	02	01	06	.05	Eddy County New Mexico
09	10	-11	12	707	08	09	10 2.0 m	ile put	12	07	08	09	10	11	12	07	08	
16	15	14 2 S 26E	13	18	17	16	15 5 27E	14	_ 13	- 18	17	16 229	15 5 28E	14	13	18 22	17 C	Potash Map
21	La ci22 Nen Moonizid Irad System	23 20L	24	19	20	21	22	23	24	19	20	21	22	23	24	19	20	Area of Review
28	27	26****	25	30	29	28	27	26	25	30	-29	28	27	26	25	30		Mayoy Doop SWD 1
33	34	35	36	31	32	33	34	35	- 36	31	32	33	34	35	36	31	32	Maxey Deep SWD 1
04	03	02 3S 26E	01	06	05	04	03 S-27E	02	01	06	- 05	04	03 S 28E	02	01	06	05 S 29E	01/25/2021
09	10	11	12	07/	-08	09	10	-11	- 12	07	08	09	10	11	12	07-	08	WATER SOLUTIONS



Marshall Tippen

From:	Wasserman, Hannah N <hannah.n.wasserman@conocophillips.com></hannah.n.wasserman@conocophillips.com>
Sent:	Tuesday, May 25, 2021 7:59 AM
То:	Marshall Tippen
Subject:	RE: [EXTERNAL]Maxey Deep SWD 1 _ Surface Location

CAUTION: This email originated from outside of the organization. Do not click links or open attachments unless you recognize the sender and know the content is safe.

Marshall,

That location works for us. We appreciate you willing to work with us on this.

Please keep us in the loop of any new SWD locations in the area as we are happy to review them in advance of permit submission.

Thanks,

Hannah

Hannah Wasserman

ConocoPhillips Senior Geologist – Delaware Central 925 N Eldridge Pkwy EC3-09-W304 Houston, TX 77079 Phone: (832) 486-2171 Mobile: (303)328-8472

From: Marshall Tippen <mtippen@anthemwsllc.com>
Sent: Monday, May 24, 2021 2:07 PM
To: Wasserman, Hannah N <Hannah.N.Wasserman@conocophillips.com>
Subject: [EXTERNAL]Maxey Deep SWD 1 _ Surface Location

CAUTION: This email originated from outside of the organization. Do not click links or open attachments unless you recognize the sender and know the content is safe.

Hannah,

Appreciate your call this morning and working with us on the Maxey Deep SWD 1 location. I would like to propose a location that is 130' FNL & 760' FEL (original location was 250' FNL & 760' FEL) Section 3, T22S R27E, Eddy County. The section line runs on the north side of Refinery Road, this location allows me to have 100' off of the road easement to get all the drilling equipment in there which would be ideal from our end. Let me know if this does not work out and we will figure something out.

Sincerely,

Marshall Tippen Anthem Water Solutions, LLC 3300 North A Street Building 2, Suite 222, Midland TX, 79705 (972) 795-4201 (cell)



Frank Maxey 437 Pennington Drive Corpus Christi, TX 78412

APPLICATION FOR AUTHORITY TO INJECT

To Whom it May Concern,

NOTICE IS HEREBY GIVEN; That Anthem Water Solutions, LLC, 5914 W. Courtyard Dr., Suite 320, Austin Texas, 78730, is requesting that the New Mexico Oil Conservation Division administratively approve the APPLICATION FOR AUTHORITY TO INJECT as follow:

PURPOSE: The intended purpose of the injection well is to dispose of salt water produced from permitted oil and gas wells.

WELL NAME AND LOCATION: Maxey Deep SWD 1 Located 1 Mile East of Carlsbad. NW1/4 of the NW1/4 Section 3, Township 22S, Range 27E, 130' from North Line & 760' from West Line, Eddy County, New Mexico.

NAME AND DEPTH OF DISPOSAL ZONE: Devonian-Silurian (12417' - 13417')

EXPECTED MAXIMUM INJECTION RATE: 30,000 barrels/day

EXPECTED MAXIMUM INJECTION PRESSURE: 2483 psi (surface)

Objections or requests for hearing must be filed with the New Mexico Oil Conservation Division within fifteen (15) days. Any objections or requests for hearing should be mailed to the Oil Conservation Division, 1220 South St. Francis Dr., Santa Fe, New Mexico 87505.

Additional information may be obtained by contacting Marshall Tippen (972) 795-4201.

Regards,

Manula



David Wersell 24523 Ripple Way San Antonio, TX 78266

APPLICATION FOR AUTHORITY TO INJECT

To Whom it May Concern,

NOTICE IS HEREBY GIVEN; That Anthem Water Solutions, LLC, 5914 W. Courtyard Dr., Suite 320, Austin Texas, 78730, is requesting that the New Mexico Oil Conservation Division administratively approve the APPLICATION FOR AUTHORITY TO INJECT as follow:

PURPOSE: The intended purpose of the injection well is to dispose of salt water produced from permitted oil and gas wells.

WELL NAME AND LOCATION: Maxey Deep SWD 1 Located 1 Mile East of Carlsbad. NW1/4 of the NW1/4 Section 3, Township 22S, Range 27E, 130' from North Line & 760' from West Line, Eddy County, New Mexico.

NAME AND DEPTH OF DISPOSAL ZONE: Devonian-Silurian (12417' - 13417')

EXPECTED MAXIMUM INJECTION RATE: 30,000 barrels/day

EXPECTED MAXIMUM INJECTION PRESSURE: 2483 psi (surface)

Objections or requests for hearing must be filed with the New Mexico Oil Conservation Division within fifteen (15) days. Any objections or requests for hearing should be mailed to the Oil Conservation Division, 1220 South St. Francis Dr., Santa Fe, New Mexico 87505.

Additional information may be obtained by contacting Marshall Tippen (972) 795-4201.

Regards,

Manula



NMOCD District 2 811 S. First St Artesia, NM 88210

APPLICATION FOR AUTHORITY TO INJECT

To Whom it May Concern,

NOTICE IS HEREBY GIVEN; That Anthem Water Solutions, LLC, 5914 W. Courtyard Dr., Suite 320, Austin Texas, 78730, is requesting that the New Mexico Oil Conservation Division administratively approve the APPLICATION FOR AUTHORITY TO INJECT as follow:

PURPOSE: The intended purpose of the injection well is to dispose of salt water produced from permitted oil and gas wells.

WELL NAME AND LOCATION: Maxey Deep SWD 1 Located 1 Mile East of Carlsbad. NW1/4 of the NW1/4 Section 3, Township 22S, Range 27E, 130' from North Line & 760' from West Line, Eddy County, New Mexico.

NAME AND DEPTH OF DISPOSAL ZONE: Devonian-Silurian (12417' - 13417')

EXPECTED MAXIMUM INJECTION RATE: 30,000 barrels/day

EXPECTED MAXIMUM INJECTION PRESSURE: 2483 psi (surface)

Objections or requests for hearing must be filed with the New Mexico Oil Conservation Division within fifteen (15) days. Any objections or requests for hearing should be mailed to the Oil Conservation Division, 1220 South St. Francis Dr., Santa Fe, New Mexico 87505.

Additional information may be obtained by contacting Marshall Tippen (972) 795-4201.

Regards,

Manula



New Mexico BLM 620 E Greene St. Carlsbad, NM 88220

APPLICATION FOR AUTHORITY TO INJECT

To Whom it May Concern,

NOTICE IS HEREBY GIVEN; That Anthem Water Solutions, LLC, 5914 W. Courtyard Dr., Suite 320, Austin Texas, 78730, is requesting that the New Mexico Oil Conservation Division administratively approve the APPLICATION FOR AUTHORITY TO INJECT as follow:

PURPOSE: The intended purpose of the injection well is to dispose of salt water produced from permitted oil and gas wells.

WELL NAME AND LOCATION: Maxey Deep SWD 1 Located 1 Mile East of Carlsbad. NW1/4 of the NW1/4 Section 3, Township 22S, Range 27E, 130' from North Line & 760' from West Line, Eddy County, New Mexico.

NAME AND DEPTH OF DISPOSAL ZONE: Devonian-Silurian (12417' - 13417')

EXPECTED MAXIMUM INJECTION RATE: 30,000 barrels/day

EXPECTED MAXIMUM INJECTION PRESSURE: 2483 psi (surface)

Objections or requests for hearing must be filed with the New Mexico Oil Conservation Division within fifteen (15) days. Any objections or requests for hearing should be mailed to the Oil Conservation Division, 1220 South St. Francis Dr., Santa Fe, New Mexico 87505.

Additional information may be obtained by contacting Marshall Tippen (972) 795-4201.

Regards,

Manula



Chevron 6001 Bollinger Canyon Rd San Ramon, CA 94583

APPLICATION FOR AUTHORITY TO INJECT

To Whom it May Concern,

NOTICE IS HEREBY GIVEN; That Anthem Water Solutions, LLC, 5914 W. Courtyard Dr., Suite 320, Austin Texas, 78730, is requesting that the New Mexico Oil Conservation Division administratively approve the APPLICATION FOR AUTHORITY TO INJECT as follow:

PURPOSE: The intended purpose of the injection well is to dispose of salt water produced from permitted oil and gas wells.

WELL NAME AND LOCATION: Maxey Deep SWD 1 Located 1 Mile East of Carlsbad. NW1/4 of the NW1/4 Section 3, Township 22S, Range 27E, 130' from North Line & 760' from West Line, Eddy County, New Mexico.

NAME AND DEPTH OF DISPOSAL ZONE: Devonian-Silurian (12417' - 13417')

EXPECTED MAXIMUM INJECTION RATE: 30,000 barrels/day

EXPECTED MAXIMUM INJECTION PRESSURE: 2483 psi (surface)

Objections or requests for hearing must be filed with the New Mexico Oil Conservation Division within fifteen (15) days. Any objections or requests for hearing should be mailed to the Oil Conservation Division, 1220 South St. Francis Dr., Santa Fe, New Mexico 87505.

Additional information may be obtained by contacting Marshall Tippen (972) 795-4201.

Regards,

Manula



RKC Inc. 7500 E Arapahoe Rd, Ste 380 Centennial, CO 80112

APPLICATION FOR AUTHORITY TO INJECT

To Whom it May Concern,

NOTICE IS HEREBY GIVEN; That Anthem Water Solutions, LLC, 5914 W. Courtyard Dr., Suite 320, Austin Texas, 78730, is requesting that the New Mexico Oil Conservation Division administratively approve the APPLICATION FOR AUTHORITY TO INJECT as follow:

PURPOSE: The intended purpose of the injection well is to dispose of salt water produced from permitted oil and gas wells.

WELL NAME AND LOCATION: Maxey Deep SWD 1 Located 1 Mile East of Carlsbad. NW1/4 of the NW1/4 Section 3, Township 22S, Range 27E, 130' from North Line & 760' from West Line, Eddy County, New Mexico.

NAME AND DEPTH OF DISPOSAL ZONE: Devonian-Silurian (12417' - 13417')

EXPECTED MAXIMUM INJECTION RATE: 30,000 barrels/day

EXPECTED MAXIMUM INJECTION PRESSURE: 2483 psi (surface)

Objections or requests for hearing must be filed with the New Mexico Oil Conservation Division within fifteen (15) days. Any objections or requests for hearing should be mailed to the Oil Conservation Division, 1220 South St. Francis Dr., Santa Fe, New Mexico 87505.

Additional information may be obtained by contacting Marshall Tippen (972) 795-4201.

Regards,

Manula



COG O&G 600 W Illinois Ave Midland, TX 79701

APPLICATION FOR AUTHORITY TO INJECT

To Whom it May Concern,

NOTICE IS HEREBY GIVEN; That Anthem Water Solutions, LLC, 5914 W. Courtyard Dr., Suite 320, Austin Texas, 78730, is requesting that the New Mexico Oil Conservation Division administratively approve the APPLICATION FOR AUTHORITY TO INJECT as follow:

PURPOSE: The intended purpose of the injection well is to dispose of salt water produced from permitted oil and gas wells.

WELL NAME AND LOCATION: Maxey Deep SWD 1 Located 1 Mile East of Carlsbad. NW1/4 of the NW1/4 Section 3, Township 22S, Range 27E, 130' from North Line & 760' from West Line, Eddy County, New Mexico.

NAME AND DEPTH OF DISPOSAL ZONE: Devonian-Silurian (12417' - 13417')

EXPECTED MAXIMUM INJECTION RATE: 30,000 barrels/day

EXPECTED MAXIMUM INJECTION PRESSURE: 2483 psi (surface)

Objections or requests for hearing must be filed with the New Mexico Oil Conservation Division within fifteen (15) days. Any objections or requests for hearing should be mailed to the Oil Conservation Division, 1220 South St. Francis Dr., Santa Fe, New Mexico 87505.

Additional information may be obtained by contacting Marshall Tippen (972) 795-4201.

Regards,

Manula



Francis G. Tracy 415 Pecos River Dr Carlsbad, NM 88220

APPLICATION FOR AUTHORITY TO INJECT

To Whom it May Concern,

NOTICE IS HEREBY GIVEN; That Anthem Water Solutions, LLC, 5914 W. Courtyard Dr., Suite 320, Austin Texas, 78730, is requesting that the New Mexico Oil Conservation Division administratively approve the APPLICATION FOR AUTHORITY TO INJECT as follow:

PURPOSE: The intended purpose of the injection well is to dispose of salt water produced from permitted oil and gas wells.

WELL NAME AND LOCATION: Maxey Deep SWD 1 Located 1 Mile East of Carlsbad. NW1/4 of the NW1/4 Section 3, Township 22S, Range 27E, 130' from North Line & 760' from West Line, Eddy County, New Mexico.

NAME AND DEPTH OF DISPOSAL ZONE: Devonian-Silurian (12417' - 13417')

EXPECTED MAXIMUM INJECTION RATE: 30,000 barrels/day

EXPECTED MAXIMUM INJECTION PRESSURE: 2483 psi (surface)

Objections or requests for hearing must be filed with the New Mexico Oil Conservation Division within fifteen (15) days. Any objections or requests for hearing should be mailed to the Oil Conservation Division, 1220 South St. Francis Dr., Santa Fe, New Mexico 87505.

Additional information may be obtained by contacting Marshall Tippen (972) 795-4201.

Regards,

Manula



Devon Energy Prod LP 333 West Sheridan Ave Oklahoma City, OK 73102

APPLICATION FOR AUTHORITY TO INJECT

To Whom it May Concern,

NOTICE IS HEREBY GIVEN; That Anthem Water Solutions, LLC, 5914 W. Courtyard Dr., Suite 320, Austin Texas, 78730, is requesting that the New Mexico Oil Conservation Division administratively approve the APPLICATION FOR AUTHORITY TO INJECT as follow:

PURPOSE: The intended purpose of the injection well is to dispose of salt water produced from permitted oil and gas wells.

WELL NAME AND LOCATION: Maxey Deep SWD 1 Located 1 Mile East of Carlsbad. NW1/4 of the NW1/4 Section 3, Township 22S, Range 27E, 130' from North Line & 760' from West Line, Eddy County, New Mexico.

NAME AND DEPTH OF DISPOSAL ZONE: Devonian-Silurian (12417' - 13417')

EXPECTED MAXIMUM INJECTION RATE: 30,000 barrels/day

EXPECTED MAXIMUM INJECTION PRESSURE: 2483 psi (surface)

Objections or requests for hearing must be filed with the New Mexico Oil Conservation Division within fifteen (15) days. Any objections or requests for hearing should be mailed to the Oil Conservation Division, 1220 South St. Francis Dr., Santa Fe, New Mexico 87505.

Additional information may be obtained by contacting Marshall Tippen (972) 795-4201.

Regards,

Manula



OXY USA WTP LP 5 Greenway Plaza Ste 110 Houston, TX 0

APPLICATION FOR AUTHORITY TO INJECT

To Whom it May Concern,

NOTICE IS HEREBY GIVEN; That Anthem Water Solutions, LLC, 5914 W. Courtyard Dr., Suite 320, Austin Texas, 78730, is requesting that the New Mexico Oil Conservation Division administratively approve the APPLICATION FOR AUTHORITY TO INJECT as follow:

PURPOSE: The intended purpose of the injection well is to dispose of salt water produced from permitted oil and gas wells.

WELL NAME AND LOCATION: Maxey Deep SWD 1 Located 1 Mile East of Carlsbad. NW1/4 of the NW1/4 Section 3, Township 22S, Range 27E, 130' from North Line & 760' from West Line, Eddy County, New Mexico.

NAME AND DEPTH OF DISPOSAL ZONE: Devonian-Silurian (12417' - 13417')

EXPECTED MAXIMUM INJECTION RATE: 30,000 barrels/day

EXPECTED MAXIMUM INJECTION PRESSURE: 2483 psi (surface)

Objections or requests for hearing must be filed with the New Mexico Oil Conservation Division within fifteen (15) days. Any objections or requests for hearing should be mailed to the Oil Conservation Division, 1220 South St. Francis Dr., Santa Fe, New Mexico 87505.

Additional information may be obtained by contacting Marshall Tippen (972) 795-4201.

Regards,

Manula



Sun Valley Energy 1181 Estates Dr Gainesville, GA 30501

APPLICATION FOR AUTHORITY TO INJECT

To Whom it May Concern,

NOTICE IS HEREBY GIVEN; That Anthem Water Solutions, LLC, 5914 W. Courtyard Dr., Suite 320, Austin Texas, 78730, is requesting that the New Mexico Oil Conservation Division administratively approve the APPLICATION FOR AUTHORITY TO INJECT as follow:

PURPOSE: The intended purpose of the injection well is to dispose of salt water produced from permitted oil and gas wells.

WELL NAME AND LOCATION: Maxey Deep SWD 1 Located 1 Mile East of Carlsbad. NW1/4 of the NW1/4 Section 3, Township 22S, Range 27E, 130' from North Line & 760' from West Line, Eddy County, New Mexico.

NAME AND DEPTH OF DISPOSAL ZONE: Devonian-Silurian (12417' - 13417')

EXPECTED MAXIMUM INJECTION RATE: 30,000 barrels/day

EXPECTED MAXIMUM INJECTION PRESSURE: 2483 psi (surface)

Objections or requests for hearing must be filed with the New Mexico Oil Conservation Division within fifteen (15) days. Any objections or requests for hearing should be mailed to the Oil Conservation Division, 1220 South St. Francis Dr., Santa Fe, New Mexico 87505.

Additional information may be obtained by contacting Marshall Tippen (972) 795-4201.

Regards,

Manula



BWAB LTD Co 100 St. Paul St., Ste 305 Denver, CO 80206

APPLICATION FOR AUTHORITY TO INJECT

To Whom it May Concern,

NOTICE IS HEREBY GIVEN; That Anthem Water Solutions, LLC, 5914 W. Courtyard Dr., Suite 320, Austin Texas, 78730, is requesting that the New Mexico Oil Conservation Division administratively approve the APPLICATION FOR AUTHORITY TO INJECT as follow:

PURPOSE: The intended purpose of the injection well is to dispose of salt water produced from permitted oil and gas wells.

WELL NAME AND LOCATION: Maxey Deep SWD 1 Located 1 Mile East of Carlsbad. NW1/4 of the NW1/4 Section 3, Township 22S, Range 27E, 130' from North Line & 760' from West Line, Eddy County, New Mexico.

NAME AND DEPTH OF DISPOSAL ZONE: Devonian-Silurian (12417' - 13417')

EXPECTED MAXIMUM INJECTION RATE: 30,000 barrels/day

EXPECTED MAXIMUM INJECTION PRESSURE: 2483 psi (surface)

Objections or requests for hearing must be filed with the New Mexico Oil Conservation Division within fifteen (15) days. Any objections or requests for hearing should be mailed to the Oil Conservation Division, 1220 South St. Francis Dr., Santa Fe, New Mexico 87505.

Additional information may be obtained by contacting Marshall Tippen (972) 795-4201.

Regards,

Manula



Magnum Hunter 3500 William D. Tate, Ste 200 Grapevine, TX 76051

APPLICATION FOR AUTHORITY TO INJECT

To Whom it May Concern,

NOTICE IS HEREBY GIVEN; That Anthem Water Solutions, LLC, 5914 W. Courtyard Dr., Suite 320, Austin Texas, 78730, is requesting that the New Mexico Oil Conservation Division administratively approve the APPLICATION FOR AUTHORITY TO INJECT as follow:

PURPOSE: The intended purpose of the injection well is to dispose of salt water produced from permitted oil and gas wells.

WELL NAME AND LOCATION: Maxey Deep SWD 1 Located 1 Mile East of Carlsbad. NW1/4 of the NW1/4 Section 3, Township 22S, Range 27E, 130' from North Line & 760' from West Line, Eddy County, New Mexico.

NAME AND DEPTH OF DISPOSAL ZONE: Devonian-Silurian (12417' - 13417')

EXPECTED MAXIMUM INJECTION RATE: 30,000 barrels/day

EXPECTED MAXIMUM INJECTION PRESSURE: 2483 psi (surface)

Objections or requests for hearing must be filed with the New Mexico Oil Conservation Division within fifteen (15) days. Any objections or requests for hearing should be mailed to the Oil Conservation Division, 1220 South St. Francis Dr., Santa Fe, New Mexico 87505.

Additional information may be obtained by contacting Marshall Tippen (972) 795-4201.

Regards,

Manula



Black Mountain 500 Main St., Ste 1200 Fort Worth, TX 76102

APPLICATION FOR AUTHORITY TO INJECT

To Whom it May Concern,

NOTICE IS HEREBY GIVEN; That Anthem Water Solutions, LLC, 5914 W. Courtyard Dr., Suite 320, Austin Texas, 78730, is requesting that the New Mexico Oil Conservation Division administratively approve the APPLICATION FOR AUTHORITY TO INJECT as follow:

PURPOSE: The intended purpose of the injection well is to dispose of salt water produced from permitted oil and gas wells.

WELL NAME AND LOCATION: Maxey Deep SWD 1 Located 1 Mile East of Carlsbad. NW1/4 of the NW1/4 Section 3, Township 22S, Range 27E, 130' from North Line & 760' from West Line, Eddy County, New Mexico.

NAME AND DEPTH OF DISPOSAL ZONE: Devonian-Silurian (12417' - 13417')

EXPECTED MAXIMUM INJECTION RATE: 30,000 barrels/day

EXPECTED MAXIMUM INJECTION PRESSURE: 2483 psi (surface)

Objections or requests for hearing must be filed with the New Mexico Oil Conservation Division within fifteen (15) days. Any objections or requests for hearing should be mailed to the Oil Conservation Division, 1220 South St. Francis Dr., Santa Fe, New Mexico 87505.

Additional information may be obtained by contacting Marshall Tippen (972) 795-4201.

Regards,

Manula



Marathon Oil P.O. Box 2069 Houston, TX 0

APPLICATION FOR AUTHORITY TO INJECT

To Whom it May Concern,

NOTICE IS HEREBY GIVEN; That Anthem Water Solutions, LLC, 5914 W. Courtyard Dr., Suite 320, Austin Texas, 78730, is requesting that the New Mexico Oil Conservation Division administratively approve the APPLICATION FOR AUTHORITY TO INJECT as follow:

PURPOSE: The intended purpose of the injection well is to dispose of salt water produced from permitted oil and gas wells.

WELL NAME AND LOCATION: Maxey Deep SWD 1 Located 1 Mile East of Carlsbad. NW1/4 of the NW1/4 Section 3, Township 22S, Range 27E, 130' from North Line & 760' from West Line, Eddy County, New Mexico.

NAME AND DEPTH OF DISPOSAL ZONE: Devonian-Silurian (12417' - 13417')

EXPECTED MAXIMUM INJECTION RATE: 30,000 barrels/day

EXPECTED MAXIMUM INJECTION PRESSURE: 2483 psi (surface)

Objections or requests for hearing must be filed with the New Mexico Oil Conservation Division within fifteen (15) days. Any objections or requests for hearing should be mailed to the Oil Conservation Division, 1220 South St. Francis Dr., Santa Fe, New Mexico 87505.

Additional information may be obtained by contacting Marshall Tippen (972) 795-4201.

Regards,

Manula



Marbob Energy P.O. Box 227 Artesia, NM 88211

APPLICATION FOR AUTHORITY TO INJECT

To Whom it May Concern,

NOTICE IS HEREBY GIVEN; That Anthem Water Solutions, LLC, 5914 W. Courtyard Dr., Suite 320, Austin Texas, 78730, is requesting that the New Mexico Oil Conservation Division administratively approve the APPLICATION FOR AUTHORITY TO INJECT as follow:

PURPOSE: The intended purpose of the injection well is to dispose of salt water produced from permitted oil and gas wells.

WELL NAME AND LOCATION: Maxey Deep SWD 1 Located 1 Mile East of Carlsbad. NW1/4 of the NW1/4 Section 3, Township 22S, Range 27E, 130' from North Line & 760' from West Line, Eddy County, New Mexico.

NAME AND DEPTH OF DISPOSAL ZONE: Devonian-Silurian (12417' - 13417')

EXPECTED MAXIMUM INJECTION RATE: 30,000 barrels/day

EXPECTED MAXIMUM INJECTION PRESSURE: 2483 psi (surface)

Objections or requests for hearing must be filed with the New Mexico Oil Conservation Division within fifteen (15) days. Any objections or requests for hearing should be mailed to the Oil Conservation Division, 1220 South St. Francis Dr., Santa Fe, New Mexico 87505.

Additional information may be obtained by contacting Marshall Tippen (972) 795-4201.

Regards,

Manula



Mewbourne P.O. Box 7698 Tyler, TX 75711

APPLICATION FOR AUTHORITY TO INJECT

To Whom it May Concern,

NOTICE IS HEREBY GIVEN; That Anthem Water Solutions, LLC, 5914 W. Courtyard Dr., Suite 320, Austin Texas, 78730, is requesting that the New Mexico Oil Conservation Division administratively approve the APPLICATION FOR AUTHORITY TO INJECT as follow:

PURPOSE: The intended purpose of the injection well is to dispose of salt water produced from permitted oil and gas wells.

WELL NAME AND LOCATION: Maxey Deep SWD 1 Located 1 Mile East of Carlsbad. NW1/4 of the NW1/4 Section 3, Township 22S, Range 27E, 130' from North Line & 760' from West Line, Eddy County, New Mexico.

NAME AND DEPTH OF DISPOSAL ZONE: Devonian-Silurian (12417' - 13417')

EXPECTED MAXIMUM INJECTION RATE: 30,000 barrels/day

EXPECTED MAXIMUM INJECTION PRESSURE: 2483 psi (surface)

Objections or requests for hearing must be filed with the New Mexico Oil Conservation Division within fifteen (15) days. Any objections or requests for hearing should be mailed to the Oil Conservation Division, 1220 South St. Francis Dr., Santa Fe, New Mexico 87505.

Additional information may be obtained by contacting Marshall Tippen (972) 795-4201.

Regards,

Manula



R. Andersen (Richard Anderson) P.O. Box 213 Roy, NM 87743

APPLICATION FOR AUTHORITY TO INJECT

To Whom it May Concern,

NOTICE IS HEREBY GIVEN; That Anthem Water Solutions, LLC, 5914 W. Courtyard Dr., Suite 320, Austin Texas, 78730, is requesting that the New Mexico Oil Conservation Division administratively approve the APPLICATION FOR AUTHORITY TO INJECT as follow:

PURPOSE: The intended purpose of the injection well is to dispose of salt water produced from permitted oil and gas wells.

WELL NAME AND LOCATION: Maxey Deep SWD 1 Located 1 Mile East of Carlsbad. NW1/4 of the NW1/4 Section 3, Township 22S, Range 27E, 130' from North Line & 760' from West Line, Eddy County, New Mexico.

NAME AND DEPTH OF DISPOSAL ZONE: Devonian-Silurian (12417' - 13417')

EXPECTED MAXIMUM INJECTION RATE: 30,000 barrels/day

EXPECTED MAXIMUM INJECTION PRESSURE: 2483 psi (surface)

Objections or requests for hearing must be filed with the New Mexico Oil Conservation Division within fifteen (15) days. Any objections or requests for hearing should be mailed to the Oil Conservation Division, 1220 South St. Francis Dr., Santa Fe, New Mexico 87505.

Additional information may be obtained by contacting Marshall Tippen (972) 795-4201.

Regards,

Manula



Chesapeake P.O. Box 18496 Oklahoma City, OK 73154

APPLICATION FOR AUTHORITY TO INJECT

To Whom it May Concern,

NOTICE IS HEREBY GIVEN; That Anthem Water Solutions, LLC, 5914 W. Courtyard Dr., Suite 320, Austin Texas, 78730, is requesting that the New Mexico Oil Conservation Division administratively approve the APPLICATION FOR AUTHORITY TO INJECT as follow:

PURPOSE: The intended purpose of the injection well is to dispose of salt water produced from permitted oil and gas wells.

WELL NAME AND LOCATION: Maxey Deep SWD 1 Located 1 Mile East of Carlsbad. NW1/4 of the NW1/4 Section 3, Township 22S, Range 27E, 130' from North Line & 760' from West Line, Eddy County, New Mexico.

NAME AND DEPTH OF DISPOSAL ZONE: Devonian-Silurian (12417' - 13417')

EXPECTED MAXIMUM INJECTION RATE: 30,000 barrels/day

EXPECTED MAXIMUM INJECTION PRESSURE: 2483 psi (surface)

Objections or requests for hearing must be filed with the New Mexico Oil Conservation Division within fifteen (15) days. Any objections or requests for hearing should be mailed to the Oil Conservation Division, 1220 South St. Francis Dr., Santa Fe, New Mexico 87505.

Additional information may be obtained by contacting Marshall Tippen (972) 795-4201.

Regards,

Manula



Sun-West O&G P.O. Box 1684 Midland, TX 79702

APPLICATION FOR AUTHORITY TO INJECT

To Whom it May Concern,

NOTICE IS HEREBY GIVEN; That Anthem Water Solutions, LLC, 5914 W. Courtyard Dr., Suite 320, Austin Texas, 78730, is requesting that the New Mexico Oil Conservation Division administratively approve the APPLICATION FOR AUTHORITY TO INJECT as follow:

PURPOSE: The intended purpose of the injection well is to dispose of salt water produced from permitted oil and gas wells.

WELL NAME AND LOCATION: Maxey Deep SWD 1 Located 1 Mile East of Carlsbad. NW1/4 of the NW1/4 Section 3, Township 22S, Range 27E, 130' from North Line & 760' from West Line, Eddy County, New Mexico.

NAME AND DEPTH OF DISPOSAL ZONE: Devonian-Silurian (12417' - 13417')

EXPECTED MAXIMUM INJECTION RATE: 30,000 barrels/day

EXPECTED MAXIMUM INJECTION PRESSURE: 2483 psi (surface)

Objections or requests for hearing must be filed with the New Mexico Oil Conservation Division within fifteen (15) days. Any objections or requests for hearing should be mailed to the Oil Conservation Division, 1220 South St. Francis Dr., Santa Fe, New Mexico 87505.

Additional information may be obtained by contacting Marshall Tippen (972) 795-4201.

Regards,

Manula



SPC RESOURCES LLC 101 S. 4th St., Suite B Artesia, NM 88210

APPLICATION FOR AUTHORITY TO INJECT

To Whom it May Concern,

NOTICE IS HEREBY GIVEN; That Anthem Water Solutions, LLC, 5914 W. Courtyard Dr., Suite 320, Austin Texas, 78730, is requesting that the New Mexico Oil Conservation Division administratively approve the APPLICATION FOR AUTHORITY TO INJECT as follow:

PURPOSE: The intended purpose of the injection well is to dispose of salt water produced from permitted oil and gas wells.

WELL NAME AND LOCATION: Maxey Deep SWD 1 Located 1 Mile East of Carlsbad. NW1/4 of the NW1/4 Section 3, Township 22S, Range 27E, 130' from North Line & 760' from West Line, Eddy County, New Mexico.

NAME AND DEPTH OF DISPOSAL ZONE: Devonian-Silurian (12417' - 13417')

EXPECTED MAXIMUM INJECTION RATE: 30,000 barrels/day

EXPECTED MAXIMUM INJECTION PRESSURE: 2483 psi (surface)

Objections or requests for hearing must be filed with the New Mexico Oil Conservation Division within fifteen (15) days. Any objections or requests for hearing should be mailed to the Oil Conservation Division, 1220 South St. Francis Dr., Santa Fe, New Mexico 87505.

Additional information may be obtained by contacting Marshall Tippen (972) 795-4201.

Regards,

Manulan



SCRATCH PROPERTIES LLC 2412 W. Richey Ave Artesia, NM 88210

APPLICATION FOR AUTHORITY TO INJECT

To Whom it May Concern,

NOTICE IS HEREBY GIVEN; That Anthem Water Solutions, LLC, 5914 W. Courtyard Dr., Suite 320, Austin Texas, 78730, is requesting that the New Mexico Oil Conservation Division administratively approve the APPLICATION FOR AUTHORITY TO INJECT as follow:

PURPOSE: The intended purpose of the injection well is to dispose of salt water produced from permitted oil and gas wells.

WELL NAME AND LOCATION: Maxey Deep SWD 1 Located 1 Mile East of Carlsbad. NW1/4 of the NW1/4 Section 3, Township 22S, Range 27E, 130' from North Line & 760' from West Line, Eddy County, New Mexico.

NAME AND DEPTH OF DISPOSAL ZONE: Devonian-Silurian (12417' - 13417')

EXPECTED MAXIMUM INJECTION RATE: 30,000 barrels/day

EXPECTED MAXIMUM INJECTION PRESSURE: 2483 psi (surface)

Objections or requests for hearing must be filed with the New Mexico Oil Conservation Division within fifteen (15) days. Any objections or requests for hearing should be mailed to the Oil Conservation Division, 1220 South St. Francis Dr., Santa Fe, New Mexico 87505.

Additional information may be obtained by contacting Marshall Tippen (972) 795-4201.

Regards,

Marshall Tippen



SNOW OIL & GAS INC. P.O. Box 1277 Andrews, TX 79714

APPLICATION FOR AUTHORITY TO INJECT

To Whom it May Concern,

NOTICE IS HEREBY GIVEN; That Anthem Water Solutions, LLC, 5914 W. Courtyard Dr., Suite 320, Austin Texas, 78730, is requesting that the New Mexico Oil Conservation Division administratively approve the APPLICATION FOR AUTHORITY TO INJECT as follow:

PURPOSE: The intended purpose of the injection well is to dispose of salt water produced from permitted oil and gas wells.

WELL NAME AND LOCATION: Maxey Deep SWD 1 Located 1 Mile East of Carlsbad. NW1/4 of the NW1/4 Section 3, Township 22S, Range 27E, 130' from North Line & 760' from West Line, Eddy County, New Mexico.

NAME AND DEPTH OF DISPOSAL ZONE: Devonian-Silurian (12417' - 13417')

EXPECTED MAXIMUM INJECTION RATE: 30,000 barrels/day

EXPECTED MAXIMUM INJECTION PRESSURE: 2483 psi (surface)

Objections or requests for hearing must be filed with the New Mexico Oil Conservation Division within fifteen (15) days. Any objections or requests for hearing should be mailed to the Oil Conservation Division, 1220 South St. Francis Dr., Santa Fe, New Mexico 87505.

Additional information may be obtained by contacting Marshall Tippen (972) 795-4201.

Regards,

Manula



OGX RESOURCES LLC 400 N Marienfeld St., Ste 200 Midland, TX 79701

APPLICATION FOR AUTHORITY TO INJECT

To Whom it May Concern,

NOTICE IS HEREBY GIVEN; That Anthem Water Solutions, LLC, 5914 W. Courtyard Dr., Suite 320, Austin Texas, 78730, is requesting that the New Mexico Oil Conservation Division administratively approve the APPLICATION FOR AUTHORITY TO INJECT as follow:

PURPOSE: The intended purpose of the injection well is to dispose of salt water produced from permitted oil and gas wells.

WELL NAME AND LOCATION: Maxey Deep SWD 1 Located 1 Mile East of Carlsbad. NW1/4 of the NW1/4 Section 3, Township 22S, Range 27E, 130' from North Line & 760' from West Line, Eddy County, New Mexico.

NAME AND DEPTH OF DISPOSAL ZONE: Devonian-Silurian (12417' - 13417')

EXPECTED MAXIMUM INJECTION RATE: 30,000 barrels/day

EXPECTED MAXIMUM INJECTION PRESSURE: 2483 psi (surface)

Objections or requests for hearing must be filed with the New Mexico Oil Conservation Division within fifteen (15) days. Any objections or requests for hearing should be mailed to the Oil Conservation Division, 1220 South St. Francis Dr., Santa Fe, New Mexico 87505.

Additional information may be obtained by contacting Marshall Tippen (972) 795-4201.

Regards,

Manulan



JAMES H ISOBELL 2820 Moss Ave Midland, TX 79705

APPLICATION FOR AUTHORITY TO INJECT

To Whom it May Concern,

NOTICE IS HEREBY GIVEN; That Anthem Water Solutions, LLC, 5914 W. Courtyard Dr., Suite 320, Austin Texas, 78730, is requesting that the New Mexico Oil Conservation Division administratively approve the APPLICATION FOR AUTHORITY TO INJECT as follow:

PURPOSE: The intended purpose of the injection well is to dispose of salt water produced from permitted oil and gas wells.

WELL NAME AND LOCATION: Maxey Deep SWD 1 Located 1 Mile East of Carlsbad. NW1/4 of the NW1/4 Section 3, Township 22S, Range 27E, 130' from North Line & 760' from West Line, Eddy County, New Mexico.

NAME AND DEPTH OF DISPOSAL ZONE: Devonian-Silurian (12417' - 13417')

EXPECTED MAXIMUM INJECTION RATE: 30,000 barrels/day

EXPECTED MAXIMUM INJECTION PRESSURE: 2483 psi (surface)

Objections or requests for hearing must be filed with the New Mexico Oil Conservation Division within fifteen (15) days. Any objections or requests for hearing should be mailed to the Oil Conservation Division, 1220 South St. Francis Dr., Santa Fe, New Mexico 87505.

Additional information may be obtained by contacting Marshall Tippen (972) 795-4201.

Regards,

Manula



EOG 5509 Champion Dr Midland, TX 79706

APPLICATION FOR AUTHORITY TO INJECT

To Whom it May Concern,

NOTICE IS HEREBY GIVEN; That Anthem Water Solutions, LLC, 5914 W. Courtyard Dr., Suite 320, Austin Texas, 78730, is requesting that the New Mexico Oil Conservation Division administratively approve the APPLICATION FOR AUTHORITY TO INJECT as follow:

PURPOSE: The intended purpose of the injection well is to dispose of salt water produced from permitted oil and gas wells.

WELL NAME AND LOCATION: Maxey Deep SWD 1 Located 1 Mile East of Carlsbad. NW1/4 of the NW1/4 Section 3, Township 22S, Range 27E, 130' from North Line & 760' from West Line, Eddy County, New Mexico.

NAME AND DEPTH OF DISPOSAL ZONE: Devonian-Silurian (12417' - 13417')

EXPECTED MAXIMUM INJECTION RATE: 30,000 barrels/day

EXPECTED MAXIMUM INJECTION PRESSURE: 2483 psi (surface)

Objections or requests for hearing must be filed with the New Mexico Oil Conservation Division within fifteen (15) days. Any objections or requests for hearing should be mailed to the Oil Conservation Division, 1220 South St. Francis Dr., Santa Fe, New Mexico 87505.

Additional information may be obtained by contacting Marshall Tippen (972) 795-4201.

Regards,

Manula



Elaine M. Murphy P.O. Box 1674 Carlsbad, NM 88221

APPLICATION FOR AUTHORITY TO INJECT

To Whom it May Concern,

NOTICE IS HEREBY GIVEN; That Anthem Water Solutions, LLC, 5914 W. Courtyard Dr., Suite 320, Austin Texas, 78730, is requesting that the New Mexico Oil Conservation Division administratively approve the APPLICATION FOR AUTHORITY TO INJECT as follow:

PURPOSE: The intended purpose of the injection well is to dispose of salt water produced from permitted oil and gas wells.

WELL NAME AND LOCATION: Maxey Deep SWD 1 Located 1 Mile East of Carlsbad. NW1/4 of the NW1/4 Section 3, Township 22S, Range 27E, 130' from North Line & 760' from West Line, Eddy County, New Mexico.

NAME AND DEPTH OF DISPOSAL ZONE: Devonian-Silurian (12417' - 13417')

EXPECTED MAXIMUM INJECTION RATE: 30,000 barrels/day

EXPECTED MAXIMUM INJECTION PRESSURE: 2483 psi (surface)

Objections or requests for hearing must be filed with the New Mexico Oil Conservation Division within fifteen (15) days. Any objections or requests for hearing should be mailed to the Oil Conservation Division, 1220 South St. Francis Dr., Santa Fe, New Mexico 87505.

Additional information may be obtained by contacting Marshall Tippen (972) 795-4201.

Regards,

Marshall Tippen

Place label at top of the center of theenvelope and fold at dotted line.

©ERTIFIED MAIL®

Print postage using Stamps.com Template SDC-3610

Jack Ball Anthem Water Solutions 5914 W. Courtyard Dr., Ste 320 Austin TX 78730-4924



Place label at top of the center of the envelope and fold at dotted line.

Top of the page





Black Mountain 500 Main St., Ste 1200 Fort Worth TX 76102-3926

Jack Ball Anthem Water Solutions 5914 W. Courtyard Dr., Ste 320 Austin TX 78730-4924



Place label at top of the center of the envelope and fold at dotted line.





BWAB LTD Co 100 St. Paul St., Ste 305 Denver CO 80206-5136 Jack Ball Anthem Water Solutions 5914 W. Courtyard Dr., Ste 320 Austin TX 78730-4924



Place label at top of the center of the envelope and fold at dotted line.





9407 1118 9956 0650 9659 95

Chesapeake P.O. Box 18496 Oklahoma City OK 73154-0496



Jack Ball Anthem Water Solutions 5914 W. Courtyard Dr., Ste 320 Austin TX 78730-4924

Place label at top of the center of theenvelope and fold at dotted line.

CERTIFIED MAIL® CERTIFIED MAIL®



\$4.110 US POSTAGE FIRST-CLASS FROM 78730

06/30/2021 stamps endicia 062S0014203870

Chevron 6001 Bollinger Canyon Rd San Ramon CA 94583-2324

Jack Ball Anthem Water Solutions 5914 W. Courtyard Dr., Ste 320 Austin TX 78730-4924



Place label at top of the center of the envelope and fold at dotted line.





David Wersell 24523 Ripple Way San Antonio TX 78266-2912 Print postage using Stamps.com Template SDC-3610

Jack Ball Anthem Water Solutions 5914 W. Courtyard Dr., Ste 320 Austin TX 78730-4924



Place label at top of the center of the envelope and fold at dotted line.

Top of the page





COG OPERATING LLC 600 W ILLINOIS AVE MIDLAND TX 79701-4882

Jack Ball Anthem Water Solutions 5914 W. Courtyard Dr., Ste 320 Austin TX 78730-4924

\$4.110 US POSTAGE FIRST-CLASS FROM 78730 06/30/2021 stamps endicia

Place label at top of the center of the envelope and fold at dotted line.

4

©ERTIFIED MAIL®



9407 1118 9956 0650 9653 22

DEVON ENERGY PRODUCTION CO, LP 333 West Sheridan Ave Oklahoma City OK 73102-5010

For best results, feed this sheet through your printer as few times as possible. To purchase or for printing instructions go to **www.stamps.com/3610**.



Jack Ball Anthem Water Solutions 5914 W. Courtyard Dr., Ste 320 Austin TX 78730-4924

Place label at top of the center of theenvelope and fold at dotted line.



\$4.11⁰ US POSTAGE

FIRST-CLASS

FROM 78730

stamps endicia

06/30/2021

062S0014203870



Elaine M Murphy P.O. Box 1674 Carlsbad NM 88221-1674

Jack Ball Anthem Water Solutions 5914 W. Courtyard Dr., Ste 320 Austin TX 78730-4924



Place label at top of the center of the envelope and fold at dotted line.





9407 1118 9956 0650 9650 32

Francis G Tracy 415 Pecos River Dr Carlsbad NM 88220-6608 Print postage using Stamps.com Template SDC-3610

Jack Ball Anthem Water Solutions 5914 W. Courtyard Dr., Ste 320 Austin TX 78730-4924



Place label at top of the center of the envelope and fold at dotted line.

Top of the page





EOG Resources Inc 5509 Champions Dr Midland TX 79706-2843

Jack Ball Anthem Water Solutions 5914 W. Courtyard Dr., Ste 320 Austin TX 78730-4924



Place label at top of the center of the envelope and fold at dotted line.

®TIAM GƏIƏITRƏƏ CERTIFIED MAIL®



9407 1118 9956 0650 9654 38

Frank Maxey 437 Pennington Drive Corpus Christi TX 78412-2348



Jack Ball Anthem Water Solutions 5914 W. Courtyard Dr., Ste 320 Austin TX 78730-4924

Place label at top of the center of the
envelope and fold at dotted line.



\$4.110 US POSTAGE

FIRST-CLASS

FROM 78730

stamps endicia

06/30/2021



JAMES H ISOBELL 2820 Moss Ave Midland TX 79705-4225 Top of the page

4

062S0014203870

はない

Print postage using Stamps.com Template SDC-3610

Jack Ball Anthem Water Solutions 5914 W. Courtyard Dr., Ste 320 Austin TX 78730-4924



Place label at top of the center of the envelope and fold at dotted line.



©ERTIFIED MAIL®



Magnum Hunter 3500 William D. Tate, Ste 200 Grapevine TX 76051-8734

Jack Ball Anthem Water Solutions 5914 W. Courtyard Dr., Ste 320 Austin TX 78730-4924



Place label at top of the center of the envelope and fold at dotted line.





Marathon Oil P.O. Box 2069 Houston TX 77252-2069 Jack Ball Anthem Water Solutions 5914 W. Courtyard Dr., Ste 320 Austin TX 78730-4924



Place label at top of the center of the envelope and fold at dotted line.

®TIVN DEILILAEO



9407 1118 9956 0650 9628 40

MARBOB ENERGY CORP PO BOX 227 ARTESIA NM 88211-0227



Top of the page **Certified Mail® Labels** Print postage using Stamps.com Template SDC-3610 Jack Ball Jack Ball Anthem Water Solutions 5914 W. Courtyard Dr., Ste 320 Austin TX 78730-4924 Anthem Water Solutions \$4.110 US POSTAGE \$4.11⁰ US POSTAGE 062S0014203870 5914 W. Courtyard Dr., Ste 320 62S0014203870 Austin TX 78730-4924 FIRST-CLASS FIRST-CLASS FROM 78730 FROM 78730 06/30/2021 06/30/2021 stamps endicia stamps endicia Place label at top of the center of the Place label at top of the center of the envelope and fold at dotted line. envelope and fold at dotted line. ©ERTIFIED MAIL® ©ERTIFIED MAIL® CERTIFIED MAIL® CERTIFIED MAIL® 1118 9956 0650 9628 71 1118 9956 0650 9629 New Mexico BLM Mewbourne P.O Box 7698 620 E Greene St. Tyler TX 75711-7698 Carlsbad NM 88220 Jack Ball Jack Ball Anthem Water Solutions Anthem Water Solutions \$4.110 US POSTAGE \$4.11⁰ US POSTAGE 5914 W. Courtyard Dr., Ste 320 Austin TX 78730-4924 5914 W. Courtyard Dr., Ste 320 062S0014203870 062S0014203870 Austin TX 78730-4924 **FIRST-CLASS** FIRST-CLASS ROM 78730 FROM 78730 06/30/2021 06/30/2021 stamps endicia stamps endicia Place label at top of the center of the Place label at top of the center of the envelope and fold at dotted line. envelope and fold at dotted line.



©EBTIFIED MAIL®

9407 1118 9956 0650 9629 94

NMOCD District 2 811 S. First St Artesia NM 88210

For best results, feed this sheet through your printer as few times as possible. To purchase or for printing instructions go to **www.stamps.com/3610.** OGX Resources LLC

Midland TX 79701-4559

400 N Marienfeld St., Ste 200

©ERTIFIED MAIL®

CERTIFIED MAIL®

9407 1118 9956 0650 9626 11



Jack Ball Anthem Water Solutions 5914 W. Courtyard Dr., Ste 320 Austin TX 78730-4924

Place label at top of the center of the envelope and fold at dotted line.



\$4.110 US POSTAGE

FIRST-CLASS

FROM 78730 06/30/2021 stamps endicia

062S0014203870



1118 9956 0650 9626 35

Oxy USA WTP LP 5 Greenway Plaza Ste 110 Houston TX 77046-0521

Top of the page

Print postage using Stamps.com Template SDC-3610

Jack Ball Anthem Water Solutions 5914 W. Courtyard Dr., Ste 320 Austin TX 78730-4924



Place label at top of the center of the envelope and fold at dotted line.



©ERTIFIED MAIL®



1118 9956 0650 9621 54

R. Andersen (Richard Anderson) P.O. Box 213 Roy NM 87743-0213

Jack Ball Anthem Water Solutions 5914 W. Courtyard Dr., Ste 320 Austin TX 78730-4924



Place label at top of the center of the envelope and fold at dotted line.





RKC Inc. 7500 E Arapahoe Rd, Ste 380 Centennial CO 80112-6116

Jack Ball Anthem Water Solutions 5914 W. Courtyard Dr., Ste 320 Austin TX 78730-4924



Place label at top of the center of the envelope and fold at dotted line.





9407 1118 9956 0650 9623 90

SCRATCH PROPERTIES LLC 2412 W. Richey Ave Artesia NM 88210-9472



Jack Ball Anthem Water Solutions 5914 W. Courtyard Dr., Ste 320 Austin TX 78730-4924

Place label at top of the center of the • envelope and fold at dotted line.



\$4.110 US POSTAGE FIRST-CLASS FROM 78730

06/30/2021

stamps endicia 062S0014203870



9407 1118 9956 0650 9623 38

SNOW OIL & GAS INC. P.O. Box 1277 Andrews TX 79714-1277

Jack Ball Anthem Water Solutions 5914 W. Courtyard Dr., Ste 320 Austin TX 78730-4924



Place label at top of the center of the envelope and fold at dotted line.





Sun Valley Energy 1181 Estates Dr Gainesville GA 30501-1803 Top of the page Print postage usi Jack Bali Anthem Water Solutions 5914 W. Courtyard Dr., Ste 320

Austin TX 78730-4924

Print postage using Stamps.com Template SDC-3610

\$4.110 US POSTAGE FIRST-CLASS FROM 78730 06/30/2021 stamps endicia

J62S0014203870

Place label at top of the center of the envelope and fold at dotted line.



CERTIFIED MAIL®



9407 1118 9956 0650 9620 24

SPC RESOURCES LLC 101 S. 4TH ST SUITE B ARTESIA NM 88210-2139

Jack Ball Anthem Water Solutions 5914 W. Courtyard Dr., Ste 320 Austin TX 78730-4924



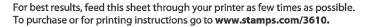
Place label at top of the center of the envelope and fold at dotted line.

®TIAM QƏIƏITRƏƏ CERTIFIED MAIL®



9407 1118 9956 0650 9624 44

Sun-West O&G P.O. Box 1684 Midland TX 79702-1684



Covered by and/or for use with U.S. Patents 6,244,763, 6,868,406, 7,216,110, 7,236,956, 7,236,970, 7,343,357, 7,490,065, 7,567,940, 7,613,639, 7,743,043, 7,882,094, 8,027,926, 8,027,935, 8,041,644, and 8,046,823 8,103,647 8,195,579, 8,301,572, 8,392,391 8,498,943.

