10/2/96 NSL UN DIVISION



20 North Broadway, Suite 1500 Oklahoma City, Oklahoma 73102-8260 Telephone 405/235-3611 FAX 405/552-4550

8 52

September 11, 1996

Certified Mail No. Z 731 697 807

State of New Mexico Energy, Minerals and Natural Resources Department Oil Conservation Division 2040 South Pacheco Santa Fe, New Mexico 87505

RE: Non-Standard Location Approval Eagle "33O" Federal #11 Eddy County, New Mexico

Gentlemen:

Devon Energy Corporation (Nevada) requests "Non-Standard Location" approval for the referenced well located as listed below. This unorthodox location is necessary due to pipeline and topography problems (see attached topography map).

<u>Well Name & No.</u>	<u>Unit Ltr</u>	Section-T-R	Footage Location
Eagle "33O" Federal #11	0	33-17S-27E	990' FSL & 2410' FEL

Enclosed is a map of the West Red Lake Area showing the well's location and a copy of form C-102.

Operators having wells and/or lease holdings in the offsetting 40 acre tracts will be notified by certified mail. Copies of our letters of notification to the following operators are enclosed.

Texas Texas Texas Texas

Amoco Production Company	Houston,
Exxon Company, USA	Midland,
Arco Permian	Midland,
Breck Operating Corporation	Andrews,

Eagle "33O" Federal #11 NSL Approval September 11, 1996 Page Two State of New Mexico Energy, Minerals and Natural Resources Dept. Oil Conservation Division

If you have any questions, please contact the undersigned at (405) 235-3611, X4509.

Sincerely yours,

DEVON ENERGY CORPORATION (NEVADA)

E. I. Bullion Jr.

Mr. E.L. Buttross, Jr. District Engineer

ELB\dk Enclosures

cc: Oil Conservation Division - Artesia, NM Bureau of Land Management - Carlsbad, NM DISTRICT I P.O. Box 1980, Hobbs, NM 88240

.

DISTRICT III

DISTRICT II P.O. Drawer DD, Artenia, NM 88210

1600 Rio Brazos Rd., Aztec, NM 67410

OIL CONSERVATION DIVISION

State of New Mexico

Energy, Minerals and Natural Resources Department

Santa Fe, New Mexico 87504-2088

WELL LOCATION AND ACREAGE DEDICATION PLAT

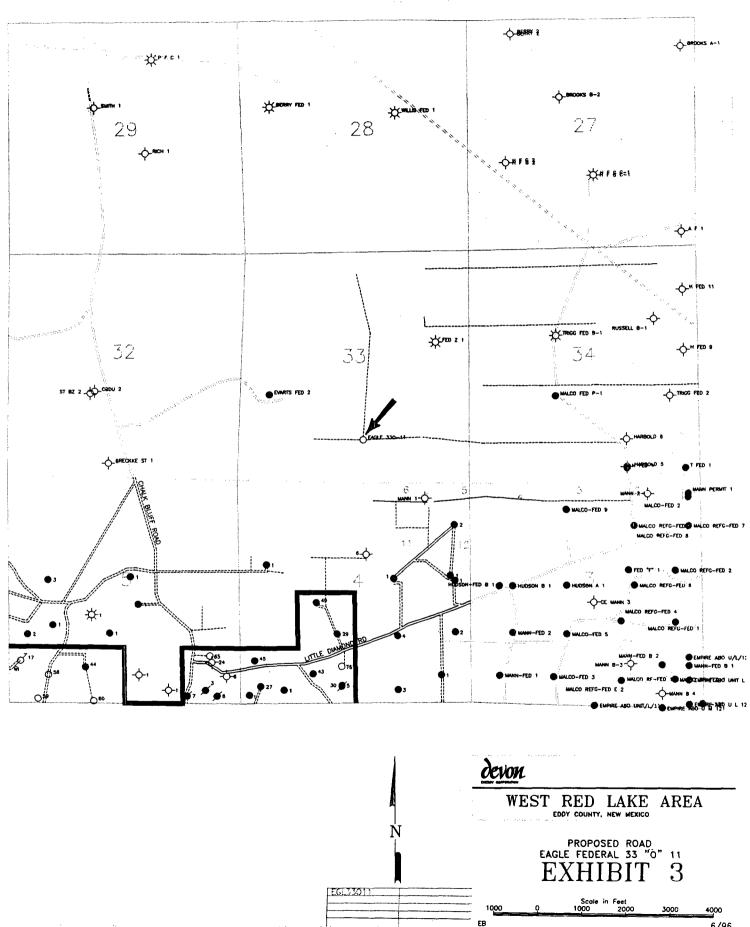
D AMENDED REPORT

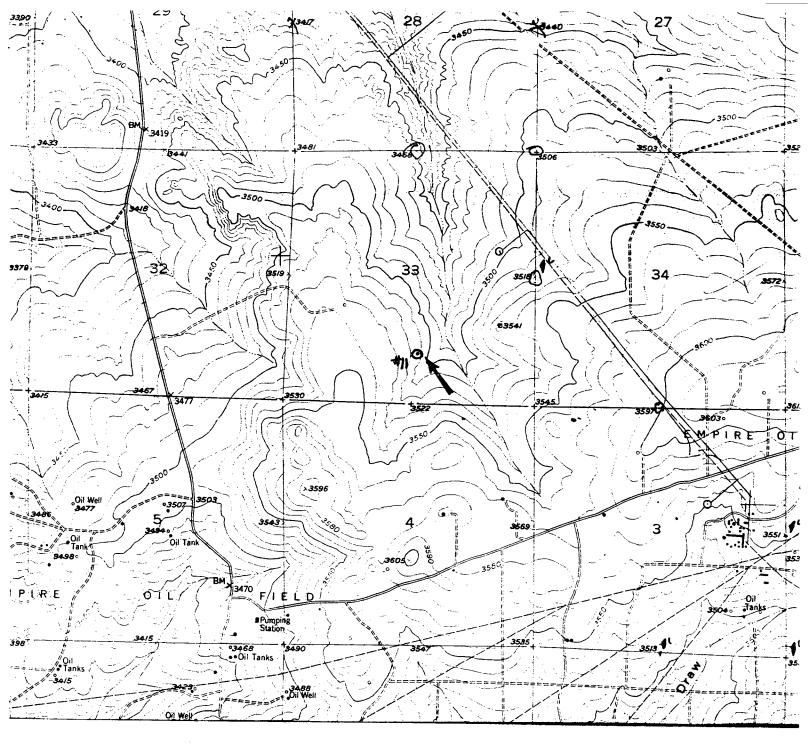
Property Code Property Name OGRID No. Operator Name 6137 Operator Name OUL or lot No. Section O 33 17 S 27 E Device Location Interpretation North/South line Feet from the less/West O 33 17 S 27 E 990 South 2410 East/West Dedicated Acres Joint or Infill Consolidation Code Order No. Peet from the location lf Different From Surface East/West NO ALLOWABLE WILL BE ASSIGNED TO THIS COMPLETION UNTIL ALL INTERESTS HAVE BEEN CONS OR A NON-STANDARD UNIT HAS BEEN APPROVED BY THE DIVISION OPERATOR CERTINATION INTIL ALL INTERESTS HAVE BEEN CONS OR A NON-STANDARD UNIT HAS BEEN APPROVED BY THE DIVISION		Pool Name				bool Code			Number	API
Operator Name Operator Name O137 Devon Energy Corporation (Nevada) Surface Location UL or lot No. Section Township Range Lot Idn Feet from the North/South line Feet from the East/West O 33 17 S 27 E 990 South 2410 East Bottom Hole Location If Different From Surface UL or lot No. Section Township Range Lot Idn Feet from the North/South line Feet from the East/West Dedicated Acres Joint or Infill Consolidation Code Order No. 40 Order No. OPERATOR CERTIN 40 NO ALLOWABLE WILL BE ASSIGNED TO THIS COMPLETION UNTIL ALL INTERESTS HAVE BEEN CONS OR A NON-STANDARD UNIT HAS BEEN APPROVED BY THE DIVISION OPERATOR CERTIN // hereby certify the contained Merein is true and best of my browledge and best	Well Number								ode	Property C
Surface Location Surface Location UL or lot No. Section Township Range Lot Idn Feet from the North/South line Feet from the East/West O 33 17 S 27 E 990 South 2410 East Bottom Hole Location If Different From Surface UL or lot No. Section Township Range Lot Idn Feet from the North/South line Feet from the East/West Dedicated Acres Joint or Infill Consolidation Code Order No. -	Elevation	Elevatio	Operator Name						•	
UL or lot No. Section Township Range Lot Idn Feet from the 990 North/South line Feet from the 2410 East/West 0 33 17 S 27 E 990 South 2410 East Bottom Hole Location If Different From Surface UL or lot No. Section Township Range Lot Idn Feet from the North/South line Feet from the East/West Dedicated Acres Joint or Infill Consolidation Code Order No. Order No. Interest of the Division East/West 40 NO ALLOWABLE WILL BE ASSIGNED TO THIS COMPLETION UNTIL ALL INTERESTS HAVE BEEN CONS OR A NON-STANDARD UNIT HAS BEEN APPROVED BY THE DIVISION OPERATOR CERTIN I hereby certify the contained herein is true and best of my knowledge and bell Image: Description of the strue and best of my knowledge and bell Image: Division of the strue and best of my knowledge and bell Signature Candace R. Grail	3515'									6137
O 33 17 S 27 E 990 South 2410 East Bottom Hole Location If Different From Surface UL or lot No. Section Township Range Lot Idn Feet from the North/South line Feet from the East/West Dedicated Acres Joint or Infill Consolidation Code Order No. 0 0 A East/West MO ALLOWABLE WILL BE ASSIGNED TO THIS COMPLETION UNTIL ALL INTERESTS HAVE BEEN CONSOR OPERATOR CERTING Image: Contained Acres Joint or Infill Consolidation Code Order No. OPERATOR CERTING Image: Contained Acres Joint or Infill East/Rest Image: Consolidation Code OPERATOR CERTING Image: Contained Acres Joint or Infill Consolidation Code Order No. OPERATOR CERTING Image: Contained Acres Image: Contained Acres Image: Contained Acres Image: Contained Acres Image: Contained Acres Image: Contained Acres Image: Contained Acres Image: Contained Acres Image: Contacre Image: Contained Acres					··					
Bottom Hole Location If Different From Surface UL or lot No. Section Township Range Lot Idn Feet from the North/South line Feet from the East/West Dedicated Acres Joint or Infill Consolidation Code Order No. Intervention Interve	1			1 .	1	Tot Idu	_	-		
UL or lot No. Section Township Range Lot Idn Feet from the North/South line Feet from the East/West Dedicated Acres Joint or Infill Consolidation Code Order No. 0										
Dedicated Acres Joint or Infill Consolidation Code Order No. 40 NO ALLOWABLE WILL BE ASSIGNED TO THIS COMPLETION UNTIL ALL INTERESTS HAVE BEEN CONS OR A NON-STANDARD UNIT HAS BEEN APPROVED BY THE DIVISION OPERATOR CERTIN I hereby certify the contained herein is true and best of my knowledge and bet Signature Candace R. Grad	line County	he East/West line						Township	Section	UL or lot No.
40 NO ALLOWABLE WILL BE ASSIGNED TO THIS COMPLETION UNTIL ALL INTERESTS HAVE BEEN CONS OR A NON-STANDARD UNIT HAS BEEN APPROVED BY THE DIVISION OPERATOR CERTIN I hereby certify the contained herein is true and best of my knowledge and bet Signature Candace R. Grai			•							
OR A NON-STANDARD UNIT HAS BEEN APPROVED BY THE DIVISION OPERATOR CERTIN I hereby certify the contained herein is true and best of my knowledge and bet Candace R. Signature Candace R. Grai	I	- I		L	der No.	Code Or	nsolidation (r Infill Co	Joint o	
I hereby certify the contained herein is true and best of my knowledge and bet Candace R. Signature Candace R. Grad	SOLIDATED								WABLE W	NO ALLO
Engineering Tech Tule July 1, 1996 Date SURVEYOR CERTIN I hereby certify that the well on this plat was plotted fro actual surveys made by m supervises and that the set correct to the best of m	the information t complete to the lief. Arahum ham h. FICATION bil location shown orm field notes of ne or under my some is true and ny belief.	knowledge and belief. dace R. Graham Name eering Tech. ly 1, 1996 VEYOR CERTIFICATION tat was plotted from field of rveyse made by me or way on, and that the same is t to the best of my belief. - June: 3, 1996 rveyed	I hereby contained Aereis best of my know Signature Candace Printed Nam Engineer. Tile July Date SURVEYO I hereby certify on this plat we actual surveys supervison on correct to the July Date Surveys			2				
3520.8 3508.1' W.O. No. 621 Certificate Nu. Gary L.	Jones 7977	W.O No. 62025	W.O Certificate No	10'	2	877350				


P.O. Box 2088

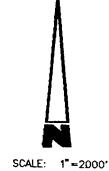
EXHIBIT 2

Form C-102 Revised February 10, 1994 Instruction on back Submit to Appropriate District Office State Lease - 4 Copies Fee Lease - 3 Copies

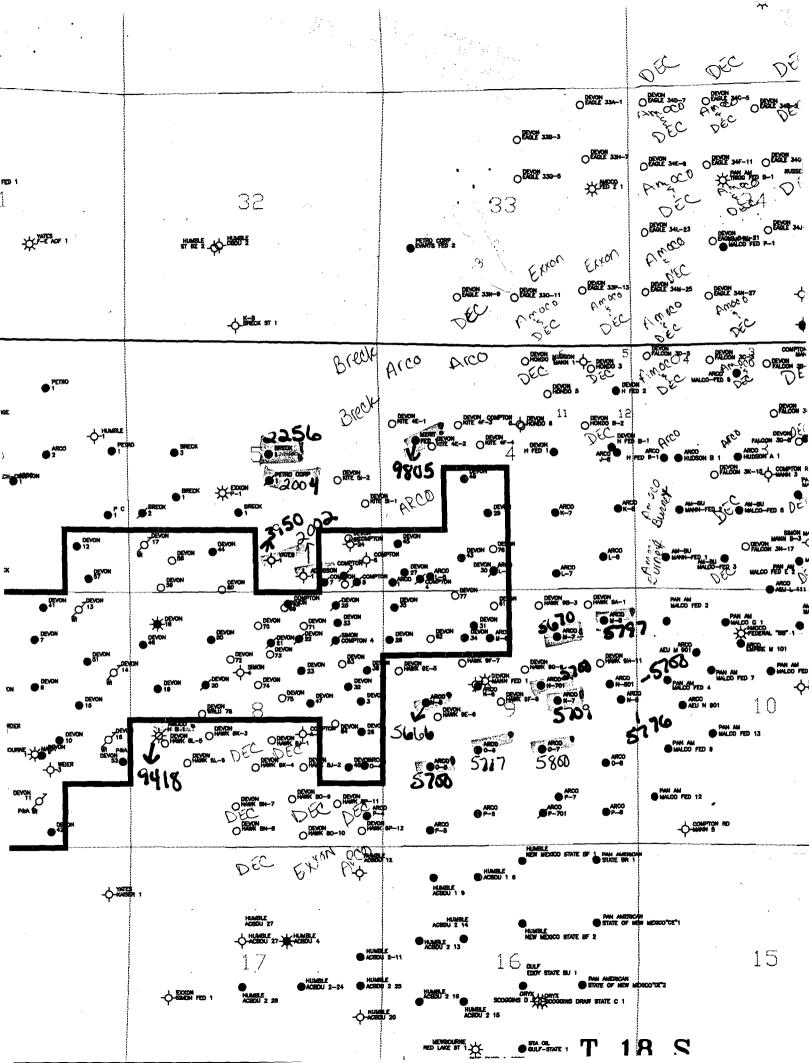








BASIN SURVEYS P.O. BOX 1786-HOBBS, NEW MEXI	2000 [,] 0 CO HEHHH	2000'	4000 Feet
W.O. Number: 6202 Drawn By: S.C. Nichols	Survey Date: 6-06-96	Sheet 1 c	of 1 Sheets





Telephone 405/235-3611

September 11, 1996

Certified Mail No. Z 731 697 815

Arco Permian Post Office Box 1610 Midland, Texas 79702

Attention: Lee Scarborough

RE: Non-Standard Location Approval Proposed 2500' San Andres Test Eagle "33O" Federal #11 990' FSL & 2410' FEL Section O-33-T17S-R27E Eddy County, New Mexico

Gentlemen:

We have applied for a permit to drill the referenced well. This unorthodox location was due to pipeline and topography problems. The proposed well site is in the West Red Lake Area in Eddy County, New Mexico, and offsets your lease hold in Section 4-T18S-R27E.

Eagle "330" Federal #11 Non-Standard Location Approval September 11, 1996 Page Two Arco Permian

Please accept this certified letter as notification. If you have any questions, please contact Ernie Buttross, Jr., at (405) 235-3611, X4509.

Sincerely yours,

DEVON ENERGY CORPORATION (NEVADA)

Diana M. Kup

Diana Keys Engineering Tech.

/dk



Telephone 405/235-3611

September 11, 1996

Certified Mail No. Z 731 697 808

Amoco Production Company Post Office Box 4891 Houston, Texas 77210

RE: Non-Standard Location Approval Proposed 2500' San Andres Test Eagle "33O" Federal #11 990' FSL & 2410' FEL Section O-33-T17S-R27E Eddy County, New Mexico

Gentlemen:

We have applied for a permit to drill the referenced well. This unorthodox location was due to pipeline and topography problems. The proposed well site is in the West Red Lake Area in Eddy County, New Mexico, and offsets your lease hold in Section 33-T17S-R27E.

Amoco Production Company

Eagle "330" Federal #11 Non-Standard Location Approval September 11, 1996 Page Two

Please accept this certified letter as notification. If you have any questions, please contact Ernie Buttross, Jr., at (405) 235-3611, X4509.

Sincerely yours,

DEVON ENERGY CORPORATION (NEVADA)

iana M. Kup

Diana Keys Engineering Tech.

/dk



Telephone 405/235-3611

September 11, 1996

Certified Mail No. Z 731 697 810

Exxon Company, USA Post Office Box 1600 Midland, Texas 79702-1600

RE: Non-Standard Location Approval Proposed 2500' San Andres Test Eagle "33O" Federal #11 990' FSL & 2410' FEL Section O-33-T17S-R27E Eddy County, New Mexico

Gentlemen:

We have applied for a permit to drill the referenced well. This unorthodox location was due to pipeline and topography problems. The proposed well site is in the West Red Lake Area in Eddy County, New Mexico, and offsets your lease hold in Section 33-T17S-R27E.

Exxon Company, USA

Eagle "330" Federal #11 Non-Standard Location Approval September 11, 1996 Page Two

Please accept this certified letter as notification. If you have any questions, please contact Ernie Buttross, Jr., at (405) 235-3611, X4509.

Sincerely yours,

DEVON ENERGY CORPORATION (NEVADA)

ana Kup

Diana Keys Engineering Tech.

/dk



Telephone 405/235-3611

September 11, 1996

Certified Mail No. Z 731 697 817

Breck Operating Corporation Post Office Box 1705 Andrews, Texas 79714

RE: Non-Standard Location Approval Proposed 2500' San Andres Test Eagle "33O" Federal #11 990' FSL & 2410' FEL Section O-33-T17S-R27E Eddy County, New Mexico

Gentlemen:

We have applied for a permit to drill the referenced well. This unorthodox location was due to pipeline and topography problems. The proposed well site is in the West Red Lake Area in Eddy County, New Mexico, and offsets your lease hold in Section 33-T17S-R27E.

Breck Operating Corporation

Eagle "330" Federal #11 Non-Standard Location Approval September 11, 1996 Page Two

Please accept this certified letter as notification. If you have any questions, please contact Ernie Buttross, Jr., at (405) 235-3611, X4509.

Sincerely yours,

DEVON ENERGY CORPORATION (NEVADA)

Diana Kups

Diana Keys Engineering Tech.

/dk

CMD:ONGARD10/24/96 03:20OG6C101C101-APPLICATION FOR PERMIT TO DRILLOGOMES -E					
OGRID Idn : 6137 API Well No: 30 15 29081 APD Status(A/C/P): A Opr Name, Addr: DEVON ENERGY CORP (NEVADA) Aprvl/Cncl Date : 08-01-1 20 N BROADWAY SU 1500 OKLAHOMA CITY,OK 73102	996				
Prop Idn: 19356 EAGLE 33 O FEDERAL Well No: 11					
U/L Sec Township Range Lot Idn North/South East/West					
Surface Locn : 0 33 17S 27E FTG 990 F S FTG 2410 F E OCD U/L : 0 API County : 15					
Work typ(N/E/D/P/A) : N Well typ(O/G/M/I/S/W/C): O Cable/Rotary (C/R) : R Lease typ(F/S/P/N/J/U/I): F Ground Level Elevation : 3515					
State Lease No: Multiple Comp (Y/N) : N Prpsd Depth : 2500 Prpsd Frmtn : SAN ANDRES					
E0009: Enter data to modify record PF01 HELP PF02 PF03 EXIT PF04 GoTo PF05 PF06 CONFIF PF07 PF08 PF09 PRINT PF10 C102 PF11 HISTORY PF12	М				

,