	· · · · · · · · · · · · · · · · · · ·			PTGW	7047
DATE IN 5.22.12 SUSPEN	ISEC - 2 ENGINEER DB	LOGGED IN SZZN	TYPENSL	APP NO. 12143	5
	ABC	OVE THIS LINE FOR DIVISION USE ONLY	-		
	NEW MEXICO OIL CO	DNSERVATION D ring Bureau -	The second s	Roce	y USA 1696
	ADMINISTRATIV				015-39654
	ANDATORY FOR ALL ADMINISTRA	TIVE APPLICATIONS FOR E	CEPTIONS TO DIVIS		GULATIONS
Application Acronym		CESSING AT THE DIVISION	LEVEL IN SANTA FE		6647
[NSL-Non-Sta [DHC-Dow [PC-Pc	ndard Location] [NSP-Non- nhole Commingling] [CTI	3-Lease Commingling Off-Lease Storage] n] [PMX-Pressure [osal] [IPI-Injection] [PLC-Pool/Le [OLM-Off-Lease Aaintenance Exj Pressure Increa	ease Comminglii Measurement] pansion] se]	ngl
_				-	
[1] • • TYPE OF AF [A]	PPLICATION - Check Thos Location - Spacing Unit - NSL NSP		-		175-286
Check	Cone Only for [B] or [C]		\cup		
·[B]	Commingling - Storage - I	Measurement PLC PC [] OLS 🗌 (DLM	
[C]	Injection - Disposal - Pres WFX PMX	sure Increase - Enhanc		PPR	
[D]	Other: Specify	,		ليا لمبيا —	ς. Į
[2] NOTIFICAT [A]	ION REQUIRED TO: - Ch			ot Apply	
[B]	Offset Operators, Lea	seholders or Surface (Owner -		
[C]	Application is One W	/hich Requires Publisł	ed Legal Notice	·	
[D]	Notification and/or C U.S. Bureau of Land Managemer	oncurrent Approval by it - Commissioner of Public Lands	BLM or SLO		•
[E]	For all of the above, I	Proof of Notification o	r Publication is A	Attached, and/or,	
[F]	Waivers are Attached				
	CURATE AND COMPLE ATION INDICATED ABO		REQUIRED T	O PROCESS T	НЕ ТҮРЕ
approval is accurate a	TION: I hereby certify that and complete to the best of m equired information and notif	iy knowledge. I also u	nderstand that n		
Jennifer Duarte	burila	Deratto	Regulatory A	Analyst	5-17-2012
Print or Type Name	Signature (Title		Date

Jennifer	duarte@oxy.com
e-mail Add	ress



OXY USA WTP Limited Partnership A subsidiary of Occidental Petroleum Corporation 5 Greenway Plaza, Suite 110, Houston, Texas 77046 P.O. Box 4294, Houston, Texas 77210-4294 Direct: 713.513.6640 Fax: 713.985.8849 Jennifer_duarte@oxy.com

May 17, 2012

Re: Application for Administrative Approval for Non-Standard Location
<u>Roo 22 State #8</u> 30-015-39654
SL: 408' FNL & 1510' FWL
C, Sec 21, T17S, R28E
Eddy County, New Mexico

Dear Mr. David Brooks:

OXY USA WTP Limited Partnership ("OXY") respectfully request approval under rule 104 (F) of this application for the subject non-standard well location on the Roo 22 State #8. This well encroaches other wells that have the same working interest partners. In the attached documentation, you will find our notifications and the waivers that we have received back. It has been over 21 days since notifications were sent out and we ask that you proceed with approval of the Non-Standard location.

Please review the attached application and its supporting documentation for determination of approval. If you have any questions or should you need any further information, please do not hesitate to contact me.

Thank you in advance for your time.

Very Truly Yours,

OXY USA WTP Limited Partnership

Jennifer Duarte Regulatory Analyst

District I 1635 N. French Dr., Hobbs, NMI 58240 Phone(655) 393-6161 Fax:(575) 393-0720 District II Sill S. Firs St., Artesia, NM 58210 Phone:(575) 746-1285 Fax:(575) 746-9720 District III 1600 Rio Brazos R.d., Arte, NMI 57410 Phone:(505) 334-6170 Fax:(505) 334-6170 District IV 1220 S. St Francis Dr., Sam Fe, NMI 57505 Phone:(505) 476-3470 Fax:(505) 476-3462

Energy, Minerals and Natural Resources Oil Conservation Division 1220 S. St Francis Dr.

State of New Mexico

Form C-161 August 1, 2011 Permit 140414

96210

Santa Fe, NM 87505

05

APPLICATION FOR PERMIT TO DRILL, RE-ENTER, DEEPEN, P	PLUGBACK, O	R ADD A ZONE	•
1. Opportune Views and Address		CD CD Northern	

OXY USA WTP LI	NITED PARTNERSHIP Rat 4304	2. OGRID Number 192463
PO Box 4294 Houston, TX 77210		3. API Number 30-015-39654
4. Property Code	5. Property Name	5. Well No.
309603 ROO 22 STATE		200

	UL - Lot	Section	Township	Range	Lot Idn	Feet From	N/S Line	Feet From	E/W Line	County
	С	22	178	28E	с	408	N	1510	W	EDDY
ľ										

EMPIRE; GLORIETA-YESO

8. Pool Information

Additional Well Information 9, Work Type 10. Well Type 11. Cable Rotary 12. Lesse Type 19. Ground Level Elevation New Well OIL 3545 State 14. Multiple 15. Proposed Depth 15. Spud Date 16. Formation 17. Contractor N 5200 Yeso Formation 12/20/2011 Depth to Ground water Distance forn nearest feah water well Distance to nearest surface water

19. Proposed Casing and Cement Program

Type	Hole Size	Casing Type	Casing Weight/ft	Setting Depth	Sacks of Cement	Estimated TOC
Surf	12.25	9.625	36	400	250	
Prod	8.75	5.5	17	5200	2080	

Casing/Cement Program: Additional Comments

Additional information will be sent with C-144 CLEZ

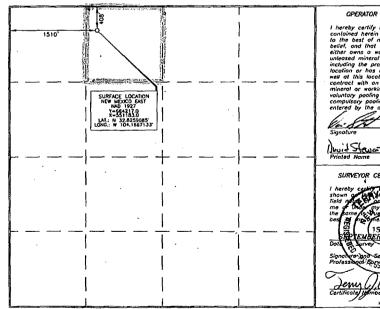
Proposed Blowout Prevention Program			
Type	Working Pressure	Test Pressure	Manufacturer
DoubleRam	3000	3000	

of my knowledge and belief.	ation given above is mue and complete to the beat	OIL CONSERVATION DIVISION		
1 further certify that the drilling pit will be constructed according to NMOCD guidelines a general permit , or an (attached) alternative OCD-approved plan		Approved By: Randy Dade		
Printed Name: Electronically filed by KAREN M SINARD		Title: District Supervisor		
Title:		Approved Date: 11/21/2011	Expiration Date: 11/21/2013	
Email Address: karen_si	nard@oxy.com			
Date: 11/17/2011 Phone: 713-366-5485		Conditions of Approval Attac	hed	

District 1 State of New Mexico Form C-102 1625 N. French Dr., Hobbs, NM 88240 Revised October 12, 2005 Energy, Minerals & Natural Resources Department District Ø -Submit to Appropriate District Office 1301 W. Grand Av NM 88210 OIL CONSERVATION DIVISION State Lease- 4 Copies District II 1000 Rio Brozos Rd., Aztec, NM 87410 1220 South St. Francis Dr. Fee Lease-3 Copies District N Sonta Fe, NM 87505 1220 S. St. Francis Dr., Santa Fe, NM 87505 AMENDED REPORT WELL LOCATION AND ACREAGE DEDICATION PLAT Prod Cock 96210 Empire G API Number Pool Nome Empire Glowieta Yeso 30-05-Property Code Property Nome Well Number 309603 ROO 22 STATE 8 Operator Nome Bryolion OXY USA WIP Limited Partnership 3544.9' 192463 Surface Location East/West line LAL or lot no. Section Township Ronge North/South fine Feel from the County 17 SOUTH 28 EAST, N.M.P.M. WEST С 22 408' NORTH 1510' EDDY Bottom Hole Location If Different From Surface Range [Lot Val Feet from the [North/South line] Feet from the East/West fine UL or lot no. Section Township County

Dedicated Acres Joint or Infat Consolidation Code Order No. 40 ù

No allowable will be assigned to this completion until all interests have been consolidated or a non-standard unit has been approved by the division.



OPERATOR CERTIFICATION

I hereby certify that the information contained herein is true and complete to the best of my knowledge and besief, and that this organization either owns o working interest or unleased mineral interest in the lond including the proposed bollow hole with a state of the proposed bollow the best of this constraint of such a contract with an awner of such a mineral or working interest, or to a voluntary pooling agreement or a ling agreement or a order hereinfore 10/14/11

Nevid Stewart-Ray. Howiss

SURVEYOR CERTIFICATION

de by d ihni 1507 10/4/2011

15079 WO 110928WL- @ (KA)

Permit Comments

Operator: OXY USA WTP LIMITED PARTNERSHIP, 192463 Well: ROO 22 STATE #008 API: 30-015-39654

Created By	Comment	Comment Date
	Land s/S	11/21/2011

 Permit Conditions of Approval

 Operator: OXY USA WTP LIMITED PARTNERSHIP , 192463

 Well:
 ROO 22 STATE #008

 API:
 30-015-39654

OCD Reviewer	Condition
CSHAPARD	Will require administrative order for non-standard location
CSHAPARD	Once the well is spud, to prevent ground water contamination through whole or partial conduits from the surface, the operator shall drill without interruption through the fresh water zone or zones and shall immediately set in cement the water protection string

Barnett, Colin D

From: Sent: To:

Subject:

Barnett, Colin D Friday, April 13, 2012 3:50 PM Larry Wyont; Ricky Haikin; bobmunn@xcane.com; davidjandrews@sbcglobal.net; Sheila Shipp; Sean Johnson; Scarborough, Lee; sueanncraddock; Larry Risley Roo State 22 #8 NSL



Scanned from a Xerox multifunc...

Ladies and Gentlemen,

Good afternoon. We've recently learned that one of our Roo wells require a NSL approval. In order to speed up this approval process would you please execute the attached at your earliest convenience and return to my attention?

1

Thank you.

Colin D. Barnett, RPL Landman Occidental Permian Ltd. Direct: 713.350.4933 Mobile: 713.501.7982 Fax: 713.985.8849 Colin Barnett@Oxy.com



5 Greenway Plaza, Suite 110, Houston, Texas 77046 P.O. Box 4294, Houston, Texas 77210-4294 Direct: 713.350.4933 Fax: 713.985.8849 Colin_barnett@oxy.com

April 13, 2012

Re: NSL Waiver <u>Roo 22 State #8</u> <u>SL</u>: 408' FNL & 1510' FWL Section 22: NENW Township 17 South, Range 28 East Eddy County, New Mexico

Dear Partners:

It has come to the attention of OXY USA Inc. ("OXY") that the referenced well is at a non-standard location, encroaching upon the NWNW of Section 22, Township 17 South, Range 28 East. OXY will be filing applications with the New Mexico Oil Conservation Division for approval of the non-standard location and therefore, OXY hereby respectfully requests that any objection to the NSL for the well be waived.

Please evidence your waiver by executing below returning one (1) copy of this letter to me at your earliest convenience.

Your favorable consideration and prompt reply will be appreciated.

Very Truly Yours,

OXY USA Inc.

Colin D. Barnett Landman

_____, hereby waives any protest or objection to the non-standard location of the Roo 22 State #8.

By:		
Name:		
Its:		

Date: ____

April 13, 2012 Roo State #8 NSL Waiver Page 2 of 2

WORKING INTEREST PARTNERS

McCombs Energy LLC 5599 San Felipe, Ste. 1200 Houston, Texas 77056

Voyager Gas Corporation C/o CCEC Operating Co Agent 6630 Cypresswood Dr. #200 Spring, Texas 77379

Andrews Oil LP C/o DJA LLC General Partner Suite 300-A 1015 Bee Cave Woods Drive Austin, Texas 78746

COG Operating LLC
 550 W. Texas Ave, Suite 100
 Midland, Texas 79701
 Attention: Lisa Eggemeyer

ZPZ Delaware I LLC 303 Veterans Airpark Lane, Suite 3000 Midland, Texas 79705 (432) 818-1000 (432) 818-1190 Fax

Chisos, Ltd. 670 Dona Ana Rd SW Deming, NM 88030

Cross Border Resources, Inc. 22610 US Hwy 281 North, Suite 218 San Antonio, Texas 78258



5 Greenway Plaza, Suite 110, Houston, Texas 77046 P.O. Box 4294, Houston, Texas 77210-4294 Direct: 713.350.4933 Fax: 713.985.8849 Colin_barnett@oxy.com

April 13, 2012

OXY USA Inc.

A subsidiary of Occari

Re: NSL Waiver <u>Roo 22 State #8</u> <u>SL</u>: 408' FNL & 1510' FWL Section 22: NENW Township 17 South, Range 28 East Eddy County, New Mexico

ntal Petrolaum Com

Dear Partners:

It has come to the attention of OXY USA Inc. ("OXY") that the referenced well is at a non-standard location, encroaching upon the NWNW of Section 22, Township 17 South, Range 28 East. OXY will be filing applications with the New Mexico Oil Conservation Division for approval of the non-standard location and therefore, OXY hereby respectfully requests that any objection to the NSL for the well be waived.

Please evidence your waiver by executing below returning one (1) copy of this letter to me at your earliest convenience.

Your favorable consideration and prompt reply will be appreciated.

Very Truly Yours,

OXY USA Inc.

Colin D. Barnett Landman

<u>CCC</u> <u>Derocting</u> <u>LC</u>, hereby waives any protest or objection to the non-standard

location of the Roo 22 State #8

Date: 5-8-12 By: COG Opera Name: (P) NEN MERI'LO Its: Acon d



OXY USA Inc. A subsidiary of Occidental Petroleum Corporato 5 Greenway Plaza, Suite 110, Houston, Texas 77046 P.O. Box 4294, Houston, Texas 77210-4294 Direct: 713.350.4933 Fax: 713.985.8849 Colin_barnett@oxy.com

April 13, 2012

Re: NSL Waiver <u>Roo 22 State #8</u> <u>SL</u>: 408' FNL & 1510' FWL Section 22: NENW Township 17 South, Range 28 East Eddy County, New Mexico

Dear Partners:

It has come to the attention of OXY USA Inc. ("OXY") that the referenced well is at a non-standard location, encroaching upon the NWNW of Section 22, Township 17 South, Range 28 East. OXY will be filing applications with the New Mexico Oil Conservation Division for approval of the non-standard location and therefore, OXY hereby respectfully requests that any objection to the NSL for the well be waived.

Please evidence your waiver by executing below returning one (1) copy of this letter to me at your earliest convenience.

Date:

Your favorable consideration and prompt reply will be appreciated.

Very Truly Yours,

OXY USA Inc.

Colin D. Barnett

Landman

MCCOMBS ENERGY LARRY WYONT VICE PRESIDENT

location of the Roo 22 State #8.

By: Name Its:

MCCOMBS ENERGY LARRY WYONT VICE PRESIDENT , hereby waives any protest or objection to the non-standard

4-13-12



Re:

OXY USA Inc. A subsidiary of Occidential Potroleum Corporat 5 Greenway Piaza, Suite 110, Houston, Texas 77046 P.O. Box 4294, Houston, Texas 77210-4294 Direct: 713.350.4933 Fax: 713.985.8849 Colin_barnett@oxy.com

April 13, 2012

NSL Waiver <u>Roo 22 State #8</u> <u>SL</u>: 408' FNL & 1510' FWL Section 22: NENW Township 17 South, Range 28 East Eddy County, New Mexico

Dear Partners:

It has come to the attention of OXY USA Inc. ("OXY") that the referenced well is at a non-standard location, encroaching upon the NWNW of Section 22, Township 17 South, Range 28 East. OXY will be filing applications with the New Mexico Oil Conservation Division for approval of the non-standard location and therefore, OXY hereby respectfully requests that any objection to the NSL for the well be waived.

Please evidence your waiver by executing below returning one (1) copy of this letter to me at your earliest convenience.

Your favorable consideration and prompt reply will be appreciated.

Very Truly Yours,

OXY USA Inc.

Colin D. Barnett Landman

location of the Roo 22 State #8.

<u>LAR LORADLA TON</u>, hereby waives any protest or objection to the non-standard Roo 22 State #8.

By: ALL Name: _ Its:

ADAN Date: 16, 2012



OXY USA Inc. A subsetiary of Occidental Petr 5 Greenway Plaza, Suite 110, Houston, Texas 77046 P.O. Box 4294, Houston, Texas 77210-4294 Direct: 713.350.4933 Fax: 713.985.8849 Colin barnett@oxy.com

April 13, 2012

NSL Waiver Re: **Roo 22 State #8** SL: 408' FNL & 1510' FWL Section 22: NENW Township 17 South, Range 28 East Eddy County, New Mexico

Apache Corp. APR 1 6 2012

Permian Land Dept.

Dear Partners:

It has come to the attention of OXY USA Inc. ("OXY") that the referenced well is at a non-standard location, encroaching upon the NWNW of Section 22, Township 17 South, Range 28 East. OXY will be filing applications with the New Mexico Oil Conservation Division for approval of the non-standard location and therefore, OXY hereby respectfully requests that any objection to the NSL for the well be waived.

Please evidence your waiver by executing below returning one (1) copy of this letter to me at your earliest convenience.

Your favorable consideration and prompt reply will be appreciated.

Very Truly Yours,

OXY USA Inc.

Colin D. Barnett Landman

ZPZ Dellering

hereby waives any protest or objection to the non-standard

location of the Roo 2 By: Timofl Name: Its: Attorney-

9/12 Date:



5 Greenway Plaza, Sulte 110, Houston, Texas 77046 P.O. Box 4294, Houston, Texas 77210-4294 Direct: 713.350.4933 Fax: 713.985.8849 Colin_barnett@oxy.com

April 13, 2012

Re: NSL Waiver <u>Roo 22 State #8</u> <u>SL</u>: 408' FNL & 1510' FWL Section 22: NENW Township 17 South, Range 28 East Eddy County, New Mexico

Dear Partners:

It has come to the attention of OXY USA Inc. ("OXY") that the referenced well is at a non-standard location, encroaching upon the NWNW of Section 22, Township 17 South, Range 28 East. OXY will be filing applications with the New Mexico Oil Conservation Division for approval of the non-standard location and therefore, OXY hereby respectfully requests that any objection to the NSL for the well be waived.

Please evidence your waiver by executing below returning one (1) copy of this letter to me at your earliest convenience.

Your favorable consideration and prompt reply will be appreciated.

Very Truly Yours,

OXY USA Inc.

Colin D. Barnett Landman

<u>Cross Border Resources</u>, hereby waives any protest or objection to the non-standard location of the Roo 22 State #8.

Name: Its: Pre

4/16/2012 Date:



OXY USA Inc. A subudiary of Occidental Petroleum Composition

5 Greenway Plaza, Suite 110, Houston, Texas 77046 P.O. Box 4294, Housion, Texas 77210-4294 Direct: 713.350.4933 Fax: 713.985.8849 Colin barnett@oxy.com

April 13, 2012

NSL Waiver Re:

> Roo 22 State #8 SL: 408' FNL & 1510' FWL Section 22: NENW Township 17 South, Range 28 East Eddy County, New Mexico

Dear Partners:

It has come to the attention of OXY USA Inc. ("OXY") that the referenced well is at a non-standard location, encroaching upon the NWNW of Section 22, Township 17 South, Range 28 East. OXY will be filing applications with the New Mexico Oil Conservation Division for approval of the non-standard location and therefore, OXY hereby respectfully requests that any objection to the NSL for the well be waived.

Please evidence your waiver by executing below returning one (1) copy of this letter to me at your earliest convenience.

Your favorable consideration and prompt reply will be appreciated.

Very Truly Yours,

OXY USA Inc.

Colin D. Barnett Landman

Its:

hereby waives any protest or objection to the non-standard

location of the Roo 22 State #8.

President

04/23/24/2 By: Name: Sue Ann Craddock

Brooks, David K., EMNRD

From: Sent: To: Subject: Brooks, David K., EMNRD Wednesday, May 30, 2012 3:32 PM 'Jennifer_duarte@oxy.com' ROO 22 State #8 - NSL application

Dear Ms. Duarte

I need to call your attention to certain issues with respect the referenced application.

First, the 20-day notification period for NSL applications begins from the date OCD receives the application. See Rule 19.15.13.D NMAC.

Second, the form of the notices you have sent, as evidenced by the letters attached to your application, does not comply with the requirements of 19.15.15.13.D NMAC, because it does not contain the required admonition that the application may be granted if no protest is received by OCD within the 20-day period. This defect does not affect the validity of the waivers you have attached. However, it seems there is one party on your notice list for whom you have not furnished a waiver – Andrews Oil LP. If notice to this party is necessary, you will need to send a new notice containing the required admonition, and the 20-day period will begin to run from the date that notice is sent.

Finally, I am not sure you have noticed all of the requisite parties. Notice is required to the Division-designated operators of the offsetting spacing units toward which the proposed location encroaches, or, if there is no Division-designated operator, or the Applicant is the operator, to working interest owners. In this case, the units which the proposed location encroaches include, in addition to Unit D of Section 22, Unit M of Section 17. This encroachment occurs because the proposed location is closer (447 feed by my calculation) to the common corner that would be the closest possible standard location in Unit D of Section 22 (that would be 467 feet based on 330-foot set-backs from each line). Division files show no wells completed in the Yeso in Unit M of Section 17, and you do not indicate if you have considered ownership of this unit in compiling your notice list. If not, notice to the working interest owners in the Yeso in Unit M of Section 17 will be required.

We will await receiving your response before proceeding with consideration of this application.

Sincerely

David K. Brooks Legal Examiner

Brooks, David K., EMNRD

From: Sent: To: Subject: Attachments: Jennifer_Duarte@oxy.com Tuesday, June 05, 2012 9:15 AM Brooks, David K., EMNRD RE: Piglet 21 State #1; NSL Application Piglet#1 NSL.pdf; Piglet#4 NSL.pdf; Roo #8 NSL.pdf

Mr. Brooks,

We have redone the notices on the Piglet #1, #4 & Roo #8 and a copy of the notices are attached along with proof of mailing. We are having to do some research on the Piglet #6 and will send you that information as soon as we can. In the mean time, can we proceed with the 3 that are attached? Please let me know if there is anything else that is needed for you to proceed with the approval process. Thank you very much!

Thank you, Jennifer Duarte

Regulatory Analyst Occidental Permian Ltd. / Oxy USA WTP LP / Oxy USA Inc. Phone: 713/513-6640, Fax: 713/985-8781

From: Brooks, David K., EMNRD [mailto:david.brooks@state.nm.us]
Sent: Thursday, May 31, 2012 10:06 AM
To: Duarte, Jennifer A
Subject: Piglet 21 State #1; NSL Application

Dear Ms. Duarte

This is a CORRECTION to my email regarding this well sent late yesterday.

Apparently it was too late in the afternoon for me. In addition to misspelling "Piglet", I erroneously stated that the proposed location encroaches diagonally toward Unit P of Section 22. Of course, it actually encroaches toward Unit M of Section 22.

Sincerely

David K. Brooks



5 Greenway Plaza, Suite 110, Houston, Texas 77046 P.O. Box 4294, Houston, Texas 77210-4294 Direct: 713:513.6680 Fax: 713.985.4927 Tiffany_Pollock@oxy.com

May 31, 2012

Re: Non-Standard Location Waiver <u>Roo 22 State #8</u> <u>SL</u>: 408' FNL & 1510' FWL Section 22: NENW Township 17 South, Range 28 East Eddy County, New Mexico

Dear Partners:

The referenced well is at a non-standard location, encroaching upon the SWSW of Section 15, Township 17 South, Range 28 East. The standard diagonal set back is 467', and the proposed location is 447' to the common corner. OXY will be filing applications with the New Mexico Oil Conservation Division for approval of the non-standard location ("NSL") and therefore, OXY hereby respectfully requests that any objection to the NSL for the well be waived.

Please evidence your waiver by executing below returning one (1) copy of this letter to me at your earliest convenience. Objections should be filed, in writing, with the Oil Conservation Division within 20 days from the date the division receives the application.

Your favorable consideration and prompt reply will be appreciated.

Very Truly Yours,

OXY USA Inc.

Tiffany C. Pollock, CPL Landman

_____, hereby waives any protest or objection to the non-standard location of the Roo 22 State #8.

Ву:	
Name:	
Its:	

Date:

May 31, 2012 Roo State #8 NSL Waiver Page 2 of 2

WORKING INTEREST PARTNERS

COG OPERATING LLC SUITE 1300 550 WEST TEXAS AVENUE MIDLAND TX 79701

ST CLAIR PAYTON YATES ESTATE 105 SOUTH 4TH STREET ARTESIA NM 88211- 0344

WARREN RESOURCES INC SUITE 400 123 WEST FIRST ST CASPER WY 82601

ESTELLE H YATES 105 SOUTH 4TH STREET ARTESIA NM 88210- 0000

YATES PETROLEUM CORP 105 SOUTH 4TH STREET ARTESIA NM 88210- 2118

CHI ENERGY INC P O BOX 1799 MIDLAND TX 79702- 0000

HARVEY E YATES COMPANY P O BOX 1933 ROSWELL NM 88202- 1933

TRUST Q U/W/O PEGGY A YATES A. YATES DECEASED P O BOX 900 ARTESIA NM 88211- 0900

MYCO INDUSTRIES INC P O BOX 840 ARTESIA NM 88211-0840

YATES INDUSTRIES LLC P O BOX 1091 ARTESIA NM 88211 RICHARD YATES 105 SOUTH 4TH STREET ARTESIA NM 88210

GARY GREEN SUITE 500 508 W. WALL MIDLAND TX 79701- 0000

PEYTON YATES 105 SOUTH 4TH STREET ARTESIA NM 88210

YATES ENERGY CORPORATION P O BOX 2323 ROSWELL NM 88201

MULBERRY PARTNERS II LLP P O BOX 1290 ARTESIA NM 88211- 0290

MARK D WILSON C/O RIO PECOS CORP 4501 GREEN TREE BLVD MIDLAND TX 79707

JOEL M CARSON P O BOX 1720 ARTESIA NM 88211- 1720

LOS CHICOS P O BOX 900 ARTESIA NM 88211- 0900

JALAPENO CORPORATION P O BOX 1608 ALBUQUERQUE NM 87103- 1608

> SHARBRO ENERGY LLC 423 W MAIN STREET ARTESIA NM 88210

MCCOMBS ENERGY LTD 5599 SAN FELIPE, SUITE 1200 HOUSTON TX 77056

MURCHISON OIL & GAS INC 1100 MIRA VISTA ROAD PLANO TX 75093

WEED OIL & GAS COMPANY LC 105 SOUTH 4TH STREET ARTESIA NM 88210

MEC PETROLEUM CORP P O BOX 11265 MIDLAND TX 79702- 0000

BALK OIL CO INC P O BOX 5782 MIDLAND TX 79704- 0000

POCAHONTAS OIL CO P O BOX 60476 MIDLAND TX 79711

ABO PETROLEUM CORP P O BOX 900 ARTESIA NM 88211- 0900

JOHN A YATES P O BOX 900 ARTESIA NM 88211

LOSEE INVESTMENTS LLC ANN LOSEE 10919 FAROLA NORTHWEST ALBUQUERQUE NM 87114



5 Greenway Plaza, Suite 110, Houston, Texas 77046 P.O. Box 4294, Houston, Texas 77210-4294 Direct: 713.513.6680 Fax: 713.985.4927 Tiffany_Pollock@oxy.com

May 31, 2012

Re: Non-Standard Location Waiver <u>Roo 22 State #8</u> <u>SL</u>: 408' FNL & 1510' FWL Section 22: NENW Township 17 South, Range 28 East Eddy County, New Mexico

Dear Partners:

The referenced well is at a non-standard location, encroaching upon the NWNW of Section 22, Township 17 South, Range 28 East. OXY will be filing applications with the New Mexico Oil Conservation Division for approval of the non-standard location ("NSL") and therefore, OXY hereby respectfully requests that any objection to the NSL for the well be waived.

2019 A. 400.0

Please evidence your waiver by executing below returning one (1) copy of this letter to me at your earliest convenience. Objections should be filed, in writing, with the Oil Conservation Division within 20 days from the date the division receives the application.

Your favorable consideration and prompt reply will be appreciated.

Very Truly Yours,

OXY USA Inc.

Tiffany C. Pollock, CPL Landman

_____, hereby waives any protest or objection to the non-standard location of the Roo 22 State #8.

Date:

By:	
Name:	· · · · · · · · · · · · · · · · · · ·
Its:	· · · · · · · · · · · · · · · · · · ·

May 31, 2012 Roo State #8 NSL Waiver Page 2 of 2

WORKING INTEREST PARTNERS

McCombs Energy LLC 5599 San Felipe, Ste. 1200 Houston, Texas 77056

Voyager Gas Corporation C/o CCEC Operating Co Agent 6630 Cypresswood Dr. #200 Spring, Texas 77379

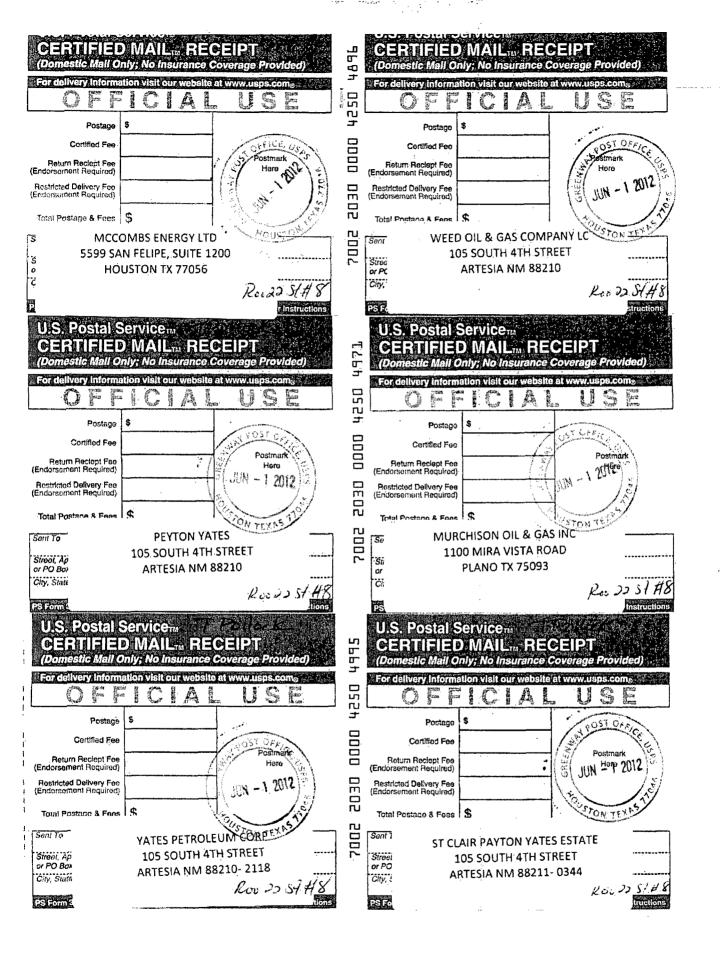
Andrews Oil LP C/o DJA LLC General Partner Suite 300-A 1015 Bee Cave Woods Drive Austin, Texas 78746

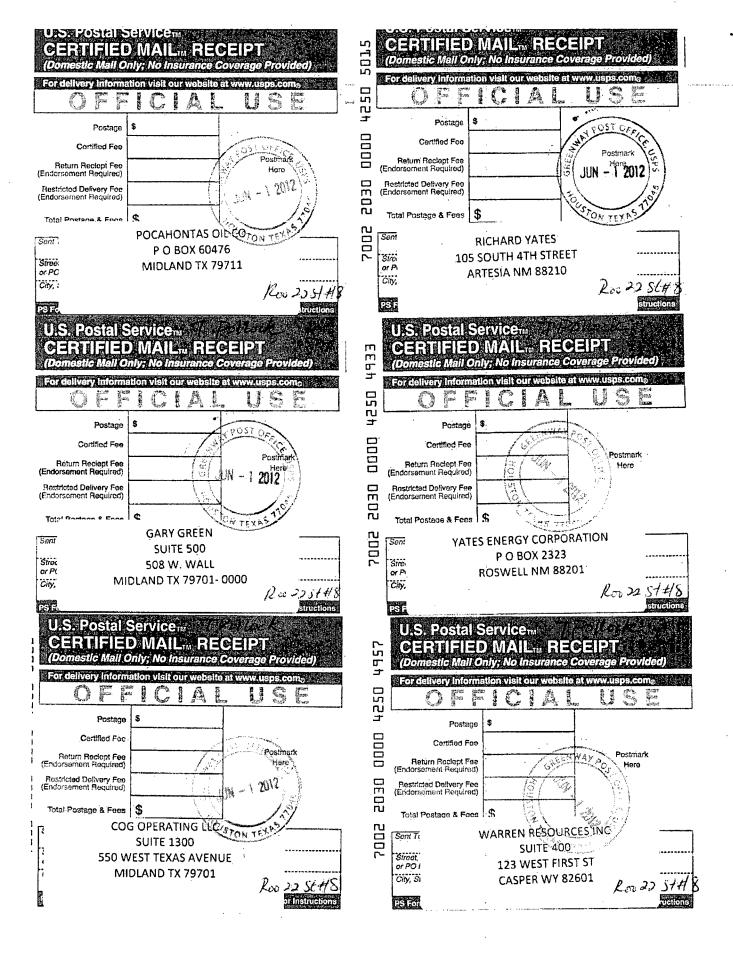
COG Operating LLC 550 W. Texas Ave, Suite 100 Midland, Texas 79701 Attention: Lisa Eggemeyer

ZPZ Delaware I LLC 303 Veterans Airpark Lane, Suite 3000 Midland, Texas 79705 (432) 818-1000 (432) 818-1190 Fax

Chisos, Ltd. 670 Dona Ana Rd SW Deming, NM 88030

Cross Border Resources, Inc. 22610 US Hwy 281 North, Suite 218 San Antonio, Texas 78258





• • •

