1R - 2552

REPORTS

8-6-12

RICE Operating Company

112 West Taylor · Hobbs, New Mexico 88240 Phone: (575) 393-9174 · Fax: (575) 397-1471

2012 AUG 1 0 P 12: 43

RECEIVED OCD

CERTIFIED MAIL RETURN RECEIPT NO. 7007 2560 0000 4569 9552

August 6th, 2012

Mr. Edward Hansen

New Mexico Energy, Minerals, & Natural Resources Oil Conservation Division, Environmental Bureau 1220 S. St. Francis Drive Santa Fe, New Mexico 87505

RE: Corrective Action to Groundwater Report and Termination Request Rice Operating Company – EME SWD System EME K-6 leak (1RP-2552): UL/K sec. 6 T20S R37E

Mr. Hansen:

RICE Operating Company (ROC) is the service provider (agent) for the EME SWD System and has no ownership of any portion of the pipeline, well, or facility. The system is owned by a consortium of oil producers, System Parties, who provide all operating capital on a percentage ownership/usage basis.

The site is located approximately 2 miles southwest of Monument, New Mexico at UL/K sec. 6 T20S R37E as shown on the Site Location Map (Figure 1). Groundwater in the area is located at a depth of approximately 34 ft bgs.

Background and Previous Work

On June 7th, 2010, ROC discovered a leak from the EME K-6 junction box. The leaking valve connection was repaired and NMOCD and BLM were notified of the leak by ROC (Appendix A). The standing fluid was removed from the site by vacuum truck, and the wet soil was scraped and properly disposed of at an NMOCD approved facility. On July 1^{st} , 2010 and August $18^{th} - 20^{th}$, 2010, fourteen soil bores were installed at the site. The soil bores were installed by GeoProbe and ROC personnel field tested the soil at regular intervals. Representative samples from each bore were taken to a commercial laboratory for analysis to confirm field data numbers. Chloride concentrations were elevated in each bore drilled within the leak area but decreased with depth to concentrations similar to background. Background concentrations were determined by advancing three bores outside the leak area.

ROC received verbal approval from the NMOCD – District 1 office and notified BLM of the path forward via email on November 29th, 2011. BLM approved the proposed path forward on November 30th, 2010. The path forward included the installation of a 20-mil

reinforced liner and contouring the site to the surrounding area through folding over of the surrounding dunes. Starting on December 6th, 2010, the site was excavated to approximately 4.5 ft bgs to install a 20-mil reinforced liner throughout the leak area. The excavated soil (576 yards) was disposed of at an NMOCD approved facility. Approximately 216 yards of clean sand was imported to the site to lay a 6 inch pad both above and below the liner to prevent the liner from puncturing. Once the liner was padded, the surrounding sand dunes were scraped of their top four inches and stockpiled to use as a nutritive layer after the site was backfilled. The remainder of the sand dunes was then pushed into the excavation as backfill. An additional 156 yards of clean, imported sand was used to complete the backfill. 36 yards of clean, imported sand was mixed with soil amendments and then blended with the stockpiled nutritive layer from the sand dunes. This was spread over the site to contour it to the surrounding area, and the site was seeded with a native vegetative mix. Silt net fencing was positioned around the site to maintain seed placement.

On December 15th, 2011, ROC submitted an Update Report and Corrective Action to Groundwater to NMOCD which was approved on March 13th, 2012. As part of the report, ROC proposed to remove chloride impacted groundwater from the existing recovery system located at EME K-6. Removed groundwater would be utilized for pipeline and well maintenance. Our estimate conservatively reflected the net impact to groundwater at the site resulting from the leak. It did not take into account other sources or regional groundwater conditions that may exist up gradient from the site. The total chloride mass determined for the site was 2,406 kg and necessitated approximately 1,389 barrels removed from the aquifer to remove this mass.

Corrective Action to Groundwater Report

Groundwater recovery began at the EME K-6 on April 2nd, 2012 and was completed on July 13th, 2012. During the recovery process, a total of 1,436 barrels of groundwater was extracted from the aquifer. Given that the RW-1 at EME K-6 had a chloride concentration of 11,000 mg/L (Appendix B), the 1,436 barrels equates to 2,511 kg of chlorides extracted from the aquifer.

ROC has completed the corrective actions as approved by NMOCD by removing the 2,406 kg of chlorides the site contributed to groundwater. Therefore, ROC requests 'remediation termination' status of the regulatory file. The final C-141 is located in Appendix C.

ROC appreciates the opportunity to work with you on this project. Please call me at (575 393-9174 if you have any questions or wish to discuss the site.

Sincerely,


۶ til. Con

Hack Conder Environmental Manager Rice Operating Company (575) 631-6432

Copy: Geoffrey Leking

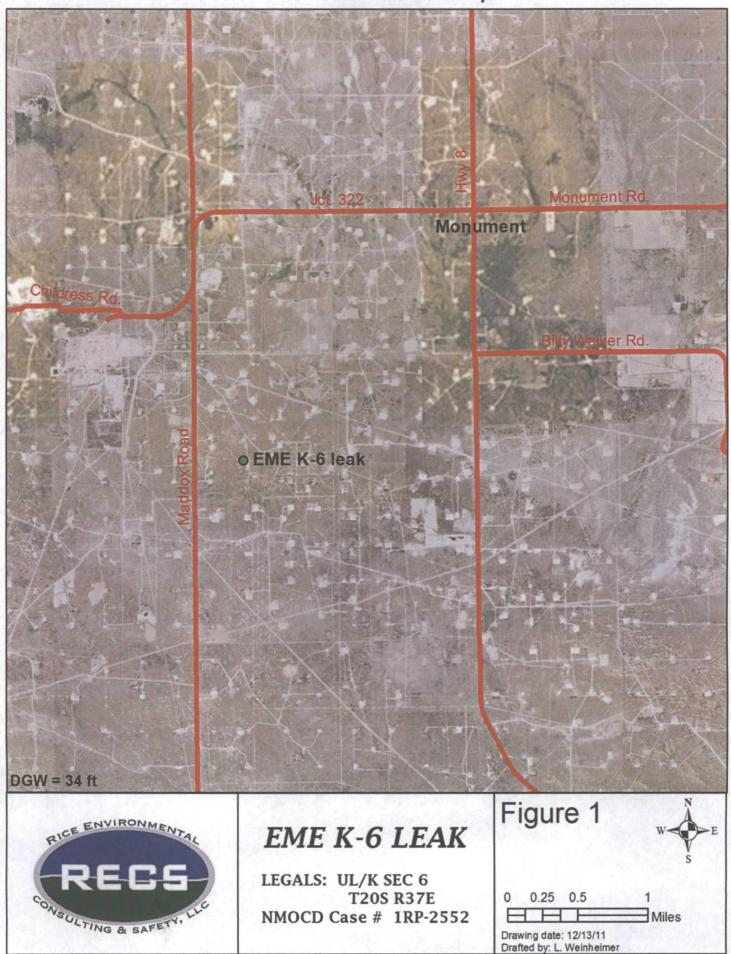
Attachments:


Figure 1 – Site Location Map Appendix A – Initial C-141 Appendix B – EME K-6 RW-1 Lab Appendix C – Final C-141



Figures

Site Location Map





Appendix A Initial C-141

.

÷


State of New Mexico Energy Minerals and Natural Resources

> Oil Conservation Division 1220 South St. Francis Dr. Santa Fe, NM 87505

Form C-141 RECEIVED Revised October 10, 2003 Submit 2 Copies to appropriate JUN U & LUUDistrict Office in accordance with Rule 116 on back Side of form

HOBBSUUD

Release Notification and Corrective Action								
· · · · · · · · · · · · · · · · · · ·	OPERATOR 🛛	Initial Report 🔲 Final Report						
Name of Company RICE Operating Company	Contact Hack Conder	· · · · · -						
Address 122 W. Taylor St., Hobbs, NM 88240	Telephone No. (575) 393-9174	- Country and						
Facility Name K-6	Facility Type Salt Water Gathering	g System						
Surface Owner: BLM Mineral Owner		ease No. PI Number 30-025-12800						
LOCATIO	N OF RELEASE	21 Number 30-023-12800						
Unit Letter Section Township Range Feet from the North K 6 20S 37E Feet from the North	h/South Line Feet from the East/West	Line County LEA						
Latitude: 32°35'939'' L	ongitude: 103°17'585'' (NAD 83)	WTR 30'						
NATURI NATURI	E OF RELEASE							
Type of Release: PRODUCED WATER		olume Recovered: 600						
Source of Release: Junction Box	Date and Hour of Occurrence Da 6/7/2010	te and Hour of Discovery 6/7/2010 8:55 AM						
Was Immediate Notice Given?	If YES, To Whom? Message left with Larry Johnson, NM	10CD						
By Whom? Hack Conder	Date and Hour 6/7/2010							
Was a Watercourse Reached?	If YES, Volume Impacting the Watercon	urse.						
If a Watercourse was Impacted, Describe Fully.*								
Describe Cause of Problem and Remedial Action Taken.*								
A valve connection failure in the K-6 junction caused the box to fill properly dispose of the released water. The connection was perman		tched immediately to remove and						
Describe Area Affected and Cleanup Action Taken.*								
8,100 sq ft of pasture was affected. Wet soil is being scrapped and h	auled to an NMOCD approved facility							
I hereby certify that the information given above is true and complete to	the best of my knowledge and understand th	at pursuant to NMOCD rules and						
regulations all operators are required to report and/or file certain release public health or the environment. The acceptance of a C-141 report by	notifications and perform corrective actions he NMOCD marked as "Final Report" does	for releases which may endanger not relieve the operator of liability						
should their operations have failed to adequately investigate and remedi	te contamination that pose a threat to ground	d water, surface water, human health						
or the environment. In addition, NMOCD acceptance of a C-141 report federal, state, or local laws and/or regulations.	does not relieve the operator of responsibilit	y for compliance with any other						
	OIL CONSERVAT	TON DIVISION						
Signature: Old lan		hutor						
organization of the second sec	· · · · · · · · · · · · · · · · · · ·	• ~ •						
Printed Name: Hack Conder	Approved by District ENERGY RUNMENT	AL ENGINEER						
Title: Environmental Manager	له الحادة (Approval Date: معرف الحادة الح	ration Date: 8.9. (D						
E-mail Address: hconder@riceswd.com	Conditions of Approval:	Attached						
Date: 6/7/2010 Phone: (575) 393-9174	SUBMITFINAL CILI W/DOS	By RP. 10.6.2552						
* Attach Additional Sheets If Necessary	-							



Appendix B EME K-6 RW-1 Lab



June 26, 2012

Hack Conder Rice Operating Company 112 W. Taylor Hobbs, NM 88240

RE: EME K-6

Enclosed are the results of analyses for samples received by the laboratory on 06/21/12 15:45.

Cardinal Laboratories is accredited through Texas NELAP under certificate number T104704398-11-3. Accreditation applies to drinking water, non-potable water and solid and chemical materials. All accredited analytes are denoted by an asterisk (*). For a complete list of accredited analytes and matrices visit the TCEQ website at www.tceq.texas.gov/field/qa/lab accredited analytes and matrices visit the TCEQ website at www.tceq.texas.gov/field/qa/lab accredited certif.html.

Cardinal Laboratories is accreditated through the State of Colorado Department of Public Health and Environment for:

Method EPA 552.2	Haloacetic Acids (HAA-5)
Method EPA 524.2	Total Trihalomethanes (TTHM)
Method EPA 524.4	Regulated VOCs (V1, V2, V3)

Accreditation applies to public drinking water matrices.

This report meets NELAP requirements and is made up of a cover page, analytical results, and a copy of the original chain-of-custody. If you have any questions concerning this report, please feel free to contact me.

Sincerely,

Celez D. Keine

Celey D. Keene Lab Director/Quality Manager



Analytical Results For:

Rice Operating Company Hack Conder 112 W. Taylor Hobbs NM, 88240 Fax To: (575) 397-1471

Received:	06/21/2012	Sampling Date:	06/21/2012
Reported:	06/26/2012	Sampling Type:	Water
Project Name:	EME K-6	Sampling Condition:	** (See Notes)
Project Number:	NNONE GIVEN	Sample Received By:	Jodi Henson
Project Location:	EME K-6		

Sample ID: RW-1 (H201412-01)

Chloride, SM4500CI-B	I-B mg/L		Analyze	d By: AP					
Analyte	Result	Reporting Limit	Analyzed	Method Blank	BS	% Recovery	True Value QC	RPD	Qualifier
Chloride*	11000	4.00	06/26/2012	ND	100	100	100	11.3	

Cardinal Laboratories

*=Accredited Analyte

PLASE Liability and Damages. Cardinal's liability and client's exclusive remedy for any claim arising, whether based in contract or tort, shall be limited to the amount paid by client for analyses. All claims, including those for negligence and any other cause whatboever shall be deemed waived unless made in writing and received by Cardinal within thirty (30) days after completion of the applicable service. In no event shall Cardinal be liable for incidental or consequential damages, including, without limitation, business interruptions, loss of use, or loss of profits incurred by client, its subsidiaries, affiliates or successors arising out of or related to the performance of the services hereunder by Cardinal, regardless of whether such claim is based upon any of the above stated reasons or otherwise. Results relate only to the samples identified above. This report shall not be reproduced except in full with written approval of Cardinal Laboratories.

Celay D. Kene

Celey D. Keene, Lab Director/Quality Manager

Page 2 of 4



Notes and Definitions

RPD	Relative Percent Difference
**	Samples not received at proper temperature of 6°C or below.
***	Insufficient time to reach temperature.
-	Chloride by SM4500CI-B does not require samples be received at or below 6°C
	Samples reported on an as received basis (wet) unless otherwise noted on report

Cardinal Laboratories

*=Accredited Analyte

PLEASE NOTE: Liability and Damages. Cardinal's liability and client's exclusive remedy for any claim arising, whether based in contract or tort, shall be limited to the amount paid by client for analyses. All claims, including those for negligence and any offler Cause whitspeeter shall be deemed waived unless made in writing and received by client, its subcliaries, afflicates or successors arising out of or related to the performance of the services hereunder by Cardinal's liability, regardless of whether such climins based upon any of the above stated reasons or otherwise. Results relate only to the sample's identified above. This reported shall be reproduced except in full with writen approval of Cardinal Laboratories.

Celey D. Kune

Celey D. Keene, Lab Director/Quality Manager

Page 3 of 4

CHAIN-OF-CUSTODY AND ANALYSIS REQUEST

RDÍNAL LABORATORIÈS

101 East Marland, Hobbs, NM 88240	2111 Beechwood, Abilene, TX 79603
(505) 393-2326 FAX (505) 393-2476	(325) 673-7001 FAX (325)673-7020

Company Name	nice									L	31	LL TO	•					ANA	LYSIS	S RE	QUE	ST			
Project Manage	r: Hack Conder							P.(0. #.																
Address:	· · · · ·							Ċo	mpa	any:								S				l	[
city: Hobbs	Statë: NM	Zip	: 88	3240)			At	in:									Cations/Anions							
Phone #:	Fax #:							Ad	Idre	ss:					Į			-U							
Project #:	Project Owner	:						Ci	ty:				· · · · · · · · · · · · · · · · · · ·		Σ		II	slt							
Project Name:	· · · ·							Sta	ato::			Zip:		j j	15	\mathbf{x}	e.	- LO			ŀ				
Project Location	N: EME K-6			•				Ph	one	#:	-			Chlorides	801	BTEX	Texas TPH	ati	TDS						
Sampler Name:	Kylé Norman						_		x #:					물		E E	xa	Ö	F						
FOR LAB USE ONLY					MA	TRE	X		PR	SER	۲V.	SAMPL	ING	10	Hd		Le l	fe							
Lab I.D. H201412	Sample I.D.	(G)RAB OR (C)OMP.	#.CONTAINERS	GROUNDWATER	WASTEWATER	OIL	SLUDGE	OTHER :	ACID/BASE		OTHER :	DATE	TIME		ļ þ-			Complete							
<u> </u>	BW-1	67	1	1								6-21-12	10,0 car	Í.											
	·					ï			Í																
	· ·	<u> </u>			<u> </u>	1	 																		
<u></u>	: : : : : : : : : : : : : : : : : : : :	<u> </u>		<u> </u>			Ļļ			·									· ·····						
		[, ;			1	_	: 													
	· · · · · · · · · · · · · · · · · · ·								<u> </u>		Í														
	· · · · · · · · · · · · · · · · · · ·	;		l_			<u> </u>			<u> </u> -	-	, ,													
		ļ				1	r i i	·											<u> </u>				i		
							† '		<u> </u>		-														

PLEASE NOTE: Liability and Damages. Cardnat's liability and clent's exclusive remedy for any claim arising whether based in contract or tort, shall be limited to the emount paid by the client for the analyses. All claims including those for negligence and any other cause whateover shall be deemed waived unless made in writing and received by Cardinal writin 30 days after completion of the applicable service. In no event shall Cardinal be liable for incidental or consequental damages, including without limitation, business interruptions, loss of use, or loss of profits incurred by client, its subsidiaries alibates or successors arising and of or related to the performance of services hereunder by Cardinal, regardless of whether such claim is based upon any of the above stated reasons or otherwise.

Relinquished By:	Date: 71-12	Received By:	Phone Result: Ves No Add'I Phone #:
NZ	<i>L</i>	Land Mana	Fax Result: 🛛 Yes 🖾 No 🛛 Add'l Fax #:
thank	13:45	When then don	REMARKS:
Relinquished By:	Date:	Received By:	email results: zconder@rice-ecs.com
	Time:	· ·	Knorman@rice-ecs.com, Ipena@riceswd.com
Delivered By: (Circle One)		Sample Condition CHECKED BY:	Kjones@riceswd.com; Bbaker@rice-ecs.com;
Sampler - UPS - Bus - Other:		Cool Intact (Iditlats) Yes Yes	hconder@rice-ecs.com; Lweinheimer@rice-ecs.com

† Cardinal cannot accept verbal changes. Please fax written changes to 505-393 2476 + HZb

and the second state of the second states of the
and the second
a Maria da Cara da Cara da Maria
$\mathcal{F}_{11} = \left\{ \begin{array}{l} \frac{1}{2} \left\{ e^{-i \frac{1}{2}} e^{$
andigate de la construction de la construcción de la construcción de la construcción de la construcción de la c
Mandon - Constant and Apple
all the second
and the second
And the second
Maria da como de la companya

Appendix C

District I 1625 N. French Dr., Hobbs, NM 88240 District II 1301 W. Grand Avenue, Artesia, NM 88210 District III 1000 Rio Brazos Road, Aztec, NM 87410 District IV 1220 S. St. Francis Dr., Santa Fe, NM 87505

State of New Mexico Energy Minerals and Natural Resources

Oil Conservation Division 1220 South St. Francis Dr. Santa Fe, NM 87505 Form C-141 Revised October 10, 2003

Submit 2 Copies to appropriate District Office in accordance with Rule 116 on back side of form

Release Notification and Corrective Action

	OPERATOR	Initial Report	Final Report
Name of Company RICE Operating Company	Contact Hack Conder		
Address 122 W. Taylor St., Hobbs, NM 88240	Telephone No. (575) 393-917	4	
Facility Name K-6	Facility Type Salt Water Ga	thering System	

Surface Owner BLM

Mineral Owner

Lease No. API: 30-025-12800

LOCATION OF RELEASE

Unit Letter	Section	Township	Range	Feet from the	North/South Line	Feet from the	East/West Line	County
К	6	205	37E					Lea

Latitude_32°35'939"____ Longitude_103°17'585"____

NATURE OF RELEASE

Type of Release Produced Water	Volume of Release 700 bbls	Volume Recovered 600 bbls
Source of Release Junction Box	Date and Hour of Occurrence	Date and Hour of Discovery
	6/7/2012	6/7/2010 8:55 AM
Was Immediate Notice Given?	If YES, To Whom?	
🛛 Yes 🔲 No 🛄 Not Required	Message left with Larry Johnson, N	MOCD
By Whom? Hack Conder	Date and Hour 6/7/2010	
Was a Watercourse Reached?	If YES, Volume Impacting the Wat	ercourse.
🗌 Yes 🖾 No		
If a Watercourse was Impacted, Describe Fully.*		

Describe Cause of Problem and Remedial Action Taken.*

A valve connection failure in the K-6 junction caused the box to fill and overflow. Vacuum trucks were dispatched immediately to remove and properly dispose of the released water. The connection was permanently repaired. Approximately 8,100 sq ft of pasture was affected. The wet soil was scraped and disposed of at a NMOCD approved facility.

Describe Area Affected and Cleanup Action Taken.* On July 1st, 2010 and August 18th – 20th, 2010, fourteen soil bores were installed at the site. Representative samples from each bore were taken to a commercial laboratory for analysis to confirm field data numbers. ROC received verbal approval from the NMOCD – District 1 office and notified BLM of the path forward via email on November 29th, 2011. BLM approved the proposed path forward on November 30th, 2010. Starting on December 6th, 2010, the site was excavated to approximately 4.5 ft bgs and a 20-mil reinforced liner was installed throughout the leak area. ROC proposed to remove 2,406 kg of chloride impacted groundwater from the existing recovery system located at EME K-6. Groundwater recovery began at the EME K-6 on April 2nd, 2012 and was completed on July 13th, 2012. During the recovery process, a total of 1,436 barrels of groundwater was extracted from the aquifer. Given that the RW-1 at EME K-6 had a chloride concentration of 11,000 mg/L, the 1,436 barrels equates to 2,511 kg of chlorides extracted from the aquifer.

I hereby certify that the information given above is true and complete to the best of my knowledge and understand that pursuant to NMOCD rules and regulations all operators are required to report and/or file certain release notifications and perform corrective actions for releases which may endanger public health or the environment. The acceptance of a C-141 report by the NMOCD marked as "Final Report" does not relieve the operator of liability should their operations have failed to adequately investigate and remediate contamination that pose a threat to ground water, surface water, human health or the environment. In addition, NMOCD acceptance of a C-141 report does not relieve the operator of responsibility for compliance with any other federal, state, or local laws and/or regulations.

Signature: OHA Gent	OIL CONSE	RVATION DIVISION
Printed Name: Hack Conder	Approved by District Supervisor:	
Title: Environmental Manager	Approval Date:	Expiration Date:
E-mail Address: hconder@riceswd.com	Conditions of Approval:	Attached
Date: Phone: (575) 393-9174	` <u></u>	

* Attach Additional Sheets If Necessary

Hansen, Edward J., EMNRD

From:	Laura Pena <lpena@riceswd.com></lpena@riceswd.com>	
Sent:	Wednesday, August 15, 2012 1:28 PM	
То:	Hansen, Edward J., EMNRD	
Cc:	Hack Conder; Katie Jones	
Subject:	ROC - EME K-6 leak (1RP-2552) Photo Documentation	
Attachments:	EME K-6 leak Current Photos.pdf; EME K-6 leak Excavation Photo Page.pdf	

Mr. Hansen,

Attached is the photo documentation for the EME K-6 leak (1RP-2552) site as requested.

Let Hack Conder, Katie Jones or me know if you have any questions or require any additional information.

Thank you,

Laura Peña Environmental Project Scientist RICE Operating Company

EME K-6 leak Unit Letter K, Section 6, T20S, R37E



excavating the site



excavating the site



hauling excavated soil to Sundance for disposal



importing blow sand



installing the plastic liner



installing the plastic liner



seaming the liners together



seaming the liners together



padding the liner with blow sand



padding the liner with blow sand



backfill the site with surrounding dunes



scraping the vegetation from the sand dunes



placing the fence with silk netting around site



disking the site




seeding the backfilled site



completed site work

EME K-6 leak (1RP-2552) Unit Letter K, Section 6, T20S, R37E



Facing South

7/3/2012



Facing West

7/3/2012