ENGINEER AM

5/11/2015

TYPEDHL

dweaver@mec.com e-mail Address

Pom Am 151313 1859

ABOVE THIS LINE FOR DIVISION USE ONLY

# NEW MEXICO OIL CONSERVATION DIVISION - Engineering Bureau -



1220 South St. Francis Drive, Santa Fe, NM 87505

|        |                               | ADMINISTRATIVE APPLICATION CHECKLIST   |
|--------|-------------------------------|--|
| THI    | S CHECKLIST IS M              | ANDATORY FOR ALL ADMINISTRATIVE APPLICATIONS FOR EXCEPTIONS TO DIVISION RULES AND REGULATIONS WHICH REQUIRE PROCESSING AT THE DIVISION LEVEL IN SANTA FE   |
| Applic | [DHC-Dow<br>[PC-P             | s: ndard Location] [NSP-Non-Standard Proration Unit] [SD-Simultaneous Dedication] Inhole Commingling] [CTB-Lease Commingling] [PLC-Pool/Lease Commingling] DOI Commingling] [OLS - Off-Lease Storage] [OLM-Off-Lease Measurement] [WFX-Waterflood Expansion] [PMX-Pressure Maintenance Expansion] [SWD-Salt Water Disposal] [IPI-Injection Pressure Increase] Illified Enhanced Oil Recovery Certification] [PPR-Positive Production Response] |
| [1]    | TYPE OF AF [A]                | PLICATION - Check Those Which Apply for [A]  Location - Spacing Unit - Simultaneous Dedication  NSL NSP SD  NSL SD   |
|        | Check<br>[B]                  | One Only for [B] or [C]  Commingling - Storage - Measurement  DHC CTB PLC PC OLS OLM  Poul   |
|        | [C]                           | Injection - Disposal - Pressure Increase - Enhanced Oil Recovery  WFX PMX SWD IPI EOR PPR - CASS Draw'  Bone spring  10380   |
|        | [D]                           | Other: Specify   |
| [21    | NOTIFICAT<br>[A]              | ION REQUIRED TO: - Check Those Which Apply, or □ Does Not Apply  Working, Royalty or Overriding Royalty Interest Owners  Offset Operators, Leaseholders or Surface Owner  98/25  |
|        | [B]                           | Offset Operators, Leaseholders or Surface Owner  |
|        | [C]                           | Application is One Which Requires Published Legal Notice   |
|        | [D]                           | Notification and/or Concurrent Approval by BLM or SLO U.S. Bureau of Land Management - Commissioner of Public Lands, State Land Office   |
|        | [E]                           | For all of the above, Proof of Notification or Publication is Attached, and/or,  |
|        | [F]                           | Waivers are Attached   |
| [31    |                               | CURATE AND COMPLETE INFORMATION REQUIRED TO PROCESS THE TYPE ATION INDICATED ABOVE.  |
|        | al is <mark>accurate</mark> a | TION: I hereby certify that the information submitted with this application for administrative and <b>complete</b> to the best of my knowledge. I also understand that no action will be taken on this equired information and notifications are submitted to the Division.  |
|        | Note:                         | Statement must be completed by an individual with managerial and/or supervisory capacity.  |
|        | Weaver<br>r Type Name         | Signature Production Clerk May 5 30/5 Title Date   |



# RECEIVED OCD

P.O. Box 960 Artesia, NM 88211-0960 Office (575) 748-1288 Fax (575) 746-9539

285 MAY -8 P 3 U9

May 5, 2015

Oil Conservation Division Attn: Phillip R Goetze 1220 South St. Francis Dr. Santa Fe, NM 87505

Re:

Down Hole Commingling, and measurement of

Hydrocarbon Production for:

Derrick Fee #1

Section 4, T23S, R27E Eddy County, New Mexico

Mack Energy Corporation as operator of the aforementioned well respectfully requests administrative approval for down hole commingling and measurement of production.

Mack Energy proposes to commingle Bone Spring and Upper Wolfcamp production in the Derrick Fee #1. Production of all pools will be measured at the TB located in the SE/4 NE/4, Sec. 4 T23S R27E. This lease has common interest in both pools. Notification has been made to all parties owning an interest in this lease, including the oil purchaser, of the intent to commingle. Allocation will be done using the fixed allocation percentage.

Should you require any additional information concerning this application, please call Deana Weaver at 575-748-1288. Thank you for your consideration of this request.

Sincerely,

MACK ENERGY CORPORATION

Deana Weaver Production Clerk <u>dweaver@mec.com</u>

DW/

District I

District 11
1301 W. Grand Avenue, Artesia, NM 88210

District III 1000 Rio Brazos Road, Azlec, NM 874 1 0

District IV
1220 S. St Francis Dr., Santa Fe, NM 87506

State of New Mexico
Energy, Minerals and Natural Resources Department

Form C-107A Revised June 10, 2003

## Oil Conservation Division

1220 South St. Francis Dr. Santa Fe. New Mexico 87505 APPLICATION TYPE

X Single Well

X Establish Pre-Approved Pools

EXISTING WELLBORE

X Yes No

APPLICATION FOR DOWNHOLE COMMINGLING

| Mack Energy Corporation   |  |  | P.O. Box 96                      | i0, Arte          | esia, NM 8    | 8211              | -0960       |              |            |          |
|---|--|--|----------------------------------|-------------------|---------------|-------------------|-------------|--------------|------------|----------|
| rrick Fee 1 H-4-23S-27E   |  |  |                                  |                   |               |                   |             | Eddy         |            |          |
| Lease   | Well No. Unit Letter-Section-Township-Range                          |  |                                  |                   |               |                   |             | County       |            |          |
| OGRID No. 013837 Property Co  | de <u>39522</u>  | API No. 30-  | 015-40817                        | <del></del>       | Lease Type    | :                 | _Feder      | alS          | ate X      | Fee      |
| DATA ELEMENT  | UPP  | ER ZONE  | INTE                             | RMEDI             | IATE ZON      | E                 | •           | LOWER        | ZONE       |          |
| Pool Name   | WC-015 G-06 S232704H; Upper<br>Wolfcamp                              |  |                                  |                   |               |                   |             |              |            |          |
| PoolCode 10380 98125  |  |  |                                  |                   |               |                   |             |              |            |          |
| Top and Bottom of Pay Section<br>(Perforated or Open-Hole Interval)   |  | 8980-9   | 066'                             |                   |               |                   |             |              |            |          |
| Method of Production (Flowing or Artificial Lift)   |  |  | Artificial                       | Lift              |               |                   | Artific     | ial Lift     |            |          |
| Bottomhole Pressure<br>(Note: Pressure data will not be required if the bottom<br>perforation in the lower zone is within 150% of the<br>depth of the top perforation in the upper zone)  |  |  |                                  |                   |               | ,                 |             |              |            |          |
| Oil Gravity or Gas BTU<br>(Degree API or Gas BTU)   |  |  | 45.5                             |                   |               |                   | 45.5        |              |            |          |
| Producing, Shut-In or<br>New Zone   |  | · · · · · · · · · · · · · · · · · · ·                              | Producing                        | 3                 |               |                   | New Z       | one          |            |          |
| Date and Oil/Gas/Water Rates of Last Production. (Note: For new zones with no production history, applicant shall be required to attach production  | Date:  | Date: 3/1  | Date: 3/1/2015                   |                   |               | Date: 3/1/2015    |             |              |            |          |
| estimates and supporting data.}   | Rates:   | Rates: 639/3792/3588   |                                  |                   |               | Rates: 27/158/150 |             |              |            |          |
| Fixed Allocation Percentage<br>(Note: If allocation is based upon something other   | oil  | Gas  | Oil                              |                   | Gas           |                   | oil         |              | Gas        |          |
| than current or put production, supporting data or explanation will be required.)   |  | %  | <sup>%</sup> 96                  | %                 | 96            | %                 | 4           | %            | 4          | %        |
|   |  | ADDIT  | IONAL DAT                        | <u>A</u>          |               |                   |             |              |            |          |
| Are all working, royalty and overriding If not, have all working, royalty and ov  |  |  |                                  |                   | ed mail?      |                   |             | Yes_X<br>Yes | No_<br>No_ |          |
| Are all produced fluids from all commi  | ngled zones co   | ompatible with ea  | ch other?                        |                   |               |                   |             | Yes X        | No_        |          |
| Will commingling decrease the value o   | f production?  |  |                                  |                   |               |                   |             | Yes          | No_X       | <u> </u> |
| If this well is on, or communitized with<br>or the United States Bureau of Land Ma  |  |  |                                  |                   | Public Land   | S                 |             | Yes          | No.2       | <u> </u> |
| NMOCD Reference Case No. applicable   | e to this well:  |  |                                  |                   |               |                   |             |              |            |          |
| Attachments: C-1 02 for each zone to be commin Production curve for each zone for For zones with no production histor Data to support allocation method of Notification list of working, royalty Any additional statements, data or | at least one ye<br>ry, estimated p<br>or formula.<br>y and overridin | ear. (If not availal<br>roduction rates and<br>ag royalty interest | ble, attach expland supporting d | anation.)<br>ata. |               |                   |             |              |            |          |
|   |  | PRE-APP  | ROVED PO                         | <u>OLS</u>        |               |                   |             |              |            |          |
| If application is   | to establish Pi  | re-Approved Pool   | ls, the following                | , additio         | nal informati | on wi             | ll be req   | uired:       |            |          |
| List of other orders approving downhol<br>List of all operators within the propose<br>Proof that all operators within the prop<br>Bottornhole pressure data.  | d Pre-Approve  | d Pools  |                                  |                   |               |                   |             |              |            |          |
| I hereby certify that the information SIGNATURE   | n above is tru<br>ULUU   | ,  | to the best of                   |                   |               | d beli            | ef<br>_DATE | 5.5          | 5.15       | )        |
| TYPE OR PRINT NAME Deana V  | Veaver   |  |                                  | TELEF             | PHONE NO      |                   | 575         | 748-128      | 38         |          |
| E-MAIL ADDRESS dweaver@me   | ec.com   |  |                                  |                   | •             |                   |             |              |            |          |

DISTRICT | 1625 N. French Dr., Hobbs, NM 88240 Pbone; (575) 393-6161 Fax: (575) 393-0720 DISTRICT II 811 S. FIFRI \$1, Artesia, NM 88210 Phone; (575) 748-1283 Fax: (575) 748-9720 DISTRICT II 1000 Rio Brazos Road, Aztec, NM 87410 Phone; (505) 334-6178 Fax: (505) 334-6170 DISTRICT IV 1220 S. St. Francis Dr., Santa Fe, NM 87505 Phone; (505) 476-3460 Fax: (505) 476-3462

# State of New Mexico Energy, Minerals & Natural Resources Department OIL CONSERVATION DIVISION 1220 South St. Francis Dr. Santa Fe, New Mexico 87505

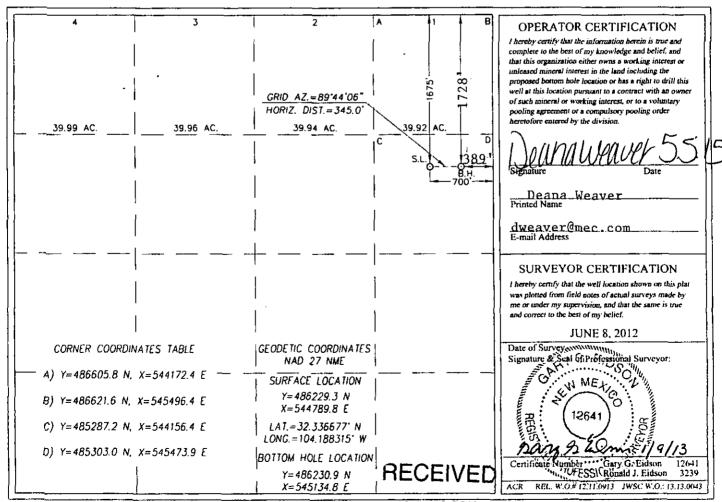
Form C-102 Revised August 1, 2011 Submit one copy to appropriate District Office

□AMENDED REPORT

#### WELL LOCATION AND ACREAGE DEDICATION PLAT

| API Number      |          |          |                         | Pool Code            |                        |                    | Pool Nan      |                  |        |  |
|-----------------|----------|----------|-------------------------|----------------------|------------------------|--------------------|---------------|------------------|--------|--|
| 30-015-40817    |          |          | 10380                   |                      | Cass Draw; Bone Spring |                    |               |                  |        |  |
| Property C      | [        | <u> </u> |                         | Property Nam DERRICK |                        |                    | W             | Well Number      |        |  |
| 39522           |          |          |                         |                      | 1                      |                    |               |                  |        |  |
| OGRID           | √o.      |          | Operator Name           |                      |                        |                    |               |                  |        |  |
| 013837          |          |          | MACK ENERGY CORPORATION |                      |                        |                    |               |                  | 3125'  |  |
|                 |          |          |                         |                      | Surface Locat          | ion                |               |                  |        |  |
| UL or lot No.   | Section  | Township | Range                   | Lot Idn              | Feet from the          | North/South line   | Feet from the | East/West line   | Соцпту |  |
| Н               | 4        | 23-S     | 27-E                    |                      | 1675                   | NORTH              | 700           | EAST             | EDDY   |  |
|                 |          |          |                         | Bottom Hole          | e Location If Diffe    | erent From Surface |               |                  |        |  |
| UL or lot No.   | Section  | Township | Range                   | Lot Idn              | Feet from the          | North/South line   | Feet from the | . East/West line | County |  |
| Н               | 4        | 23-S     | 27 <b>-</b> E           |                      | 1728                   | NORTH              | 389           | EAST             | EDDY   |  |
| Dedicated Acres | Joint or | Infill C | onsolidation C          | ode Ord              | er No.                 | <u> </u>           |               |                  |        |  |

NO ALLOWABLE WILL BE ASSIGNED TO THIS COMPLETION UNTIL ALL INTERESTS HAVE BEEN CONSOLIDATED OR A NON-STANDARD UNIT HAS BEEN APPROVED BY THE DIVISION



DISTRICT 1
1625 N. French Dr., Hobbs, NM 88240
Phone: (575) 393-6161 Fax: (575) 393-0720
DISTRICT II
811 S. First S., Artesia, NM 88210
Phone: (575) 748-1283 Fax: (575) 748-9720
DISTRICT III
1000 Rio Brazos Road, Aztec, NM 87410
Phone: (505) 334-6178 Fax: (505) 334-6170
DISTRICT IV
1220 S. St. Francis Dr., Santa Fe, NM 87505
Phone: (505) 476-3460 Fax: (505) 476-3462

# State of New Mexico Energy, Minerals & Natural Resources Department OIL CONSERVATION DIVISION 1220 South St. Francis Dr. Santa Fe, New Mexico 87505

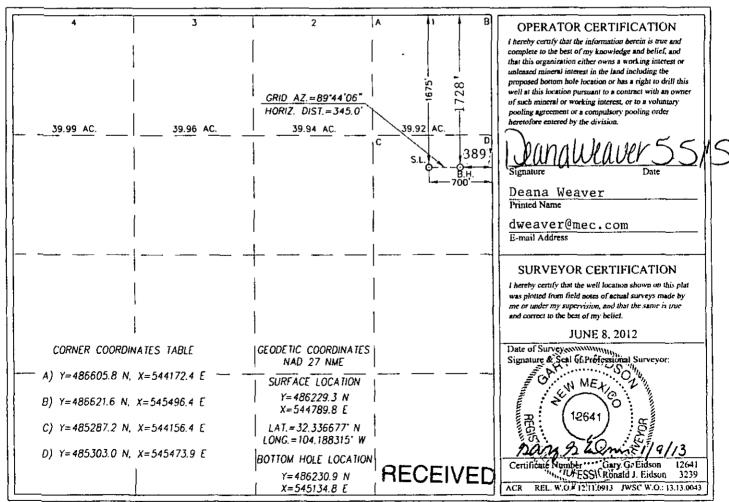
Form C-102 Revised August 1, 2011 Submit one copy to appropriate District Office

□ AMENDED REPORT

#### WELL LOCATION AND ACREAGE DEDICATION PLAT

|                 | Number   |          |                | Pool Code               |                     |                                      | Pool Nam      | e              |             |  |
|-----------------|----------|----------|----------------|-------------------------|---------------------|--------------------------------------|---------------|----------------|-------------|--|
| 30-0159408      | 817      |          | 98125          |                         | WC-                 | WC-015 G-06 S232704H; Upper Wolfcamp |               |                |             |  |
| Property Cor    | de       | 1        | Property Name  |                         |                     |                                      |               |                | Well Number |  |
| 39522           |          | 1 .      | DERRICK FEE    |                         |                     |                                      |               |                | 1           |  |
| OGRID No        | ),       | Ī        |                |                         | Operator Nam        | e                                    |               | E              | Elevation   |  |
| 013837          |          |          | M              | MACK ENERGY CORPORATION |                     |                                      |               |                | 3125'       |  |
|                 |          |          |                |                         | Surface Locat       | ion                                  |               |                |             |  |
| UL or lot No.   | Section  | Township | Range          | Lot Idn                 | Feet from the       | North/South line                     | Feet from the | East/West line | County      |  |
| н               | 4        | 23-S     | 27-E           | }                       | 1675                | NORTH                                | 700           | EAST           | EDDY        |  |
|                 |          | ·        |                | Bottom Hol              | e Location If Diffe | erent From Surface                   |               | <u></u>        |             |  |
| UL or lot No.   | Section  | Township | Range          | Lot ldn                 | Feet from the       | North/South line                     | Feet from the | East/West line | County      |  |
| н               | 4        | 23-S     | 27-E           |                         | 1728                | NORTH                                | 389 _         | EAST           | EDDY        |  |
| Dedicated Acres | Joint or | Infill C | onsolidation C | Code Ord                | ler No.             |                                      | <u> </u>      | <u> </u>       |             |  |

NO ALLOWABLE WILL BE ASSIGNED TO THIS COMPLETION UNTIL ALL INTERESTS HAVE BEEN CONSOLIDATED OR A NON-STANDARD UNIT HAS BEEN APPROVED BY THE DIVISION



## **MEMO**

DATE:

April 2, 2015

TO:

**NMOCD** 

FROM:

Travis K. Lanning

RE:

Derrick Fee #1

T23S, R27E, NMPM Section 4: SE/4NE/4,

Eddy County, New Mexico

Mack Energy Corporation respectfully requests approval to downhole commingle production from the Bone Spring and Wolfcamp formations in our Derrick Fee No. 1.

All formations have identical working and revenue interests.

Please do not hesitate to contact me should you require any further information.

Sincerely,

Mack Energy Corporation

Travis K. Kanking

Land Manager

# **Division Order Attachment**

| Owner<br>Code              | Owner<br>Name  | Addr<br>Sub  | Net Revenue<br>Interest    | Interest<br>Type | Susp<br>Code | Tax<br>Id   |
|----------------------------|--|--|----------------------------|------------------|--------------|-------------|
| Deck: 15459 Descript       | ion: DERRICK FEE - REV DISTR   | · · · · · · · · · · · · · · · · · · ·  | -                          | Inact            | ive: No      |             |
|                            | Derrick Fee  | A Section to   | K TANKS<br>2. T            |                  | . St.        | Section 251 |
| County, State: Eddy        |  | تسليبه فننشأه السيد  | <u> </u>                   | · *              |              | \$ "        |
|                            |  |  |                            |                  |              |             |
|                            | , -  | tr/Qtr: SE/4NE/4,  |                            | ٠,               |              |             |
| N/2S                       |  |  | a series                   | 3 3              |              |             |
| Effective Date: 03/01/2014 | THE RESERVE THE PROPERTY OF THE PARTY OF THE | and the second s | ·                          |                  |              |             |
| 003158                     | Rolla R. Hinkle III P.O. Box 2292  | 00001  | 0.01041667                 | ORRI             | MIN          | 585-80-0080 |
|                            | Roswell, NM 88202-2292   | . US   | (E7E) 822 E084             |                  |              |             |
| 003791                     | Madison M. Hinkle  | 00001  | 0.01041667                 | J<br>ORRI        | MIN          | 585-80-0079 |
| 003/31                     | P. O. Box 2292   | 00001  | 0.01041007                 |                  | IVIII        | 303-00-0073 |
|                            | Roswell, NM 88202-2292   | us .   | 505/622-5061               |                  |              |             |
| 015826                     | Ross Duncan Properties LLC   | 00001  | 0.00727679                 | _Ri              | MIN          | 450717304   |
|                            | P O Box 647  |  | *                          | 1                |              |             |
|                            | Artesia, NM 88211-0647   | us   |                            |                  |              |             |
| 016112                     | B&G Royalties  | 00001  | 0.00281250                 | _RI              | MIN          | 85-0418113  |
|                            | P O Box 376 Artesia NM 88211-0376  |  | **                         |                  |              |             |
| 046440                     | 7413014, 1111 30217 3010   |  | 575-746-1706<br>0.00055804 | ORRI             | & AI & I     | 95 0410412  |
| 016112                     | B&G Royalties P O Box 376  | 00001  | 0.00055604                 |                  | MIN          | 85-0418113  |
|                            | Artesia, NM 88211-0376   | * US   | 575-748-1706               |                  |              |             |
| 016114                     | Xplor Resources, LLC   | 00001  | 0.00727679                 | <sup>⊥</sup> RI  | MIN          | 45-2633139  |
| 0.0                        | .1104 North Shore Drive  | Mike Hyden   |                            | ٦`"              |              |             |
|                            | Carlsbad, NM 88220   | · US   | 575-302-6678               |                  |              |             |
| 016114                     | Xplor Resources, LLC   | 00001  | 0.00502232                 | ORRI             | MIN          | 45-2633139  |
|                            | 1104 North Shore Drive   | Mike Hyden   | er                         | 7                |              |             |
|                            | Carlsbad, NM 88220   | US   | 575-302-6678               |                  |              |             |
| 016764                     | Panhandle Properties, LLC  | 00001  | 0.00558036                 | ORRI             | MIN          | 45-3530132  |
|                            | P O Box 647  | us   | F7F F40 0F44               |                  |              |             |
| 016785                     | Artesia, NM 88211-0647 Loretta B. Hayes  | 00001  | 0.00107142                 | 'I<br>Ri         | MIN          |             |
| 010703                     | 309 Pecos River Drive .  | - 00001  | 0.00107142                 | ٦ '``            | MILLA        |             |
|                            | Carlsbad, NM 88220   | US   |                            |                  |              |             |
| 016789                     | Kenneth E. Bindel  | 00001  | 0.00669643                 | <sup>¹</sup> RI  | MIN          | 525-60-6869 |
|                            | 415 San Juan Manor   |  |                            | 7                |              |             |
|                            | Carlsbad, NM 88220   | US   | 575-885-5505               |                  |              |             |
| 017789                     | Kevin R. Decker  | 00001  | 0.00107142                 | , Ří             | MIN          |             |
|                            | 5138 Mt. St. Vrain Avenue  |  |                            |                  |              |             |
| 049005                     | Frederick, CO 80504 Southwest Petroleum Land Svc. LLC  | - US ` ` <sup>*</sup>  | 0.00252232                 | J <sub>D1</sub>  | BAINI        | 05 0477005  |
| 018095                     | 1901 W. 4th Street   | 00001  | 0.00252252                 | RI<br>T          | MIN          | 85-0477085  |
|                            | Roswell, NM 88201  | US   |                            |                  |              |             |
| 018098                     | Geraldine Webber   | 00001  | 0.00892857                 | <sup>1</sup> RI  | MIN          | 525-28-9078 |
|                            | 1600 Newsom Ct.  |  | 4 2 2                      | ]                |              |             |
|                            | Pantego, TX 76013  | US   | 817-657-2971               |                  |              |             |
| 018099                     | Bernice Browning   | 00001  | 0.00892857                 | R∤               | MIN          | 525-44-0080 |
|                            | 9659 W. Sierra Pinta Drive<br>Peoria, AZ 85382-0906  | ús ''  | 928-526-5531               |                  |              |             |
| 018107                     | Gytha P. Bindel  | 00001  | 0.12500000                 | J<br>Ri          | MIN          | 546-42-5952 |
| 010107                     | or Herbert Bindel  | 00001  | 0.12300000                 | ר''              | IMILIA       | 340-42-3332 |
|                            | 2013 E. Wood Ave   |  |                            |                  |              |             |
|                            | Carlsbad, NM 88220   | US   | 575-885-6407               |                  |              |             |
| 020970                     | Blackbird Royalties LLC  | 00001  | 0.00475446                 | ¬RI              | MIN          | 45-5420796  |
|                            | 28 Haley Circle  | , ,,,,,,,,,,,,,,,,,,,,,,,,,,,,,,,,,,,,,  | 575 040 0407 ·             |                  |              |             |
| 020992                     | Roswell, NM 88201  | US 00001   | 0.04166667                 | J<br>Ri          | MIN          | 567-65-9626 |
| U&U332                     | Kevin Conlin 25210 Jake Street   | 00001  |                            | 7                | MILLA        | 307-03-3020 |
|                            | Veneta, OR 97487   | US   | 541-935-2692               |                  |              |             |
| 101                        | Chase Oil Corporation  | 00001  | 0.63750000                 | <sup>1</sup> wi  | MIN          | 85-0403681  |
|                            | P.O. Box 1767  |  | •                          | 7                |              |             |
|                            | Artesia, NM 88211-1767   | us   | (575) 746-9853             | _                |              |             |
| 110                        | Robert C. Chase  | 00001  | 0.03750000                 | _wi              | MIN          | 585-80-7468 |
|                            | P.O. Box 297   |  | •                          |                  |              |             |
| 405                        | Artesia, NM 88211-0297   | . US   | 505-748-1288               |                  | B 415.       | 07.4054400  |
| 185                        | Ventana Minerals LLC   | 00001  | 0.03750000                 | WI               | MIN          | 27-1251162  |

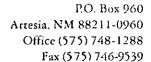
Printed: 3/24/2015 3:43:53 PM

#### Owner Owner Addr Net Revenue Interest Susp Tax Code Name Sub Interest Type Code ld P. O. Box 359 Artesia, NM 88211 US 195 DiaKan Minerals LLC 00001 0.03750000 W MIN 27-1243802 P. O. Box 693 Artesia, NM 88211-0693 US

1.00000000

21

**Division Order Attachment** 





Rolla R. Hinkle III P.O. Box 2292 Roswell, NM 88202-2292

#### VIA CERTIFIED MAIL 7014 1820 0001 6619 1210 CERTIFIED RETURN RECEIPT MAIL

Dear Sir:

This letter will serve as a notice that Mack Energy Corporation has requested administrative approval from the NMOCD to Down Hole Commingle production from the Bone Spring & Upper Wolfcamp in the Derrick Fee #1 located in Sec. 4 T23S R27E, 1675 FNL & 700 FEL, Eddy County, New Mexico.


Should you have any objection, it must be filed in writing within twenty (20) days from the date of this notice. The Division Director may approve the DHC application if no objection has been made within the 20 days after the application has been received.

Sincerely,

Deana Weaver Production Clerk dweaver@mec.com

angweaver

DW/





Madison M. Hinkle P.O. Box 2292 Roswell, NM 88202-2292

### VIA CERTIFIED MAIL 7014 1820 0001 6619 1227 CERTIFIED RETURN RECEIPT MAIL

Dear Sir:

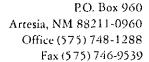
This letter will serve as a notice that Mack Energy Corporation has requested administrative approval from the NMOCD to Down Hole Commingle production from the Bone Spring & Upper Wolfcamp in the Derrick Fee #1 located in Sec. 4 T23S R27E, 1675 FNL & 700 FEL, Eddy County, New Mexico.

Should you have any objection, it must be filed in writing within twenty (20) days from the date of this notice. The Division Director may approve the DHC application if no objection has been made within the 20 days after the application has been received.

Sincerely,

Deana Weaver
Production Clerk
dweaver@mec.com

DW/





Ross Duncan Properties LLC P.O. Box 647 Artesia, NM 88211-0647

#### VIA CERTIFIED MAIL 7014 1820 0001 6619 1234 CERTIFIED RETURN RECEIPT MAIL

Dear Sir:

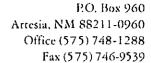
This letter will serve as a notice that Mack Energy Corporation has requested administrative approval from the NMOCD to Down Hole Commingle production from the Bone Spring & Upper Wolfcamp in the Derrick Fee #1 located in Sec. 4 T23S R27E, 1675 FNL & 700 FEL, Eddy County, New Mexico.

Should you have any objection, it must be filed in writing within twenty (20) days from the date of this notice. The Division Director may approve the DHC application if no objection has been made within the 20 days after the application has been received.

Sincerely,

Deana Weaver
Production Clerk
dweaver@mec.com

DW/





B&G Royatties P.O. Box 376 Artesia, NM 88211-0376

# VIA CERTIFIED MAIL 7014 1820 0001 6619 1241 CERTIFIED RETURN RECEIPT MAIL

Dear Sir:

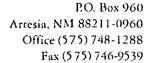
This letter will serve as a notice that Mack Energy Corporation has requested administrative approval from the NMOCD to Down Hole Commingle production from the Bone Spring & Upper Wolfcamp in the Derrick Fee #1 located in Sec. 4 T23S R27E, 1675 FNL & 700 FEL, Eddy County, New Mexico.

Should you have any objection, it must be filed in writing within twenty (20) days from the date of this notice. The Division Director may approve the DHC application if no objection has been made within the 20 days after the application has been received.

Sincerely,

Deana Weaver
Production Clerk
dweaver@mec.com

DW/





Xplor Resources, LLC 1104 North Shore Drive Carlsbad, NM 88220

## VIA CERTIFIED MAIL 7014 1820 0001 6619 1258 CERTIFIED RETURN RECEIPT MAIL

Dear Sir:

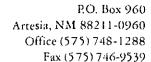
This letter will serve as a notice that Mack Energy Corporation has requested administrative approval from the NMOCD to Down Hole Commingle production from the Bone Spring & Upper Wolfcamp in the Derrick Fee #1 located in Sec. 4 T23S R27E, 1675 FNL & 700 FEL, Eddy County, New Mexico.

Should you have any objection, it must be filed in writing within twenty (20) days from the date of this notice. The Division Director may approve the DHC application if no objection has been made within the 20 days after the application has been received.

Sincerely,

Deana Weaver Production Clerk <u>dweaver@mec.com</u>

DW/





Panhandle Properties, LLC P.O. Box 647 Artesia, NM 88211-0647

#### VIA CERTIFIED MAIL 7014 1820 0001 6619 1623 CERTIFIED RETURN RECEIPT MAIL

Dear Sir:

This letter will serve as a notice that Mack Energy Corporation has requested administrative approval from the NMOCD to Down Hole Commingle production from the Bone Spring & Upper Wolfcamp in the Derrick Fee #1 located in Sec. 4 T23S R27E, 1675 FNL & 700 FEL, Eddy County, New Mexico.

Should you have any objection, it must be filed in writing within twenty (20) days from the date of this notice. The Division Director may approve the DHC application if no objection has been made within the 20 days after the application has been received.

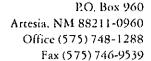
Sincerely,

Deana Weaver Production Clerk

dweaver@mec.com

analyeller

DW/





Loretta B. Hayes 309 Pecos River Drive Carlsbad, NM 88220

## VIA CERTIFIED MAIL 7014 1820 0001 6619 1630 CERTIFIED RETURN RECEIPT MAIL

Dear Sir:

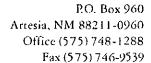
This letter will serve as a notice that Mack Energy Corporation has requested administrative approval from the NMOCD to Down Hole Commingle production from the Bone Spring & Upper Wolfcamp in the Derrick Fee #1 located in Sec. 4 T23S R27E, 1675 FNL & 700 FEL, Eddy County, New Mexico.

Should you have any objection, it must be filed in writing within twenty (20) days from the date of this notice. The Division Director may approve the DHC application if no objection has been made within the 20 days after the application has been received.

Sincerely,

Deana Weaver
Production Clerk
dweaver@mec.com

DW/





Kenneth E. Bindel 415 San Juan Manor Carlsbad, NM 88220

#### VIA CERTIFIED MAIL 7014 1820 0001 6619 1647 CERTIFIED RETURN RECEIPT MAIL

Dear Sir:

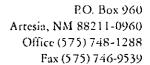
This letter will serve as a notice that Mack Energy Corporation has requested administrative approval from the NMOCD to Down Hole Commingle production from the Bone Spring & Upper Wolfcamp in the Derrick Fee #1 located in Sec. 4 T23S R27E, 1675 FNL & 700 FEL, Eddy County, New Mexico.

Should you have any objection, it must be filed in writing within twenty (20) days from the date of this notice. The Division Director may approve the DHC application if no objection has been made within the 20 days after the application has been received.

Sincerely,

Deana Weaver
Production Clerk
dweaver@mec.com

DW/





Kevin R. Decker 5138 Mt. St .Vrain Avenue Frederick, CO 80504

## VIA CERTIFIED MAIL 7014 1820 0001 6619 1654 CERTIFIED RETURN RECEIPT MAIL

Dear Sir:

This letter will serve as a notice that Mack Energy Corporation has requested administrative approval from the NMOCD to Down Hole Commingle production from the Bone Spring & Upper Wolfcamp in the Derrick Fee #1 located in Sec. 4 T23S R27E, 1675 FNL & 700 FEL, Eddy County, New Mexico.

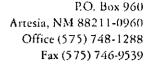
Should you have any objection, it must be filed in writing within twenty (20) days from the date of this notice. The Division Director may approve the DHC application if no objection has been made within the 20 days after the application has been received.

Sincerely,

Deana Weaver Production Clerk dweaver@mec.com

inaweduer

DW/





Southwest Petroleum Land Svc, LLC 1901 W. 4<sup>th</sup> Street Roswell, NM 88201

### VIA CERTIFIED MAIL 7014 1820 0001 6619 1661 CERTIFIED RETURN RECEIPT MAIL

Dear Sir:

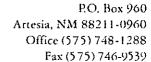
This letter will serve as a notice that Mack Energy Corporation has requested administrative approval from the NMOCD to Down Hole Commingle production from the Bone Spring & Upper Wolfcamp in the Derrick Fee #1 located in Sec. 4 T23S R27E, 1675 FNL & 700 FEL, Eddy County, New Mexico.

Should you have any objection, it must be filed in writing within twenty (20) days from the date of this notice. The Division Director may approve the DHC application if no objection has been made within the 20 days after the application has been received.

Sincerely,

Deana Weaver Production Clerk dweaver@mec.com

DW/





Geraldine Webber 1600 Newsom Ct., Pantego, TX 76013

### VIA CERTIFIED MAIL 7014 1820 0001 6619 1678 CERTIFIED RETURN RECEIPT MAIL

Dear Sir:

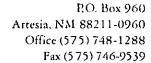
This letter will serve as a notice that Mack Energy Corporation has requested administrative approval from the NMOCD to Down Hole Commingle production from the Bone Spring & Upper Wolfcamp in the Derrick Fee #1 located in Sec. 4 T23S R27E, 1675 FNL & 700 FEL, Eddy County, New Mexico.

Should you have any objection, it must be filed in writing within twenty (20) days from the date of this notice. The Division Director may approve the DHC application if no objection has been made within the 20 days after the application has been received.

Sincerely,

Deana Weaver
Production Clerk
dweaver@mec.com

DW/





Bernice Browning 9659 W. Sierra Pinta Drive Peoria, AZ 85382-0906

#### VIA CERTIFIED MAIL 7014 1820 0001 6619 1685 CERTIFIED RETURN RECEIPT MAIL

Dear Sir:

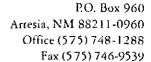
This letter will serve as a notice that Mack Energy Corporation has requested administrative approval from the NMOCD to Down Hole Commingle production from the Bone Spring & Upper Wolfcamp in the Derrick Fee #1 located in Sec. 4 T23S R27E, 1675 FNL & 700 FEL, Eddy County, New Mexico.

Should you have any objection, it must be filed in writing within twenty (20) days from the date of this notice. The Division Director may approve the DHC application if no objection has been made within the 20 days after the application has been received.

Sincerely,

Deana Weaver
Production Clerk
dweaver@mec.com

DW/





Gytha P. Bindel Herbert Bindel 2013 E. Wood Ave Carlsbad, NM 88220

### VIA CERTIFIED MAIL 7014 1820 0001 6619 1692 CERTIFIED RETURN RECEIPT MAIL

Dear Sir:

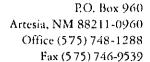
This letter will serve as a notice that Mack Energy Corporation has requested administrative approval from the NMOCD to Down Hole Commingle production from the Bone Spring & Upper Wolfcamp in the Derrick Fee #1 located in Sec. 4 T23S R27E, 1675 FNL & 700 FEL, Eddy County, New Mexico.

Should you have any objection, it must be filed in writing within twenty (20) days from the date of this notice. The Division Director may approve the DHC application if no objection has been made within the 20 days after the application has been received.

Sincerely, Deanaweaver

Deana Weaver Production Clerk dweaver@mec.com

DW/





Blackbird Royalties LLC 28 Haley Circle Roswell, NM 88201

### VIA CERTIFIED MAIL 7014 1820 0001 6619 1708 CERTIFIED RETURN RECEIPT MAIL

Dear Sir:


This letter will serve as a notice that Mack Energy Corporation has requested administrative approval from the NMOCD to Down Hole Commingle production from the Bone Spring & Upper Wolfcamp in the Derrick Fee #1 located in Sec. 4 T23S R27E, 1675 FNL & 700 FEL, Eddy County, New Mexico.

Should you have any objection, it must be filed in writing within twenty (20) days from the date of this notice. The Division Director may approve the DHC application if no objection has been made within the 20 days after the application has been received.

Sincerely,

Deana Weaver Production Clerk dweaver@mec.com

DW/





Kevin Conlin 25210 Jake Street Veneta, OR 97487

### VIA CERTIFIED MAIL 7014 1820 0001 6619 1715 CERTIFIED RETURN RECEIPT MAIL

Dear Sir:

This letter will serve as a notice that Mack Energy Corporation has requested administrative approval from the NMOCD to Down Hole Commingle production from the Bone Spring & Upper Wolfcamp in the Derrick Fee #1 located in Sec. 4 T23S R27E, 1675 FNL & 700 FEL, Eddy County, New Mexico.

Should you have any objection, it must be filed in writing within twenty (20) days from the date of this notice. The Division Director may approve the DHC application if no objection has been made within the 20 days after the application has been received.

Sincerely,

Deana Weaver Production Clerk dweaver@mec.com

a Weaver

DW/

#### McMillan, Michael, EMNRD

From: Deana Weaver <dweaver@mec.com>
Sent: Monday, May 11, 2015 10:13 AM

To: McMillan, Michael, EMNRD

Cc: Jerry Sherrell

Subject: FW: Derrick Fee #1 Bone Spring/Wolfcamp Split Data

Attachments: Den Spoon Water (2).pdf

#### Michael,

Mack Energy has perforated and produced some of our wells in the Carlsbad area. It was discovered that the bottom section of perforations were actually in the Wolfcamp formation. After meeting with Paul Kautz and Randy Dade to discuss this issue, we agreed to test one of the wells(Derrick Fee #1) and use this data for all wells within this area.

The water analysis for the Den SWD #1 and Spoon SWD #1 is attached.

#### Isolated Wolfcamp perfs, Bone Spring Production Only

| Date:  | Oil  | Gas | Water                 |
|--|------|-----|-----------------------|
| 3/22/2015  | 22   | 154 | *87                   |
| 3/23/2015  | 75   | 152 | 127                   |
| 3/24/2015  | 20   |     | 117                   |
| The second of th | .25  | 152 | 117<br>4% # 154 162 1 |
| 3/25/2015  | 22   | 161 | 119                   |
| 3/26/2015  | 25   | 134 | 111                   |
| 3/27/2015  | 22   | 140 | 141                   |
| 3/28/2015  | - 25 | 152 | 85                    |

#### Commingled Wolfcamp and Bone Spring

| Date:     | Oil                            | Gas                | Water               |
|-----------|--------------------------------|--------------------|---------------------|
| 4/30/2015 | 28                             | 153                | 146                 |
| FEVAVAGAE | Appropriate and the control of |                    |                     |
| 5/1/2015  | 经基础证据 电影                       | Fig. 123 40 Page 1 | 162                 |
| 5/2/2015  | 25                             | 161                | 236                 |
| 5/3/2015  | 25                             | 159                | 150                 |
|           |                                |                    | 7.30.43 <b>0</b> .3 |

#### Commingled Bone Spring and Wolfcamp Avg:

Avg: 25 Oil, 157 MCF, 173 Water

**Bone Spring Only Avg:** 

Avg: 24 Oil, 149 MCF, 112 Water

Avg: 96% Oil

Wolfcamp Only Avg:

Avg: 1 Oil, 8 MCF, 61 Water

Avg: 4% Oil

# State of New Mexico Energy, Minerals and Natural Resources Department

Susana Martinez Governor

David Martin
Cabinet Secretary

Brett F. Woods, Ph.D. Deputy Cabinet Secretary

Jami Bailey, Division Director Oil Conservation Division



Administrative Order DHC-4694 Order Date: September 2, 2014

Application Reference Number: pMAM1424137369

Mack Energy Corporation P. O. Box 960 Artesia, New Mexico 88211-0960

Attention: Deana Weaver

Derrick Fee Well No. 1 API No. 30-015-40817

Unit H, Section 4, Township 23 South, Range 27 East, NMPM

Eddy County, New Mexico

Pool Names:

CASS DRAW; BONE SPRING Oil 10380 FOREHAND RANCH; DELAWARE Oil 24670

Reference is made to your recent application for an exception to 19.15.12.9A. NMAC of the Division Rules and Regulations to permit the above-described well to commingle production from the subject pools in the wellbore.

It appearing that the subject well qualifies for approval for such exception pursuant to the provisions of 19.15.12.11A. NMAC, and since reservoir damage or waste will not result from such downhole commingling, and correlative rights will not be violated thereby, you are hereby authorized to commingle the production as described above and any Division Order which authorized the dual completion or otherwise required separation of the zones is hereby placed in abeyance.

In accordance with 19.15.12.11A.(6) NMAC, the production attributed to any commingled pool within the well shall not exceed the allowable applicable to that pool.

As per the application, the assignment of allowable and allocation of production from the well shall be based on the subtraction method. The total well production minus the Cass Draw; Bone Spring Pool production shall be assigned to the Forehand Ranch; Delaware Pool .

Administrative Order DHC-4693 Mack Energy Corporation September 2, 2014 Page 2 of 2

REMARKS: The operator shall notify the Division's district II office upon implementation of commingling operations.

Pursuant to 19.15.12.11B. NMAC, the commingling authority granted herein may be rescinded by the Division Director if conservation is not being best served by such commingling.

**JAMI BAILEY** 

Director

JB/mam

cc: New Mexico Oil Conservation Division – Hobbs

#### McMillan, Michael, EMNRD

From: Deana Weaver <dweaver@mec.com>

**Sent:** Monday, May 11, 2015 12:17 PM

To: McMillan, Michael, EMNRD

Cc: Jerry Sherrell

Subject: RE: Wind Fee Well No.1, and Derrick Fee Well No. 1 DHC applications

We haven't done anything with the Delaware pool. We received approval to DHC but the work has not been yet. Do I need to cancel those DHC order for the Cass Draw; Bone Spring & Forehand Ranch; Delaware?

From: McMillan, Michael, EMNRD [mailto:Michael.McMillan@state.nm.us]

**Sent:** Monday, May 11, 2015 11:53 AM

To: Deana Weaver

Subject: Wind Fee Well No.1, and Derrick Fee Well No. 1 DHC applications

#### Ms. Weaver:

For the Wind Fee Well No.1, and Derrick Fee Well No. 1 wells, they are presently Administratively approved for commingling in the Cass Draw; Bone Spring and Forehand Ranch; Delaware Pools. The new application has the Cass Draw; Bone Spring and Wildcat Bone Spring Pools.

What is Mack Energy doing with the Delaware Pools in these two wells?

Thank You

## Michael A. McMillan

Engineering and Geological Services Bureau, Oil Conservation Division 1220 South St. Francis Dr., Santa Fe NM 87505 O: 505.476.3448 F. 505.476.3462 Michael.mcmillan@state.nm.us