NEW MEXICO OIL CONSERVATION DIVISION

- Engineering Bureau -1220 South St. Francis Drive, Santa Fe, NM 87505



										 -
THI	S CHECK	CLIST IS M	ANDA1	ORY FOR ALL ADMINISTE WHICH REQUIRE PR					REGULATIONS	
Applica	ation A	eronym:	8 !	WHICH RECOIRE PR	OCESSING AT 1	HE DIVISION LL	VEL IN OATTAI	-	* * * * * * * * * * * * * * * * * * * *	
				Location [NSP-No	n-Standard F	roration Uni	it] [SD-Simul	taneous Dedic	ation]	
					TB-Lease Co			Lease Commin		
	-				- Off-Leasé S	torage] [C	DLM-Off-Leas	e Measuremen	t]	
			[WFX	-Waterflood Expans			intenance E			
				[SWD-Salt Water Dis					<u>.</u>	
	[E	OR-Qua	lified	Enhanced Oil Recov	ery Certifica	ition] [PPF	R-Positive Pro	oduction Respo	onse]	<i>:</i> '
[1]	TVPF	OFAD	DT T	CATION - Check Th	ose Which A	only for [A]				
[1]	1 1 1 1 1 1 1 1 1 1 1 1 1 1 1 1 1 1 1 1			eation - Spacing Unit			n			٠.
		[2 -]		NSL NSP						
			بحظ	1,02 L 1,01				•		
		Check	One	Only for [B] or [C]						
		[B]		nmingling - Storage	- Measureme	nt		**		
				DHC CTB	☐ PLC [□ PC □	OLS 🔲	OLM		
3		[C]	<u>Inj</u> e	ction - Disposal - Pro						٠٠.
	**;		Ш	WFX PMX	∐ SWD	☐ IPI ☐	EOR 🗌	PPR		
			- · ·	~ 10						
		[D]	Oth	er: Specify		<u> </u>				
ron:	NICOTETY	TO A DOY	ONT I		N 1- m/	· ·		T-4 A1		
[2]	NOTH			REQUIRED TO: - C			•	ot Apply		
		[A]	ш	Working, Royalty or	r Overnding:	Royally inter	est Owners			. :
		[B]	\Box	Offset Operators, Le	esseholders o	r Surface Ow	mer			
		[2]		Office Operators, IX		Suriace S.W		•	•	•
		[C]		Application is One	Which Requi	es Published	Legal Notice	,		
					1					
dj. G. H	Harry Harry	[D]		Notification and/or	Concurrent A	pproval by B	LM or SLO			
	\$ 16 h			U.S. Bureau of Land Managem	ent - Commissioner	of Public Lands, Sta	ate Land Office	er e la	* * * * * * * * * * * * * * * * * * * *	
3 1 1 1 1 1 1 1 1 1 1 1 1 1 1 1 1 1 1 1		[E]		For all of the above,	Proof of Not	ification or P	ublication is	Attached, and/o	or.	
		r—2							,	•
		F		Waivers are Attache	đ			•		
[3] (SUBMI	T ACC	URA	TE AND COMPLE	ETE INFOR	MATION R	EQUIRED 1	O PROCESS	THE TYPE	
. (OF AP	PLICA'	TIOI	INDICATED ABO	OVE.	tured that sur-	1 × 20 × 1911	•		
	_									
4] (CERTI	FICAT	ION	I hereby certify that	the informat	ion submitted	d with this ap	plication for ad	ministrative	7
pproval	is accu	rate an	d con	aplete to the best of r	ny knowledg	e. I also unde	erstand that n	o action will b	e taken on this	
pplication	on until	the req	uired	information and noti	fications are	submitted to 1	the Division.		elina ma	i,
ego e		Note:	Staten	nent must be completed	hv an Indhaldes	with manageri	ial and/or euron	vlenni nanosih:		
				mas so completed	-, an muruud	THE HIGHAY	aranaror super	visory capacity.		
		*		84				•		
Print or T	ype Nam	ie		Signature		Titl	e		Date	-
•	-								. — —	
										_
						e-ma	ail Address			



February 23, 2006

VIA FEDEX OVERNIGHT

XTO Energy Inc. hereby requests administrative approval for an unorthodox location for the above referenced well. Attached for your reference are the following exhibits:

- 1. Well location plat (NMOCD Form C-102)
- 2. Topographic map
- 3. Aerial photograph
- 4. Ownership map
- 5. Production map showing Dakota Formation Gas Production

The proposed location has been chosen due to both economical and environmental reasons. XTO Energy Inc.'s New Mexico Federal N 2F is the existing wellbore. It is more economical to produce the Morrison formation from an existing wellbore. In turn, the adverse effect on the surrounding surface will be reduced.

It should be noted XTO Energy has a 100% undivided interest in both the Dakota and Morrison formations of Section 17 and are not encroaching on any offset operator. Therefore, no other operators have been notified.

Mr. Michael E. Stogner New Mexico Oil Conservation Division New Mexico Federal N 2F February 23, 2006 Page Two

XTO Energy Inc. requests your administrative approval for the unorthodox location based on the above information. Should you need any additional information, please contact me at (817) 885-3091.

Yours truly,

Ryan O'Kelley

Associate Landman

Enclosures

REC'DISANJUAN

BETARLE 1825 N French Or Honde, N.M. 88216

State of New Mexico

MAR 2 4 2005 Form C-10 Revised Jane 10, 2003 Form C-108

DESTRICT B 1901 W. Grand Ave. Actesia, N.H. 89210

Energy, Minerals & Natural Resources Department OIL CONSERVATION DIVISION

Submet to Appropriate District Office
State brase - 4 Copies
Fee Lease - 3 Copies

DESTRUCT MI 1000 Rin Brokes Rd., Autoc. 8 M 97410

1239 South St. Francis Dr. Sunta Fe AM 87505

DISTRICT IN 1236 Smith "I Frances by Danta For 188 197895 11 AMENDED REPORT

58%)

WELL LOCATION AND ACREAGE DEDICATION PLAT 'AF' Kamber 30.045 101 L Property Code Property Same Well Bomber MEA Merce Elle (A) 15 TOperator House 341 OCRIO No Cicration.

10 Surface Location Section Per trom the Secretar South line The or not not *uwiiship Bance 1201 1217 Sees from the Kast West bore Cenuty 1 (157) (O N 18,48300 31.10 CAN HUAR

William Barrier Barrier

⁴ Bottom Hole Location II Different From Surface Lot lde Fort Iries the North/South line. III. or hat no Section Township Visition Book, West Trees Countr " (sussibilition four federated Acres tout or fuld: 19 (December) Paris 160

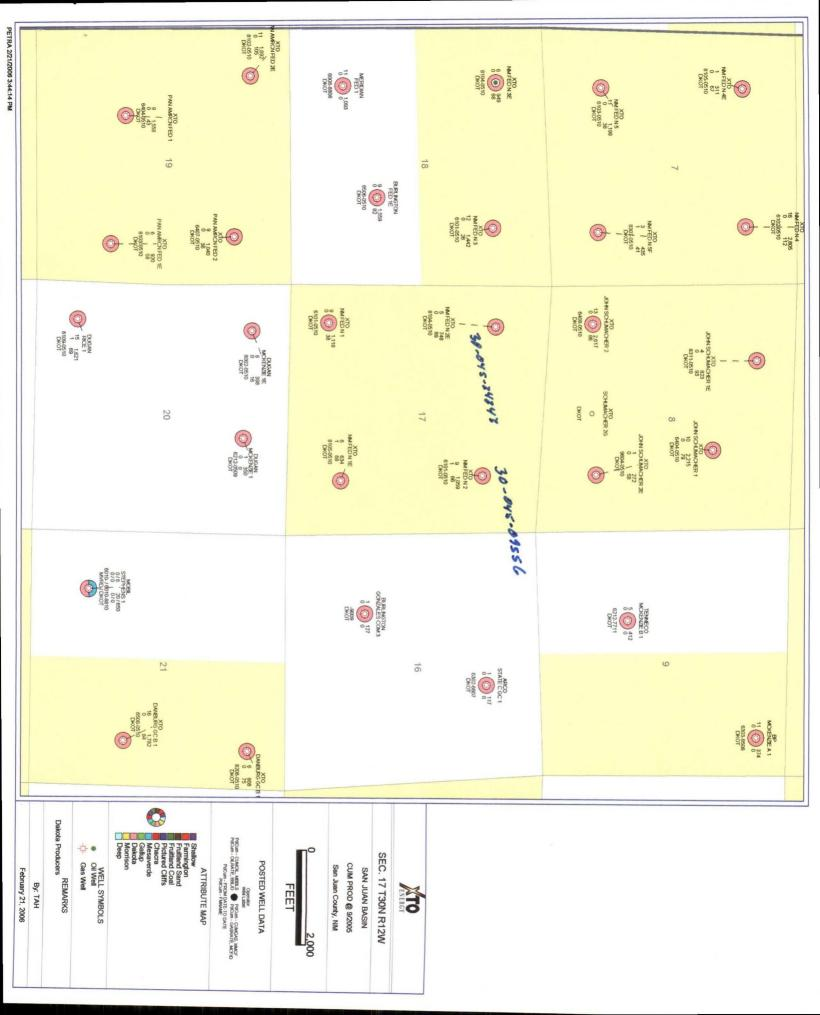
SO ALLOWABLE WILL BE ASSIGNED TO THES COMPLETION UNTIL ALL INTERESTS HAVE BEEN CONSOLIDATED OR A NOW STANDARD UNIT HAS BEED APPROVED BY THE DIVISION

er gegegen – geography gegege, egggen frieder in de sommen mennen in der besit alle en somme bleie i 18 – 18 aug de lage er gegen augste er en fleder blein dem de friede fra de sommen mennen en somme behande fr	OR A NOW STAN	en de la companya del companya de la companya del companya de la companya del la companya de la		The second state of the second second of the second
(4)	क्षान (जनकार) (१) ड १ वि. स्ट (जिस स्थाप	1 87 W O	201 - 1,00 and 1 - 12 - 3 - 1 - 2 - 2 - 12 - 3 - 3 - 3 - 3	17 OPERATOR CERTIFICATION I necessity territorial to confidence of the control of
. Cff - 4	.(1)	.00	11.1	is true ited complets to the last of my knowledge and lasts.
	0: 0: 0: 0:			hely h Small
	1651 P	160	17.1 4	Latin YESMOIL
		1111		Ragulatory Compliant Ta
e Al — Sid Ad E Chell — Temples,	sing 6 (in seption 2006) Cinciling (Bancala)			1/12/00
), j. 17	, , .		, , }	SURVEYOR CERTIFICATION I never terrify that the well location thanks on that place was inside from field note of artical versely made by me or water and taperers and that the source is true and country to the hour Account
2014 - F.S.	4 71 12	! j !*	:,:.•.	Conserve Noncons



SECTION PLAT OF 9 SQUARE MILES

STATE: N	lew Mexico		COUNTY:		San Juar	1		
PROSPECT:				, 	DATE:	: February	23, 2006	_
SECTION:	17	TOWNSHIP:	30 North		RANGE:	12 We	est	
SCALE: 1'=2000'		1 1 1 1 1 1 1 1 1 1 1 1 1 1 1 1 1 1 1 1		* 1		: : II		
ХТО	7	Well Location 1980' FNL &			Oil & Gas (Robert L. E Producer L	Bayless,		9 (TO
хто	18		×TO	17				16
Burlington Resc Oil & Gas Co.			хто		Four Star Oil & Gas Inc.	Conoco Phillips		uction Co.
					V	T.H. McElvain Oil & Gas LP		Conoco Phillips
хто	19		Dugan Production orporation	20				Co. . Vaught Jr. Resources




XTO ENERGY INC.

NM FEDERAL N No. 2F SEC. 17, T-30-N, R-12-W, N.M.P.M. SAN JUAN COUNTY, NEW MEXICO





NM FEDERAL N No. 2F



Feet 400



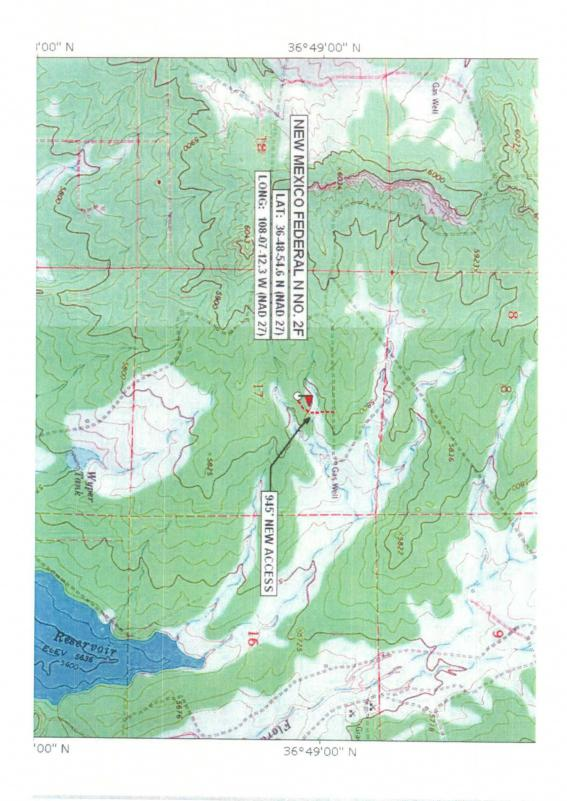
Surve

Daggett Enterprises, Inc. Surveying and Oil Field Services

P. O. Box 15068 Farmington, NM 87401 Phone (505) 326-1772 Fax (505) 326-6019

 PAGE 1 OF 1
 CADFILE: CR500AM1

 DRAWN BY: A.G.
 ROW#:CR500 | DATE: 02/20/06



DATE IN	SUSPENSE	ENGINEER	LOGGED IN	TYPE	APP NO.
, _					

ABOVE THIS LINE FOR DIVISION USE ONLY

NEW MEXICO OIL CONSERVATION DIVISION

- Engineering Bureau -1220 South St. Francis Drive, Santa Fe, NM 87505



		ADMINISTRATIVE APPLICATION CHECKLIST
TH	HIS CHECKLIST IS M	IANDATORY FOR ALL ADMINISTRATIVE APPLICATIONS FOR EXCEPTIONS TO DIVISION RULES AND REGULATIONS WHICH REQUIRE PROCESSING AT THE DIVISION LEVEL IN SANTA FE
Applic	[DHC-Dow	
[1]	TYPE OF AF	PPLICATION - Check Those Which Apply for [A] Location - Spacing Unit - Simultaneous Dedication NSL NSP SD
	Check [B]	Cone Only for [B] or [C] Commingling - Storage - Measurement DHC CTB PLC PC OLS OLM
	[C]	Injection - Disposal - Pressure Increase - Enhanced Oil Recovery WFX PMX SWD IPI EOR PPR
	[D]	Other: Specify
[2]	NOTIFICAT [A]	ION REQUIRED TO: - Check Those Which Apply, or □ Does Not Apply □ Working, Royalty or Overriding Royalty Interest Owners
	[B]	Offset Operators, Leaseholders or Surface Owner
	[C]	Application is One Which Requires Published Legal Notice
	[D]	Notification and/or Concurrent Approval by BLM or SLO U.S. Bureau of Land Management - Commissioner of Public Lands, State Land Office
	[E]	For all of the above, Proof of Notification or Publication is Attached, and/or,
	[F]	Waivers are Attached
[3]		CURATE AND COMPLETE INFORMATION REQUIRED TO PROCESS THE TYPE ATION INDICATED ABOVE.
[4] approv applica	al is <mark>accurate</mark> a	TION: I hereby certify that the information submitted with this application for administrative nd complete to the best of my knowledge. I also understand that no action will be taken on this quired information and notifications are submitted to the Division.
	Note:	Statement must be completed by an individual with managerial and/or supervisory capacity.
Print or	Type Name	Signature Title Date
		- Division - 1