DATE IN	5/13/16 SUSP	NSE ENGINEER ARL LOGGEDIN 5/16/16 TYPE NSL PLEL 16/3745104
		ABOVE THIS LINE FOR DMISION USE ONLY
		NEW MEXICO OIL CONSERVATION DIVISION - Engineering Bureau - 1220 South St. Francis Drive, Santa Fe, NM 87505
	•••	ADMINISTRATIVE APPLICATION CHECKLIST
Т	HIS CHECKLIST IS	WANDATORY FOR ALL ADMINISTRATIVE APPLICATIONS FOR EXCEPTIONS TO DIVISION RULES AND REGULATIONS WHICH REQUIRE PROCESSING AT THE DIVISION LEVEL IN SANTA FE
p pli	[DHC-Dov	andard Location] [NSP-Non-Standard Proration Unit] [SD-Simultaneous Dedication] vnhole Commingling] [CTB-Lease Commingling] [PLC-Pool/Lease Commingling] ool Commingling] [OLS - Off-Lease Storage] [OLM-Off-Lease Measurement] [WFX-Waterflood Expansion] [PMX-Pressure Maintenance Expansion] NSL ~7421 [SWD-Salt Water Disposal] [IPI-Injection Pressure Increase]
	[EOR-Qu	alified Enhanced Oil Recovery Certification] [PPR-Positive Production Response] ECATION Check Those Which Apply for [A] ECG RESOURCES INC (#7377)
]	TYPE OF A [A]	PPLICATION - Check Those Which Apply for [A] Location - Spacing Unit - Simultaneous Dedication NAME: HAWK 26 FED NO. 710H Image: Simultaneous Dedication NAME: HAWK 26 FED NO. 710H Image: Simultaneous Dedication NAME: HAWK 26 FED NO. 710H Image: Simultaneous Dedication API: 30-025-42403
	Chec [B]	k One Only for [B] or [C] Commingling - Storage - Measurement DHC CTB PLC PC OLS OLM
	[C]	Comminging - Storage - Measurement DHC CTB PLC PC OLS OLM Injection - Disposal - Pressure Increase - Enhanced Oil Recovery Injection - Disposal - Pressure Increase - Enhanced Oil Recovery Injection - Disposal - Pressure Increase - Enhanced Oil Recovery WFX PMX SWD IPI EOR PPR Other: Specify Image: Check Those Which Apply, or Does Not Apply Image: Check Those Which Apply, or Does Not Apply Image: Check Those Which Apply, or Does Not Apply
	[D]	Other: Specify U
]	NOTIFICAT [A]	Working, Royalty or Overriding Royalty Interest Owners
	[B]	\square Offset Operators, Leaseholders or Surface OwnerPOOL: UPPER WOFCAM \square Offset Operators, Leaseholders or Surface Owner \square
	[C]	Application is One Which Requires Published Legal Notice $(\# 98092)$
	[D]	Notification and/or Concurrent Approval by BLM or SLO U.S. Bureau of Land Management - Commissioner of Public Lands, State Land Office
	[E]	For all of the above, Proof of Notification or Publication is Attached, and/or,
	[F]	Waivers are Attached
3]	SUBMIT AG	CURATE AND COMPLETE INFORMATION REQUIRED TO PROCESS THE TYPE

[3] SUBMIT ACCURATE AND COMPLETE INFORMATION RE OF APPLICATION INDICATED ABOVE.

Ĵ.

[4] **CERTIFICATION:** I hereby certify that the information submitted with this application for administrative approval is **accurate** and **complete** to the best of my knowledge. I also understand that **no action** will be taken on this application until the required information and notifications are submitted to the Division.

	nent must be completed by an	i individual with mana		pacity. 5/12/16
Jordan L. Kessler		· p	Attorney	<u> </u>
Print or Type Name	Signature	V	Title	Date /
	1		jlkessler@hollandha	rt.com
			e-mail Address	



Jordan L. Kessler Associate Phone (505) 988-4421 Fax (505) 983-6043 jikessler@hollandhart.com

May 12, 2016

VIA HAND DELIVERY

, ۰

)

David Catanach Oil Conservation Division New Mexico Department of Energy, Minerals and Natural Resources 1220 South Saint Francis Drive Santa Fe, New Mexico 87505 RECEIVED OCD 1011 MAY 12 P 2: 28

Re: Application of EOG Resources, Inc. for administrative approval of an unorthodox well location for its Hawk 26 Fed No. 710H Well in the E/2 E/2 of Section 35, Township 24 South, Range 33 East, N.M.P.M., Lea County, New Mexico.

Dear Mr. Catanach:

EOG Resources, Inc. (OGRID No. 7377) seeks administrative approval of an unorthodox well location for its **Hawk 26 Fed No. 710H Well** which is located within the Upper Wolfcamp Pool WC-025-G09-S2433361 (Pool Code 98092) underlying Section 35, Township 24 South, Range 33 East, N.M.P.M., Lea County, New Mexico. This well will be drilled from a <u>surface location 500 feet from the South line and 685 feet from the East line (Unit P) of Section 26</u>. The upper most perforation will be located <u>10 feet from North line and 380 feet from the East line (Unit A)</u> and the <u>lower most perforation will be 330 feet from the South line and 380 feet from the East line of Section 35 (Unit P)</u>. Since this acreage is governed by the Division's statewide rules which provides for wells to be located no closer than 330 feet to the outer boundary of the spacing unit, the completed interval for this well will be unorthodox because it is closer than 330 feet to the northern and northeastern boundaries of the project area. Approval of the unorthodox completed interval will allow for efficient spacing of horizontal wells and thereby prevent waste.

Exhibit A is a draft Well Location and Acreage Dedication Plat (Form C-102), which shows that the completed interval of the proposed Hawk 26 Fed No. 710H Well encroaches on the spacing and proration units to the North and Northeast.

Exhibit B is a land plat for Section 35 and the surrounding sections that shows the proposed **Hawk 26 Fed No. 710H Well** in relation to adjoining units and existing wells.

Holland & Hart LLP

Phone [505] 988-4421 Fax [505] 983-6043 www.hollandhart.com

110 North Guadalupe Suite 1 Santa Fe, New Mexico 87501 Mailing Address P.O. Box 2208 Santa Fe, NM 87504-2208

Aspen Boulder Carson City Colorado Springs Denver Denver Tech Center Billings Boise Cheyenne Jackson Hole Las Vegas Reno Salt Lake City Santa Fe Washington, D.C. O



ł

EOG is the sole operator and mineral lessee of the federal lease covering the S/2 SE/4 of Section 26 and the SW/4 of Section 25. Accordingly, there are no parties affected by the encroachment to the North or Northeast. Nonetheless, a copy of this application has been provided to the Bureau of Land Management-Carlsbad Field Office.

Your attention to this matter is appreciated.

Sincerely,

-A.

Jordan L. Kessler ATTORNEY FOR EOG RESOURCES, INC.

cc: Bureau of Land Management 620 E. Green Street Carlsbad, NM 88220 District I 1625 N. French Dr., Hobbs, NM 88240 Phone (175) 393-6161 Fax (575) 303-0720 <u>District III</u> 8115 First SL, Artesia, NM 88210 Phone (375) 748-128 Fax (575) 748-0720 <u>District III</u> 1000 Rus Brazon Rond, Arnex, NM 87410 Phone (505) 334-6178 Fax, (505) 334-6170 <u>District IV</u> 1220 S. & Francis Dr., Sante Fe, NM 87505 Phone (505) 476-3460 Fax (505) 476-3462

. . .

State of New Mexico Energy, Minerals & Natural Resources Department OIL CONSERVATION DIVISION 1220 South St. Francis Dr. Sante Fe, NM 87505

FORM C-102 Revised August 1, 2011 Submit one copy to appropriate District Office

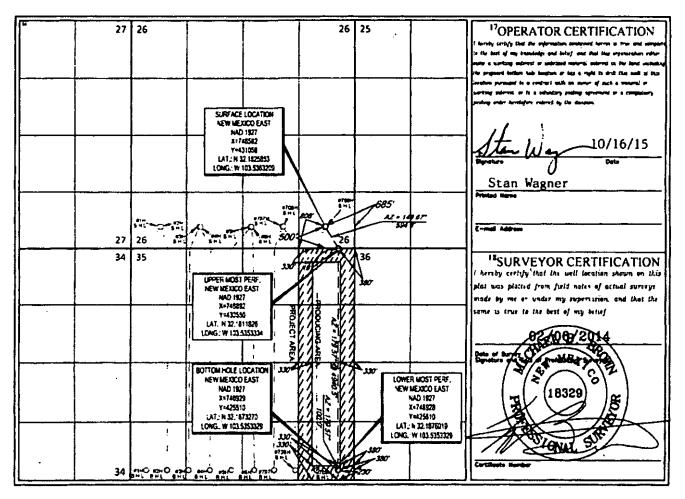
AMENDED REPORT

WELL LOCATION AND ACREAGE DEDICATION PLAT

	API Number			³ Pool Code			Pool Nan			
30-02	25-4240	3		98092 WC-025 G-09 S243336I; Upper Wo						
Property (31417	1				HAWK 26			Well Number #710H		
OGRID					Ekvation 3538'					
7377	l			EU	G RESOUR 10 Surface Lo		·	·	3536	
Ul, or lot no. P	Section 26	Towaskip 24-S	Range 33-E	Lot Ide	Feet from the 500'	North/South line SOUTH	Feet from the 685'	East/West lune EAST	County LEA	

l'L or lot se. P	Section 35	Terreship 24-S	Range 33-E	Lei Ma	Feet from the 230'	North-South line SOUTH	Feet from the 380"	EAST EAST	LEA
¹⁷ Dedicated Acres 160.00	¹³ Jaiat ar l	ufilit ¹¹ Ce	esolidation Co	le ¹³ Ord	er No.				

No allowable will be assigned to this completion until all interests have been consolidated or a non-standard unit has been approved by the division.



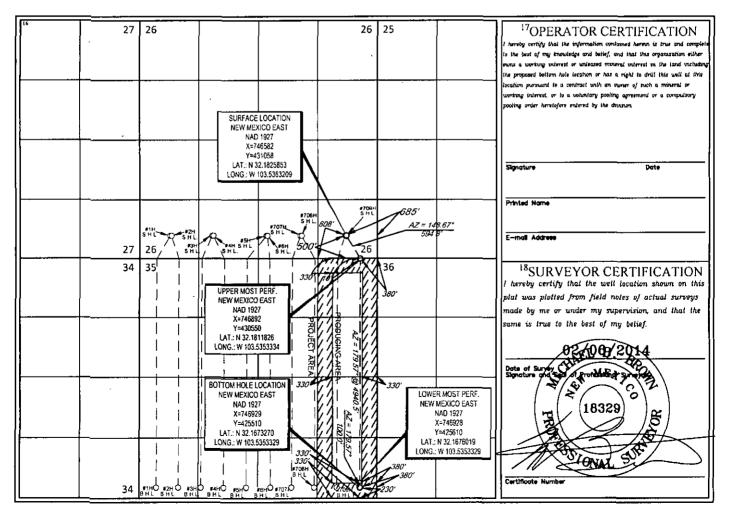
District 1 1625 N. French Dr., Hobbs, NM \$8240 Phone: (575) 393-6161 Fax: (575) 393-0720 District 11 811 S. First St., Artesia, NM 88210 Phone: (575) 748-1283 Fax: (575) 748-9720 District 111 1000 Rio Brazos Road, Aztec, NM 87410 Phone: (505) 334-6178 Fax: (505) 334-6170 District IV 1220 S. E. Francis Dr., Sante Fe, NM 87505 Phone. (505) 476-3460 Fax: (505) 476-3462 State of New Mexico Energy, Minerals & Natural Resources Department OIL CONSERVATION DIVISION 1220 South St. Francis Dr. Sante Fe, NM 87505 FORM C-102 Revised August 1, 2011 Submit one copy to appropriate District Office

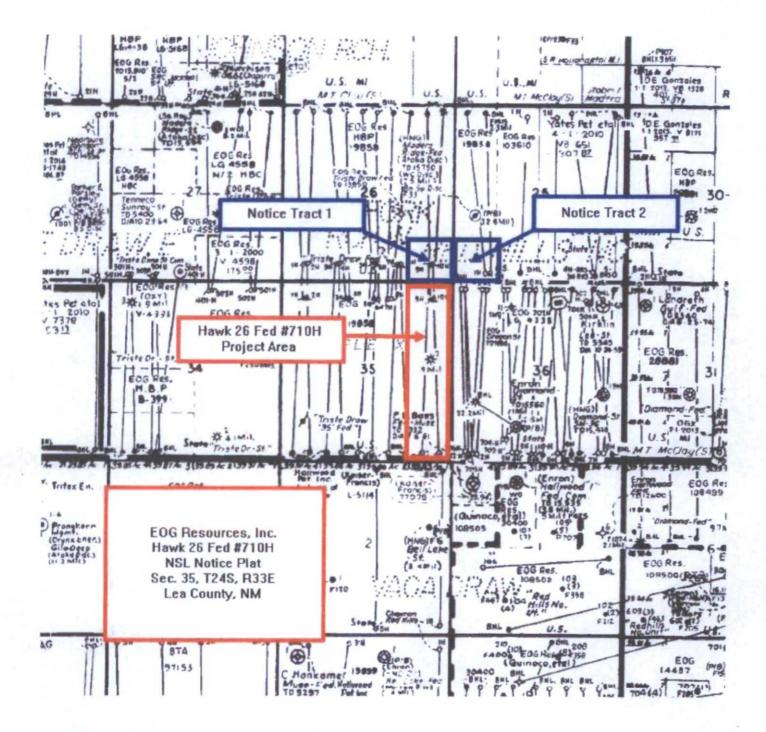
AMENDED REPORT

		М	/ELL LC	CATIO	N AND ACR	EAGE DEDIC	ATION PLA	Т	
	API Numbe	T		² Pool Code			³ Pool Na	me	
⁴ Property C	lotte		<u> </u>		⁵ Property N HAWK 26				Well Number #710H
⁷ OGRID N	lo,			EC	[®] Operator N DG RESOUR				'Elevation 3538'
					¹⁰ Surface Lo	ocation			
UL or lot no.		Township	Range	Lot Idn		North/South line	Feet from the	East/West line	
P	26	24–S	33-E		500'	SOUTH	685'	EAST	LEA

UL or lot no.	Section	Township	Range	Lot Idn	Feet from the 230'	North/South line	Feet from the	East/West line	County
P	35	24-S	33-E	—		SOUTH	380 [°]	EAST	LEA
¹² Dedicated Acres 160.00	¹³ Joint or l	nfill ¹⁴ Co	nsolidation Cod	le ^{[3} Ord	er No.				

No allowable will be assigned to this completion until all interests have been consolidated or a non-standard unit has been approved by the division.





. · · `

Lowe, Leonard, EMNRD

From:	Lowe, Leonard, EMNRD
Sent:	Thursday, May 26, 2016 2:00 PM
То:	'Jordan L. Kessler'
Cc:	McMillan, Michael, EMNRD; Goetze, Phillip, EMNRD; Jones, William V, EMNRD; Brown,
Subject:	Maxey G, EMNRD; Kautz, Paul, EMNRD; 'lisa@rwbyram.com'; 'jglover@blm.gov'; 'scaffey@blm.gov'; 'jstovall@blm.gov' NSL - 7420 (Hawk 26 FED No. 709 H) & NSL - 7421 (Hawk 26 FED No. 710 H)_35 24S 33E, Lea County
Importance:	High

Ms. Jordan Kessler,

The following permits has been issued and will soon be available on the Division's web site: <u>http://ocdimage.emnrd.state.nm.us/imaging/WellFileCriteria.aspx</u>

NSL-7420

EOG Resources, Inc. API: 30-025-42402 WELL: Hawk 26 FED No. 709 H, Lea County

NSL-7421

EOG Resources, Inc. API: 30-015-42403 WELL: Hawk 26 FED No. 710 H, Lea County

Leonard Lowe

Engineering Bureau Oil Conservation Division Energy Minerals and Natural Resources Department 1220 South St. Frances Santa Fe, New Mexico 87004 Office: 505-476-3492 Fax: 505-476-3462 E-mail: <u>leonard.lowe@state.nm.us</u> Website: <u>http://www.emnrd.state.nm.us/ocd/</u>