	2/0/11	
	114117	
۱.	DATÉ IN 🤼 🖊 🖊	÷

SUSPENSE

ENGINEER

NEW MEXICO OIL CONSERVATION DIVISION

- Engineering Bureau -

1220 South St. Francis Drive, Santa Fe, NM 87505



	_	,,,,,,	 ••				~			_			•				 		
•		, -	 	 							-,-,				,		 	ALLEGA AND STATES	
-			 										_				 		_
		4700	 ~~ 4	 	IOTO A	T4 (F	40011	~ * -	~~~		~ F\/	COT	~	TO'0	11 /101	0 A i DI	 ALIDE	SECTION AT16	~ •

TYPE OF APPLICATION - Check Those Which Apply for [A] [A] Location - Spacing Unit - Simultaneous Dedication NSL NSP SD Check One Only for [B] or [C] [B] Commingling - Storage - Measurement DHC CTB PLC DC OLS OLM [C] Injection - Disposal - Pressure Increase - Enhanced Oil Recovery WFX PMX SWD PPR	+ 5	cation Acronym [NSL-Non-Star [DHC-Down [PC-Po	ANDATORY FOR ALL ADMINISTRATIVE APPLICATIONS FOR EXCEPTIONS TO DIVISION RULES AND REGULATIONS WHICH REQUIRE PROCESSING AT THE DIVISION LEVEL IN SANTA FE s: ndard Location] [NSP-Non-Standard Proration Unit] [SD-Simultaneous Dedication] nhole Commingling] [CTB-Lease Commingling] [PLC-Pool/Lease Commingling] ol Commingling] [OLS - Off-Lease Storage] [OLM-Off-Lease Measurement] [WFX-Waterflood Expansion] [PMX-Pressure Maintenance Expansion] [SWD-Salt Water Disposal] [IPI-Injection Pressure Increase] lifted Enhanced Oil Recovery Certification] [PPR-Positive Production Response]
[B] Commingling - Storage - Measurement DHC	[1]	TYPE OF AP	PLICATION - Check Those Which Apply for [A] Location - Spacing Unit - Simultaneous Dedication
WFX PMX SWD IPI EOR PPR			Commingling - Storage - Measurement
NOTIFICATION REQUIRED TO: - Check Those Which Apply, or Does Not Apply [A]		[C]	
 [A]		[D]	Other: Specify
[C] Application is One Which Requires Published Legal Notice [D] Notification and/or Concurrent Approval by BLM or SLO U.S. Bureau of Land Management - Commissioner of Public Lands. State Land Office [E] For all of the above, Proof of Notification or Publication is Attached, and/or,	[2]		
[D] Notification and/or Concurrent Approval by BLM or SLO U.S. Bureau of Land Management - Commissioner of Public Lands, State Land Office [E] For all of the above, Proof of Notification or Publication is Attached, and/or,		[B]	Offset Operators, Leaseholders or Surface Owner
[E] For all of the above, Proof of Notification or Publication is Attached, and/or,		[C]	Application is One Which Requires Published Legal Notice
[E] For all of the above, Proof of Notification or Publication is Attached, and/or,		[D]	Notification and/or Concurrent Approval by BLM or SLO U.S. Bureau of Land Management - Commissioner of Public Lands, State Land Office
[F] Waivers are Attached		[E]	보 <u>는 하는 하는 사람들은 사용하는 하는 하는 하는 하는 한 분</u> 하는 하나 하는 것이 되었다. 하는 하는 하는 사람들이 되었다.
		[F]	☐ Waivers are Attached

SUBMIT ACCURATE AND COMPLETE INFORMATION REQUIRED TO PROCESS THE TYPE OF APPLICATION INDICATED ABOVE.

CERTIFICATION: I hereby certify that the information submitted with this application for administrative approval is accurate and complete to the best of my knowledge. I also understand that no action will be taken on this application until the required information and notifications are submitted to the Division.

Note: Statement must be completed by an individual with managerial and/or supervisory capacity.

Title



Jordan L. Kessler Associate Phone (505) 954-7286 Fax (505) 983-6043 JLKessler@hollandhart.com

February 24, 2017

NSL-7515

VIA HAND DELIVERY

David Catanach
Oil Conservation Division
New Mexico Department of Energy,
Minerals and Natural Resources
1220 South Saint Francis Drive
Santa Fe, New Mexico 87505

APH 30 - 025 - 43525

Re: Application of EOG Resources, Inc. for administrative approval of an unorthodox well location for its Rattlesnake 28 Fed Com No. 707H Well in the E/2 W/2 of Section 28 and the E/2 W/2 of Irregular Section 33 (Lot 3 and NE/4 NW/4), Township 26 South, Range 33 East, N.M.P.M., Lea County, New Mexico.

Dear Mr. Catanach:

EOG Resources, Inc. (OGRID No. 7377) seeks administrative approval of an unorthodox well location for its **Rattlesnake 28 Fed Com No. 707H Well** to be completed within the WC-025 G-09 S263327G; Upper Wolfcamp (Pool Code 98097) underlying Section 28 and irregular section 33,¹ Township 26 South, Range 33 East, N.M.P.M., Lea County, New Mexico. While drilling, a portion of the wellbore deviated from the projected course. A portion of the completed interval will therefore be unorthodox, as set forth below.

This well was drilled from a surface location 759 feet from the North line and 1,965 feet from the West line (Unit C) of Section 28. The upper most perforation will be located 330 feet from North line and 1,662 feet from the West line (Unit C) of Section 28 and the lower most perforation will be 330 feet from the South line and 1,616 feet from the West line (Lot 3) of irregular Section 33. As illustrated on Exhibit A, a portion of the completed interval in Unit N of Section 28 and Unit C and Lot 3 of irregular Section 33 is outside of the producing area, and is therefore unorthodox. Since this acreage is governed by the Division's statewide rules which provides for wells to be located no closer than 330 feet to the outer boundary of the spacing unit, the completed interval for this well will be unorthodox because it is closer than 330 feet to the western and southwestern boundaries of the project area.

¹ Section 33 is along the Texas border and is an irregular section. The E/2 W/2 (Lot 3 and the NE/4 NW/4) is approximately 77.01 acres.



EOG owns a leasehold in three federal leases covering the W/2 of Section 36. Ownership is common throughout the W/2 of Section 28 and 33; however, the working interest owners have a different percent working interest in the E/2 W/2 of Section 28 and 33 and the W/2 W/2 of Sections 28 and 33 due to the configuration of the leases. EOG is the operator of two wells dedicated to the W/2 W/2 of Sections 28 and 33: the Rattlesnake 28 Fed Com No. 708H Well and the Rattlesnake 28 Fed Com No. 709H Well. Both wells have been drilled but not yet completed. The location of this well is unorthodox due to the course of the wellbore having deviated during drilling; however, approval of the unorthodox completed interval will allow EOG to use their preferred well spacing plan for horizontal wells in this area and thereby prevent waste.

Exhibit A is an as-drilled Well Location and Acreage Dedication Plat (Form C-102), which shows that the completed interval of the Rattlesnake 28 Fed Com No. 707H Well encroaches on the spacing and proration units to the West and Southwest.

Exhibit B is a land plat for Sections 28 and 33 and the surrounding sections that shows the proposed Rattlesnake 28 Fed Com No. 707H Well in relation to adjoining units and existing wells.

Exhibit C shows the configuration of the three federal leases in the W/2 of Sections 28 and 33.

Exhibit D is a list of the parties affected by the encroachment to the West and Southwest. EOG has provided notice to the interest owner in the affected tract to the West, despite the interest in the W/2 being identical, because the interest owners each own different percent working interests. Each of the parties listed on Exhibit C have been provided notice of this application by certified mail. A copy of this application has been provided to the New Mexico State Land Office and the Bureau of Land Management-Carlsbad Office.

Your attention to this matter is appreciated.

Sincerely,

Jordan L. Kessler

ATTORNEY FOR EOG RESOURCES, INC.

cc: Bureau of Land Management 620 E. Green Street Carlsbad, NM 88220 District I
1625 N. French Dr., Hobbs, NM 88240
Phone: (575) 393-6161 Fax: (575) 393-0720
District II
811 S. First St., Artesia, NM 88210
Phone: (575) 748-1283 Fax: (575) 748-9720
District III
1000 Rio Brazos Road, Aztec, NM 87410
Phone: (505) 334-6178 Fax: (505) 334-6170
District IV
1220 S. St. Francis Dr., Sante Fe, NM 87505

Phone: (505) 476-3460 Fax: (505) 476-3462

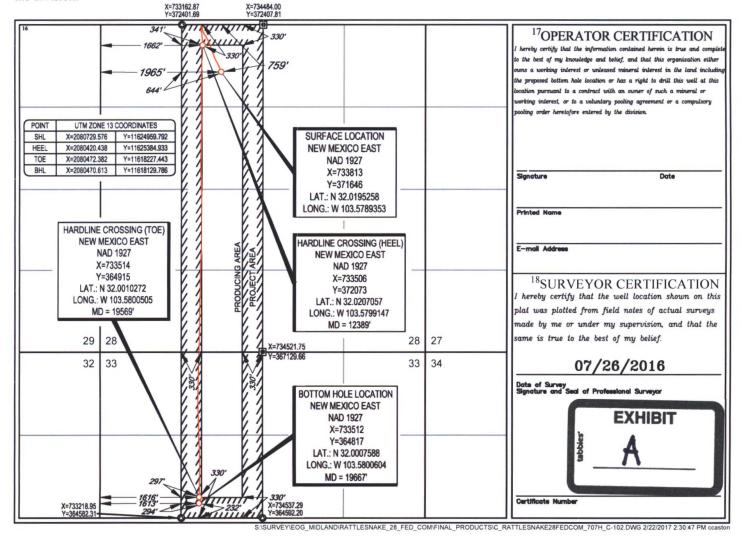
State of New Mexico
Energy, Minerals & Natural Resources
Department
OIL CONSERVATION DIVISION
1220 South St. Francis Dr.
Sante Fe, NM 87505

FORM C-102
Revised August 1, 2011
Submit one copy to appropriate
District Office

AMENDED	REPORT
---------	--------

		,	WELL LO	CATIO	N AND ACR	EAGE DEDIC	ATION PLA	Г	
,	API Number	r		² Pool Code			³ Pool Nar	ne	
⁴ Property Code Superfy Name Superfy Name RATTLESNAKE 28 FED COM #707H									
OGRID No. SOperator Name FOG RESOURCES, INC. Selevation 3243									
					¹⁰ Surface Lo	cation			
UL or lot no.	Section 28	Township 26-S	33-E	Lot Idn	Feet from the 759'	North/South line NORTH	Feet from the 1965'	East/West line WEST	LEA County
UL or lot ng.	Section 33	Township 26-S	33-E	Lot Idn	Feet from the 232'	North/South line SOUTH	Feet from the 1613'	East/West line WEST	LEA County
¹² Dedicated Acres 237.01	¹³ Joint or l	infill 140	Consolidation Cod	de 15Orde	r No.				

No allowable will be assigned to this completion until all interests have been consolidated or a non-standard unit has been approved by the division.



District 1
1625 N. French Dr. Hobbs, NN1 88240
Phone: (575) 393-6161 Fax: (575) 393-0720
District II
811 S. First St., Artesia, NM 88210
Phone: (575) 748-728
District III
1000 Rio Brazzos Road, Artec. NM 87410
Phone: (505) 334-6178 Fax: (505) 334-6170
District IV
1220 S. St. Francis Dr., Same Fe, NM 87505
Phone: (505) 476-3460 Fax: (505) 476-3462

State of New Mexico
Energy, Minerals & Natural Resour HOBBS OCD
Department
OIL CONSERVATION DIVISION JAN 03 2017
District Office
1220 South St. Francis Dr.

RECEIVED

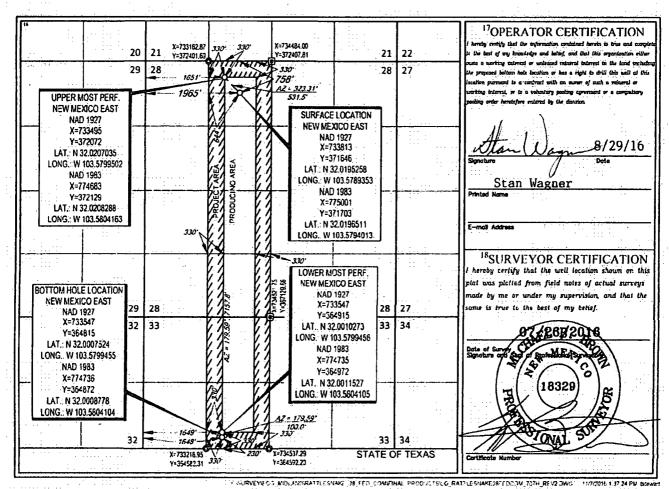
AMENDED REPORT

WELL LOCATION AND ACREAGE DEDICATION PLAT

Sante Fe, NM 87505

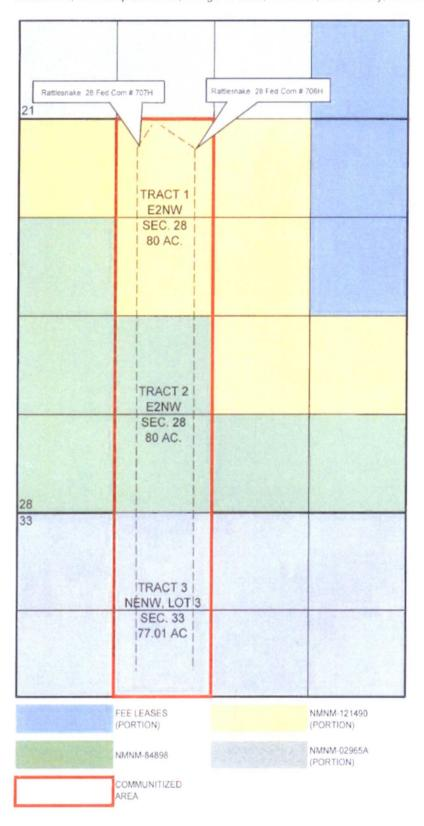
	Pl Number		7	¹ Pool Code			³ Pool Nam		
30-025-	43	425	9809	7 🗓 🔐	WC-(025 G - 09 S26	3327G; Uppe	r Wolfcamp	
Property Cod 315317	e			RATT	Property N LESNAKE 2	B FED COM			Vell Number #707H
OGRID No. 7377					Operator N G RESOUR	ame			'Elevation 3243'
					10 Surface Lo				
UL or fot no.	Section 28	Township 26-S	Range 33-E	Lot Idn	Feet from the 758'	North/South line NORTH	Feet from the 1965'	East/West line WEST	LEA
			 		,,,,,,,,,,,,,,,,,,,,,,,,,,,,,,,,,,,,,		•		
VI. or lot no.	Section 33	Township 26-S	Range 33-E	3 Idn	Feet from the 230'	North/South line SOUTH	Feet from the 1648'	East/West line WEST	LEA
Dedicated Acres 237.01	¹³ Joint or I	afill I*Con	solidation Code	15Order	No.			, (11, 11, 11, 11, 11, 11, 11, 11, 11, 1	117 (m. 1911) 1

No allowable will be assigned to this completion until all interests have been consolidated or a non-standard unit has been approved by the division.



EOG RESOURCES, INC. RATTLESNAKE 28 FED COM #707H UNORTHODOX LOCATION NOTICE TRACT PLAT TOWNSHIP 26 SOUTH RANGE 33 EAST, LEA COUNTY, NM 50 UP "Ammons & Mode edenald P20 State Stute Ailer H. Ammons, atal, Buttle Aze Runch IS. Buttle Axe Runch Buttle Aze Runch R. Roy D.E. Gottales Mow bourne CCY HB 3 . 7 - 2015 029 90, 99 JewellCullins, M.I. U, S. Battle Aze Ranch 20 - 2 i -Conaco EOG EUG Res HBP 12 1-2016 12 1 2016 02965 Aldridge Fed-E TD 45 TF ennece ulf-Little field hevron 5001 TRACT 2 FAC Battle U.S PHL U.S. PROJECT AREA Follo Aza Runch E Gariza es 12 1 4 90 4 7 5 <u>@</u> EOB . Tooth EQ6 Resc Chevron 21.2016 12 1-2016 M B F 27506 Hankamer Bottle Reach Battle Aze Ronch & Energen Df. Contailes Enserch) Holliesnake. Fed Yates P stes 105094 WATE 20 84 Rea Rite ·U.S. CA CanacaPhillips nevron 707H 02965 HBP TS1 374 16 MAR FINESTAL 97 MAC Bottle Ase Ranch . S. Year? U.S. 454.6 Ac. (Texaco) Zane Kirchne (S) H.M. Vo Trail Alle 6 Texaso Lunghan Anudorko TRACT 1 Che Anuderko (HM, Vo (Biair EPrice, etal) Madera 10 5189 DIA 10 + 1 + 61 HILLEN 17-1-2016 2-1-7016 DIA 6 18 . 23 Mode TDS2 4.8 Mil. (2018) (2018) N/2 DVA9-3 (Subdivided) Q. Rubio, at al O. Rubio, et al 2N Land & Cottle J. Verkooijen R. Friedl Anodorko EOG Res. **EXHIBIT** 12.1.2016 (2018) 12-31-2016 Chevran M.I.

To Communitization Agreement dated November 20, 2016 embracing the E2W2 Section 28 and NENW, Lot 3 Section 33, Township 26 South, Range 33 East, N.M.P.M, Lea County, New Mexico






Exhibit D

Tract 1:

RSC Resources, L.P. 6824 Island Circle Midland, Texas 79707 7015 3010 0001 8827 0973

Tract 2:

Bennett Easterling P.O. Box 188 Quemado, NM 87829 7015 0640 0003 5400 7376

Lance Sears Easterling 522 Harbart St Columbus, TX 78934 7015 0640 0003 5400 7383

Susan Easterling Swaim
P.O. Box 1014
Truth or Consequences, NM 87901
7015 0640 0003 5400 7390

Elizabeth Lucille Rectenwald 5320 Sandywood Court Carmichael, CA 95608 7015 0640 0003 5400 7406

Ross Easterling Mineral Holdings, LLC c/o: Ross Easterling 1625 Wagon Train Dr, SE Albuquerque, NM 87123 7015 0640 0003 5400 7413

Exxon Moblie Corp. c/o: XTO Energy, Inc 810 Houston St. Fort Worth, TX 76102 7015 0640 0003 5400 7420





Jordan L. Kessler Associate Phone (505) 954-7286 Fax (505) 983-6043 JLKessler@hollandhart.com

February 24, 2017

<u>VIA CERTIFIED MAIL</u> RETURN RECEIPT REQUESTED

TO AFFECTED PARTIES

Re: Application of EOG Resources, Inc. for administrative approval of an unorthodox well location for its Rattlesnake 28 Fed Com No. 707H Well in the E/2 W/2 of Section 28 and the E/2 W/2 of Irregular Section 33, Township 26 South, Range 33 East, N.M.P.M., Lea County, New Mexico.

Ladies and Gentlemen:

Enclosed is a copy of the above-referenced application which was filed with the New Mexico Oil Conservation Division on this date. Any objection to this application must be filed in writing within twenty days from this date with the applicant and the New Mexico Oil Conservation Division, 1220 South St. Francis Drive, Santa Fe, New Mexico, 87505. If no objection is received within this twenty-day period, this application may be approved administratively by the Division.

If you have any questions about this application, please contact the following:

Gavin Smith EOG Resources, Inc. (432) 686-3720 Gavin_Smith@eogresources.com

Sincerely,

Jordan L. Kessler

ATTORNEY FOR EOG RESOURCES, INC.

Lowe, Leonard, EMNRD

From:

Lowe, Leonard, EMNRD

Monday, April 17, 2017 4:37 PM Sent:

To: Jordan Kessler

Brown, Maxey G, EMNRD; Kautz, Paul, EMNRD; 'lisa@rwbyram.com'; 'jglover@blm.gov'; Cc:

McMillan, Michael, EMNRD; Jones, William V, EMNRD; Goetze, Phillip, EMNRD

APPROVED NSL-7515 Rattlesnake 28 Federal Com Well No. 707H, API #: 30-025-43525 **Subject:**

High Importance:

Ms. Jordan Kessler,

The following administrative order has been issued and will soon be available on the Division's web site: http://ocdimage.emnrd.state.nm.us/Imaging/Default.aspx

NSL-7515

EOG Resources, Inc.

API#: 30-025-43525

WELL: Rattlesnake 28 Federal Com Well No. 707H, Lea County

Leonard Lowe

Engineering Bureau

Oil Conservation Division

Energy Minerals and Natural Resources Department

1220 South St. Frances

Santa Fe, New Mexico 87004

Office: 505-476-3492 Cell: 505-930-6717 Fax: 505-476-3462

E-mail: leonard.lowe@state.nm.us

Website: http://www.emnrd.state.nm.us/ocd/