				Revised March 23, 2017
RECEIVED 6/6/17	REVIEWER JRL	TYPE NSL	APP.NO 17157	53879
76/27/17		OIL CONSERVATIO & Engineering Bur cis Drive, Santa Fe	n DIVISION reau –	
	ADMINISTRATI I IS MANDATORY FOR ALL AD REGULATIONS WHICH REQUIR		FOR EXCEPTIONS TO DIVISI	ON RULES AND
Applicant: EOG Resources, In Well Name: Hearns 34 State O	Com No 704H Well		OGRID Nu API:_ <i>30-0</i>	25-43720
Pool: Upper Wolfcamp (WC) (#98092 SUBMIT ACCURATE AN	() ID COMPLETE INFOR II	MATION REQUIRED INDICATED BELOW	LAMP	PE OF APPLICATION
B. Check one onlingling DHC	Cing Unit – Simultane NSP _{(PROJECT}	eous Dedication AREA) NSP (PROR Urement PC OLS	□OLM	
B. Royalty, ove C. Application D. Notification E. Surface owr	IRED TO: Check those tors or lease holders riding royalty owner equires published rand/or concurrent and/or concurrent and/or concurrent of the concurrent o	ers, revenue owners notice approval by SLO approval by BLM		FOR OCD ONLY Notice Complete Application Content Complete and/or,

3) **CERTIFICATION:** I hereby certify that the information submitted with this application for administrative approval is **accurate** and **complete** to the best of my knowledge. I also understand that **no action** will be taken on this application until the required information and notifications are submitted to the Division.

H. No notice required

Note Statement must be completed by an individual with managerial and/or supervisory capacity

	June 6, 2017
Jordan L Kessler ,	Date
Print or Type Name	· ·
,,	505-988-4421
	Phone Number
A P	jlkessler@hollandhart com
Signature	e-mail Address



Jordan L. Kessler Associate Phone (505) 954-7286 Fax (505) 983-6043 JLKessler@hollandhart.com

June 6, 2017

VIA HAND DELIVERY

David Catanach
Oil Conservation Division
New Mexico Department of Energy,
Minerals and Natural Resources
1220 South Saint Francis Drive
Santa Fe, New Mexico 87505

20.7

Re: Application of EOG Resources, Inc. for administrative approval of an unorthodox well location for its Hearns 34 State Com No. 704H Well in the W/2 W/2 of Section 27 and the W/2 W/2 of Section 34, Township 24 South, Range 33 East, N.M.P.M., Lea County, New Mexico.

API 井 30-025-43720

Dear Mr Catanach

EOG Resources, Inc (OGRID No 7377) seeks administrative approval of an unorthodox well location for its Hearns 34 State Com No. 704H Well to be completed within the WC-025 G-09 S243336I, Upper Wolfcamp (Pool Code 98092) underlying Sections 27 and 34, Township 24 South, Range 33 East, N M P M, Lea County, New Mexico This well will be drilled from a surface location 300 feet from the South line and 1,386 feet from the West line (Unit N) of Section 34. The upper most perforation will be located 330 feet from South line and 1,289 feet from the West line (Unit M) of Section 34 and the lower most perforation will be 330 feet from the North line and 1,289 feet from the West line (Unit D) of Section 27. Since this acreage is governed by the Division's statewide rules which provides for wells to be located no closer than 330 feet to the outer boundary of the spacing unit, the completed interval for this well will be unorthodox because it is closer than 330 feet to the eastern, southeastern, and northeastern boundaries of the project area.

EOG is the 100 percent working interest owner in the E/2 W/2 of Section 34 EOG is the operator of two wells developing the E/2 W/2 of Section 34 the Hearns 27 State Com No 501H Well and the Hearns 27 State Com No 301H Well

EOG has permitted the Frazier 703H Well, which will develop the spacing unit comprised of the E/2 W/2 of Section 27 The E/2 W/2 of Section 27 has one additional owner besides EOG That owner is also a working interest owner in the subject well. That interest owner has been provided notice of EOG's request for an unorthodox location. Approval of the unorthodox completed



interval will allow EOG to use their preferred well spacing plan for horizontal wells in this area and thereby prevent waste

Exhibit A is a draft Well Location and Acreage Dedication Plat (Form C-102), which shows that the completed interval of the proposed Hearns 34 State Com No. 704H encroaches on the spacing and proration units to the East, Northeast, and Southeast

Exhibit B is a land plat for Sections 27 and 34 and the surrounding sections that shows the proposed **Hearns 34 State Com No. 704H** in relation to adjoining units and existing wells

Exhibit C is a list of the parties affected by the encroachment to the Northeast and East. As described above, EOG owns 100 percent of the interest in the E/2 W/2 of Section 34. There are no affected parties in the spacing units to the Southeast of the proposed well or in the W/2 E/2 of Section 34. Each of the parties listed on Exhibit C have been provided notice of this application by certified mail. A copy of this application has been provided to the New Mexico State Land Office.

Your attention to this matter is appreciated

Sincerely,

Jordan L Kessler

ATTORNEY FOR EOG RESOURCES, INC.

cc New Mexico State Land Office P.O Box 1148 Santa Fe, NM 87504 District J
1625 N French Dr., Hobbs, NM 88240
Phone. (575) 393-6161 Fax. (575) 393-0720
District II
811 S. First St., Artesia, NM 88210
Phone. (575) 748-1283 Fax. (575) 748-9720
District III
1000 Rio Brazos Road, Aztec, NM 87410
Phone. (505) 334-6178 Fax. (505) 334-6170
Petrict IV.

1220 S St. Francis Dr., Sante Fe, NM 87505 Phone (505) 476-3460 Fax (505) 476-3462

320

API Number

State of New Mexico
Energy, Minerals & Natural Resources
Department
OIL CONSERVATION DIVISION
1220 South St. Francis Dr.
Sante Fe. NM 87505

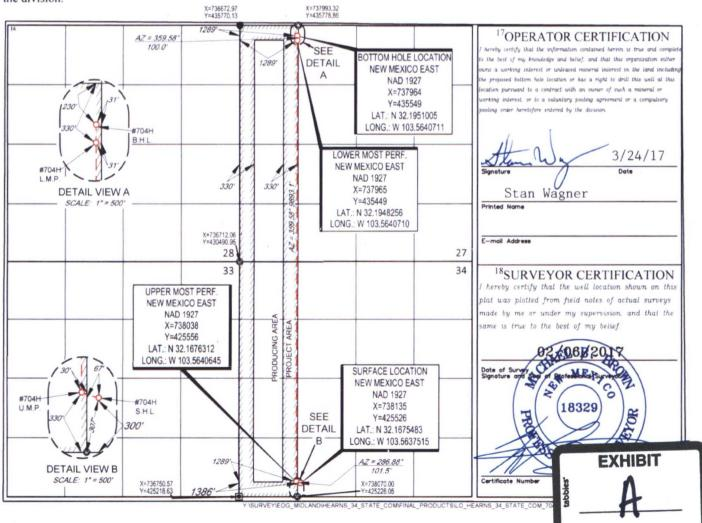
FORM C-102 Revised August 1, 2011 Submit one copy to appropriate District Office

AMENDED REPORT

WELL LOCATION AND ACREAGE DEDICATION PLAT

30-025-			9809	98092		WC-025 G-09 S243336I; Upper Wolfcamp				
⁴ Property (Code					operty Name 34 STATE COM			⁶ Well Number #704H	
7377	No.	*Operator Name EOG RESOURCES, INC.						Elevation 3457'		
					10 Surface Lo	cation				
UL or lot no.	Section 34	Township 24-S	33-E	Lot Idn	Feet from the 300'	North/South line SOUTH	Feet from the 1386'	East/West line WEST	LEA	
								-		
UL or lot no.	Section 27	Township 24-S	33-E	Lot Idn	Feet from the 230'	North/South line NORTH	Feet from the 1289'	WEST	LEA County	
12 Dedicated Acres	13 Joint or 1	Infill 14C	onsolidation Cod	ie 15 Orde	r No.					

No allowable will be assigned to this completion until all interests have been consolidated or a non-standard unit has been approved by the division.



EOG RESOURCES, INC. HEARNS 34 STATE COM #704H UNORTHODOX LOCATION NOTICE TRACT PLAT TOWNSHIP 24 SOUTH RANGE 33 EAST. LEA COUNTY. NM

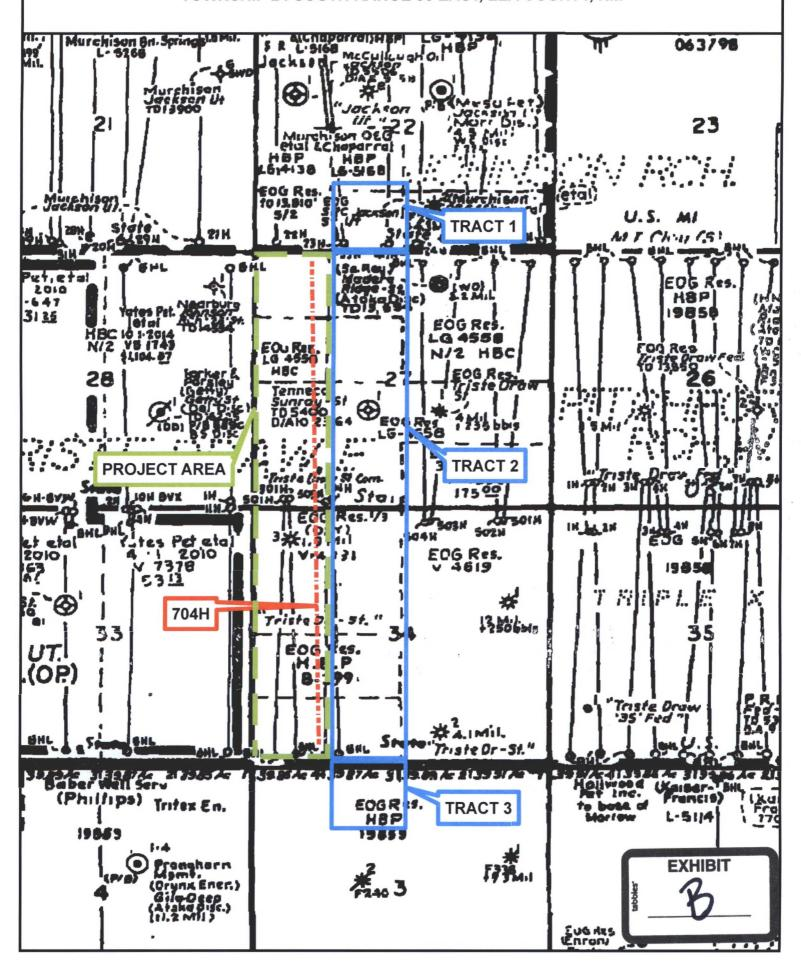


EXHIBIT - C

EOG/Hearns 34 State Com No. 704H Well Affected Parties

Tract 1

EOG Resources, Inc 5509 Champions Drive Midland, TX 79706 7016 3010 0001 1046 7524

Murchison Oil & Gas, Inc Legacy Tower One 7250 Dallas Parkway, Suite 1400 Plano, TX 75024 7016 3010 0001 1046 7531


Murchison Bone Springs Drilling Program 1, LLC 814 San Jacinto Boulevard, Suite 303
Austin, TX 78701
7016 3010 0001 1046 7548

MEC Petroleum Corporation P O Box 11265 Midland, TX 79702 7016 3010 0001 1046 7555

Pickens Southwest Energy, LLC 8117 Preston Road, Suite 260 Dallas, TX 75225 7016 3010 0001 1046 7562

Blue Water Energy Partners, L P P O Box 149 Graham, TX 76450 7016 3010 0001 1046 7579

David John Andrews 1015 Bee Cave Woods Dr , Suite 300A Austin, TX 78746 7016 3010 0001 1046 7586



Raptor Partnership Ltd 7001 Greenshores Dr Austin, TX 78730 7016 3010 0001 1046 7593

Duer Wagner, III 301 Commerce St, Suite 1830 Ft Worth, TX 76102 7016 3010 0001 1046 7609

Mesa Southwest Energy, LLC 8117 Preston Rd, Suite 260 Dallas, TX 75225 7016 3010 0001 1046 7616

Samson Resource Company 15 East 5th St , Suite 1000 Tulsa, OK 74103 7016 3010 0001 1046 7623

Southland Royalty Company 400 West 7th Street Fort Worth, TX 76102 7016 3010 0001 1046 7630

Chaparral Energy, LLC 701 Cedar Lake Blvd Oklahoma City, OK 73114 7016 3010 0001 1046 7647

Headington Penn Corporation 7557 Rambler Rd , Suite 1100 Dallas, TX 75231 7016 3010 0001 1046 7654



Jordan L. Kessler Associate Phone (505) 954-7286 Fax (505) 983-6043 JLKessler@hollandhart.com

June 6, 2017

<u>VIA CERTIFIED MAIL</u> RETURN RECEIPT REQUESTED

TO AFFECTED PARTIES

Re: Application of EOG Resources, Inc. for administrative approval of an unorthodox well location for its Hearns 34 State Com No. 704H Well in the W/2 W/2 of Section 27 and the W/2 W/2 of Section 34, Township 24 South, Range 33 East, N.M.P.M., Lea County, New Mexico.

Ladies and Gentlemen

Enclosed is a copy of the above-referenced application which was filed with the New Mexico Oil Conservation Division on this date. Any objection to this application must be filed in writing within twenty days from this date with the applicant and the New Mexico Oil Conservation Division, 1220 South St. Francis Drive, Santa Fe, New Mexico, 87505. If no objection is received within this twenty-day period, this application may be approved administratively by the Division.

If you have any questions about this application, please contact the following

Gavin Smith EOG Resources, Inc (432) 686-3720 Gavin_Smith@eogresources.com

Sincerely,

Jordan L Kesslei

ATTORNEY FOR EOG RESOURCES, INC.

Lowe, Leonard, EMNRD

From:

Jordan L Kessler < JLKessler@hollandhart com>

Sent:

Thursday, June 29, 2017 3 46 PM

To:

Lowe, Leonard, EMNRD

Cc:

Jones, William V, EMNRD

Subject:

RE NSL APPLICATION Hearns 34 State Com No 704H

Hi Leonard,

COG Operating LLC owns a 32% contractual interest in the N/2 of Section 27 That means that they own an identical interest in the spacing unit for the Hearns 34 State Com No 704H (W/2 W/2 of 27) and the spacing unit that is being encroached on (E/2 W/2 of 27)

Thanks¹ IOrdan

From: Lowe, Leonard, EMNRD [mailto Leonard Lowe@state nm us]

Sent: Thursday, June 29, 2017 10 42 AM

To: Jordan L Kessler < JLKessler@hollandhart com>

Cc: Jones, William V, EMNRD < William V Jones@state nm us> Subject: NSL APPLICATION Hearns 34 State Com No 704H

Importance: High

Ms Jordan Kessler,

NSL application addition information requested

Who are the working interest in the E/2 W/2 of Section 27? You are seeking a project area of 31 feet from the line. If not 100%, please provide the percentage of ownership in that area

Further processing of your application is pending that additional information

I will be out of the office this afternoon (after $1\,00\,p$ m) and will not be in the office tomorrow, Friday, June 30^{th} . I will be in the office on Monday, July 3^{rd}

Thank you,

Leonard:Lowe

Engineering Bureau

Oil Conservation Division

Energy Minerals and Natural Resources Department

1220 South St. Frances

Santa Fe, New Mexico 87004

Office 505-476-3492 Cell. 505-930-6717

Fax: 505-476-3462

E-mail leonard lowe@state nm.us