

September 20, 2017

New Mexico Oil Conservation Division 1220 S. St. Francis Drive Santa Fe, NM 87505

RE: Bone Yard 11 Fee #16H NSL-7560 Amendment

To Whom It May Concern,

COG Operating LLC respectfully requests approval of a non-standard project area for the following wells:

Bone Yard 11 Fee #16H - API# 3001543999 SHL: 2373 FSL 2110 FWL, UL K, Sec 2, T20S, R25E BHL: 10 FSL 2310 FWL, UL N, Sec 11, T20S, R25E TVD: 3200'

An amendment is needed for this NSL due to the surface hole being moved to the West to avoid downhole collision with another well. The granting of this NSL will optimize the completed lateral length of this wellbore, reducing waste while protecting correlative rights, and improving well economics and increasing revenue to the State of New Mexico.

COG Operating LLC is the Operator in sections 2 & 11, T20S, R25E. McCombs Energy LLC, Et. Al., as nonoperating working interest owners of the leasehold in these sections and working interest owners of units C & B of section 14, T20S, R25E, have been sent notification via certified mail. Copies of said mail have been attached to this application.

Please contact me should you have any questions.

Sincerely,

Robyn Russell Regulatory Analyst COG Operating, LLC (432) 685-4385 Rrussell@concho.com

One Concho Center | 600 West Illinois Avenue | Midland, Texas 79701 | P 432.683.7443 | F 432.683.7441

			n and an and a second			
· · · · · · · · · · · · · · · · · · ·			n	· · · · · · · · · · · · · · · · · · ·		
		· · · ·:: · · · ·::	· · · · · · · · · · · · · · · · · · ·	· · · · · · · · · · · · · · · · · · ·	Revised March 23, 2017	
RECEIVED: 9/22/2017	REVIEWER: LRL	TYPE:	SI APP	Nº 17269	49781	
		ABOVE THIS TABLE FOR C		<u>11/201</u>		<u></u>
10/13/17		O OIL CONSEI	VATION DIV			
· · · · · · · · · · · · · · · · · · ·	- Geologic 220 South St. Fr	al & Engineer			(The second sec	
	220 30011 31. 11	uncis Drive, Su		0%200		
		ATIVE APPLICA				_ · ·.· :: _
	T IS MANDATORY FOR AL REGULATIONS WHICH RE			CEPTIONS TO DIVISIO L IN SANTA FE		
Applicant: COG Operating LI	.c	:	: :: 1.:		mber: ²²⁹¹³⁷	
Well Name: Bone Yard 11 Fo				API: ³⁰⁻⁰¹⁵⁻⁴³⁹		•
Pool: N. Seven Rivers; Glorieta-Y	(eso			_Pool Code	97565	
SUBMIT ACCURATE AN						
JUDIWIII ACCURATE AI		INDICATED BI		- 756C	and the second	
1) TYPE OF APPLICATIO	N: Check those	which apply for	:::: 			
A. Location – Spa	cing Unit – Simult	aneous Dedica	ition	· · · · · · · · · · · · · · · · · · ·	· · · · · · · · · · · · · · · · · · ·	· ·
			NSP (PRORATION UN	III)		
B. Check one on	ly for []] or []]		::	· · · · · · · · · · · · · · · · · · ·		
[1] Commingli	ng – Storage – M	easurement		• •		:
	CTB PI Disposal – Pressu		」OLS ∐O hanced Oil	,		
			EOR P			. : D
2) NOTIFICATION REQU	IIPED TO: Check	those which an	nlv		FOR OCD ONLY	•
A. 🔳 Offset opera	ators or lease hole	ders			Notice Complete	
	erriding royalty ov		owners		Application	
	requires publishe and/or concurre		SLO		Content	
E. Notification	and/or concurre			······································	Complete	
F. Surface own G. For all of the	ner e above, proof of	notification or	nublication i	s attached .c	nd/or	
H. No notice re		nonneanon or	poplication	s unucheu, c		
			مر الم مع الم			
3) CERTIFICATION: I he administrative appro						
understand that no	action will be tak	en on this appl			-	· · · · · · · ·
notifications are sub		· · · · · · · · · · · · · · · · · · ·		· · · · · · · · · · · · · · · · · · ·		:
Note: State	ement must be comple	led by an individual (with managerial a	Ind/or supervisory	capacity.	
			09/20/201	17		•
Robyn Russell		• • •	Date			
Print or Type Name		i.	•	:.:: 		· · ·
		· · · ·	(432) 685 Phone	-4385 Number	<u>.</u>	
	TUNAL	· · · · · · · · · · · · · · · · · · ·		@concho.com	· · ·	
Cignature			e-mail /	Address		:
						· .

District I 1625 N. French Dr., Hobbs, NM 88240 Phone: (575) 393-6161 Fax: (575) 393-0720 District II 811 S. First St., Artesia, NM 88210 Phone: (575) 748-1283 Fax: (575) 748-9720 District III 1000 Rio Brazos Road, Aztec, NM 87410 Phone: (505) 334-6178 Fax: (505) 334-6170 District IV 1220 S. St. Francis Dr., Santa Fc, NM 87505 Phone: (505) 476-3460 Fax: (505) 476-3462

State of New Mexico Energy, Minerals & Natural Resources Department OIL CONSERVATION DIVISION 1220 South St. Francis Dr. Santa Fe, NM 87505

Form C-102 Revised August 1, 2011 Submit one copy to appropriate District Office

AMENDED REPORT

WELL LOCATION AND ACREAGE DEDICATION PLAT											
API Number 2 Pool						³ Pool Name					
30-	015-43	999		97565		N. Seven Rivers; Glorieta-Yeso					
4Property Coo	le				5 Property Name				6 Well Number		
31513	0	BONE YARD 11 FEE 1								16H	
7 OGRID N	7 OGRID NO. 8 Operator Name								9	⁹ Elevation	
22913	57			CC	COG OPERATING, LLC					3423'	
¹⁰ Surface Location											
UL or lot no.	Section	Township	Range	Lot Idn	Feet from the	North/South line	Feet From the	East/W	est line	County	
K	2	20S	25E		2373	SOUTH	2110	WE	ST	EDDY	
¹¹ Bottom Hole Location If Different From Surface											
UL or lot no.	Section	Township	Range	Lot Idn	Feet from the	North/South line	Feet from the	East/W	est line	County	
N	11	20S	25E		10	SOUTH	2310	WE	ST	EDDY	
12 Dedicated Acres	13 Joint	or Infill 14 (Consolidation	Code 15 (Order No.						
240											

No allowable will be assigned to this completion until all interest have been consolidated or a non-standard unit has been approved by the division.

E			Ē			G			
16	I		1	1			GEODETIC DATA NAD 27 GRID - NM EAST	GEODETIC DATA NAD 83 GRID - NM EAST	¹⁷ OPERATOR CERTIFICATION
	LOT 4	LOT 3	1 10	T 2	LOT 1		SURFACE LOCATION	SURFACE LOCATION	I hereby certify that the information contained herein is true and complete
	i		1	1			N: 582630.5 - E: 462005.3 LAT: 32.6016956* N LONG: 104.4567114* W	N: 582691.1 - E: 503183.9 LAT: 32.6018090' N LONG: 104.4572301' W	to the best of my knowledge and belief, and that this organization either
	·		-	+		-	BOTTOM HOLE	BOTTOM HOLE	owns a working interest or unleased mineral interest in the land including
	1		i.	1			N: 574930.4 - E: 462152.7 LAT: 32.58052997* N	N: 574990.8 - E: 503331.4 LAT: 32.58064341* N	the proposed bottom hole location or has a right to drill this well at this
	1		1	1			LONG: 104.45620390' W	LONG: 104.45672233' W	location pursuant to a contract with an owner of such a mineral or working
0		1 2	2	!		_			interest, or to a voluntary pooling agreement or a compulsory pooling
	2110'	S. L.		l First Tal	ke Point:	θ	CORNER DATA NAD 27 GRID - NM EAST	CORNER DATA NAD 83 GRID - NM EAST	arder hereinfore entered by the division.
	+	t		1868' F	SL		A: FOUND BRASS CAP "1947" N: 574906.7 – E: 459843.2	A: FOUND BRASS CAP "1947" N: 574967.1 - E: 501021.9	Bignature Date
		<u></u>	2	2309' F\	WL		B: FOUND BRASS CAP "1947" N: 577592.0 - E: 459864.9	B: FOUND BRASS CAP "1947" N: 577652.5 - E: 501043.6	Robyn M. Russell Printed Name
	1	237	X	i			C: FOUND BRASS CAP "1947" N: 580276.9 - E: 459887.3	C: FOUND BRASS CAP "1947" N: 580337.4 - E: 501065.9	Printed Name
							D: FOUND BRASS CAP "1947" N: 582882.5 – E: 459896.7 E: FOUND BRASS CAP "1947"	D: FOUND BRASS CAP "1947" N: 582943.1 – E: 501075.3 E: FOUND BRASS CAP "1947"	Rrussell@concho.com
	T		1	1			N: 585504.1 - E: 459906.0 F: FOUND BRASS CAP "1947"	N: 585564.8 - E: 501084.6 F: FOUND BRASS CAP "1947"	
©			M			\bigcirc	N: 585511.7 - E: 462548.4 G: FOUND BRASS CAP "1947"	N: 585572.4 - E: 503727.0 G: FOUND BRASS CAP "1947"	¹⁸ SURVEYOR CERTIFICATION
Ğ	1	('21	1				N: 585520.8 - E: 465190.9 H: FOUND BRASS CAP "1947"	N: 585581.6 - E: 506369.6 H: FOUND BRASS CAP "1947"	I hereby certify that the well location shown on this
	-	ea (HORIZ.		1			N: 582874.9 - E: 465184.7 I: FOUND BRASS CAP "1947"	N: 582935.6 - E: 506363.4 I: FOUND BRASS CAP "1947"	plat was plotted from field notes of actual surveys
		Ar	1				N: 580229.1 – E: 465177.8 J: FOUND BRASS CAP "1947"	N: 580289.7 – E: 506356.6 J: FOUND BRASS CAP "1947"	made by me or under my supervision, and that the
	Area	Producing ¹ 7,703.50	1	i			N: 577584.2 – E: 465171.8 K: CALCULATED CORNER N: 574939.6 – E: 465164.4	N: 577644.7 – E: 506350.6 K: CALCULATED CORNER N: 575000.1 – E: 506343.1	same is true and correct to the best of my belief.
	ect	rodu 7,7U		1			L: FOUND BRASS CAP "1947" N: 574922.5 - E: 462503.3	L: FOUND BRASS CAP "1947" N: 574982.9 - E: 503682.0	3-08-2017
B	Project	-	ľ	į.		1	M: FOUND BRASS CAP "1947" N: 580253.1 - E: 462532.6	M: FOUND BRASS CAP "1947" N: 580313.6 - E: 503711.3	Date of Survey
			11	-		\bigcirc	CALCULATED POINTS	CALCULATED POINTS	Signature and Seal of Provening Survey
		E	1	ast Tal	ke Point:		1. N: 582880.6 - E: 461218.6 2. N: 582878.7 - E: 462540.5	2. N: 582939.3 - E: 503719.1	a se co inter
	t	'48	XI I	100' FS	_		3. N: 574914.6 - E: 461173.3	5. N: 574975.0 - E: 502551.9	19680
			- <u> </u> 2	2310' F	WL				The the to o
	+	io s	L	i					19680
		, /	1	L L					Certificate Number
	2310'	В. Н.	10'	Ì		R			S.L. CHANGE 8-10-17
A	3		N N					Job	No.: LS1601028R4



Memorandum

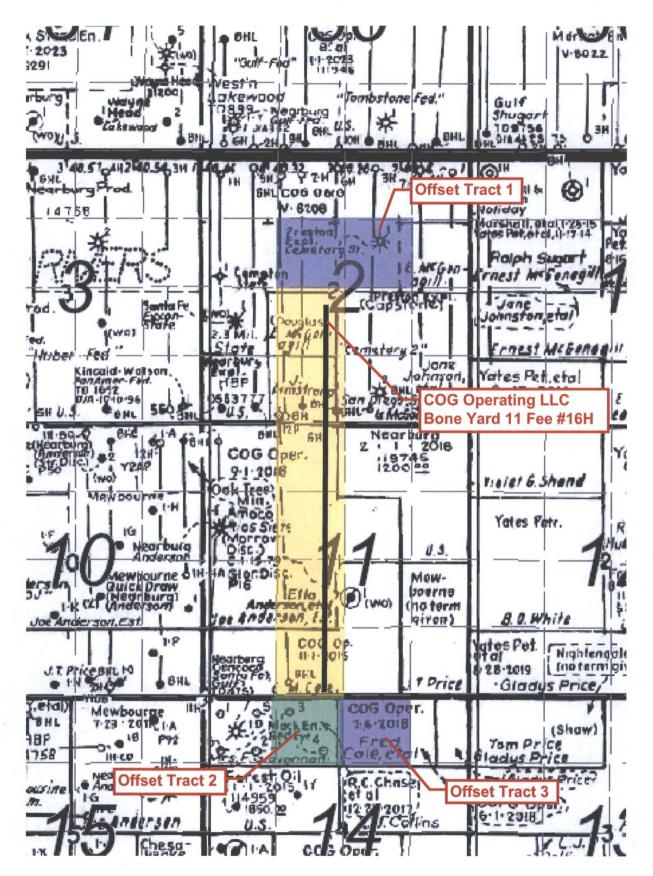
- To: Leonard Lowe Engineering Bureau New Mexico Oil Conservation Division
- From: Bryan Montgomery Reservoir Engineering Supervisor, NM Shelf Team COG Operating LLC

Date: August 23, 2017

Subject: Bone Yard 11 Fee #16H NSL-7560 Amendment Engineer Statement

COG Operating LLC (COG) is requesting a non-standard location exception (NSL) for this horizontal well to be able to access and drain Yeso reserves that would otherwise be left in the reservoir, thereby preventing waste of an economic resource. The Yeso is a very low permeability reservoir that does not sufficiently drain a great distance from wellbores and their hydraulic fractures. In addition, it would not be economical to try to access these reserves with a vertical well.

Bone Yard 11 Fee #16H Land Plat



Bone Yard 11 Fee #16H

.

Amended Application for Non-Standard Location NSL-7560

Notification List

Tract	Date Sent	Notification Sent to:	Receipt No.
NT: De			
Tract 1	8/28/2017	McCombs Energy LLC, 5599 San Felipe, Suite 1200, Houston, TX 77056	91-7199-9991-7036-0788-0647
Tract 1	8/28/2017	Marshall & Winston, Inc., PO Box 50880, Midland, TX 79710-0880	91-7199-9991-7036-0788-0630
Tract 1	8/28/2017	Apache Corporation, 303 Veterans Airpark Ln., Suite 600Midland, TX 79705	91-7199-9991-7036-0788-0654
Tract 1	8/28/2017	Hunt Cimarron LP, 500 N. Main, Suite 101, Roswell, NM 88201	91-7199-9991-7036-0788-0623
Tract 1	8/28/2017	Black Shale Minerals LLC, PO Box 2243, Longview, TX 75606-2243	91-7199-9991-7036-0788-0616
Tract 1	8/28/2017	Plains Production, Inc., 1601 SE 19th Street, Edmond, OK 73013	91-7199-9991-7036-0788-0609
Tract 1	8/28/2017	LR Energy, 8150 N. Central Expy., Suite 1605, Dallas, TX 75206	91-7199-9991-7036-0788-0593
Tract 1	8/28/2017	D2 Resources, LLC, PO Box 10187, Midland, TX 79701	91-7199-9991-7036-0788-0586
Tract 1	8/28/2017	Solis Energy, LLC, 242 Spring Park Dr., Suite C, Midland, TX 79705	91-7199-9991-7036-0788-0579
Tract 1	8/28/2017	Chisos Ltd., 670 Dona Ana Road, SW, Deming, NM 88030	91-7199-9991-7036-0788-0562
Tract 1	8/28/2017	Connacht, LLC, 9575 Katy Freeway, Suite 440, Houston, TX 77024	91-7199-9991-7036-0788-0555
Tract 1	8/28/2017	Partin Petroleum, 9831 Whithorn Drive, Houston, TX 77095	91-7199-9991-7036-0788-0548
and a second			
Tract 2	5/31/2017	Chase Oil Corporation, PO Box 1767, Artesia, NM 88211	Previously Notified for NSL-7560
Tract 2	5/31/2017	Robert C. Chase, PO Box 297, Artesia, NM 88211	Previously Notified for NSL-7560
Tract 2	5/31/2017	Ventana Minerals LLC, PO Box 359, Artesia, NM 88211	Previously Notified for NSL-7560
Tract 2	5/31/2017	DiaKan Minerals LLC, PO Box 693, Artesia, NM 88211	Previously Notified for NSL-7560
Tract 3	5/31/2017	Zanaida Ruth Griffin, 2808 Abingdon Pkwy., Birmingham, AL 35243	Previously Notified for NSL-7560
		Robert D. Cole, Trustee of the Robert D. and Tawnya J. Cole Revocable Trust	
Tract 3	5/31/2017	5414 70th Place, Lubbock, TX 79424	Previously Notified for NSL-7560
		Charles Lee Cole, Successor Trustee of the Oleta Mounts Cole Trust dated 7/10/1992	
Tract 3		3730 California Ave., Carmichael, CA 95608	Previously Notified for NSL-7560
Tract 3	5/31/2017	Charles Lee Cole and Margaret Kathleen Cole, 3730 California Ave., Carmichael, CA 95608	Previously Notified for NSL-7560
.	- /04 /00	Iris M. Harris, Successor Trustee of the Mildred V. Cole Living Trust, dated 6/7/1990	
Tract 3	5/31/2017	2208 Falling Springs Lane, Yukon, OK 73099	Previously Notified for NSL-7560
T	5/21/2017	David N. Harris and Iris M. Harris, Trustees of the David N. & Iris M. Harris Living Trust, UTA dated 10/16/2009	
Tract 3		2208 Falling Springs Lane, Yukon, OK 73099	Previously Notified for NSL-7560
Tract 3	L2/31/201/	Iris M. Harris, Trustee of the Nettie Louise Putman Trust, PO Box 850403, Yukon, OK 73085	Previously Notified for NSL-7560

CONCHO

Sent Certified Mail Receipt #: 91-7199-9991-7036-0788-0654

August 28, 2017

Apache Corporation 303 Veterans Airpark Ln., Suite 600 Midland, TX 79705

RE: Designation of a Non-Standard Location by COG Operating LLC Eddy County, New Mexico

To Whom It May Concern,

This letter is to advise you that COG Operating LLC has filed the enclosed Well Dedication and Acreage Plat (C-102) with the New Mexico Oil Conservation Division seeking to designate a non-standard location in Sections 2 & 11, T20S, R25E, Eddy County, New Mexico.

Should your company have any objection, it must be filed in writing within twenty (20) days from the date of this notice. Non response within the 20 day notice shall constitute an approval/waiver of protest to COG's non-standard location.

Please contact me should you have any questions.

Sincerely,

Robyn Russell Regulatory Analyst COG Operating, LLC (432) 685-4385 Rrussell@concho.com



Apache Corporation Ln., Suite 600 79705



August 28, 2017

Black Shale Minerals LLC PO Box 2243 Longview, TX 75606-2243

RE: Designation of a Non-Standard Location by COG Operating LLC Eddy County, New Mexico

To Whom It May Concern,

This letter is to advise you that COG Operating LLC has filed the enclosed Well Dedication and Acreage Plat (C-102) with the New Mexico Oil Conservation Division seeking to designate a non-standard location in Sections 2 & 11, T20S, R25E, Eddy County, New Mexico.

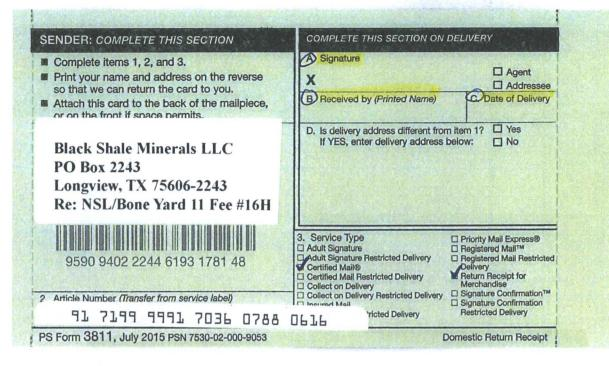
Should your company have any objection, it must be filed in writing within twenty (20) days from the date of this notice. Non response within the 20 day notice shall constitute an approval/waiver of protest to COG's non-standard location.

Please contact me should you have any questions.

Sincerely,

Robyn Russell Regulatory Analyst COG Operating, LLC (432) 685-4385 Rrussell@concho.com

1996 이전 소리에서 한 것은 것은 것이 있는 것은 것이 있는 것은 것이 있는 것이 같이 있는 것이 가지 않는 것이 있다. 이상 🖡 한 것 같은 것이 있는 것이 있는 것이 있는 것이 있는 것이 없는 것이 없다. 이 없는 것이 있





600 ONE W. ILLINOIS AVENUE CONCHO CENTER

MIDLAND, TX 79701

9T9D 892D 9ED2 T666 66T2 T6

Black Shale Minerals L PO Box 2243 Longview, TX 75606-2:



August 28, 2017

Chisos Ltd. 670 Dona Ana Road, SW Deming, NM 88030

RE: Designation of a Non-Standard Location by COG Operating LLC Eddy County, New Mexico

To Whom It May Concern,

This letter is to advise you that COG Operating LLC has filed the enclosed Well Dedication and Acreage Plat (C-102) with the New Mexico Oil Conservation Division seeking to designate a non-standard location in Sections 2 & 11, T20S, R25E, Eddy County, New Mexico.

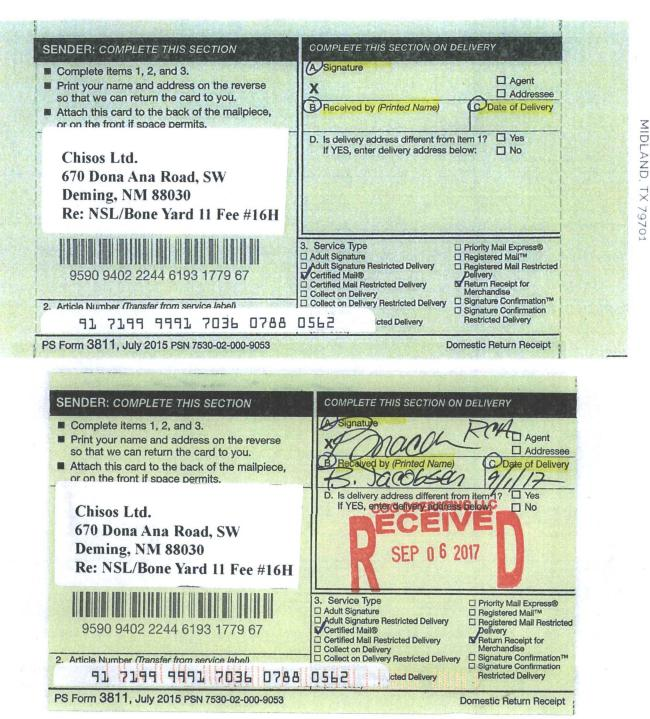
Should your company have any objection, it must be filed in writing within twenty (20) days from the date of this notice. Non response within the 20 day notice shall constitute an approval/waiver of protest to COG's non-standard location.

Please contact me should you have any questions.

Sincerely,

Robyn Russell Regulatory Analyst COG Operating, LLC (432) 685-4385 Rrussell@concho.com

where (1, 2, 3, 4, 4) is the set of the theorem in the set of the \mathbf{P} -transformed \mathbf{F} is the set of the set of



Chisos Ltd. 670 Dona Ana Road, SW Deming, NM 88030

2950 9940 9602 7666 6672 76

ONE CONCHO CENTER 600 W. ILLINOIS AVENUE



August 28, 2017

Connacht, LLC 9575 Katy Freeway, Suite 440 Houston, TX 77024

RE: Designation of a Non-Standard Location by COG Operating LLC Eddy County, New Mexico

To Whom It May Concern,

This letter is to advise you that COG Operating LLC has filed the enclosed Well Dedication and Acreage Plat (C-102) with the New Mexico Oil Conservation Division seeking to designate a non-standard location in Sections 2 & 11, T20S, R25E, Eddy County, New Mexico.

Should your company have any objection, it must be filed in writing within twenty (20) days from the date of this notice. Non response within the 20 day notice shall constitute an approval/waiver of protest to COG's non-standard location.

Please contact me should you have any questions.

Sincerely,

Fish

Robyn Russell Regulatory Analyst COG Operating, LLC (432) 685-4385 Rrussell@concho.com





SENDER: COMPLETE THIS SECTION	COMPLETE THIS SECTION ON DELIVERY			
 Complete items 1, 2, and 3. Print your name and address on the reverse so that we can return the card to you. Attach this card to the back of the mailpiece, or on the front if space permits. Connacht, LLC 9575 Katy Freeway, Suite 440 Houston, TX 77024 Re: NSL/Bone Yard 11 Fee #16H 	A. Signature A. Agent Addressee B. Received by (Printed Name) D. Is delivery address different from item 12/ If YES, enter delivery address below If YES, enter delivery address below SEP 67, 2017			
9590 9402 2244 6193 1778 75	Service Type Adult Signature Adult Signature Adult Signature Adult Signature Certified Mail® Certified Mail Restricted Delivery Cortified Mail Restricted Delivery Collect on Delivery			
2. Article Number (Transfer from service label)	□ Collect on Delivery Restricted Delivery □ Signature Confirmation™ □ Insured Mail □ Signature Confirmation			
가지가 사내는 전사에는 사람이 가지 않는 것이다. 이렇게 나는 것이 같이 많이 봐야 한 것이다. 그는 것이 가지 않는 것이 가지 않는 것이다.	D 5 5 5 ricted Delivery Restricted Delivery			

Connacht, LLC 9575 Katy Freeway, Suite 4 Houston, TX 77024



August 28, 2017

D2 Resources, LLC PO Box 10187 Midland, TX 79701

RE: Designation of a Non-Standard Location by COG Operating LLC Eddy County, New Mexico

To Whom It May Concern,

This letter is to advise you that COG Operating LLC has filed the enclosed Well Dedication and Acreage Plat (C-102) with the New Mexico Oil Conservation Division seeking to designate a non-standard location in Sections 2 & 11, T20S, R25E, Eddy County, New Mexico.

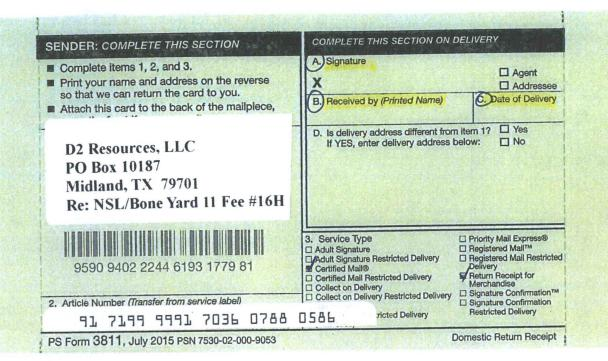
Should your company have any objection, it must be filed in writing within twenty (20) days from the date of this notice. Non response within the 20 day notice shall constitute an approval/waiver of protest to COG's non-standard location.

Please contact me should you have any questions.

Sincerely,

Robyn Russell Regulatory Analyst COG Operating, LLC (432) 685-4385 Rrussell@concho.com

PF







600

MIDLAND, TX 79701

15 **5199** Tbbb 9E02 1788 5 F

STATES AND AND ADDRESS OF

PO Box 10187 Midland, TX 79701 D2 Resources, LL



August 28, 2017

Hunt Cimarron LP 500 N. Main, Suite 101 Roswell, NM 88201

RE: Designation of a Non-Standard Location by COG Operating LLC Eddy County, New Mexico

To Whom It May Concern,

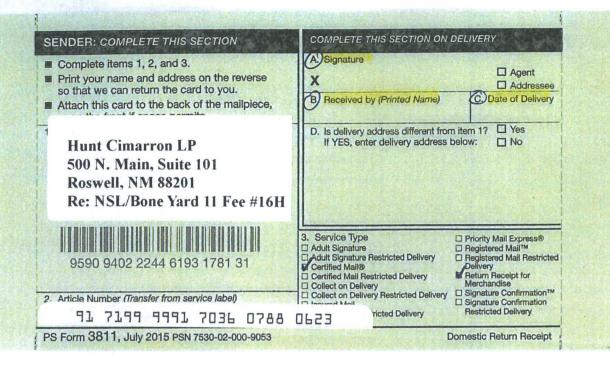
This letter is to advise you that COG Operating LLC has filed the enclosed Well Dedication and Acreage Plat (C-102) with the New Mexico Oil Conservation Division seeking to designate a non-standard location in Sections 2 & 11, T20S, R25E, Eddy County, New Mexico.

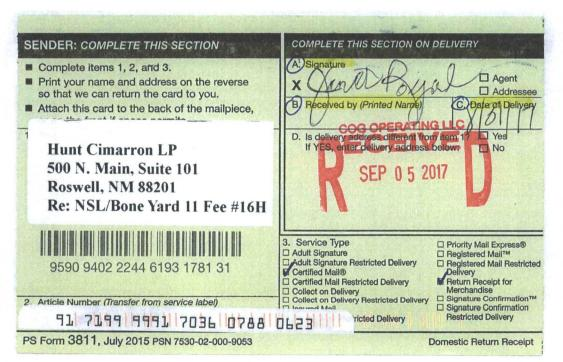
Should your company have any objection, it must be filed in writing within twenty (20) days from the date of this notice. Non response within the 20 day notice shall constitute an approval/waiver of protest to COG's non-standard location.

Please contact me should you have any questions.

Sincerely,

Robyn Russell Regulatory Analyst COG Operating, LLC (432) 685-4385 Rrussell@concho.com







MIDLAND, TX 79701

. 5

Hunt Cimarron LP 500 N. Main, Suite 10 Roswell, NM 88201



August 28, 2017

LR Energy 8150 N. Central Expy., Suite 1605 Dallas, TX 75206

RE: Designation of a Non-Standard Location by COG Operating LLC Eddy County, New Mexico

To Whom It May Concern,

This letter is to advise you that COG Operating LLC has filed the enclosed Well Dedication and Acreage Plat (C-102) with the New Mexico Oil Conservation Division seeking to designate a non-standard location in Sections 2 & 11, T20S, R25E, Eddy County, New Mexico.

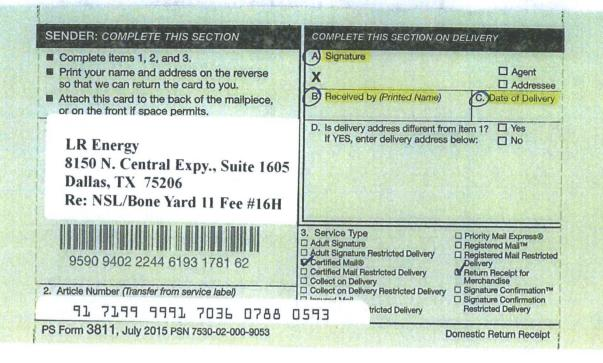
Should your company have any objection, it must be filed in writing within twenty (20) days from the date of this notice. Non response within the 20 day notice shall constitute an approval/waiver of protest to COG's non-standard location.

Please contact me should you have any questions.

Sincerely,

Robyn Russell Regulatory Analyst COG Operating, LLC (432) 685-4385 Rrussell@concho.com

P F





8150 N. Central Expy., Suite 1605 Dallas, TX 75206 **R** Energy

ONE CONCHO CENTER

MIDLAND, TX 79701 600 W. ILLINOIS AVENUE

> 15 **5144**

> > Tbbb

1502

0788

2593



August 28, 2017

Marshall & Winston, Inc. PO Box 50880 Midland, TX 79710-0880

RE: Designation of a Non-Standard Location by COG Operating LLC Eddy County, New Mexico

To Whom It May Concern,

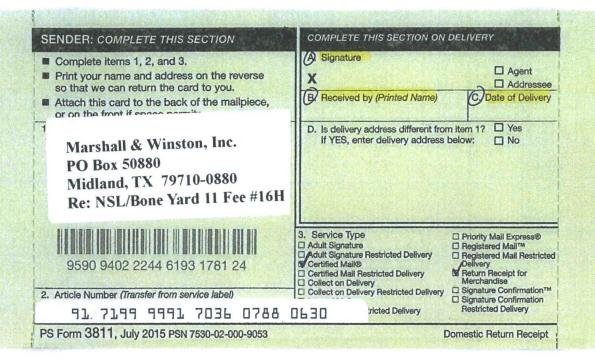
This letter is to advise you that COG Operating LLC has filed the enclosed Well Dedication and Acreage Plat (C-102) with the New Mexico Oil Conservation Division seeking to designate a non-standard location in Sections 2 & 11, T20S, R25E, Eddy County, New Mexico.

Should your company have any objection, it must be filed in writing within twenty (20) days from the date of this notice. Non response within the 20 day notice shall constitute an approval/waiver of protest to COG's non-standard location.

Please contact me should you have any questions.

Sincerely,

Robyn Russell Regulatory Analyst COG Operating, LLC (432) 685-4385 Rrussell@concho.com





Marshall & Winston, Inc. PO Box 50880 Midland, TX 79710-0880 600

W. ILLINOIS AVENUE

12

66TZ

T666

JED2

0788

Ē

ONE

MIDLAND, TX 79701



August 28, 2017

McCombs Energy LLC 5599 San Felipe, Suite 1200 Houston, TX 77056

RE: Designation of a Non-Standard Location by COG Operating LLC Eddy County, New Mexico

To Whom It May Concern,

This letter is to advise you that COG Operating LLC has filed the enclosed Well Dedication and Acreage Plat (C-102) with the New Mexico Oil Conservation Division seeking to designate a non-standard location in Sections 2 & 11, T20S, R25E, Eddy County, New Mexico.

Should your company have any objection, it must be filed in writing within twenty (20) days from the date of this notice. Non response within the 20 day notice shall constitute an approval/waiver of protest to COG's non-standard location.

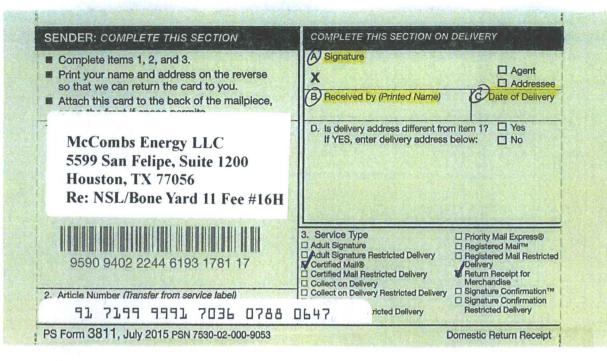
Please contact me should you have any questions.

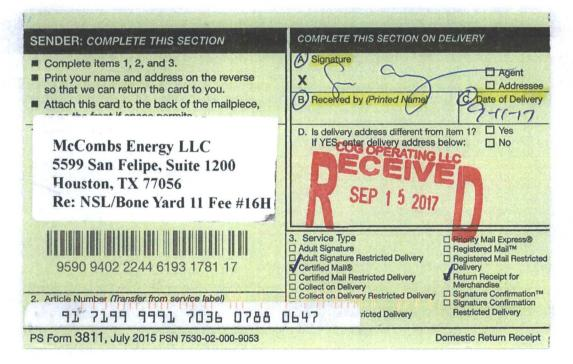
Sincerely,

Robyn Russell Regulatory Analyst COG Operating, LLC (432) 685-4385 Rrussell@concho.com

Figure 3 Street

P





McCombs Energy Ll 5599 San Felipe, Suite Houston, TX 77056 2490 9920 9EO2 T666 66T2 T6

600

W. ILLINOIS AVENUE

ONE CONCHO CENTER

MIDLAND, TX 79701



August 31, 2017

McCombs Energy LLC 750 East Mulberry Ave., Ste. 403 San Antonio, TX 78212

RE: Designation of a Non-Standard Location by COG Operating LLC Eddy County, New Mexico

To Whom It May Concern.

This letter is to advise you that COG Operating LLC has filed the enclosed Well Dedication and Acreage Plat (C-102) with the New Mexico Oil Conservation Division seeking to designate a non-standard location in Sections 2 & 11, T20S, R25E, Eddy County, New Mexico.

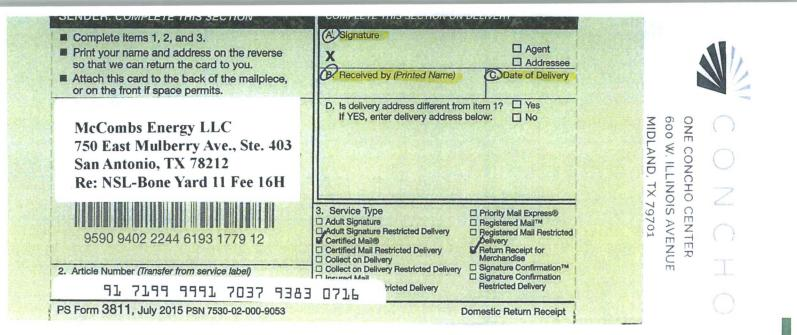
Should your company have any objection, it must be filed in writing within twenty (20) days from the date of this notice. Non response within the 20 day notice shall constitute an approval/waiver of protest to COG's non-standard location.


Please contact me should you have any questions.

Sincerely,

Robyn Russell Regulatory Analyst COG Operating, LLC (432) 685-4385 Rrussell@concho.com

P F





McCombs Energy LLC 750 East Mulberry Ave., Ste. 403 San Antonio, TX 78212 15

5144

TLLL

7037

6956

1720



August 28, 2017

Partin Petroleum 9831 Whithorn Drive Houston, TX 77095

RE: Designation of a Non-Standard Location by COG Operating LLC Eddy County, New Mexico

To Whom It May Concern,

This letter is to advise you that COG Operating LLC has filed the enclosed Well Dedication and Acreage Plat (C-102) with the New Mexico Oil Conservation Division seeking to designate a non-standard location in Sections 2 & 11, T20S, R25E, Eddy County, New Mexico.

Should your company have any objection, it must be filed in writing within twenty (20) days from the date of this notice. Non response within the 20 day notice shall constitute an approval/waiver of protest to COG's non-standard location.

Ρ

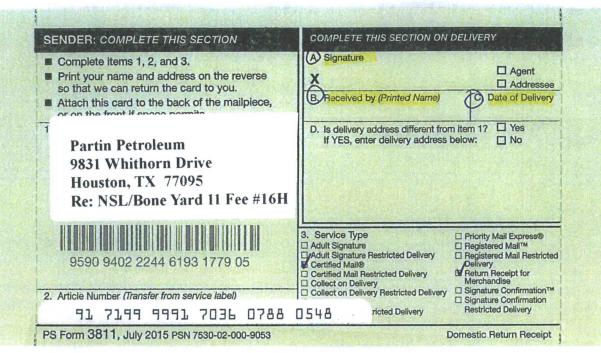
F

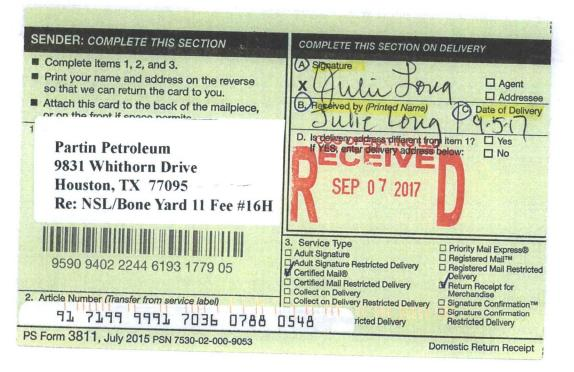
Please contact me should you have any questions.

Sincerely,

.

Robyn Russell Regulatory Analyst COG Operating, LLC (432) 685-4385 Rrussell@concho.com





Partin Petroleum 9831 Whithorn Drive Houston, TX 77095 ዋትናወ ዌዌረዐ ዓይዐረ ፒ占占ь ቴቴፕረ ፒሬ

ONE CONCHO CENTER 600 W. ILLINOIS AVENUE MIDLAND, TX 79701



August 28, 2017

Plains Production, Inc. 1601 SE 19th Street Edmond, OK 73013

RE: Designation of a Non-Standard Location by COG Operating LLC Eddy County, New Mexico

To Whom It May Concern,

This letter is to advise you that COG Operating LLC has filed the enclosed Well Dedication and Acreage Plat (C-102) with the New Mexico Oil Conservation Division seeking to designate a non-standard location in Sections 2 & 11, T20S, R25E, Eddy County, New Mexico.

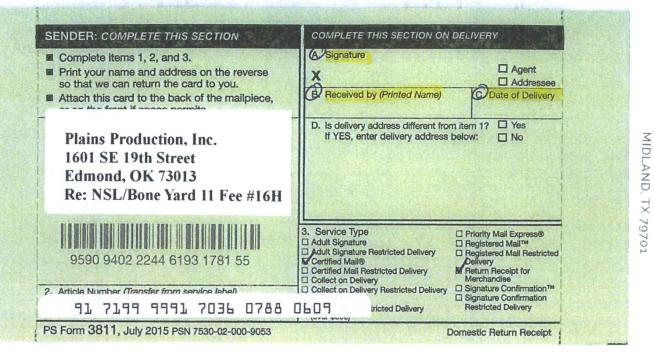
Should your company have any objection, it must be filed in writing within twenty (20) days from the date of this notice. Non response within the 20 day notice shall constitute an approval/waiver of protest to COG's non-standard location.

Please contact me should you have any questions.

Sincerely,

Robyn Russell Regulatory Analyst COG Operating, LLC (432) 685-4385 Rrussell@concho.com

P F







4040 8840 9502 T446 64T2 T4

Plains Production, Inc 1601 SE 19th Street Edmond, OK 73013





August 28, 2017

Solis Energy, LLC 242 Spring Park Dr., Suite C Midland, TX 79705

RE: Designation of a Non-Standard Location by COG Operating LLC Eddy County, New Mexico

To Whom It May Concern,

This letter is to advise you that COG Operating LLC has filed the enclosed Well Dedication and Acreage Plat (C-102) with the New Mexico Oil Conservation Division seeking to designate a non-standard location in Sections 2 & 11, T20S, R25E, Eddy County, New Mexico.

Should your company have any objection, it must be filed in writing within twenty (20) days from the date of this notice. Non response within the 20 day notice shall constitute an approval/waiver of protest to COG's non-standard location.

Please contact me should you have any questions.

Sincerely,

Robyn Russell Regulatory Analyst COG Operating, LLC (432) 685-4385 Rrussell@concho.com

F

Ρ





MIDLAND, TX 79701

COMPLETE THIS SECTION ON DELIVERY **SENDER:** COMPLETE THIS SECTION A.) Signature Complete items 1, 2, and 3. Agent Print your name and address on the reverse Addressee so that we can return the card to you. inted Name) Date of Delivery Attach this card to the back of the mailpiece, a or on the front if space permits. 6 D mitem 1? 1 Yes ddress below D No Solis Energy, LLC 242 Spring Park Dr., Suite C **SEP 07** 2017 Midland, TX 79705 Re: NSL/Bone Yard 11 Fee #16H Service Type Priority Mail Express® 3. Adult Signature Adult Signature Restricted Delivery Registered Mail™ Registered Mail Restricted
 Delivery 9590 9402 2244 6193 1779 74 Certified Mail® Certified Mail Restricted Delivery
Collect on Delivery
Collect on Delivery Restricted Delivery Return Receipt for Merchandise □ Signature Confirmation™ □ Signature Confirmation 2. Article Number (Transfer from service label) **Restricted Delivery** 91 7199 9991 7036 0788 ricted Delivery 0579 PS Form 3811, July 2015 PSN 7530-02-000-9053 **Domestic Return Receipt**

> Solis Energy, LLC 242 Spring Park Dr., Suite Midland, TX 79705

የረ5ዐ ೪ዋሪዐ ግድዐሪ ፕቴቴቴ ቴቴፕሪ ፕሬ

Lowe, Leonard, EMNRD

From:	Lowe, Leonard, EMNRD
Sent:	Monday, October 16, 2017 11:07 AM
То:	'Robyn Russell'
Cc:	Podany, Raymond, EMNRD; McMillan, Michael, EMNRD; Goetze, Phillip, EMNRD; Jones,
Subject:	William V, EMNRD; 'lisa@rwbyram.com'; Sharp, Karen, EMNRD APPROVED NSL-7560-A_COG OPERATING LLC_Bone Yard 11 Fee Well No. 16H_SEC 2 20S 25E
Importance:	High

Ms. Robyn Russell,

The following administrative order has been issued and will soon be available on the Division's web site: <u>http://ocdimage.emnrd.state.nm.us/Imaging/Default.aspx</u>

NSL-7560-A COG Operating LLC API #: 30-015-43999 WELL: Bone Yard 11 Fee Well No. 16H

Leonard Lowe Engineering Bureau Oil Conservation Division Energy Minerals and Natural Resources Department 1220 South St. Frances Santa Fe, New Mexico 87004 Office: 505-476-3492 Cell: 505-930-6717 Fax: 505-476-3462 E-mail: leonard.lowe@state.nm.us Website: http://www.emnrd.state.nm.us/ocd/