		ABOVE THIS LINE FOR DIVISION USE ONLY
		NEW MEXICO OIL CONSERVATION DIVISION - Engineering Bureau - 1220 South St. Francis Drive, Santa Fe, NM 87505
		ADMINISTRATIVE APPLICATION CHECKLIST
ΤH	IIS CHECKLIST	IS MANDATORY FOR ALL ADMINISTRATIVE APPLICATIONS FOR EXCEPTIONS TO DIVISION RULES AND REGULATIONS WHICH REQUIRE PROCESSING AT THE DIVISION LEVEL IN SANTA FE
ppiic	[DHC-D [PC	yms: Standard Location] [NSP-Non-Standard Proration Unit] [SD-Simultaneous Dedication] Jownhole Commingling] [CTB-Lease Commingling] [PLC-Pool/Lease Commingling] C-Pool Commingling] [OLS - Off-Lease Storage] [OLM-Off-Lease Measurement] [WFX-Waterflood Expansion] [PMX-Pressure Maintenance Expansion] [SWD-Salt Water Disposal] [IPI-Injection Pressure Increase] Qualified Enhanced Oil Recovery Certification] [PPR-Positive Production Response]
]	TYPE OF [A	APPLICATION - Check Those Which Apply for [A]] Location - Spacing Unit - Simultaneous Dedication [V] NSL [] NSP [] SD
	Cì [B	neck One Only for [B] or [C] Commingling - Storage - Measurement DHC CTB PLC PC OLS OLM
	[C	Injection - Disposal - Pressure Increase - Enhanced Oil Recovery
	[D	Other: Specify
2]	NOTIFIC [A	ATION REQUIRED TO: - Check Those Which Apply, or Does Not Apply] . Working, Royalty or Overriding Royalty Interest Owners
	[B] Offset Operators, Leaseholders or Surface Owner
	[C] Application is One Which Requires Published Legal Notice
	[D	Notification and/or Concurrent Approval by BLM or SLO U.S. Bureau of Land Management - Commissioner of Public Lands, State Land Office
	[E] For all of the above, Proof of Notification or Publication is Attached, and/or,
	[F] Uaivers are Attached
]		ACCURATE AND COMPLETE INFORMATION REQUIRED TO PROCESS THE TYPE ICATION INDICATED ABOVE.
]	CERTIFI	CATION: I hereby certify that the information submitted with this application for administrative

approval is accurate and complete to the best of my knowledge. I also understand that **no action** will be taken on this application until the required information and notifications are submitted to the Division.

Note: Statement must be completed by an individual with managerial and/or supervisory capacity.

Print or Type Name

Signature

Title

Date

e-mail Address



FAX COVER SHEET

To:Mr. Michael StognerFrom:Nancy BratcherCompany:NMOCDDate:May 18, 2006Fax No.:505-476-3462Pages:9Re:Western Hawk State Com #2Vestern Hawk State Com #2

Dear Mr. Stogner:

Enclosed is an administrative approval request for the above referenced unorthodox location. I sent originals via Fed Ex today. You should receive them shortly.

Thank you,

Nancy Bratcher Land Department

8:40nm - 5/31/06 Tulhed w/ Raye Miller concerning This had another Marbob filing.

10:00 AM 6/7/06 Raye Millin stopped by to check as the status of this Application . Will call his

If you have trouble receiving this fax, please call Nancy at 505-748-3303.

505-513-0176 When the ord

P.O. Box 227 • Artesia, New Mexico 88211-0227 • 505-748-3303 • Fax 505-746-2523



May 18, 2006

New Mexico Oll Conservation Division 1220 St. Francis Drive Santa Fe, New Mexico 87504

Attention: Mr. Michael Stogner **Petroleum Engineer**

> Re: Unorthodox Location Administrative Approval Request Western Hawk State Com #2 1350' FNL & 990' FWL BHL: 1650' FSL & 900' FWL Section 3 T-25S R-28E Eddy County, New Mexico

Dear Mike:

Marbob Energy Corporation respectfully requests administrative approval for an unorthodox location of the Western Hawk State Com #2 well as referenced above. Attached is an OCD Form C-102 showing the proposed oil well spacing unit along with a map showing the adjoining spacing units. The well is unorthodox to the North boundary of the SW/4NW/4. This location will permit us to drill a longer horizontal lateral through the formation within the orthodox offsets of 330 feet from the exterior boundaries. It takes about 450 feet to build our curve. This location keeps us on lease but maximizes the orthodox length of the lateral. We will not have any perforation at an unorthodox location. The affected proration unit is operated by Marbob Energy Corporation and our partner in that lease is Southwestern Energy Production Company. All of the other offset proration units are owned by Southwestern and us. A copy of their waiver letter is enclosed for your review. All burdens, including royalty are common between the proposed proration unit and the affected offset proration unit. We would request your approval of this unorthodox location.

Thank you for your consideration of this. If you need to talk with me further please call me at 800-748-1550.


Sincerely,

Raye miller

Raye Miller Land Department

RM/nb Attachments

Post Office Box 227 • Artesia, New Mexico 88211-0227 - (505) 748-3303 • Fax (505) 746-2523



May 18, 2006

Southwestern Energy Production Company 2350 W. Sam Houston Parkway, Suite 300 Houston, Texas 77032

Attention: Mr. Chuck Cornish

Re: Western Hawk State Corn #2 1350' FNL & 990' FWL BHL: 1650' FSL & 900' FWL Section 3 T-25S R-28E Eddy County, New Mexico

· ; _ '

Dear Mr. Cornish:

Enclosed is a copy of the unorthodox location that has been sent to the New Mexico Oil Conservation Division for an unorthodox location on the above referenced well. We would request you sign the waiver below and fax it back to us so we can submit it with the application.

If you have any questions please feel free to contact me. Thank you and have a great day!

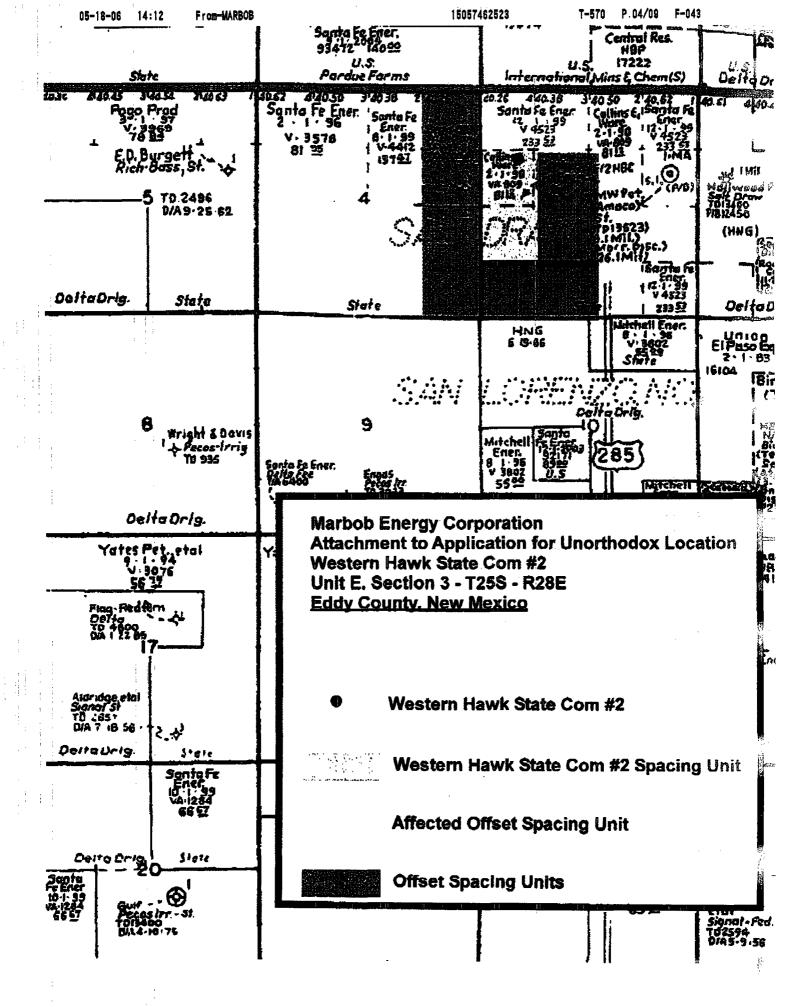
Sincerely. Jance Bratcher

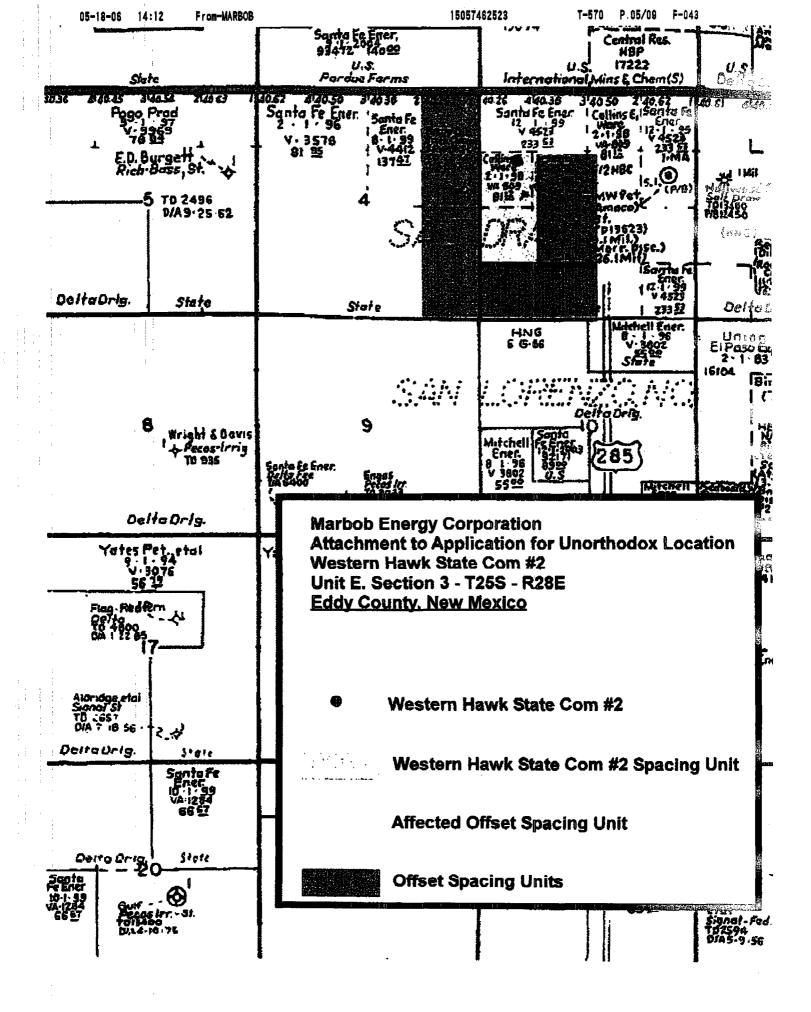
Nancy Bratcher Land Department

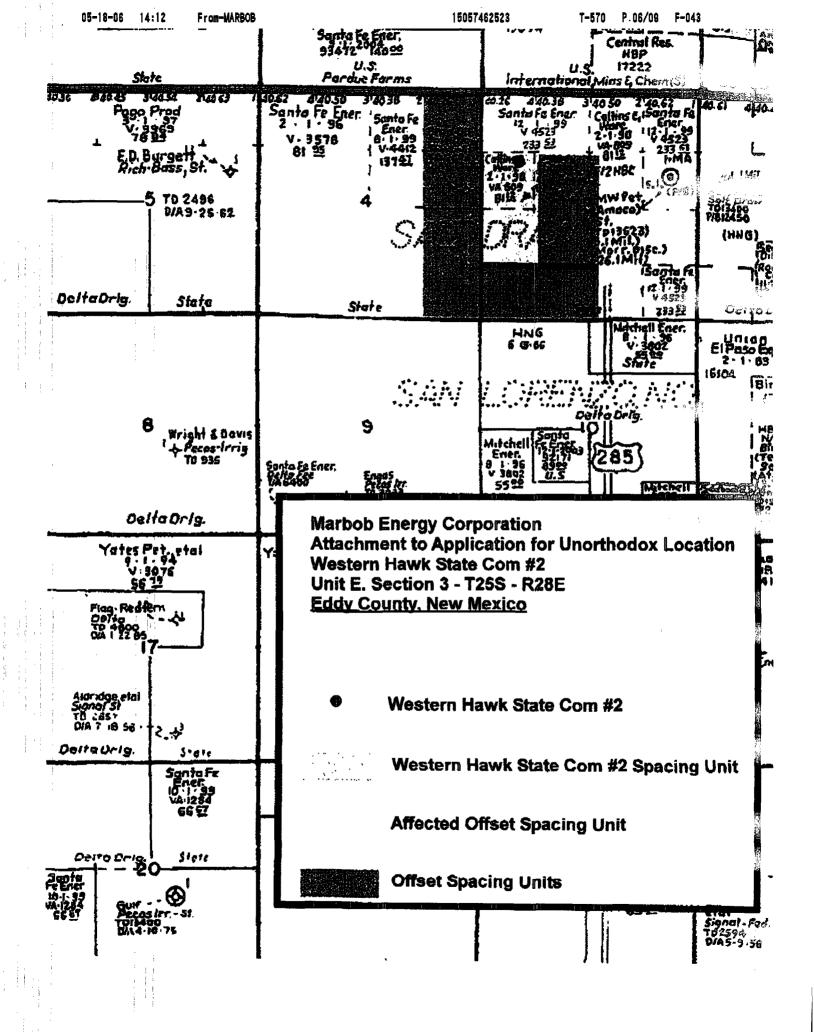
Southwestern Energy Production Company as a working interest owner in the proration unit and all of the offset proration units has no objection to the proposed location and in fact supports the drilling of this location.

By: Charles & Comisk Name: Charles A. Cornish THE SENIOR LANDMAN -06 Date:

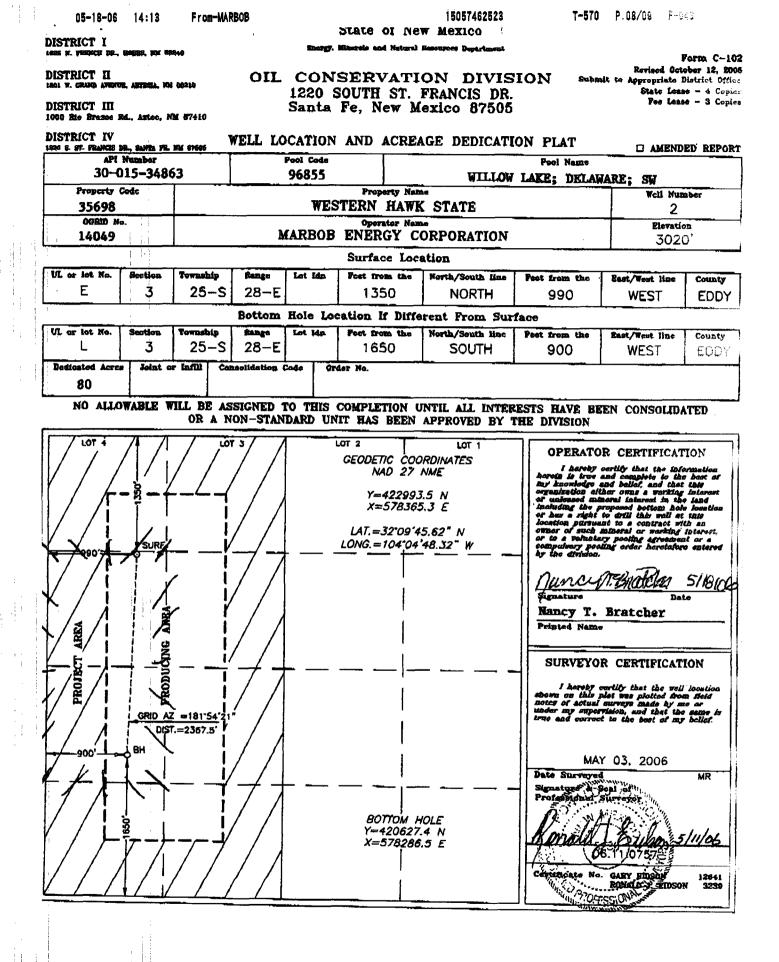
Post Office Box 227 * Artesia, New Mexico 28211-0227 * (505) 748-3573







05-18-06 DISTRICT I 1685 N. FRENCH DR., DISTRICT II 1801 V. GLARD AVENT DISTRICT III 1000 Rio Bruzzo I	R, Abtinita, sus	66210	\sim	CON 1220		NEROWING DOPARTMENT	Ţ-570 ↓ ION 5abas	Revised Oct. At to Appropriate I	orm C-102 ober 12, 2006 Matrict Office e - 4 Copieu	
DISTRICT IV	PR., SANTA 78.	Nix aroso	WELL LO	CATION	N AND ACREA	GE DEDICATI	ON PLAT	C AMEND	ed report	
	Number)15-3486	53		Peol Code 96855		LITI I OUI	Pool Name LAKE; DELAWARE; SW			
Property		· · · · · · · · · · · · · · · · · · ·			Property Name			Well Nur	aber	
35698 OGRED N	• •••	<u> </u>		WE	Operator Name			2 Elevada	1	
14049			b	ARBOR	B ENERGY CO			302		
	; 			·····	Surface Loca					
UL er let No. E	Section 3	Township 25-S	Pange 28-E	Lot Ida	Foot from the 1350	North/South line	Feet from the 990	East/West line WEST	County EDDY	
·				Hole Lo		rent From Sur		WEST		
UL or lot No.	Section.	Township 25-S	Senge 28-E	Lot Jdu	Foot from the 1650	North/South line SOUTH	Foot from the 900	East/West line WEST	EDDY	
Dedicated Acre 80	Joint o	r Infill Cer	ngolidation	Code 0	rder Na.					
· · · · · · · · · · · · · · · · · · ·	WABLE W	ILL BE AS	SIGNED	TO THIS	COMPLETION UNIT HAS BEEN	NTIL ALL INTER APPROVED BY	ESTS HAVE BI	EN CONSOLIDA	ATED	
LOT 4					LOT 2 GEODETIC COO NAD 27 Y=422993 X=578365 LAT.=32 ⁻ 09 ⁴ LONC.=104 ⁻ 04 ⁻ BOTTOM h Y=420627 X=578286	NME 1.5 N 5.62" N 48.32" W 10LE .4 N	I boroky borolo is true ar anovietro organization ef ar anlensof an including the jor har a right incuine pursor ormer af such or the division ormer af such for a robust compulsory por br the division <u>Ar the division</u> <u>Ar the distin</u> <u>Ar the d</u>	Da Bratcher R CERTIFICAT our tip that the well our tip that the vell our tip that the the our tip that the the our tip that the the surveys made best of my Y 03, 2006	brittation best af this baterout alterout blis blocation this blocation this blocation 5/18(() te 5/18() te ION blocation m Boold te sate blication m Boold te sate m Boold te sate blication m Boold te sate te sate	



.

05-18-06	14:13	From-MA	RBOB		JIRIG -	OI IVET	15057462523 • Mexico	T-570	P.09/09 E-0	48		
DISTRICT II 1000 R. GRADD AND THE DISTRICT III 1000 Rio Brence Rd.	ARTINIA, MA	- 6821 9	OIL	CON 1220	ISERV SOUTH	7ATI ST. 1	Breaktions Department ON DIVIS FRANCIS DR. exico 87505	ION Subm	Revised Oct Mit to Appropriate i State Leas	Porm C-102 ober 12, 2005 District Office m - 4 Copies m - 8 Copies		
DISTRICT IV		1	WELL LO	CATIO	N AND	ACREA	GE DEDICATI	ON PLAT	•			
1220 S. ST. FRANCIS DB., SANTA FL. Mr. 47900 APT Number 30-015-34863				Pool Code				Pool Name	LI AMENDEU REPORT			
SU-UL3-54005 Property Code				96855	Prop	erty Nam		LAKE; DELAN	LAKE; DELAWARE; SW			
35698	i.			WE	STERN	HAWK	STATE		2			
ogrid No. 14049			N	(ARBO)	oper B ENER	ator Name GY C(Eloratio 302				
	-	· · · · ·			Surfac	e Loca	tion		<u> </u>			
UL or Lot No. E	Sortion 3	Township 25-S	Range 28-E	Lot Idn	Foot fro		North/South line	Foot from the	East/West line	County		
	<u> </u>	25-3		Hole L			NORTH reat From Sur	990	WEST	EDDY		
UL or lot No.	Section	Township	Range	Lot ian	Feet fro		North/South Line	Feet from the	East/West line	County		
L	3	25 - S	28-E	L	165	50	SOUTH	900	WEST	EDAV		
Dudicated Acres 80	Joint a	r Infill Con	psolidation (Code (l rder No.							
	ABLE W	TILL BE AS	SIGNED 1 ION-STAN	TO THIS	COMPLE NIT HAS	tion u Béen	NTIL ALL INTER APPROVED BY 1	ESTS HAVE BE	EN CONSOLIDA	ATED		
DT +			N/ Y=- LAT.=. LONG.= 	40 27 1 422993 578365 32°09'4	1.5 N 1.3 E 5.62" N 48.32" W 	OPERATOR CERTIFICATION / bevely cortify that the information bevels is the and complete to the best of any knowledge and beller, and that this organization either orns a marking intervet at contenses in the propage bottom have location are bur a cight to drift this wold at this booktoo purposed to construct with an orner of such information or marking intervet or to a valuatory positing agroented or a construct with an orner of such information of the function of the submittery positing agroented or a construct with an orner of such information or marking intervet of to a valuatery positing agroented or a construct with an orner of such information or a solid construct with an orner of such information of the submittery positing agroented or a solid construct in the such of the submittery positing agroented or a solid construct in the such of the submittery positing agroented or a solid construct in the such of the submittery positing agroented or a solid construct in the such of the such of the submittery positing agroented or a solid construct of the submittery positing agroented or a solid construct in the such of the submittery positing agroented or and the such of the submittery of the submittery of and the the many in the submittery of the submi						
						<u> </u>						

•				_	P.01 MAY-18-2006 THU 02:21 PM				
₩ <u></u>	F	OR:					1111 10 200	0 110 02.21	1 1 1
₩ <u></u> ₩	RE	CEIVE							،
* : * *	DATE	START	SENDER	RX TIME	PAGES	ТҮРЕ	NOTE	M#	DP
* : * :	MAY-18	02:20 F	PM 15057462523	1′ 39″	9	RECEIVE	ОК		
****	**** ***	******	*****	*****	*** ****	*******	*** **********	***** ******	***
		, î							
;									
;									
1									
		;							
:									
1									