12/3 DATE IN	22/06	1/11/C' SUSPENSE	7	A TAN ATTH	12/22/04	6 NSL	APP NO. OTD SOG 35650045
				ABC	OVE THIS LINE FOR DIVISION USE ON	LY	
		NE		- Enginee	DNSERVATION ring Bureau - Drive, Santa Fe, NM		5418
		AD	MINI	STRATIV	E APPLICAT	ION CHEC	KLIST
	cation Acr [NSL-No [DH(	r <b>onyms:</b> on-Standar C-Downhol [PC-Pool C	d Locati Comming X-Water	CH REQUIRE PROC on] [NSP-Non- ingling] [CTI ling] [OLS - ( flood Expansio	CESSING AT THE DIVISIOn Standard Proration 3-Lease Commingli Off-Lease Storage]	DN LEVEL IN SANTA FE Unit] [SD-Simult ng] [PLC-Pool/L [OLM-Off-Lease Maintenance Ex	aneous Dedication] ease Commingling] Measurement] pansion]
	[EO	R-Qualifie	-	-			duction Response]
[1]		[A] L	ocation -		se Which Apply for Simultaneous Dedic ] SD		
				or [B] or [C] ing - Storage - I CTB	Measurement	OLS 🗌	OLM
		[C] In		Disposal - Pres	sure Increase - Enha		y PPR
		[D] O	ther: Spe	cify		····	<u> </u>
[2]		ICATION [A]			neck Those Which A Overriding Royalty		lot Apply
		[B] [	] Offset	t Operators, Lea	seholders or Surfac	e Owner	
		[C]	] Appli	cation is One W	hich Requires Publ	ished Legal Notice	<b>;</b>
		[D] [			oncurrent Approval at - Commissioner of Public La		
		[E]	] For al	l of the above, l	Proof of Notification	n or Publication is	Attached, and/or,
		[F]	] Waive	ers are Attached	l		
[3]				ND COMPLE ICATED ABO		ON REQUIRED 1	TO PROCESS THE TYPE

[4] **CERTIFICATION:** I hereby certify that the information submitted with this application for administrative

approval is **accurate** and **complete** to the best of my knowledge. I also understand that **no action** will be taken on this application until the required information and notifications are submitted to the Division.

Note: Statement must be completed by an individual with managerial and/or supervisory capacity.

Print or Type Name

Signature

Title

Date

e-mail Address



# 2006 DEC 22 AM 11 35

December 21, 2006

## **FEDERAL EXPRESS**

Mr. Mark Fesmire New Mexico Oil Conservation Division 1220 S St Francis Dr Santa Fe NM 87504

Re: Application for Approval of Unorthodox Location XTO Energy Inc.'s Pipkin Gas Com A No. 1G Well 2,140' FNL and 1,430' FWL, Section 7, T27N, R10W San Juan County, New Mexico Mancos Formation

Dear Mr. Fesmire:

XTO Energy Inc. hereby requests approval for an unorthodox location for the above referenced well. Attached for your reference are the following exhibits:

- 1. Well location plat (NMOCD Form C-102)
- 2. Topographic map
- 3. Ownership map
- 4. Production map showing offsetting Mancos Formation Gas Production

The location for the above referenced well was picked due to topographic issues and to obtain the greatest distance from the Pipkin Gas Com A No. 1E well (existing Dakota producer in the quarter section). The Mancos is a 166.61-acre unit and resulted in the well being non-standard to the south 160 feet.

The well has been recompleted in the Mancos Formation. Through oversight, the NSL application was not submitted prior to the recompletion operation. XTO hereby requests approval of the unorthodox location so that the existing wellbore may be used to produce gas from the Mancos Formation.

Burlington Resources Oil and Gas Company LP, ConocoPhillips Company, and Petrohawk Energy Corporation are working interest owners in the NW/4 as to the Mancos Formation and have been notified via Federal Express.

Mr. Mark Fesmire New Mexico Oil Conservation Division Pipkin Gas Com A No. 1G December 21, 2006 Page Two

XTO Energy Inc. requests your administrative approval for the unorthodox location based on the above information. Should you need any additional information, please contact me at (817) 885-3091.

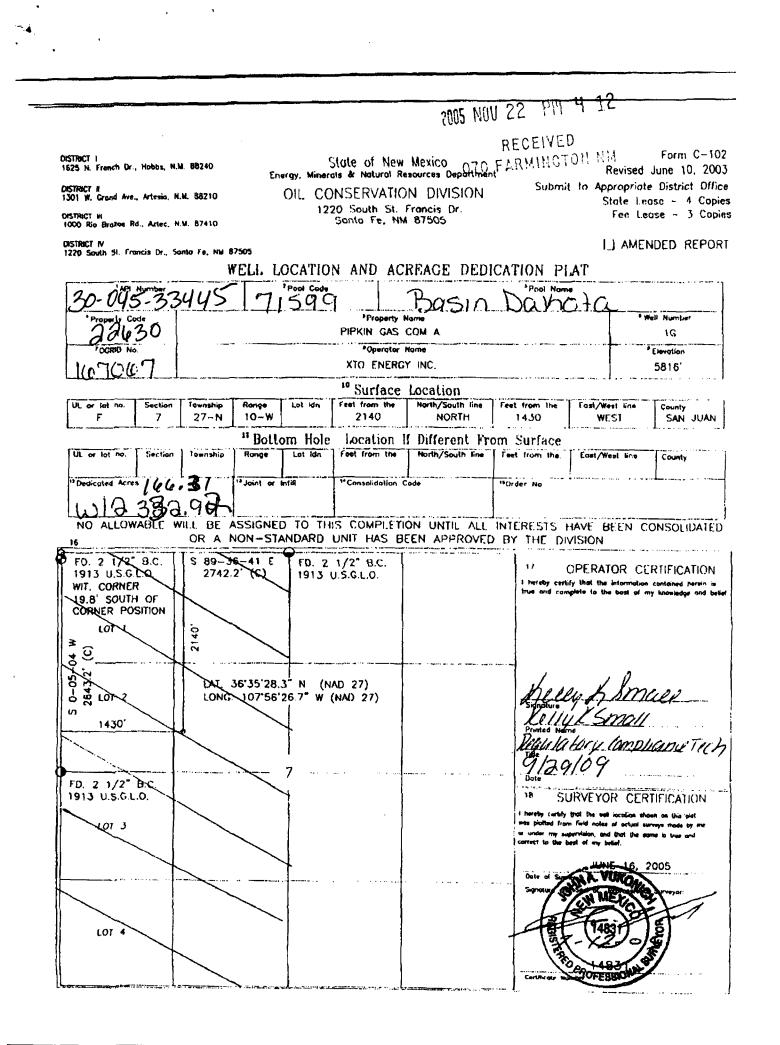
Yours truly,

FLAN Ryah O'Kelley

Associate Landman

/rmo

Enclosures



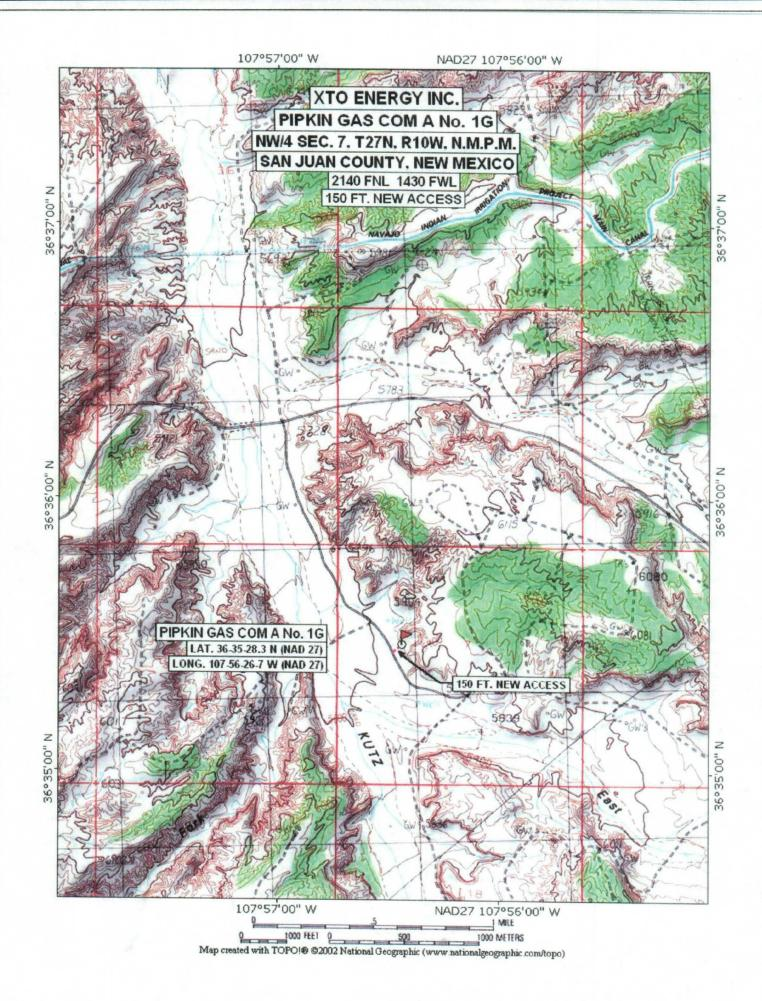
									*
DISTRICT 1				State of New	Marico	0 11 1	2		Form C-102
1625 N. French Dr., Hobbs, N.	W. 88240	En	ergy, Miner	als & Natural R	Alexico debarlar	nt PH 4 1	C F		June 10, 2003
DISTRICT () 1301 W. Grand Ave., Artesia, F	LM. 88210		OIL CO	ONSERVATIO	N DIVISION Francis Dr REC	Submi Submi			e District Office ase - 4 Copies
DISTRUCT #1 1000 Rio Brozon Ru., Azlec, 1	M. 87410		12	20 South St. Santa Fe, NA	Froncis Dr NLC 87595 FARI	AINGTON E			ase 3 Copies
DISTRICT N 1220 South St. Francis Dr., S	anto fe, NM C	37505					ſ	j amen	NDED REPORT
	¥	VELL L	OCATIO	N AND AC	REAGE DED	ICATION PI	TA		
30- 045-3	3445	191	123	a ilia	20510	Pool Nam		·····	
Property Coult		·····kk of		Property	Nome			• •	fell Number
TOGRID NO.	•		···	PIPKIN GAS			·• ·•· ·•·	· ·······	1G Elevation
1070107				XTO FNERO					5816
	···· <b>_</b> , ······	• • • • • • • • • • •		<sup>10</sup> Surface	Location		•••••••••	l	
UL or lot no. Section F 7	Township 27-N	Renge 10W	Lot Idn	Feet from the 2140	North/South line	Feet from the 1430	East/We WE	nat line	County SAN JUAN
L.,,		" Bott	om Hole	location	lf Different Fr	om Surface	L		
UL or tot no. Section	Township	Ronge	Lot Idn	Feet from the	North/South line	Feel from the	Eost/W	at line	County
<sup>72</sup> Dedicated Acres		<sup>NJ</sup> Joint ar	hiii	**Consolidation	Code	1ª Order No.	<b>l</b>		
alist lake	) (c)	Į							
NO ALLOWABLE V	VILL BE	ASSIGNE	D TO TH	IS COMPLET	ION UNTIL ALL	INTERESIS	HAVE B	ELN C	ONSOLIDATED
16	· · · · · · · · · · · · · · · · · · ·		ANDARD	UNIT HAS B	EEN APPROVE	D BY THE D!	VISION		
FD. 2 1/2 B.C. 1913 U.S.G.L.O,		6~41 E 2' (C)		1/2" B.C. U.S.G.L.O.		1			RTIFICATION
WIT. CORNER	T					t hereby cart true and con	ify that the aplete to the	intormation bast of n	contained herein is by knowledge and belief
19.8' SOUTH OF CORNER POSITION	1		1	1					
Lor,	9								
2. (C) K									
118m / 1	TAT	36:45:28	3" N (M	A() 27)				0	
2 10 2 2 10 2 2 10 2 2 10 2				(NAD 27)		All	4 h. 1 51	(mà	¥
1430'						1 Handard Mar			the magnetized and the second and th
	- <b>D</b>					Pequio	foru	ama	lana Tech
	/		ו ד			9/20	169		w + + + + + + + + + + + + + + + + + + +
FD. 2 1/2" B.C.			/		* ****=***** - *** - *** - ***	Dele	• • • • • • • • • • • •		
1913 U.S.C.L.O.						18 SI			TIFICATION
LOT 3						eas plotted tre or under my s	m field notes spervietors, one	e tourse le d that the e	Wheys made by me
					-	conset to the	best of my b	eiel.	
						Dota of Su		5-16. IBCO.	2005
				••••••••	· · · ····	Signature	Star M		entrepor:
						101	Z	Ne)	
L07 4						- 11	148	35	De la
						I THE			\$
						Cartificate N	TOFES	BION	
	······································	· · · · · · · · · · · · · · · · · · ·	1.275		CONTRACTOR AND A CONTRACTOR OF A CONTRACTOR OF A CONTRACTOR AND A	n na s <b>e se se</b> sur			

،

÷.,

.

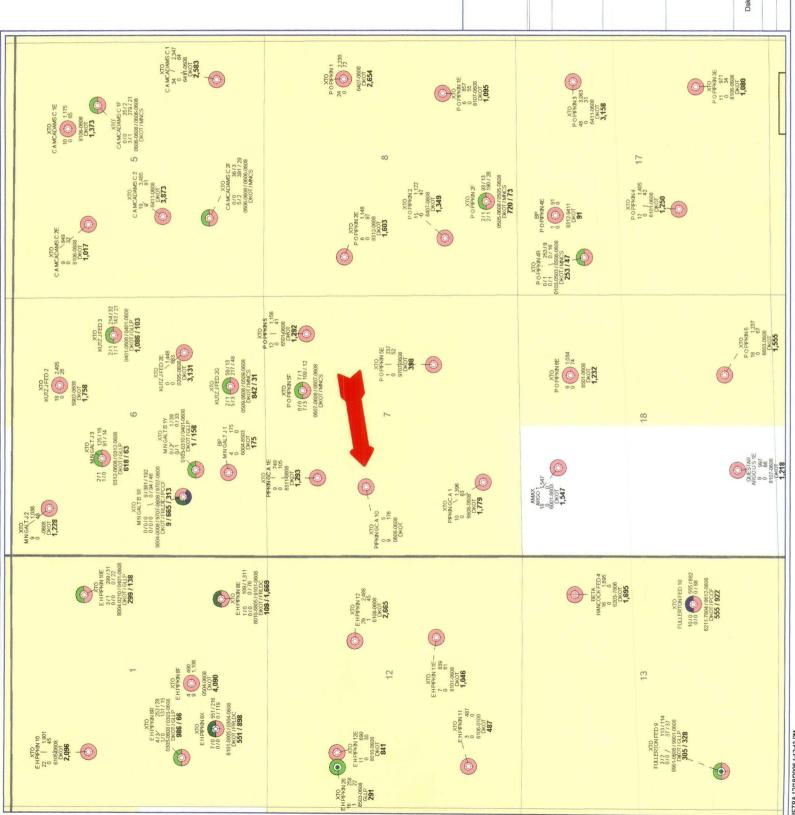
.





# SECTION PLAT OF 9 SQUARE MILES

STATE:	New Mexico		COUNTY:	San Juan	)
PROSPECT:	Pip	kin Gas Com A #*	#1G DATE: December 2'		December 21, 2006
SECTION:	7		27 North	RANGE:	10 West
SCALE: 1' <b>=2000</b> '					
Current Lo 2,140' FN	1 ocation: L & 1,430' FWL		6		5
	12 XTO	XTO ConocoPhillips Burlington Resources Petrohawk	7 XTO ConocoPhillips Burlington Resources XTO ConocoPhillips Burlington Resources		8
	13		18		17



#### ENERGY ENERGY San Juan Basin San Juan Basin San Juan Courty, NM Cum Prod thru 08/2006 San Juan Courty, NM Ratio Scale = 1: 24,000 FEET FEET FEET Abandoned Cal Well Abandoned Cal Well Datocta/Callup Producers Bakota/Callup Producers By: Jane Foster December 16, 2006



December 21, 2006

# FEDERAL EXPRESS

Petrohawk Energy Corporation 1100 Louisiana Ste 4400 Houston, TX 77002

 Re: Application for Administrative Approval of Unorthodox Location XTO Energy Inc.'s Pipkin Gas Com A No. 1G
 2,140' FNL and 1,430' FWL, Section 7, T27N, R10W
 San Juan County, New Mexico
 Mancos Formation

Dear Working Interest Owner:

Enclosed is a copy of an Application for Administrative Approval of Unorthodox Location for the Pipkin Gas Com A No. 1G Well that has been sent to the New Mexico Oil Conservation Commission for administrative approval. If you have no objection to the proposed non-standard location, please so indicate by signing and returning one copy of this letter to me at the address on shown at the bottom of this letter as soon as possible.

Should you have any questions or need more information, please contact me at (817) 885-3091. Your prompt attention to this matter will be very much appreciated.

Yours truly,

Kellev

Associate Landman

Enclosures

cc: Mr. Mark Fesmire, NMOCD

hereby waives notice of hearing and objection to the application by XTO Energy Inc. for the non-standard location for the Pipkin Gas Com A No. 1G Well, as depicted on the enclosed plat.

By:	
Printed Name:	
Date:	



December 21, 2006

# FEDERAL EXPRESS

ConocoPhillips Company Burlington Resources Oil & Gas Company LP Attn: Linda Dean 3401 East 30<sup>th</sup> St. Farmington, New Mexico 87499-4289

Re: Application for Administrative Approval of Unorthodox Location XTO Energy Inc.'s Pipkin Gas Com A No. 1G 2,140' FNL and 1,430' FWL, Section 7, T27N, R10W San Juan County, New Mexico Mancos Formation

Dear Working Interest Owner:

Enclosed is a copy of an Application for Administrative Approval of Unorthodox Location for the Pipkin Gas Com A No. 1G Well that has been sent to the New Mexico Oil Conservation Commission for administrative approval. If you have no objection to the proposed non-standard location, please so indicate by signing and returning one copy of this letter to me at the address on shown at the bottom of this letter as soon as possible.

Should you have any questions or need more information, please contact me at (817) 885-3091. Your prompt attention to this matter will be very much appreciated.

Yours truly,

Ryan O'Kelley Associate Landman

Enclosures

cc: Mr. Mark Fesmire, NMOCD

hereby waives notice of hearing and objection to the application by XTO Energy Inc. for the non-standard location for the Pipkin Gas Com A No. 1G Well, as depicted on the enclosed plat.

By:	
Printed Name:_	
Date:	



December 21, 2006

### FEDERAL EXPRESS

ConocoPhillips Company Attn: Linda Dean 3401 East 30<sup>th</sup> St. Farmington, New Mexico 87499-4289

Re: Application for Administrative Approval of Unorthodox Location XTO Energy Inc.'s Pipkin Gas Com A No. 1G 2,140' FNL and 1,430' FWL, Section 7, T27N, R10W San Juan County, New Mexico Mancos Formation

Dear Working Interest Owner:

Enclosed is a copy of an Application for Administrative Approval of Unorthodox Location for the Pipkin Gas Com A No. 1G Well that has been sent to the New Mexico Oil Conservation Commission for administrative approval. If you have no objection to the proposed non-standard location, please so indicate by signing and returning one copy of this letter to me at the address on shown at the bottom of this letter as soon as possible.

Should you have any questions or need more information, please contact me at (817) 885-3091. Your prompt attention to this matter will be very much appreciated.

Yours truly,

Ryan O'Kelley Associate Landman

Enclosures

cc: Mr. Mark Fesmire, NMOCD

hereby waives notice of hearing and objection to the application by XTO Energy Inc. for the non-standard location for the Pipkin Gas Com A No. 1G Well, as depicted on the enclosed plat.

By:	
Printed Name:	
Date:	

-

Returnt

<< Log out 🕴 Home			ม้สา กระดักษณะรัฐมากแต่ไว้นก่านก็สายไปว่า 24 เป็นสีมีห้องทั้งหมี 24 เหล่า ไม่ระกันไป หนึ่งกันได้เรื่องหมู่ไห้แลกเหตรทย
Your Shipment Details:			
Ship to:	Petrohawk Energy	Package Type:	FedEx Envelope
	Corporation	Pickup/Drop Off:	give to scheduled courier at my loca
	1100 Louisiana Ste 4400	Weight:	1 LBS
	Houston, TX 77002 US	Dimensions:	0 x 0 x 0 in
		Declared Value:	0 USD
	817-885-3091	Shipper Account Number:	104873456
From:	Barbara Nichols	Bill transportation to:	104873456
	<b>XTO ENERGY INC</b>	Courtesy Rate Quote	*5.66
	810 HOUSTON	Special Services:	
	FORT WORTH, TX 76102	Purpose:	
	US 8178852416	Shipment Type:	Express
Tracking no.	791606516766		
Tracking no:			
Your reference:	Pipkin GC A 1G-ro		
Ship date:	Dec 21 2006		
Service Type:	FedEx Express Saver		

#### Print

#### **Please Note**

.\*The courtesy rate shown here may be different than the actual charges for your shipment. Differences may occur based on actual weig dimensions, and other factors. Consult the applicable FedEx Service Guide or the FedEx Rate Sheets for details on how shipping char calculated.

FedEx will not be responsible for any claim in excess of \$100 per package, whether the result of loss, damage, delay, non-delivery, misdemisinformation, unless you declare a higher value, pay an additional charge, document your actual loss and file a timely claim. Limitations found in the current FedEx Service Guide apply. Your right to recover from FedEx for any loss, including intrinsic value of the of sales, income interest, profit, attorney's fees, costs, and other forms of damage whether direct, incidental, consequential, or special is I greater of \$100 or the authorized declared value. Recovery cannot exceed actual documented loss. Maximum for items of extraordinary v e.g., jewelry, precious metals, negotiable instruments and other items listed in our Service Guide. Written claims must be filed within stric Consult the applicable FedEx Service Guide for details.

Return t

<pre>FedEX </pre>	Reports My Profile		
Your Shipment Detail	s:		
Ship to: From:	Linda Dean ConocoPhillips/Burlington 3401 E. 30th Street Farmington, NM 87402 US 505-326-9700 Barbara Nichols XTO ENERGY INC 810 HOUSTON FORT WORTH, TX 76102 US	Package Type: Pickup/Drop Off: Weight: Dimensions: Declared Value: Shipper Account Number: Bill transportation to: Courtesy Rate Quote Special Services: Purpose:	FedEx Envelope give to scheduled courier at my locat 1 LBS 0 × 0 × 0 in 0 USD 104873456 104873456 *5.84
Tracking no: Your reference:	8178852416 791606525977 Pipkin GC A 1G-ro	Shipment Type:	Express

#### Print

Ship date:

Service Type:

#### **Please Note**

Dec 21 2006

FedEx Express Saver

.\*The courtesy rate shown here may be different than the actual charges for your shipment. Differences may occur based on actual weig dimensions, and other factors. Consult the applicable FedEx Service Guide or the FedEx Rate Sheets for details on how shipping char calculated.

FedEx will not be responsible for any claim in excess of \$100 per package, whether the result of loss, damage, delay, non-delivery, misdemisinformation, unless you declare a higher value, pay an additional charge, document your actual loss and file a timely claim. Limitations found in the current FedEx Service Guide apply. Your right to recover from FedEx for any loss, including intrinsic value of the of sales, income interest, profit, attorney's fees, costs, and other forms of damage whether direct, incidental, consequential, or special is I greater of \$100 or the authorized declared value. Recovery cannot exceed actual documented loss. Maximum for items of extraordinary v e.g., jewelry, precious metals, negotiable instruments and other items listed in our Service Guide. Written claims must be filed within stric Consult the applicable FedEx Service Guide for details.