EL PASO NATURAL GAS PRODUCTS COMPAN

EL PASO, TEXAS

March 25, 1963

Now Jank

ADDRESS REPLY TO: POST OFFICE BOX 1560 FARMINGTON, NEW MEXICO

Mr. A. L. Porter, Jr. Secretary-Director
Oil Conservation Commission
P. O. Box 871
Santa Fe, New Mexico

Re: Unorthodox Well Location Devil\*s Fork Gallup Pool Rio Arriba County, New Mexico

Dear Mr. Porter:

El Paso Natural Gas Products Company respectfully requests Administrative Approval for an Unorthodox Location in the Devil\*s Fork Gallup Pool, said Unorthodox Location to be 805\* from the South line and 530\* from the West line of Section 9, Township 24 North, Range 6 West, N.M.P.M., Rio Arriba County, New Mexico. We regret that we are unable at this time to give you the Well Number, but we do wish to advise that we will write and give you said Number before drilling operations are commenced. This well will be drilled through the Gallup Formation using rotary tools and mud circulation, and possible productive intervals will be perforated and sand oil fractured.

The Unorthodox Location is in the bottom of the Canyon and immediately adjacent to rock cliffs of considerable height. An Orthodox Location would be on the side of said rock cliffs. As is readily apparent, this application for an Unorthodox Location is based upon extreme topographic conditions in the SW/4 SW/4 of said section. J. Gregory Merrion and Associates are the offset operators, and we are this date notifying them of our application requesting their approval of said application. Inasmuch as El Paso Natural Gas Company is the Unit Operator of the Canyon Largo Unit, we are also notifying them of our application.

Mr. A. L. Porter, Jr. March 24, 1963 Page 2

Enclosed herewith you will find two (2) copies each of Well Location and Acreage Dedication Plat and Notice of Intention to Drill. Your approval of this application is respectfully requested.

Very truly yours,

EL PASO NATURAL GAS PRODUCTS COMPANY

By James C. Vandivor Division Landman

James C. Vandiver, Division Landman

APPROVED:

y Zwe

well N. Walsh, Division Petroleum Engineer

JCV:js Enclosures

#### EL PASO NATURAL GAS PRODUCTS COMPANY

EL PA \$563 MAR x28 AM 8 3 12 March 25, 1963

> ADDRESS REPLY TO: POST OFFICE BOX 1560 FARMINGTON, NEW MEXICO

J. Gregory Merrion & Associates P. O. Box 507 Farmington, New Mexico

Re: Unorthodox Well Location
Devil\*s Fork Gallup Pool
Rio Arriba County, New Mexico

#### Gentlemen:

El Paso Natural Gas Products Company has this date made application to the Oil Conservation Commission for Administrative Approval of an Unorthodox Location in the Devil's Fork Gallup Pool, said location to be 805 from the South line and 530 from the West line of Section 9, Township 24 North, Range 6 West, N.M.P.M., Rio Arriba County, New Mexico.

The New Mexico Oil Conservation Commission Rules and Regulations require that we have the approval of all offset operators to this Unorthodox Location. Inasmuch as you are the owner of the lands in Section 16, said Township and Range and immediately offsetting said Unorthodox Location, we hereby respectfully request your approval of our application. This Unorthodox Well Location is based upon extreme topographic conditions which exist in the SW/4 SW/4 of said Section 9.

You will find enclosed herewith one (1) copy each of Notice of Intention to Drill, Well Location and Acreage Dedication Plat, and a copy of our Application to the Oil Conservation Commission. If this request meets with your approval, we would appreciate your so noting in the space provided below returning two (2) copies hereof to the attention of the undersigned and retaining a third copy for your files. Your cooperation in this matter is greatly appreciated.

Very truly yours,

EL PASO NATURAL GAS PRODUCTS COMPANY

APPROVED

J. GREGORY MERRION &
ASSOCIATES

Data

Morch 26,1963

James C. Vandiver, Division Landman

Ewell N. Walsh, Division Petroleum Engineer

EL PASO NATURAL GAS PRODUCTS COMPANY

EL PASO, TEXAS

March 27, 1963

ADDRESS REPLY TO: POST OFFICE BOX 1560 FARMINGTON. NEW MEXICO

Mr. A. L. Porter Secretary - Director Oil Conservation Commission Post Office Box 871 Santa Fe, New Mexico

Re:

Application for Administrative

Approval of an Unorthodox Location

Devils Fork Gallup Pool

Rio Arriba County, New Mexico

Dear Mr. Porter:

We are enclosing approval of offset operator, J. Gregory Merrion & Associates, for the drilling of an Unorthodox Location in the Devils Fork Gallup Pool, said location to be 805' from the South Line and 530' from the West Line of Section 9, Township 24 North, Range 6 West, N.M.P.M., Rio Arriba County, New Mexico.

We would appreciate your attaching this approval to our Application for Administrative Approval of an Unorthodox Location mailed to you by this office on March 25, 1963.

Very truly yours,

Ewell n. Walsh

Ewell N. Walsh

Division Petroleum Engineer

ENW:EW

1

Enc:

#### OIL CONSERVATION COMMISSION P. O. BOX 871 SANTA FE. NEW MEXICO

March 27, 1963

Mr. Ewell N. Walsh Division Petroleum Engineer El Paso Natural Gas Products Company P. O. Box 1560 Farmington, New Mexico

Unorthodox Well Location. Devils Fork-Gallup Pool, Rio Re s Arriba County, New Mexico

We have your application requesting administrative approval Dear Reds of an unorthodox location in the Devils Fork-Gallup Pool, 805 feet from the South line and 530 feet from the West line of Section 9, Township 24 North, Range 6 West, NMPM, Rio Arriba County, New Mexico. I am forwarding a copy of the Well Location and Acreage Dedication Plat with a copy of this letter to our Aztec District Office in order that they may verify the topography. When the topographic conditions have been verified, we can approve the application upon receipt of a written waiver from J. Gregory Merrion and Associates. If J. Gregory Merrion and Associates do not forward a written waiver, it will be necessary for us to wait 20 days prior to approving the

I also am enclosing herewith two copies of the USGS Notice of application. Intention to Drill that apparently were forwarded to us by mistake.

very truly yours,

J. M. DURRETT, Jr., Attorney

JMD/esr Enclosures

011 Conservation Commission 1000 Rio Brazos Road Aztec, New Mexico

GOVERNOR

JACK M. CAMPBELL

CHAIRMAN

#### MAIN OFFICE OCETate of New Mexico

### Dil Conservation Commission

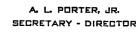
1953 APR

LAND COMMISSIONER
E. S. JOHNNY WALKER
MEMBER



1000 RIO BRAZOS ROAD AZTEC, NEW MEXICO

March 29, 1963



STATE GEOLOGIST



Oil Conservation Commission Box 871 Santa Fe, New Mexico

Attn: Mr. James Durrett

Re: Unorthodox Location, Devils Fork
Gallup Pool, Rio Arriba County
New Mexico

Dear Jim:

A field inspection was made on March 29, 1963 by Mr. W.B. Smith of this office of the proposed location of a well to be drilled by El Paso Natural Gas Products Company 800 feet from the South Line and 530 feet from the West Line of Section 9-24N-6W.

Mr. Smith reports that the unorthodox location is justified, as it is located at the base of a cliff and moving of the location any further East would necessitate building a road up the face of the cliff, which would be very expensive. We therefore recommend that the unorthodox location be approved.

Yours very truly

Emery C. Arnold

Supervisor, District #3

ECA: ks

cc: Mr. Ewell N. Walsh
EPNG Products Co.
Box 1560, Farmington, N.M.

# OIL CONSERVATION COMMISSION P. O. BOX 871 SANTA FE, NEW MEXICO

March 28, 1963

Mr. Emery C. Arnold Supervisor, District No. III Oil Conservation Commission 1000 Rio Brazos Road Aztec, New Mexico

Re: Unorthodox Well Location,
Devils Fork-Gallup Pool, Rio
Arriba County, New Mexico

Dear Emery:

Please expedite verification of topographic conditions concerning El Paso Natural Gas Products Company's application for an unorthodox location 805 feet from the South line and 530 feet from the West line of Section 9, Township 24 North, Range 6 West, NMPM, Rio Arriba County, New Mexico.

We have now received a waiver from J. Gregory Merrion and can grant this application upon verification of the topography.

Very truly yours.

J. M. DURRETT, Jr., Attorney

JMD/esr

cc: Mr. Swell N. Walsh
Division Petroleum Engineer
El Paso Natural Gas Products Company
P. O. Box 1560
Farmington, New Mexico

MAIN OFFIRM

MATE ASS.

## EL PASO NATURAL GAS PRODUCTS COMPANY

1555 APR 15 AM 8 2 35

EL PASO, TEXASPI

April 11, 1963

ADDRESS REPLY TO:
POST OFFICE BOX 1560
FARMINGTON NEW MEXICO

Mr. A L. Porter, Jr. Secretary-Director
Oil Conservation Commission
Post Office Box 871
Santa Fe, New Mexico

Re: Administrative Order NSL-311

Dear Mr. Porter:

In reply to your letter of April 2, 1963, this is to advise that our unorthodox well location has been assigned the following number:

Canyon Largo Unit Well No. 125 805'/S and 530'/W of Section 9, T24N, R6W Devils Fork Gallup Pool Rio Arriba County, New Mexico

Very truly yours,

Ewell N. Walsh

Division Petroleum Engineer

cc:

ENW:EW

Mr. Emery Arnold

Oil Conservation Commission

Aztec, New Mexico

#### OIL CONSERVATION COMMISSION P. O. BOX 871 SANTA FE NEW MEXICO

April 3, 1963

Bl Paso Natural Gas Products Company

P. O. Box 1560

Farmington, New Mexico

Attentions Mr. Swell M. Walsh. Division Petroleum Engineer

Reference to made to Administrative order NoL-486, Gont Lonen: dated April 2, 1963.

Will you please change the number of this order to MSI-311. The number 486 was assigned to this order by orror.

very truly yours,

A. L. POMIER, Jr., Secretary-Director

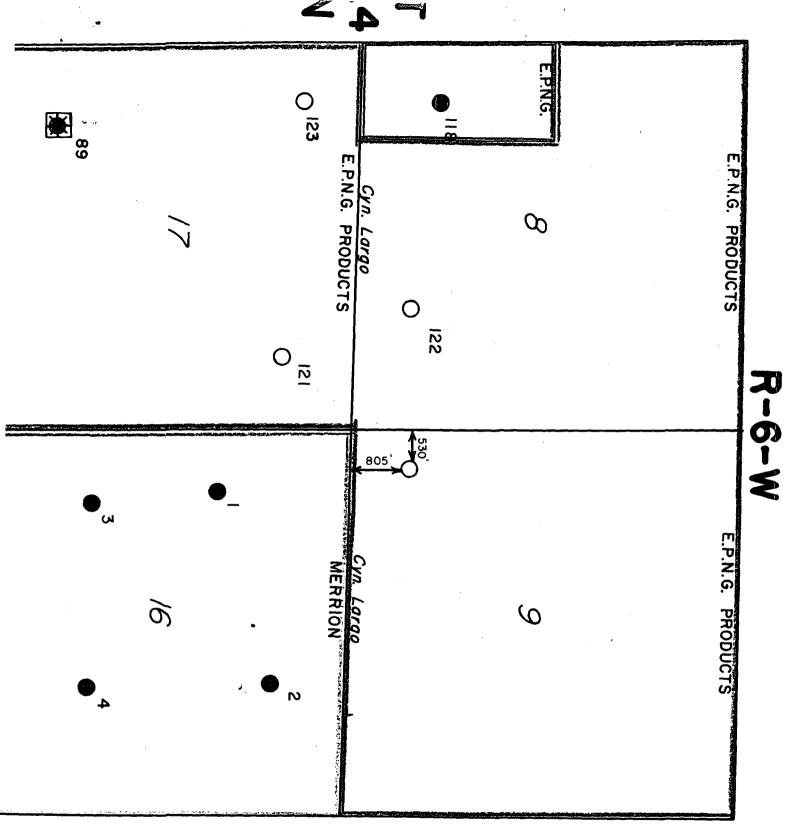
ALD/JWD/98E

Oil Conservation Commission - Astec United States Geological Survey - Parmington

# NEW MEXICO OIL CONSERVATION COMMISSION

Well Location and Acreage Dedication Plat

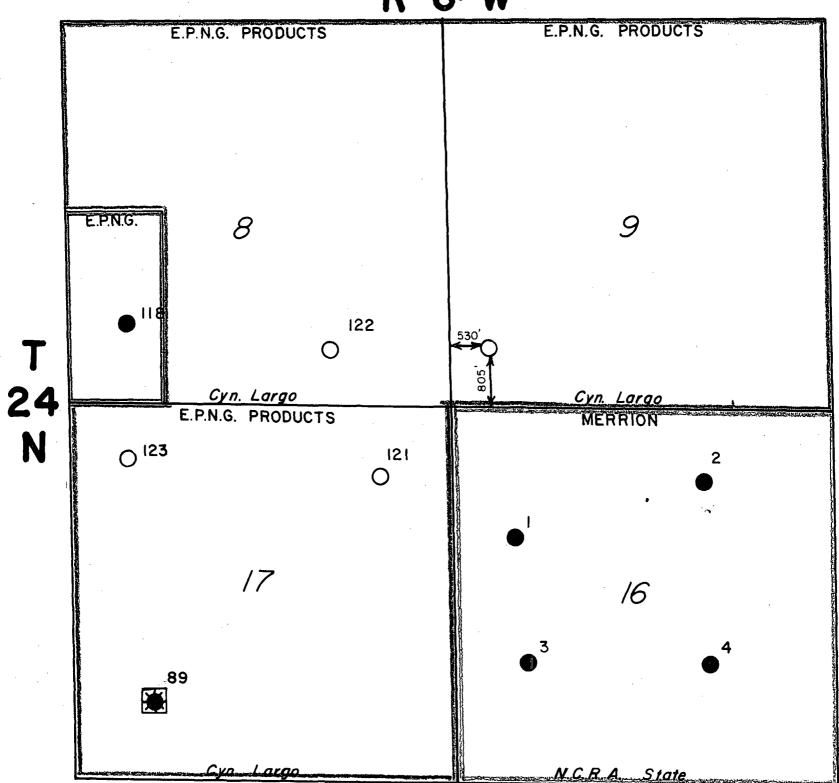
SECTION A.				March 22, 1963
	atural Gas Prod	ucts Company	Canyon L	argo Unit SF-078877
Well No	Unit Letter	Section 9	Township	North Range 6 West NMPM  Feet From West Line
County Rio Arri	D&	G. L. Elevation 653	O Dedicate	Acres Devils Fork
Name of Producing F			Pool	*
I. Is the Operator t	he only owner* in t	the dedicated acreage	outlined on the plat	below? YesNo
				s been consolidated by communitization of Consolidation
3. If the answer to	question Two is "	No," list all the own	ers and their respec	tive interests below:
-	OWNER		· ·	LAND DESCRIPTION
				Ö T
			** Varietistis of myletyld diretistissa have deletissa agarbaspel herenasaan	200
SECTION B.				
٠.			, •	This is to certify that the informa tion in Section A above is true and complete to the best of my knowl edge and belief.
				El Paso Natural Gas Products Co
	   			Original Signed EWELL' N. WALSH
	1	!		(REPRESENTATIVE)
				P.O. Box 1560, Farmington, N. 1
	3	3 S C.	<del> </del>	NEW MAN
SF-078 <b>877</b>				This is to certify that the well local from shown on the plot is Section E was plotted from field notes of actual surveys smade by me or unde
Rock				supervision and that the same supervision and supervision and the same supervision and the same supervision and
53 @ 1				Date Surveyed Feb. 26, 1963  Four States Engineering Co. FARMINGTON, NEW MEXICO
805	The state of the s			REGISTERED ENGINEER DR



# PLAT INDICATING UNORTHODOX LOCATION OF THE EL PASO NATURAL GAS PRODUCTS COMPANY

CANYON LARGO UNIT WELL SW/4 SW/4 Section 9, Township 24N, Range 6W Rio Arriba County, New Mexico

R-6-W



# PLAT INDICATING UNORTHODOX LOCATION OF THE EL PASO NATURAL GAS PRODUCTS COMPANY

CANYON LARGO UNIT WELL SW/4 SW/4 Section 9, Township 24N, Range 6W Rio Arriba County, New Mexico

## R-6-W

