NS1-685

El Paso Natural Gas Company

El Paso, Texas 79978

September 11, 1974

Land Address REPLY TO POST OFFICE BOX 990

Mr. A. L. Porter, Secretary and Director OIL CONSERVATION COMM. New Mexico Oil Conservation Commission

Post Office Box 2088 Santa Fe, New Mexico 87501

Dear Mr. Porter:

This is a request for administrative approval for an unorthodox gas well location in the Harris Mesa Chacra Extension pool. Terrain features make an orthodox location and access road expensive to build and maintain.

It is intended to locate the El Paso Natural Gas Company Lackey #7 2400' from the North line and 1500' from the West line of Section 26, T-28-N, R-9-W, NMPM, San Juan County, New Mexico. The Northwest Quarter of Section 26 is dedicated to this well.

The terrain in the Northwest Quarter of Section 26 is very rough. An orthodox location would require an access road with a greater than 12% grade which would be expensive to build and to maintain. Maintenance would be expensive because of erosional problems encountered in roads with this steep of a grade. For these reasons it is requested that the unorthodox location be approved.

All of the offsetting proration units are included in units of which El Paso Natural Gas Company is the operator.

Plats showing the proposed well location with terrain features and operator of offset leases are attached.

Yours truly,

L. O. Van Ryan

Santa Fe

Chief Division Drilling Engineer

LOVR:pb

cc: Emery Arnold w/attachments Jim Permenter w/attachments P. T. McGrath w/attachments

Verbal approach & mery 11/13/74

El Paso Natural Gas Company

El Paso, Texas 79978

September 11, 1974

ADDRESS REPLY 10 POST OFFICE BOX 990 FARMINGTON, NEW MEXICO 97401

Mr. P. T. McGrath U. S. Geological Survey Post Office Box 959 Farmington, New Mexico 87401

Re:

Application for Permit to Drill

Lackey #7

SENW Section 26, T-28-N, R-9-W Harris Mesa Chacra Extension

Dear Mr. McGrath:

Details regarding existing roads, pipelines, wells, etc. relative to the above well location are included on the previously submitted base maps, "Field Road Map" and "Composite Map No. 1".

The proposed new well location, new roads and new pipeline are shown on the attached plat along with connecting existing roads and pipelines in the vicinity of the proposed new well.

Water for drilling and completion operations will be obtained from the following location: a water hole located in the SW/4 Section 17, T-28-N, R-8-W.

Waste material will be disposed of by burial in the burn pit, latrine, or reserve pit as applicable. There will be no camp nor air strip associated with drilling this well. Upon completion or abandonment of this well, the location will be cleaned and leveled and a dry hole marker placed, if applicable.

Yours very truly,

D. J. Brisco

D. G. Brisco

Drilling Clerk

APPROVED BY

CONDITIONS OF APPROVAL, IF ANY:

SUBMIT IN TRIPLICATE*

(Other instructions on reverse side)

Form approved. Budget Bureau No. 42-R1425.

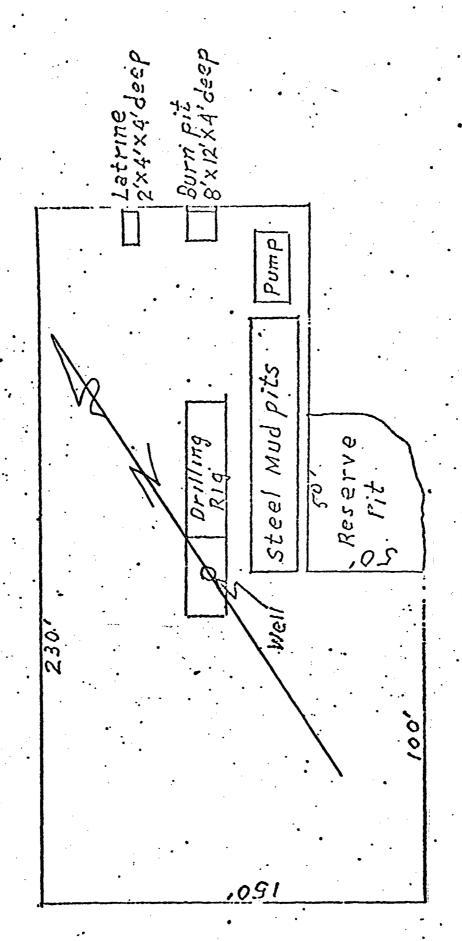
UNITED STATES DEPARTMENT OF THE INTERIOR

DEPARTMENT OF THE INTERIOR						5. LEASE DESIGNATION AND SERIAL NO.			
GEOLOGICAL SURVEY					SF 077111				
	FOR PERMIT	O DRILL, I	DEEPE	N, OR PLUG	BACK	6. IF INDIAN, ALLOTTEE OR TRIBE NAME			
1a. TYPE OF WORK DRI b. TYPE OF WELL	LL 🛚	DEEPEN [PLUG BA	ACK 🗆	7. UNIT AGREEMENT NAME			
	S OTHER		SIN ZON	CLE X MULT		8. FARM OR LEASE NAME			
2. NAME OF OPERATOR						Lackey			
	al Gas Company					9. WELL NO.			
3. Address of Operator PO Box 990,	Farmington, NM	87401				10. FIELD AND POOL, OR WILDCAT			
4. LOCATION OF WELL (Re	eport location clearly and	in accordance wit	h any St	ate requirements.*)	/	Harris Mesa Chacra Ext.			
are durate	2400'N, 150	0'W				11. SEC., T., R., M., OR BLK. AND SURVEY OR AREA			
At proposed prod. zon	e					Sec. 26, T-28-N, R-9-W			
14. DISTANCE IN MILES A	ND DIRECTION FROM NEA	REST TOWN OR POS	T OFFICE	•	, , , , , , , , , , , , , , , , , , , ,	12. COUNTY OR PARISH 13. STATE			
						San Juan NM			
LOCATION TO NEAREST PROPERTY OR LEASE L	15. DISTANCE FROM PROPOSED® LOCATION TO NEAREST PROPERTY OR LEASE LINE, FT. (Also to pearest drig, unit line, if any)			OF ACRES IN LEASE	17. NO. C	17. NO. OF ACRES ASSIGNED TO THIS WELL 00			
18. DISTANCE FROM PROP TO NEAREST WELL, DI	OSED LOCATION*		19. PRO	POSED DEPTH	20. ROTA	20. ROTARY OR CABLE TOOLS			
OR APPLIED FOR, ON THI	S LEASE, FT.		<u> </u>	3550'		Rotary			
21. ELEVATIONS (Show whe	ther DF, RT, GR, etc.)	•				22. APPROX. DATE WORK WILL START*			
6160'GL 23	I	PROPOSED CASII	NG AND	CEMENTING PROG	RAM				
SIZE OF HOLE	SIZE OF CASING	WEIGHT PER F	оот	SETTING DEPTH		QUANTITY OF CEMENT			
12 1/4"	8 5/8''	24.0#		120'	105 cı	u.ft. to circulate			
6 3/4"	2 7/8"	6.4#		3550'	630 cı	i.ft. to cover Ojo Alamo			
				·					
Selectively pe	rforate and sand	lwater fract	ure th	e Chacra form	ation.				
The NW/4 of	Section 26 is dec	licated to the	ie wal	1	.*				
2110 2111/ 1 01	beetion 20, is dee	iteated to th	is wer	1.	· , · · · · · · · · · · · · · · · · · ·	T			
				: ^					
*	Salar Sa								
	· · · · · · · · · · · · · · · · · · ·				•				
	•				•	et e e e e e e e e e e e e e e e e e e			
			•		•				
						• • • • • • • • • • • • • • • • • • •			
N ABOVE SPACE DESCRIBE one. If proposal is to o reventer program, if any	Irill or deepen directiona	proposal is to deep lly, give pertinent	en or pli data on	ng back, give data on subsurface locations	present prod	uctive zone and proposed new productive d and true vertical depths. Give blowout			
4. SIGNED .	1. Duices		·LE	Drilling C	Clerk	September 10, 19			
(This space for Feder	al or State office use)								
	•								
PERMIT NO.	· · · · · · · · · · · · · · · · · · ·	·= ··		PPROVAL DATE					

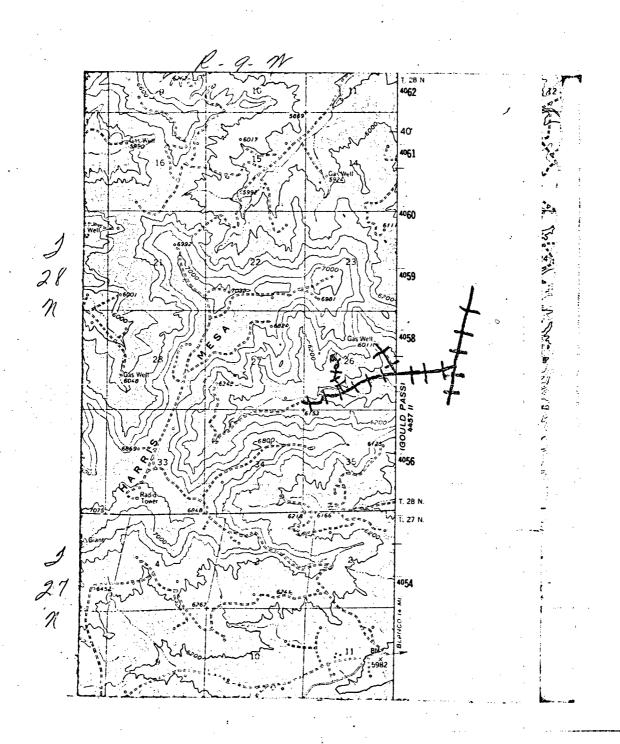
MEN MEAILO UIL CONSERVATION COMMISSION WELL LOCATION AND ACREAGE DEDICATION PLAT

All distances must be from the outer boundaries of the Section.							
Operator EL PA	ASO NATURAL	GAS COMPANY	LACKEY	(SI	F-077111)	Well No.	
Unit Letter F	Section 26	Township 28-N	Range 9-W	County	SAN JUAN	· ·	
Actual Footage Loc 2400	Actual Footage Location of Well: 2400 NORTH line and feet from the line						
Ground Level Elev. 6160	Producing For		UNDES I	GNATED C	HACRA Dedic	160.00	
1. Outline th	1. Outline the acreage dedicated to the subject well by colored pencil or hachure marks on the plat below.						
•	2. If more than one lease is dedicated to the well, outline each and identify the ownership thereof (both as to working interest and royalty).						
•	3. If more than one lease of different ownership is dedicated to the well, have the interests of all owners been consolidated by communitization, unitization, force-pooling.etc?						
Yes	☐ No If an	nswer is "yes;" type of	consolidation _				
		owners and tract descr	iptions which ha	ve actually be	een consolidated.	(Use reverse side of	
No allowa		ed to the well until all					
forced-poo sion.	ling, or otherwise)	or until a non-standard	unit, eliminatin	g such interes	ts, has been appr	oved by the Commis-	
×		×××××			CEF	TIFICATION	
Ridge with the last the state of the state o	W.	#			I hereby certify	that the information con-	
						true and complete to the dedge and belief.	
Marin En	Will to the state of the state		į		A. G.	Bucco	
SF-07/1	+ 10 -11	8 g			Name Drilling Cl	erk	
		nt X			Position El Paso Na	tural Gas Co.	
	The second second	• a 🕅		: :	Company September	10, 1974	
1500	· E	, 11/2 m 36			Date		
		ÀSECTION 26					
English with	The the with the the			•	· I	y that the well focation	
	!		<u> </u>		1 :	lat was plotted from field surveys made by me or	
			į		1	rision, and that the same rrect to the best of my	
	-				knowledge and b	elief.	
	1		į.		Date Cirveyed		
<u> </u>	1			:	JULY 1	5, 1974	
	ì		.		Registered Profes		
					Schide	Melin	
0 330 660	90 1320 1650 1986	2310 2640 2000	1200 1000	500	Certificate No.	1760	

LACKEY NO. 7



Lackey # 1 Smnn/4 Sec. 26, 2-28.11, R-9-1



LEGEND OF RIGHT-OF-WAYS

EXISTING	ROADS	·
EXISTING	PIPELINES	
EXISTING	ROAD & PIPELIN	Œ -
PROPOSED	ROADS	
PROPOSED	PYPELINES	++++
PROPOSED	ROAD & PIPELIN	Œ'———

El Paso N.G. Co. El Paso N.G. Co. El Poso N.G. Co. El Paso N.G. Co. El Paso N.G. Co. 9(Chacra) 2 (Chacra) 8 (Chacra) Hancock "A" Lackey El Paso N.G.Co. El Paso N.G. Co. 7 (Chacra) Lackey Hancock "A"

					ENG. REC.		DATE
}	 				DRAWN	J. H.	8/30/74
					CHECKED		· ·
					CHECKED		
					PROJ. APP.		
PRT.	SEP.	DATE	то	w.o.	DESIGN		† -
PRINT RECORD			w.o.	*********	•		



El Paso Natural Gas Company

CHACRA OWNERSHIP

7 Lackey (Chacra), Sec. 26-28N-9W San Juan Co., New Mexico

SCALE: 3"= 1 mi.

DWG. NO.

REV

h51-685

OIL CONSERVATION COMMISSION DISTRICT

NOV 1 R 1977

CE COLUMNATION CONTR.
Santa Fe

OIL CONSERVATION COMMISSION	DATE //-//- 7	4
BOX 2088 SANTA FE, NEW MEXICO	RE: Proposed MC	
DANTA FE, NEW FEATOU	Proposed DHC	
	Proposed NSL	
Jim Kupteina	Proposed SWD	
Jim Nupleina	Proposed WFX	
1	Proposed PMX	
	- · ·	
	·	
Gentlemen:		
	0 7 3 4 10 5 /	
I have examined the application dated	Sept 20 1974	
for the F/Paso Not. 6asoo. Lease as	alkey 7 F-zc	· 28N-9U
operator nearest and	id wedt not	. 20
and my recommendations are as follows:		
Topography ventient -	21	
- superficiency of varying -	ppon	•

Yours very truly,


Eury Ellen of

El Paso Malural Gas Company

El Paso, Texas 79978

September 11, 1974

Mr. P. T. McGrath
U. S. Geological Survey
Post Office Box 959
Farmington, New Mexico 87401



Re:

Application for Permit to Drill Lackey #7 SENW Section 26, T-28-N, R-9-W Harris Mesa Chacra Extension

Dear Mr. McGrath:

Details regarding existing roads, pipelines, wells, etc. relative to the above well location are included on the previously submitted base maps, "Field Road Map" and "Composite Map No. 1".

The proposed new well location, new roads and new pipeline are shown on the attached plat along with connecting existing roads and pipelines in the vicinity of the proposed new well.

Water for drilling and completion operations will be obtained from the following location: a water hole located in the SW/4 Section 17, T-28-N, R-8-W.

Waste material will be disposed of by burial in the burn pit, latrine, or reserve pit as applicable. There will be no camp nor air strip associated with drilling this well. Upon completion or abandonment of this well, the location will be cleaned and leveled and a dry hole marker placed, if applicable.

Yours very truly,

D. G. Brisco

D. G. Brisco

Drilling Clerk