NSL

ABOVE THIS LINE FOR DIVISION USE ONLY

### NEW MEXICO OIL CONSERVATION DIVISION

- Engineering Bureau -

#### ADMINISTRATIVE APPLICATION COVERSHEET

|         | THI         | 18 COVER           | RSHEET IS MAND.                                | ATORY FOR ALL AD                                 | MINISTRATIVE AP   | PUCATIONS FOI  | R EXCEPTIONS TO  | DIVISION RULES AND REG   | JULATIONS        |
|---------|-------------|--------------------|--|--|---|--|--|--|------------------|
| Applica |             | OHC-D<br>(PC       | ]<br>ownhole Co<br>Pool Comn:<br>WFX-W:<br>SW] | ningling] [Ol<br>aterflood Expa<br>/D-Salt Water | al Drilling] (<br>[CTB-Lease<br>LS - Off-Leas<br>ansion] [PM<br>Disposal] [ | SD-Simulta<br>Comminglin<br>e Storage]<br>IX-Pressure<br>IPI-Injectior | neous Dedica<br>g] [PLC-Po<br>[OLM-Off-Lo<br>Maintenance<br>I Pressure Inc | ation]<br>ol/Lease Comming<br>ease Measurement<br>e Expansion] | .]               |
| [1]     |             | A]                 | Location -                                     | ON - Check<br>- Spacing Ur<br>□ NSP              | uit - Directio  | onal Drilli  |  | APR - 1 1999   |                  |
|         |             | Check<br>B]        | •  | for [B] or [C<br>ling - Storag<br>CTB            | -   | ement  |  | OLM  | ulida<br>Portari |
|         | [(          | C]                 | -  | - Disposal - I                                   |   | crease - En  | hanced Oil   |  |                  |
| .]      |             | <b>CAT</b> ]<br>A] |  | UIRED TO   |   |  |  | ☐ Does Not Ap  | ply              |
|         | I)          | B]                 | Offset   | Operators, L                                     | .easeholder   | s or Surfac  | e Owner  |  |                  |
|         | [(          | C]                 | ☐ Applica                                      | ation is One                                     | Which Req   | uires Publ   | ished Legal  | Notice   |                  |
|         | []          | D]                 |  | ation and/or<br>Bureau of Land Ma                |   |  |  |  |                  |
|         | []          | E]                 | ☐ For all                                      | of the above                                     | e, Proof of l   | Notification   | n or Publica   | tion is Attached,  | and/or,          |
|         | IJ          | F]                 | ☐ Waiver                                       | rs are Attach                                    | ed  |  |  |  |                  |
| [3]     | INFORM      | MATI               | ON / DAT                                       | TA SUBMIT  | TTED IS C   | OMPLET   | E - Stateme  | ent of Understand  | ding             |
| l herel | y certify t | hat I,             | or personn                                     | nel under my                                     | supervisio  | n, have rea  | d and comp   | lied with all app  | licable R        |

Regulations of the Oil Conservation Division. Further, I assert that the attached application for administrative approval is accurate and complete to the best of my knowledge and where applicable, verify that all interest (WI, RI, ORRI) is common. I further verify that all applicable API Numbers are included. I understand that any omission of data, information or notification is cause to have the application package returned with no action taken.

Note: Statement must be completed by an individual with supervisory capacity.



ARCO Permian 600 N Marienfeld Midland TX 79701 Post Office Box 1610 Midland TX 79702 Telephone 915 688 5200

March 18, 1999

Oil Conservation Division 2040 South Pacheco Santa Fe, New Mexico 87505

#### Gentlemen:

Under the provisions of NMOCD Rule 104.F(d), ARCO Permian requests administrative approval for unorthodox location for its Washington "33" State #26, a recompletion of a previously drilled well in the in the Artesia (Queen-Grayburg-San Andres) Field to the Artesia (Glorieta-Yeso) field. Plans are to downhole commingle both of these zones. The location for this well is 150'FSL and 1650'FWL of Section 33, T17S, R28E, Eddy County, New Mexico. This well was drilled at an approved unorthodox location for the Artesia (Queen-Grayburg-San Andres) field, division order no. NSL-915-B dated June 19, 1998.

As required, we are submitting a plat showing the subject 40-acre spacing unit with the unorthodox location, a map identifying the adjoining and diagonal encroached-upon leases and wells, and a list of affected parties.

Should you have any questions, please do not hesitate to call Donald Knipe at 915-688-5316. Thank you for your assistance in this matter.

Sincerely,

Laurle Cherry

Regulatory/Compliance Assistant

EAC:lc

cc:

NMOCD, Artesia, New Mexico

**Enclosures** 

District I.
PO Box 1980, Hobbs, NM 88241-1980
District II
811 S. 1st Street, Artesia, NM 88210-2834
District III
1000 Rio Brazos Rd., Aztec, NM 87410
District IV
2040 South Pacheco, Santa Fe, NM 87505

#### State of New Mexico Energy, Minerals & Natural Resources Department

OIL CONSERVATION DIVISION 2040 South Pacheco Santa Fe, NM 87505 Form C-101 Revised October 18, 199 Instructions on bac Submit to Appropriate District O State Lease - 6 Copie Fee Lease - 5 Copie

☐ AMENDED REPORT

| APPLIC   | CATION                      | I FOR F                               | ERMIT                                    | ΓΟ DR                   | ILL, RE-E   | NTE  | R, DE      | EPEN,             | PLUGBA                  | ACK    |  | D A ZONE          |
|--|-----------------------------|---------------------------------------|--|-------------------------|---|--|------------|-------------------|-------------------------|--------|--|-------------------|
|  |                             | <sup>1</sup> Op                       | erator name a                            | nd Addres               | s   |  |            |                   |                         | l      | <sup>2</sup> OGR                                 | ID Number         |
| ARCO PERMIA  | N                           |                                       |  |                         |   |  |            |                   |                         |        | 0  | 00990             |
| P.O.BOX 161  | P.O.BOX 1610                |                                       |  |                         |   |  |            |                   |                         |        |  |                   |
| MIDLAND, TX  | 79702                       |                                       |  |                         |   |  |            |                   |                         |        | 30-0 15-2  | 22464             |
| <sup>4</sup> Pro   | perty Code                  |                                       | ""                                       | ····· ,                 | 5   | Proper   | ty Name    |                   |                         |        | 6  | Well No.          |
|  | 22954                       |                                       |  |                         | <u>WASHI</u>  | NGTON  | "33" 5     | STATE             |                         |        |  | 26                |
|  |                             |                                       |  |                         | <sup>7</sup> Surface  | Loca   | tion       |                   |                         |        |  |                   |
| UL or lot no.  | Section                     | Township                              | Range                                    | Lot. Idn                | Feet from   | the  | North/S    | outh Line         | Feet from the           | Ea     | ast/West line                                    | County            |
| N  | 33_                         | 175                                   | 28E                                      |                         | 150   | , [  | SO         | UTH               | 1650                    |        | WEST   | EDDY              |
|  |                             | 8                                     |  | d Botto                 | m Hole Lo   |  |            |                   |                         | face   |  |                   |
| UL or lot no.  | Section                     | Township                              | <del></del>                              | Lot. Idn                | Feet from   |  |            |                   | Feet from the           |        | ast/West line                                    | County            |
|  | <u> </u>                    | 9 Proposed                            | l Pool 1                                 | L                       |   | ┰┙   |            |                   | 10 Propose              | d Pool | 2  |                   |
| -  |                             | ARTESIA                               |  |                         |   |  |            | Al                | RTESIA (GLO             |        |  |                   |
| 11 Work  | Type Code                   | 12                                    | Well Type (                              | Code                    | <sup>13</sup> Cable   | /Rotar   | у          | <sup>14</sup> Lea | se Type Code            |        | <sup>15</sup> Ground I                           | evel Elevation    |
|  | R                           |                                       | 00                                       |                         |   | R  | t s        |                   |                         | 3660   |  |                   |
| <sup>16</sup> Mı   | ıltiple                     |                                       | <sup>17</sup> Proposed D                 | Depth 18 Form           |   | ation 19 Contractor                              |            |                   | <sup>20</sup> Spud Date |        |  |                   |
|  | NO                          | 1                                     | 3200                                     | SAN AND                 |   | RES/YESO   |            | 1                 | 5/99                    |        |  |                   |
|  | 110                         |                                       | <u></u>                                  | <sup>21</sup> Prop      | osed Casir  |  |            | ent Pro           | ogram                   |        |  | W 33              |
| Hole S   | Size                        | Cas                                   | ing Size                                 | <del></del>             | g weight/foot   | <del>,                                    </del> | Setting De |                   | Sacks of Ce             | ment   | Fet  | imated TOC        |
|  |                             |                                       |  | 24#                     |   | 595  |            | - L               |                         | HICH   | <del>                                     </del> | SURF              |
| 11<br>7.7.   |                             | _                                     | -5/8<br>-1/2                             | 15.5                    |   |  | 6368'      |                   | 350<br>1250             |        | SURF   |                   |
|  | 8                           |                                       | -1/2                                     |                         |   |  | 0308       |                   | 1250_                   |        |  | SUKF              |
| 22Describe the   | nronosod nr                 | rooman If th                          | vie application                          | is to DEE               | DENI OT DI LIC B  | ACY ~  | ing the d  |                   |                         |        |  |                   |
| Describe the blo   | ND COMPLI<br>'. PLANS       | ntion progra<br>ETED AS 7<br>S ARE TO | m, if any. Us<br>THE WASHIN<br>RECOMPLET | e additiona<br>GTON "33 | PEN OF PLUG B<br>al sheets if neces<br>B" STATE #20<br>RFING AND TI | ssary<br>6 IN                                    | 1998 II    | n the ai          | RTESIA (0-0             | GB-SA  | N) FIELD.  | osed new producti |
| <sup>23</sup> I hereby certified finy knowledge Signature: | ty that the inge and belief |                                       | iven above is                            | true and co             | omplete to the b  |  | oved by:   | OIL C             | ONSERVA                 | ATIC   | ON DIVIS   | ION               |
| Printed name: L  | AURIE CH                    | ERRY                                  | U  |                         |   | Title:   |            |                   |                         |        |  |                   |
| Title:   | EG./COMP                    | . ASST                                | -  |                         |   | Approval Date: Expiration Date:                  |            |                   |                         |        |  |                   |

DISTRICT I P.O. Box 1980, Hobbs, NM 88241-1980

#### State of New Mexico

Energy, Minerals and Natural Resources Department

Form C-102 Revised February 10, 1994 Submit to Appropriate District Office

State Lease - 4 Copies Fee Lease - 3 Copies

DISTRICT II P.O. Drawer DD, Artesia, NM 88211-0719

DISTRICT III 1000 Rio Brazos Rd., Aztec. NM 87410

DISTRICT IV P.O. BOX 2088, SANTA FE. N.M. 87504-2088

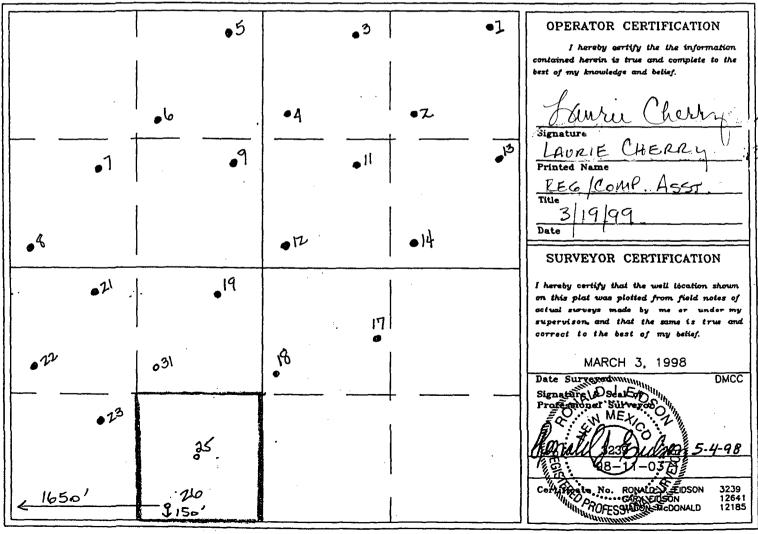
#### OIL CONSERVATION DIVISION

P.O. Box 2088

Santa Fe, New Mexico 87504-2088

☐ AMENDED REPORT

|                |           | . 1         | WELL LO       | CATION   | AND ACRE      | AGE DEDICATION                 | ON PLAT       |                |           |
|----------------|-----------|-------------|---------------|----------|---------------|--------------------------------|---------------|----------------|-----------|
| API Number     |           |             |               | ool Code |               |                                |               |                |           |
| 30-015         |           | 464         | 032           | -30      |               | ARTESIA C                      | Q-C-3A)       |                |           |
| Property (     |           |             |               |          | Property Naz  |                                |               | Well Number    |           |
| 2295           | ·4        |             |               | WASH     | INGTON 33     | STATE                          |               | 26             |           |
| OGRID N        | o.        |             |               |          | Operator Naz  |                                |               | Elevation      |           |
| 00099          | 0         | <u></u>     |               | A        | RCO PERMI     | AN                             |               | 30.60          |           |
|                |           |             |               |          | Surface Loc   | ation                          |               | <u> </u>       |           |
| UL or lot No.  | Section   | Township    | Range         | Lot Idn  | Feet from the | North/South line               | Feet from the | East/West line | County    |
| 2              | 33        | 17 S        | 28 E          |          | 150           | SOUTH                          | 1650          | WEST           | EDDY      |
|                |           |             | Bottom        | Hole Loc | ation If Diff | erent From Sur                 | face          |                |           |
| UL or lot No.  | Section   | Township    | Range         | Lot Idn  | Feet from the | North/South line               | Feet from the | East/West line | County    |
| Dedicated Acre | s Joint o | r Infill Co | nsolidation ( | Code Ore | der No.       |                                | <u>l</u>      |                |           |
| NO ALLO        | OWABLE V  |             |               |          |               | UNTIL ALL INTEF<br>APPROVED BY |               | EN CONSOLIDA   | ATED      |
|                |           |             | •5            |          | •3            | •1                             | 1 hereby      | R CERTIFICAT   | formation |



DISTRICT I P.O. Box 1980, Hobbs, NM 88241-1980

#### State of New Mexico

Rnergy, Minerals and Natural Resources Department

Form C-102 Revised February 10, 1994

Submit to Appropriate District Office

State Lease - 4 Copies Fee Lease - 3 Copies

DISTRICT II P.O. Drawer DD, Artosia, NM 88211-0719

DISTRICT III 1000 Rio Brazos Rd., Aztec, NM 87410

P.O. BOX 2088, SANTA FE, N.M. 87504-2088

DISTRICT IV

OIL CONSERVATION DIVISION

P.O. Box 2088

Santa Fe, New Mexico 87504-2088

☐ AMENDED REPORT

#### WIREL LOCATION AND ACDRACE DEDICATION DIAT

|                             |         |          | WELL LO         | CATION    | AND ACREA       | GE DEDICATION    | ON PLAT          |                      |            |
|-----------------------------|---------|----------|-----------------|-----------|-----------------|------------------|------------------|----------------------|------------|
|                             | Number  | . 1      | 4               | Pool Code | ΤΛ              |                  | Pool Name        |                      |            |
| 30-015-22464 96930 ARTE     |         |          |                 | RTESIA (  | CLORIETA        | 1- YESO          | )                |                      |            |
| Property Code Property Name |         |          |                 |           | Well Number     |                  |                  |                      |            |
| 22954                       |         |          |                 | WAS       | SHINGTON 33     | 26               |                  |                      |            |
| OGRID No.                   |         |          |                 |           | Operator Nam    |                  |                  | Elevation            |            |
| 00990                       |         |          |                 |           | ARCO PERM       | IAN              |                  | 3660                 |            |
|                             |         |          |                 |           | Surface Loca    | ation            |                  |                      |            |
| UL or lot No.               | Section | Townshi  | p Range         | Lot Idn   | Feet from the   | North/South line | Feet from the    | East/West line       | County     |
| $\mathcal{N}$               | 33      | 17 S     | 28 E            |           | 150             | 50UTH            | 1650             | WEST                 | EDDY       |
|                             |         |          | Bottom          | Hole Loc  | cation If Diffe | rent From Sur    | face             |                      |            |
| UL or lot No.               | Section | Townshi  | p Range         | Lot Idn   | Feet from the   | North/South line | Feet from the    | East/West line       | County     |
|                             |         |          |                 |           |                 |                  |                  |                      |            |
| Dedicated Acres             | Joint o | r Infill | Consolidation ( | Code Or   | der No.         |                  |                  |                      |            |
| 40                          |         |          |                 |           |                 |                  |                  |                      |            |
| NO ALLO                     | WABLE V |          |                 |           |                 | NTIL ALL INTER   |                  | EN CONSOLIDA         | ATED       |
| -                           |         | OR A     | NON-STAN        | DARD UN   | IIT HAS BEEN    | APPROVED BY      | THE DIVISION     |                      |            |
|                             | 1       |          |                 |           |                 |                  | ODDD MO          | D. ONDOWNOUGH        | Tron 1     |
|                             |         |          |                 |           | 1               |                  | OPERATO          | R CERTIFICAT         | TON        |
|                             |         |          |                 |           |                 |                  | 11               | , certify the the in | · 1        |
|                             |         |          |                 | j.        |                 |                  | contained herein | is true and compl    | ete to the |

| OR A NOT            | N-STANDARD UNIT HAS | BEEN APPROVED BY | THE DIVISION   |
|---------------------|---------------------|------------------|--|
|                     |                     |                  | OPERATOR CERTIFICATION  I hereby certify the the information contained herein is true and complete to the best of my knowledge and belief.   |
| -1                  | -9                  | •2               | Signature  LAURIE CHERRY  Printed Name   |
| 10                  | •12                 | 14               | REG. C.MP. H351. Title 3   19   99 Date  SURVEYOR CERTIFICATION  |
| •21                 |                     |                  | I hereby certify that the well location shown on this plat was plotted from field notes of actual surveys made by me or under my supervison, and that the same is true and correct to the best of my belief. |
| • 23                |                     |                  | FEBRUARY 26, 1998  Date Surveyed CDG  Signature & Sept. Atting  Professional Surveyor 1, 1998  Difference of the Sept. 3-04-98   |
| o24 o <sup>26</sup> |                     |                  | Geraficate No. RONA OF EIDSON 3239  Certaficate No. RONA OF EIDSON 12641   |

# Geologic and Engineering Discussion Amended Unorthodox Recompletions at Artesia (Glorieta-Yeso) Field (ARCO's Washington "33" State # 26) Section 33, T17S, R 28E, Eddy Co, NM

#### Summary:

ARCO Permian requests approval for recompletion of the cited unorthodox Washington "33" State well into the Artesia (Glorieta-Yeso) Pool. We now plan to recomplete this well in the Glorieta-Yeso, also and commingle the Yeso with the Artesia (Q-G-SA) Pool. Recompletions of these old Abo wells are required for geologic, economic, and engineering reasons. All interests on this 600-acre State Land Office Lease No. X-00647 lease are common, and ARCO holds 100% of all rights down to the top of Abo shale.

#### Background of ARCO NSL Requests in the Area:

ARCO was granted NMOCD approval for re-completing each of these wells to the Artesia (Oueen-Grayburg-San Andres) Pool by NSL 915-B.

Division Administrative Orders NSL-915-A, NSL-4003, NSL-4007, NSL-4035, NSL-4060, and NSL-4036 have also been granted for other unorthodox Artesia (Queen-Grayburg-San Andres) locations on the same lease.

#### Washington #9 and #14, and Other Wells' Results:

In June 1998, ARCO completed Washington #9 in unit letter F of Section 33 for 28 BOPD, 65 MCFD and 716 BWPD, but the well has declined to about 10 BOPD. A copy of this log showing the Yeso dolomite pay is attached. Washington #14 in Unit letter H was also completed in June from the Yeso, and potentialed for 9 BOPD, 25 MCFD, and 863 BWPD, and now pumping around 40 BOPD. This new field has been designated the Artesia (Glorieta-Yeso) Pool. These wells also have uphole San Andres pay, as shown on the second attached log. Washington #1, 3, 5, 15, 18, and 28 are currently testing in the Artesia (San Andres).

#### Geology:

The Yeso (the upper part of which is sometimes called the Paddock Formation) is a fine-crystalline, anhydritic, slightly vuggy dolomite that lies under the Glorieta sand. The lower Yeso (which we are not producing from) is sometimes called the Blinebry, Tubb, and Drinkard in Lea County. A structure map of the top Glorieta sand, which is a better geologic marker than the Yeso, has been provided. This map shows up to 5-degree dip to the SE in Section 33, with the "crest" of the structure plunging due east, one mile north of us in Section 28. The gross 250' of Yeso pay we produce from is the same dolomite interval as found at Atoka (Glorieta/Yeso) Field, East Empire (Yeso) Field, and is the deeper Grayburg-Jackson (4000' San Andres) pay. This dolomite rarely produces without a major frac job.

The San Andres dolomite is an established pay from offset wells adjacent to our Washington lease, and maps showing top San Andres Structure and Gross Pay are included. The San Andres structure dips SE and is similar to the Glorieta structure. Gross San Andres pay interval across Section 33 ranges from 500 to 600'.

#### **Engineering Justification for Revised NSL Request:**

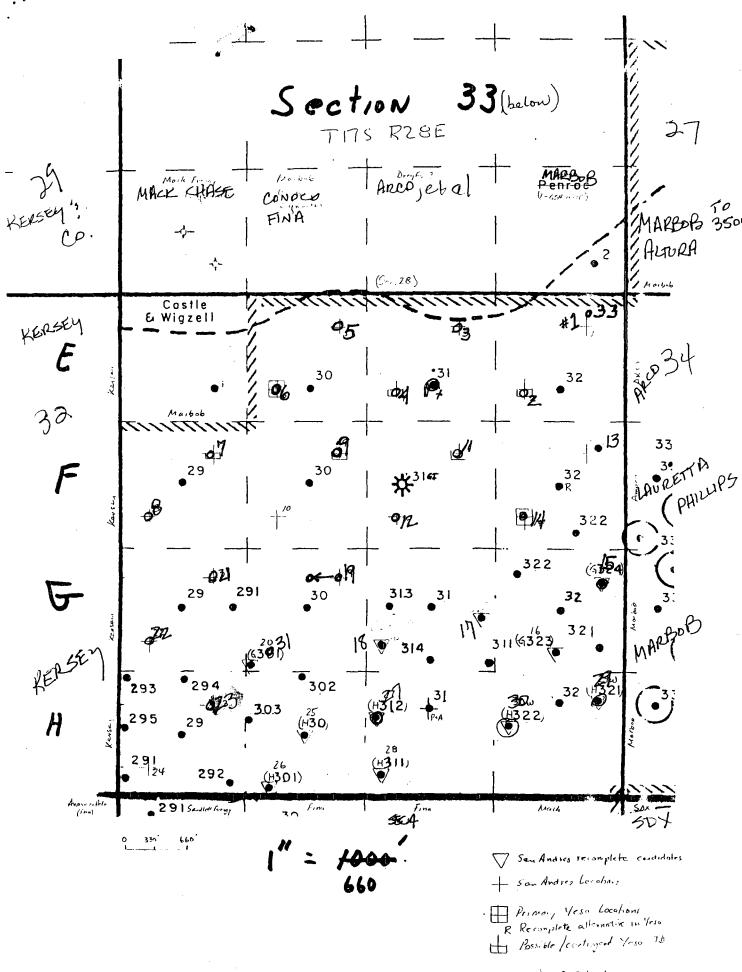
ARCO will need 2 strategically spaced wells in each 40-acre tract to recover 50 MBO per well in the Artesia (Q-G-SA) Field. The Glorieta-Yeso pay, with about 35 MBO per 20-acre location, is marginally economic, but only if completion cost is minimized. With current technology, the drainage radius for San Andres or Yeso completions is 10 acres or less, so we do not expect to be affecting any offset owner's correlative rights with these unorthodox recompletions.

#### **Production Planning:**

We plan to soon apply to vertically expand the Artesia (Q-G-SA) Field to include the Yeso, and thus enable co-mingling Yeso with San Andres to keep the wells economic, as was done at Grayburg-Jackson Field by Marbob.

#### Conclusion

ARCO respectfully requests approval to recomplete this well to the Glorieta-Yeso pay. Offset operators of San Andres and Yeso rights have been notified.



2BP 2/19/98

#### STATE OF TEXAS

#### COUNTY OF MIDLAND

**BEFORE ME**, the undersigned authority on this day personally appeared Laurie Cherry, a Regulatory Compliance Assistant with **ARCO Permian**, who being by me duly sworn, deposes and states that the persons listed on the foregoing attached list has been sent a copy on March 18, 1999, Oil Conservation Division Form C-101 (and supporting documentation) entitled, "Application For Permit to Drill or Deepen" for the Washington "33" State #26.

**ARCO Permian** 

Laurie Cherry

**SUBSCRIBED AND SWORN** TO before me on March 18, 1999, to certify which witness my hand and seal of office.

LEIGH ANN LANE
Notary Public, State of Texas
My Commission Expires: L2-12-2000

OTARY PUBLIC. STATE OF TEXAS

## OFFSET OPERATORS WASHINGTON "33" STATE #26

Bulldog Energy Corp. P. O. Box 668 Artesia, New Mexico 88210

Altura Energy Ltd. P. O. Box 4294 Houston, Texas 77210

Jackie Brewer dba Sandlott Energy 1504 W. Madison Lovington, New Mexico 88260

Fina Oil and Chemical Company Attn: Mr. Keith Turner P. O. Box 62102 Houston, Texas 77205-2101

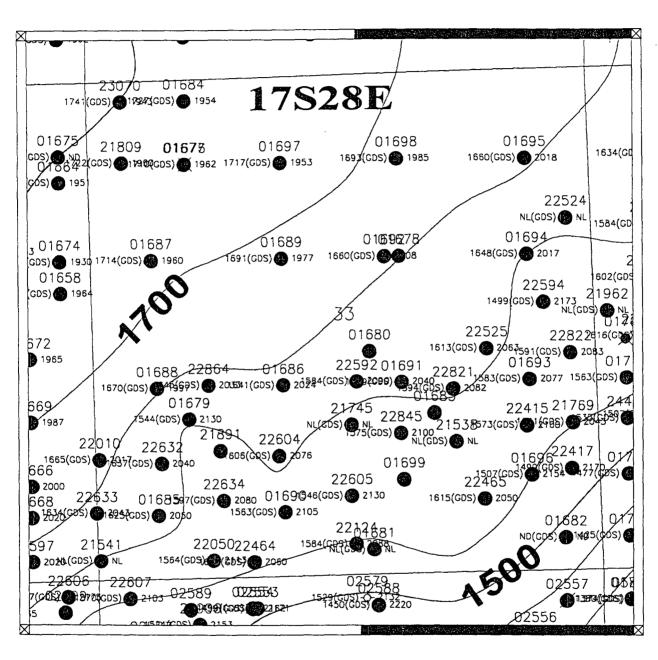
Tom L. Ingram 100 S. Kentucky Roswell, New Mexico 88201

PC, Ltd. P. O. Box 911 Breckenridge, Texas 76024

Eugene E. Nearburg Estate C/o Gretchen Nearburg 1608 Lakeway Blvd. Austin, Texas 78734

Ben A. Copass, Jr. P. O. Box 606 Cisco, Texas 76437

Altura Energy, Ltd. P. O. Box 4294 Houston, Texas 77210



|          | ARCO PERMIAN                              | 1         |
|----------|---|-----------|
| SND      | EDDY CO NM<br>EMPIRE ABO<br>R STRUCTURE C | C.1.: 50° |
| OPEARCY  | EDOY CO OLJ                               | 4/2/98    |
| CJINENEZ | Scale 1 12000                             | EMPREIA   |

Scale 1:12000.