A Tenneco Company

CERTIFIED MAIL
Return Receipt Requested

Penthouse 720 South Colorado Blvd. Denver, Colorado 80222 (303) 758-7130

October 17, 1979



New Mexico Oil Conservation Division P. O. Box 2088 Santa Fe, New Mexico 87501

Attention: Mr. Joe D. Ramey

New Mexico 0il Conservation Division 1000 Rio Brazos Road Aztec, New Mexico 87401

Attention: Mr. A. R. Kendrick

RE: Application for Unorthodox Location

Tenneco Delhi-Taylor 5-E

Proposed Infill Dakota Gas Well San Juan County, New Mexico

#### Gentlemen:

Attached in duplicate (to each office) are a well location plat C-102 and ownership plat for the above captioned Dakota infill gas well.

The Delhi-Taylor 5-E proposed site is 2350 FSL, 990 FEL, Sec. 17, T26N, R11W, San Juan County, New Mexico. This places the well 290 from the boundary line of the quarter section. This was the only feasible site so that NIIP farmland could be avoided (see attached letter).

A copy of this application is being submitted to all offset operators by certified mail with a request that they furnish your Santa Fe office with a waiver of objection.

Pursuant to authority of Rule 104-F, we respectfully request your approval of an exception to the standard well location requirements.

J. M. Lacey
Division Production Manager DIST. 3

JML/tac Enclosures

#### WAIVER

			here	eby '	waives	objecti	ion to	Tenne	co 0il	Comp	any's
application	for	unorthodox	location	for	their	Delhi-T	Taylor	5-E a	s propo	osed	above.
				В	y:	-					
				Ð	ate:						

# MAILING LIST APPLICATION FOR UNORTHODOX LOCATION Delhi-Taylor #5E

NOV9-1979

San Juan County, New Mexico OIL CONSERVATION DIVISION SANTA FE

Amoco Production Company Denver Region Security Life Building Denver, Colorado 80202

Attention: Mr. A. M. Roney

Odessa Natural Corporation P. O. Box 3908 Odessa, Texas 79760

Attention: Robert H. Watson

Monsanto Company 700 S. Colorado Boulevard, Suite 500 Denver, Colorado 80123 Attention: E. M. Scholl

Jerome P. McHugh & Associates 600 S. Cherry Street, Suite 1225 Denver, Colorado 80222

New Mexico Oil Conservation Division P. O. Box 2088 Santa Fe, New Mexico 87501 Attention: Mr. Joe D. Ramey


Merrion & Bayless Box 1541 Farmington, New Mexico 87401

New Mexico Oil Conservation Division 1000 Rio Brazos Road Aztec, New Mexico 87401

Attention: Mr. A. R. Kendrick

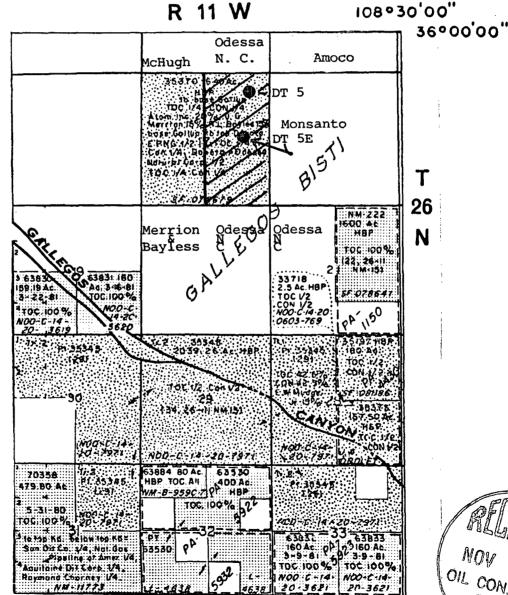
STATE OF NEW MEXICO LIVERGY AND MINERALS DEPARTMENT SANTA FE, NEW MEXICO 87501 All distances must be from the cuter boundaries of the 90 Operator TENNECO OIL COMPANY DELHI-TAYLOR OIL CONSERVATION DIVISIONES Township Section Range SANTA FE 26N llW San Juan Actual Footage Location of Well: 2350 South feet from the line and Producing Formation Dedicated Acreage: Ground Level Elev. 320 Acres 6202 Dakota Basin Dakota 1. Outline the acreage dedicated to the subject well by colored pencil or hachure marks on the plat below. 2. If more than one lease is dedicated to the well, outline each and identify the ownership thereof (both as to working interest and royalty). 3. If more than one lease of different ownership is dedicated to the well, have the interests of all owners been consolidated by communitization, unitization, force-pooling. etc? If answer is "yes," type of consolidation \_ If answer is "no," list the owners and tract descriptions which have actually been consolidated. (Use reverse side of this form if necessary.). No allowable will be assigned to the well until all interests have been consolidated (by communitization, unitization, forced-pooling, or otherwise) or until a non-standard unit, eliminating such interests, has been approved by the Commis-CERTIFICATION I hereby certify that the information con-Delhi-Taylor 5 tained herein is true and complete to the best of my knowledge and belief. Coordinatb: Tenneco Oil Company TENNECO OIL CO. September 14, 1979 CONOCO Sec. ODESSA NATURAL CORP. 9901 17 I hereby certify that the well location NOTE: This well staked SF-079679 shown on this plat was plotted from field non regulation to avoid notes of actual surveys made by me or NIIP farmland under my supervision, and that the same is true and correct to the best of my knowledge and belief. Date Surveyed July 24, 1979 1449 DIST. 3 Fred

OIL CONSERVATION DIVISION



OWNERSHIP PLAT FOR DELHI-TAYLOR 5E

# NEW MEXICO (14) REGIONAL







November 2, 1979

New Mexico Oil Conservation Division P.O. Box 2088 Santa Fe, NM 87501

ATTN: Mr. Joe D. Ramey

New Mexico Oil Conservation Division 1000 Rio Brazos Road Aztec, NM 87410

ATTN: Mr. A. R. Kendrick

RE: Application for Unorthodox Location

Tenneco Delhi-Taylor 5-E

Proposed Infill Dakota Gas Well San Juan County, New Mexico

#### Gentlemen:

Enclosed please find letter giving Merrion & Bayless's consent for unorthodox location for Tenneco Oil Company's Delhi Taylor 5-E in Section 17, T26N, RllW, San Juan County, New Mexico.

Yours truly,

MERRION & BAYLESS

ROBERT Z. BAYLESS

RLB/pb

Enclosure

A Tenneco Company

CERTIFIED MAIL
Return Receipt Requested

Penthouse 720 South Colorado Blvd Denver, Colorado 80222 (303) 758-7130

October 17, 1979

New Mexico Oil Conservation Division P. O. Box 2088 Santa Fe, New Mexico 87501

Attention: Mr. Joe D. Ramey

New Mexico Oil Conservation Division 1000 Rio Brazos Road Aztec, New Mexico 87401

Attention: Mr. A. R. Kendrick

RE: Application for Unorthodox Location

Tenneco Delhi-Taylor 5-E

Proposed Infill Dakota Gas Well San Juan County, New Mexico

#### Gentlemen:

Attached in duplicate (to each office) are a well location plat C-102 and ownership plat for the above captioned Dakota infill gas well.

The Delhi-Taylor 5-E proposed site is 2350 FSL, 990 FEL, Sec. 17, T26N, RllW, San Juan County, New Mexico. This places the well 290 from the boundary line of the quarter section. This was the only feasible site so that NIIP farmland could be avoided (see attached letter).

A copy of this application is being submitted to all offset operators by certified mail with a request that they furnish your Santa Fe office with a waiver of objection.

Pursuant to authority of Rule 104-F, we respectfully request your approval of an exception to the standard well location requirements.

Very truly yours,

TENNECO OIL COMPANY

J. M. Lacey

Division Production Manager

JML/tac

Enclosures

WAIVER

Merrion Dayless hereby waives objection to Tenneco Oil Company's application for unorthodox location for their Delhi-Taylor 5- as proposed above.

Bv:

Date:

J. 1979

A Tenneco Company

CERTIFIED MAIL
Return Receipt Requested

Penthouse 720 South Colorado Blvd. Denver, Colorado 80222 (303) 758-7130

October 17, 1979



New Mexico Oil Conservation Division P. O. Box 2088 Santa Fe, New Mexico 87501

Attention: Mr. Joe D. Ramey

New Mexico Oil Conservation Division 1000 Rio Brazos Road Aztec, New Mexico 87401

Attention: Mr. A. R. Kendrick

RE: Application for Unorthodox Location

Tenneco Delhi-Taylor 5-E

Proposed Infill Dakota Gas Well San Juan County, New Mexico

Gentlemen:

Attached in duplicate (to each office) are a well location plat C-102 and ownership plat for the above captioned Dakota infill gas well.

The Delhi-Taylor 5-E proposed site is 2350 FSL, 990 FEL, Sec. 17, T26N, R11W, San Juan County, New Mexico. This places the well 290 from the boundary line of the quarter section. This was the only feasible site so that NIIP farmland could be avoided (see attached letter).

A copy of this application is being submitted to all offset operators by certified mail with a request that they furnish your Santa Fe office with a waiver of objection.

Pursuant to authority of Rule 104-F, we respectfully request your approval of an exception to the standard well location requirements.

Very truly yours,

TENNECO OIL COMPANY

J. M. Łacey

Division Production Manager

JML/tac

Enclosures

n		L (1		IVER				
Imaco Tr	odus	tionlon	bany her	reby waives	objection	to Tenneco	Oil Comp	any's
applicatio	n for	unorthod <sup>*</sup>	location	for their	Dethi-Tay1	on 5-E as	proposed	above.
				By:	K/13	Tile	2_=	

Date: 11-9-79

A Tenneco Company

CERTIFIED MAIL
Return Receipt Requested

Penthouse 720 South Colorado Blvd. Denver, Colorado 80222 (303) 758-7130

October 17, 1979



New Mexico Oil Conservation Division P. O. Box 2088

Santa Fe, New Mexico 87501

Attention: Mr. Joe D. Ramey

New Mexico Oil Conservation Division 1000 Rio Brazos Road Aztec, New Mexico 87401

Attention: Mr. A. R. Kendrick

RE: Application for Unorthodox Location

Tenneco Delhi-Taylor 5-E

Proposed Infill Dakota Gas Well San Juan County, New Mexico

#### Gentlemen:

Attached in duplicate (to each office) are a well location plat C-102 and ownership plat for the above captioned Dakota infill gas well.

The Delhi-Taylor 5-E proposed site is 2350 FSL, 990 FEL, Sec. 17, T26N, R1lW, San Juan County, New Mexico. This places the well 290 from the boundary line of the quarter section. This was the only feasible site so that NIIP farmland could be avoided (see attached letter).

A copy of this application is being submitted to all offset operators by certified mail with a request that they furnish your Santa Fe office with a waiver of objection.

Pursuant to authority of Rule 104-F, we respectfully request your approval of an exception to the standard well location requirements.

Very truly yours,

TENNECO OIL COMPANY

J. M. Lacey

Division Production Manager

JML/tac

**Enclosures** 

WAIVER

application for unorthodox location for their Delhi-Taylor 5-E as proposed above.

By:

Date:

10-31-79

A Tenneco Company

CERTIFIED MAIL

Return Receipt Requested

Penthouse 720 South Colorado Blvd. Denver, Colorado 80222 (303) 758-7130

October 17, 1979



New Mexico Oil Conservation Division P. O. Box 2088

Santa Fe, New Mexico 87501

Attention: Mr. Joe D. Ramey

New Mexico Oil Conservation Division 1000 Rio Brazos Road Aztec, New Mexico 87401

Attention: Mr. A. R. Kendrick

RE: Application for Unorthodox Location

Tenneco Delhi-Taylor 5-E

Proposed Infill Dakota Gas Well San Juan County, New Mexico

Gentlemen:

Attached in duplicate (to each office) are a well location plat C-102 and ownership plat for the above captioned Dakota infill gas well.

The Delhi-Taylor 5-E proposed site is 2350 FSL, 990 FEL, Sec. 17, T26N, R11W, San Juan County, New Mexico. This places the well 290 from the boundary line of the quarter section. This was the only feasible site so that NIIP farmland could be avoided (see attached letter).

A copy of this application is being submitted to all offset operators by certified mail with a request that they furnish your Santa Fe office with a waiver of objection.

Pursuant to authority of Rule 104-F, we respectfully request your approval of an exception to the standard well location requirements.

Very truly yours,

TENNECO OIL COMPANY

Division Production Manager


JML/tac

Enclosures

WAIVER

Odessa Natural Corp. hereby waives objection to Tenneco Oil Company's application for unorthodox location for their Delhi-Taylor 5-E as proposed above.

# OIL CONSERVATION COMMISSION AZTEC DISTRICT



A. R. Kendrick

OIL CONSERVATION COMMISSION		DATE	11/5/79	
BOX 2088		, <u>-</u>		
SANTA FE, NEW MEXICO		RE:	Proposed MC _	
•			Proposed DHC	
			Proposed NSL	XXXXXXX
			Proposed SWD	
			Proposed WFX	
			Proposed PMX	
			•	
Gentlemen:				
		17		
I have examined the applicati	on dated	10/11/79		
			<u> </u>	
for the Tenneco Oil Company Delhi				26N-11W
Operator	Lease and	Well No.	Unit,	S-T-R
and my recommendations are as foll	.ows:			
Approve	<del> </del>	<del></del>		
				<del></del>
	<del></del>	<del></del>		
				1
		Your	s very truly,	•
			, - <b>,</b> ,	` .
			2	
		parent.		$\beta \sim$



# UNITED STATES DEPARTMENT OF THE INTERIOR

RESOURCES
Irrigation (NIIP)

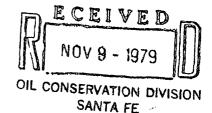
BUREAU OF INDIAN AFFAIRS

NAVAJO INDIAN IRRIGATION PROJECT 3539 East 30th Street Northwest Energy Bldg., Room 103 Farmington, New Mexico 87401

October 12, 1979

To: Mr. Lee Freeman, Staff Analyst Tenneco Oil Company 720 South Colorado Blvd. Denver, Colorado 80222

Dear Mr. Freeman:



You have contacted our office regarding the location of two proposed gas wells within the Navajo Indian Irrigation Project.

To prevent interference with the designed irrigation systems of the Project we request that the wells be located as follows:

Delhi Taylor #6E, 990' FNL, 1450' FWL, Sec. 17, T. 26 N., R. 11 W.. Delhi Taylor #5E, 2350' FSL, 990' FEL, Sec. 17, T. 26 N., R. 11 W..

To locate the wells other than these locations would create problems in both access to your wells and operation of the sprinkler irrigation systems. All production equipment should be installed north of the actual well sites.

Your cooperation is appreciated.

Sincerely,

Albert L. Keller Project Manager

West L. Kelle

DIL CON. COM. DIST