MAR 1 7 1983 UIL MAR 1 7 1983 BUL CONSERVATION DIVISION SANTA FE NSL F Auk 1683 Auk 1683 <u>н. 505-325-5093</u> MERRION OIL & GAS CORPORAT P. O. Box 1017 FARMINGTON. NEW MEXICO 87499 March 16, 1983 State of New Mexico Energy and Minerals Department Oil Conservation Division P. O. Box 2088 Santa Fe, New Mexico 87501 Annie No. 3 Re: 2160' FNL and 1940' FEL Sec. 10, T23N, R6W Rio Arriba County, New Mexico Gallup Oil Gentlemen:

The above referred to location was originally staked as an orthodox location which was changed at the request of the Bureau of Land Management because of a possible archaeological site. We request approval for the location to be 2160' FNL and 1940' FEL, Sec. 10, T23N, R6W. We have sent certified letters to the offset acreage holders and requested they advise your office of their response to this unorthodox location.

We request administrative approval of this location.

Sincerely yours,

MERRION OIL & GAS CORPORATION

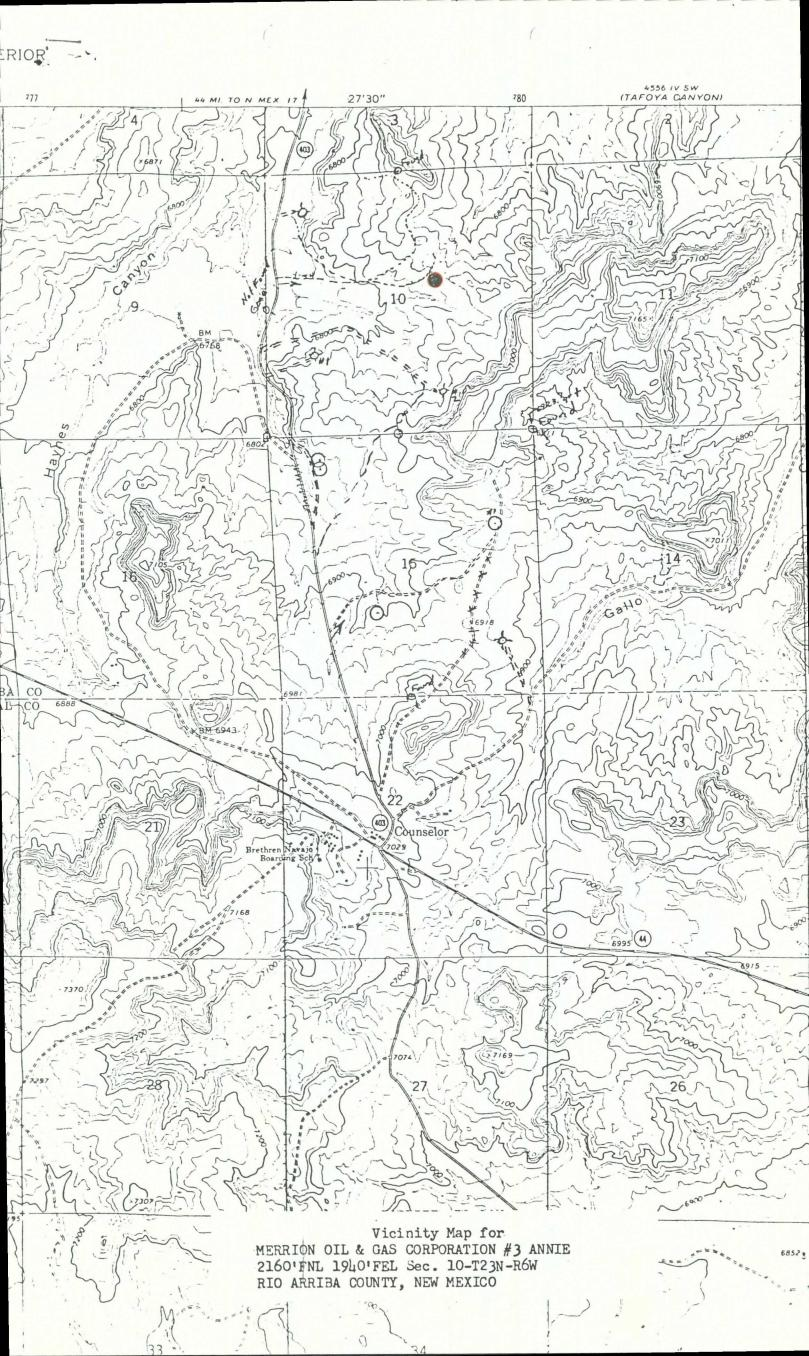
Steve S. Dunn, Operations Manager

SSD/am

Enc.

200 ____ + held by Froduction + SF 078359 5.F.078360 SF 078360 SF 078359 SF 078362 SF 078362 GRACE letro. ⊮ シレタン GRACE 19 H GARACE 9 თ A N D O Southerwonion ARR EN. SD Þ SF 078359 0 D GRACE SF 078359 S.F.078362 GALE HIZTEC ENERGY 40 105 N 7 LEULE OIL GULF OIL NM 28735 С 04 28735 41724 C 16.54 1-14 200 1E1207-5+a+e Southern Union Explo. NM 28736 GRACE NM 41723 NM28734 NM 24457 D R H,B,P, N ົດ Explor, NM28736 So. Union The second second いいないない DUGPN N.M. 32123 16583 UIN IT 6550 EXP 5- 83 NM 18583 23231 EXP. 11-1-51 SOUTHERN UNION EXPLO, REFINERY ASSIC. N-F-12 exp. My O 22 Inclus apen but herel Horry 2 SULF 09 11-1-86 ेर 0 6666 237.38 NM NM 25807 23231 DJ: ZZ CELCIUS ELF. AquITAINS NAT. GAS PIFELINES N.Ma1720_1 NAT. COOPERATIVE NA 1200 State E- 1207 - 1 NM 18948 Ceronas exp. 9-1-83 2 N NN 41721 46 AD El face Der. 6 6 6 6 HUDAN OP 1 EI ASON held by (SF 0785 <u>C1</u> [2] NN 417 \mathbb{T} ain's 27

, .



STATE OF NEW MEXICO

ENERGY AND MINERALS DEPARTMENT

OIL CONSERVATION DIVISION

BRUCE KING GOVERNOR

SECRETARY

March 21, 1983

POST OFFICE BOX 2088 STATE LAND OFFICE BUILDING SANTA FE, NEW MEXICO 87501 (505) 827-2434

Merrion Oil & Gas Corporation P. O. Box 1017 Farmington, New Mexico 87499

Attention: Steve S. Dunn

Re: Application for Non-Standard Location: Annie No. 3 located in

Sec. 10, T-23-N, R-6-W, Rio Arriba

County, New Mexico

We may not process the subject application for non-standard location until the required information or plats checked below (is)(are) submitted.

A plat must be submitted clearly showing the ownership of the offsetting leases.

A statement must be submitted that offset owners have been notified of the application by certified mail.

X

A plat must be submitted fully identifying the topography necessitating the non-standard location.


Other: A copy of the archeological report requiring the location to be moved must be submitted. Also, please state the expected completion interval(s).

Ve

R. L. STAMETS Technical Support Chief

RLS/dr

MERRION OIL & GAS CORPORATION P. O. Box 1017 FARMINGTON, NEW MEXICO 87499



SANTA FE

March 25, 1983

State of New Mexico Energy and Minerals Department Oil Conservation Division P. O. Box 2088 Santa Fe, New Mexico 87501

Attn: R. L. Stamets

Re: Annie No. 3 Sec. 10, T-23-N, R-6-W Rio Arriba, NM

Gentlemen:

Enclosed please find a copy of the archaeological report requiring us to stake this well in the present unorthodox location. Also the completion interval in this well is the Gallup formation.

If further information is required, please advise.

Sincerely yours,

MERRION OIL & GAS CORPORATION

Steve S. Dunn, Operations Manager

SSD/sd

Enclosure



April 8, 1983

Warner

New Mexico Oil Conservation Commission Attn: Joe Ramey P. O. Box 2088 Santa Fe, New Mexico 87501

Re: Merrion Oil & Gas Corp.'s Annie No. 3 2160' FNL and 1940' FEL Sec. 10, T23N, R6W Rio Arriba County, New Mexico

Gentlemen:

This letter is to advise that Dugan Production Corporation, as owner of offsetting leases, has no objection to the drilling of the captioned well as proposed.

Sincerely,

John D Roe

John D. Roe Petroleum Engineer

JDR:mba

cc: N. M. Oil Conservation Commission Aztec, New Mexico

Merrion Oil & Gas Corp.

Celsius Energy Co.



United States Department of the la

BUREAU OF LAND MANAGEMENT

FARMINGTON RESOURCE AREA P.O. BOX 568 FARMINGTON, NEW MEXICO 87499-0568

PR 0 6 1983 OIL CONSERVATION DIVISION SANTA FE

APR 5 1983

New Mexico Oil and Gas Commission Oil Conservation Division P. O. Box 2088 Santa Fe, New Mexico 87501

Dear Sirs:

This is in response to your request for our reasons for moving the Merrion Oil and Gas Annie #3, in Section 10, T. 23 N., R. 6 W. A hearth was identified during the original cultural resources inventory. A second hearth was identified during a compliance exam conducted by an archeologist on our staff. The first hearth was located 80 feet south of the centerstake. The second was located about 160 feet southeast of the centerstake.

It is Bureau of Land Management policy to give all features such as hearths site designation. It is also BLM policy that all cultural manifestations are to be avoided by surface disturbing activities because in most cases, surface remains are not sufficient to make a final determination of eligibility to the National Register. Further information is usually gained through test excavations and until such evaluation is complete, all identified resources are presumed to be significant. The testing and subsequent data analysis for archeological sites is time consuming and expensive, therefore we usually recommend that the lessee move the undertaking to avoid a cultural site.

The above line of reasoning was followed in our consultation with the State Historic Preservation Officer, who concurred with our recommendations. Therefore, Merrion Oil and Gas was asked to move the proposed location and avoid the hearths located during the cultural resource inventory and compliance exam.

Sincerely yours,

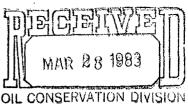
itu on

Forest W. Littrell Acting Assoc. Area Manager



United States Department of the Interior

BUREAU OF LAND MANAGEMENT FARMINGTON RESOURCE AREA P.O. BOX 568 FARMINGTON, NEW MEXICO 87499-0568



IN REPLY REFER TO

DIL CONSERVATION DIVISION SANTA FE

Mr. John Anderson Merrion Oil and Gas Corporation P. O. Box 1017 Farmington, New Mexico 87499

Dear Mr. Anderson:

This letter is in reference to the relocation of the Annie #3 well site. The original well site was surveyed in at 1,650 feet from the North line and 1,840 feet from the East line. An on site inspection was conducted on 11/18/82.

Cultural resources identified by the contract archaeologist were: "Tin cans, plastic hose and piles of rotting wood indicate woodcutting activities in the area. Approximately 25 meters south of the center stake, in a small drainage, one tertiary flake of white chert was found in association with some probable burned sandstone. The soil was too wet to determine if there was also some soil discoloration; however, no charcoal was evident."

The archaeological report was reviewed by the BLM archaeologist on 11/23/82. The BLM archaeologist field inspected the proposed well site on 12/7/82. Additional cultural resources were found on the south end of the well site. The recommendation of the BLM archaeologist was to move the well site to avoid impacts to the cultural resources.

The company was informed of the problem and several field inspection dates were set up to resolve the matter. However, bad weather prevented this from happening.

An on site inspection was conducted on 2/17/83 for the relocation of the Annie #3 well site. The well site was surveyed in at 2,160 feet FNL and 1,940 feet FEL. The standard footages used to relocate the well site were 1,650 - 2,310 feet from both the north and east lines. This location was acceptable to the BLM archaeologist and all other parties involved.

If additional information is needed to resolve this matter contact Jack Spears at the Farmington BLM Office (325-3581).

Sincerely yours,

Tout W. fittel 9

Forest W. Littrell Area Manager

Enclosure

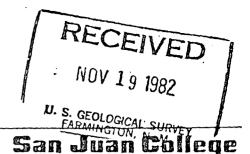
• • **`**_

:~. .

Cultural Resources Management Program

一般の大地で行いたがないないという

ないないないないない



An Archaeological Survey of Two Proposed Well Locations and Access Roads in Rio Arriba County, New Mexico, Conducted for Merrion Oil and Gas Corporation



Report 82-SJC-188

Federal Antiquities Permit 82-NM-121 (BLM)

November 18, 1982

PROJECT LOCATIONS

Name: Annie #3

Land Jurisdiction: Bureau of Land Management

Legal Description: The proposed well location is in the NE¼ of the SW¼ of the NE¼ of Section 10, Township 23 North, Range 6 West, N.M.P.M., Rio Arriba County, New Mexico. The well will be 1,650 feet from the north line and 1,840 feet from the east line of Section 10.

Elevation: 6,851 feet

<u>UTM Coordinates</u>: Zone 13; 279,540 mE; 4,013,380 mN. (Well) Zone 13; 278,540 mE; 4,013,230 mN. (Access)

Actual Project Area: 250' x 250' (Well) 4,752' x 20' (Access) TOTAL: <u>3.62</u> acres

Actual Survey Area: 300' x 300' (Well) 4,752' x 50' (Access) TOTAL: 7.52 acres

Physiography and Environment:

The proposed well location will occupy a colluviated hill slope with southerly drainage and sandy clay soils. Much of the area is hilly with sandstone outcrops occurring as bedrock and ridges throughout the area. The area is heavily dissected by numerous, small drainages which average about 3 feet deep in some places. Vegetation is sparse, consisting predominantly of scattered stands of pinon and juniper, sagebrush, galleta, grama and Indian ricegrass.

Cultural Resources:

Tin cans, a plastic hose and piles of rotting wood indicate woodcutting activities in the area. Approximately 25 meters south of the center stake, in a small drainage, one tertiary flake of white chert (I.O. #82-SJC-188-1) was found in association with some probable burned sandstone. The soil was too wet to determine if there was also some soil discoloration; however, no charcoal was evident.

In the access road easements were beverage cans and liquor bottles.

Approximately 15 meters outside the easements were some amethyst glass fragments.

Recommendations:

Archaeological clearance is recommended.

· , I			
•	The second se		PORT NO. 83(1)62F
	• DEPARTMENT BUREAU OF	TED STATES OF THE INTERIOR LAND MANAGEMENT CO STATE OFFICE	
		AL RESOURCE REPORT COVER SH	IEET .
1.	Description of Report: Title	Date of Inventory///	Inter .
	Date Recieved by BLM 11/19/82 Date of Report 11/18/82	Institution Ref. # 82	-1
	Institution 55C	Antiquities Permit No.	
• •	Author RITA RONEY	Project Sponsor Mt.R.	
	Project Location (T., R., Section; Map Sc		•
	if necessary)	RIAN) Sec 10	(augusta)
•	$\frac{123N}{123N}$	ROW SEC. 10 ROW SEC. 15	COUNSTION
5,5	MARGARITA COM #1 TZ3N	RUN OF.C.I.	
	····	·	
			•
	Report Summary:BLM LandOtherAcres Inventoried13.03Sites Recorded0Sites Avoided0	Data Recovery Proposed Data Recovery Completed Impacted/No Data Recover	BLM Sites Other
	Summary of Report Recommendations (Group tion sheet if necessa		ndations; use continua
	ANNIE #3 Isolate - fla	ke.	
		kes (#2-7)	
्त स	•	· · ·	
29. 27. 2			W 01/1 1 (Name 1001
5	· · ·	L.	M-8141-1 (March 1981

2 Ber Sugar Barling String

マン・シング・シックションテムではいんでのからいとなった。 いいい、いい、たいたい、たいたいたいないないないないないがです。

- W. Andrew

anonation is an of the terms of

-

NM-8141-1 (March 1981

Encl. 1

BLM Report No. 83(1)62F <u>Results of Review:</u> Reviewer: <u>Appendixon</u> Field Check Results: <u>Additional hearth located</u> Date: <u>12/7/82</u> Date Accepted by BLM <u>1425</u> Recommendations Accepted by BLM <u>1423</u> Date Not Accepted by BLM _____ Date Revisions Accepted by BLM _____ Date Recommendations Changed by BLM 12/8/82 and 2/17/83 comments move the annie # 3 north as Jan as possible a 100' butter to the two hearth is preferable Se attached memos Consultation with the State Historic Preservation Officer:

 Date Negative Report Mailed
 Date Acknowledgement Received

 Date Avoidance Report Mailed
 Date Acknowledgement Received

 Date Request for Determination of Effect
 Date Response Received

Sent 2/22/83 Date Request for Determination of Date Response Received Eligibility Sent Summary of SHPO Comments: Cross Reference: EA Number _____ Case File No. _____ EIS Title _____ Project ID No. Action Summary: Date 3/4/83 PROCEED with action, final clearance granted WITHHOLD action until: applicant responds to recommendations Date applicant responds to requested changes Date non-Federal lands are surveyed Date Date 11/23/82 SHPO comments are received Yes Additional comments attached Winn Allizon Date 2/22/83-rea Archaeofogist Frut 61, Juttel Date 2/22/82 Area Manager