DATE IN	N 11 19 07 SU	ISPENSE	EZECANYIM	LOGGED IN	CTB TYPE	PKUR073	525318	25
			ABOV	E THIS LINE FOR DIVISION USE O	<u></u> 584	*****		
			EXICO OIL CO - Engineer South St. Francis [	ing Bureau -				
	· · · · · · · · · · · · · · · · · · ·	ADMIN	IISTRATIVE	E APPLICAT	ION CHEC	CKLIST	· · · · · · · · · · · · · · · · · · ·	
Т	HIS CHECKLIST I		FOR ALL ADMINISTRAT				REGULATI	ONS
	[DHC-Do [PC-	Standard Loc ownhole Con -Pool Commi [WFX-Wat [SWI		-Lease Commingli ff-Lease Storage] ] [PMX-Pressur  sal] [IPI-Injectic	ng] [PLC-Poo [OLM-Off-Lea e Maintenance on Pressure Incr	l/Lease Commin ise Measuremen Expansion] 'ease]	gling] t]	
1]	TYPE OF [A]		ION - Check Thos n - Spacing Unit - S L NSP					
	Ch [B]	•	y for [B] or [C] ngling - Storage - M C <b>M CTB</b>	Measurement PLC PC	OLS [] (	OLM		
	[C]		n - Disposal - Press X 🗌 PMX 🔲		anced Oil Recov	•		
	[D]	] Other: S	specify				2007	
2]	NOTIFICA [A]		UIRED TO: - Ch rking, Royalty or				19 NOV 19	REC
	[B]	] 🗌 Off	set Operators, Leas	seholders or Surfac	e Owner		-D	$\square$
	[C]	] 🗌 Apj	olication is One Wl	hich Requires Publ	ished Legal Not	ice	]] ພ	$\leq$
	[D]		ification and/or C Bureau of Land Manageme				52	0
	[E]	For	all of the above, P	roof of Notificatio	n or Publication	is Attached, and	/or,	+# <sup>1</sup> 7 ,
	[F]	🗌 Wa	ivers are Attached			$\checkmark$		

## [3] SUBMIT ACCURATE AND COMPLETE INFORMATION REQUIRED TO PROCESS THE TYPE OF APPLICATION INDICATED ABOVE.

[4] **CERTIFICATION:** I hereby certify that the information submitted with this application for administrative approval is **accurate** and **complete** to the best of my knowledge. I also understand that **no action** will be taken on this application until the required information and notifications are submitted to the Division.

Note: Statement must be completed by an individual with managerial and/or supervisory capacity.

Ann Ritchie

Print or Type Name

Signature

Regulatory Agent Title

<u>10-25-07</u> Date

annritchie@wtor.net e-mail Address

District I 1625 N. French Drive, Hobbs, NM 88240 District II 1301 W. Grand Ave, Artesia, NM 88210 District III 1000 Rio Brazos Road, Aztec, NM 87410 District IV 1220 S. St Francis Dr, Santa Fe, NM 87505

State of New Mexico Energy, Minerals and Natural Resources Department

Form C-107-B Revised June 10, 2003

#### **OIL CONSERVATION DIVISION** 1220 S. St Francis Drive

Santa Fe, New Mexico 87505

Submit the original application to the Santa Fe office with one copy to the appropriate District Office.

### APPLICATION FOR SURFACE COMMINGLING (DIVERSE OWNERSHIP)

OPERATOR NAME:	Pogo Producing (San Juan) Company
OPERATOR ADDRESS:	P.O. Box 10340 Midland, Texas 79702
APPLICATION TYPE:	

🗅 Pool Commingling 🛛 Lease Commingling 🔄 Pool and Lease Commingling 🔄 Off-Lease Storage and Measurement (Only if not Surface Commingled)

□ Federal LEASE TYPE: 🗆 Fee ■ State

Is this an Amendment to existing Order? 🗖 Yes **I** No If "Yes", please include the appropriate Order No.

Have the Bureau of Land Management (BLM) and State Land office (SLO) been notified in writing of the proposed commingling ■ Yes □ No SLO has been notified. Proposed commingled area is comprised of State lands only.

(A) POOL COMMINGLING Please attach sheets with the following information						
(1) Pool Names and Codes	Gravities / BTU of Non-Commingled Production	Calculated Gravities / BTU of Commingled Production		Calculated Value of Commingled Production	Volumes (Monthly)	
		-				
		-				
					l	
(2) Are any wells producing at top allowal						
(3) Has all interest owners been notified by certified mail of the proposed commingling? 🛛 Yes 🗖 No.						

(4)Measurement type: 
Metering 
Other (Specify)

(5) Will commingling decrease the value of production? 🖸 Yes 🗆 No If "yes", describe why commingling should be approved

## **(B) LEASE COMMINGLING**

	Please attach sheets with the following information					
(1	) Pool Name and Code. Basin-Fruitland Coal Gas Pool (71629)					
(2	<ol> <li>Is all production from same source of supply?</li> <li>Yes</li> <li>No</li> </ol>					
(3	3) Has all interest owners been notified by certified mail of the proposed commingling? 🛛 🖬 Yes 🗖 No					

(4) Measurement type: 
Metering 
Other (Specify)

### (C) POOL and LEASE COMMINGLING Please attach sheets with the following information

(1) Complete Sections A and E.

## **(D) OFF-LEASE STORAGE and MEASUREMENT**

Please attached sheets with the following information

🗆 No

(1)Is all production from same source of supply? 🗆 Yes Include proof of notice to all interest owners. (2)

## (E) ADDITIONAL INFORMATION (for all application types) Please attach sheets with the following information

(1) A schematic diagram of facility, including legal location. Attached

A plat with lease boundaries showing all well and facility locations. Include lease numbers if Federal or State lands are involved. Attached (2)

(3)Lease Names, Lease and Well Numbers, and API Numbers. Attached

I hereby certify that the information above is true and complete to the best of my knowledge and belief.

SIGNATURE:

1 ulcho TITLE: Regulatory Agent

DATE: 10 -25-07

TYPE OR PRINT NAME: Ann Ritchie

TELEPHONE NO.: (432) 684-6381

E-MAIL ADDRESS: ann.ritchie@wtor.net

New Mexico Oil Conservation Division 1220 S. St. Francis Drive Santa Fe, New Mexico 87505 Attn: Mr. Mark E. Fesmire, P.E., Director

New Mexico State Land Office P.O. Box 1148 Santa Fe, New Mexico 87504-1148 Attn: Oil & Gas Division

Re: Application for Lease Commingling Pogo Producing (San Juan) Company Mohave CDP Gas Gathering System San Juan County, New Mexico

## Dear Sir:

Pogo Producing (San Juan) Company ("Pogo") hereby requests approval to surface commingle the gas production from two (2) existing gas wells located within a proposed commingled area comprising all of Section 16, Township 31 North, Range 13 West, NMPM, San Juan County, New Mexico. Both of the wells within this area currently produce from the Basin-Fruitland Coal Gas Pool (71629).

Pogo further seeks approval to add wells within the commingled area that may be drilled in the future and completed in the Basin-Fruitland Coal Gas Pool without having to provide additional notice to the interest owners within the commingled area, and without having to amend the commingling order. Pogo will advise the interest owners that are being provided notice of this application that it is requesting this provision be incorporated in the commingling order.

The proposed surface commingling will allow Pogo to utilize a single compressor at the central delivery point, resulting in the reduction of operating costs and extending the economic life of the wells. The resulting increase in the ultimate recovery of gas from these wells will benefit all interest owners in the wells. The proposed surface commingling is also necessary due to topography and the close proximity of these wells to populated areas, and will reduce the environmental impact on these sensitive areas.

Due to the diversity of ownership between the commingled wells, each well will be equipped with a continuously recording allocation meter. Production will be allocated to each of the wells in accordance with the following procedure: The production allocated to each well will be the integrated volume from the CDP gas sales meter, less the sum of the other allocation meters, plus any lease use gas. Lease use gas is estimated Pogo Producing (San Juan) Company Mohave CDP Gas Gathering System San Juan County, New Mexico Page 2

to be approximately 2.5 MCF gas per day for those wells equipped with a pumping unit and a separator. In the event the sum of the allocation meters does not equal the integrated volume of the CDP gas sales meter, the gas production from each well will be calculated using the volume its allocation meter indicates, divided by the sum of all the allocation meters. This percentage will then be multiplied times the integrated volume of the CDP gas sales meter, plus lease use gas. The proposed well metering system and method of allocation will protect the correlative rights of all interest owners within the commingled area. Compressor use gas will be allocated ratably to each of the wells.

Pursuant to the requirements of Division Rule 19.15.5.303(B)(4)(b), Enterprise Field Services (or the current operator of the gas sales meter) will calibrate the central delivery point gas sales meter at least quarterly at current production levels. Pogo will operate all allocation meters and will calibrate quarterly all allocation meters that measure more than 100 MCF of gas per day, and will calibrate semi-annually all allocation meters that measure less than 100 MCF of gas per day. All liquids, (oil, condensate and water) will be separated, stored, measured and sold at each individual well. Except for small amounts of water that may drop out of the commingled gas stream at the central processing facility, no commingling of liquids will occur.

The gas gathering system will not degrade the mechanical integrity of the wells or the CDP facility.

It is anticipated that the purging of natural gas and condensed water vapor from the gas gathering lines will occur infrequently. Any lost gas due to purging the system will be allocated ratably to each of the wells.

Attachment No. 1 is a table showing the wells proposed to be surface commingled. Pogo has also included, among other things, each well's API Number, well location, producing formation, and the acreage that is currently dedicated to the well.

Attachment No. 2 shows the current (June, 2007) producing rates for each of the wells to be commingled. The combined monthly production from the wells to be commingled is 3,711 MCF of gas.

Attachment No. 3 is a map showing the location of the wells and the associated pipelines within the proposed Mohave CDP Gas Gathering System. The central delivery point and Enterprise Field Services gas sales meter is located within the commingled area.

Attachment No. 4 is a map that identifies all wells and leases within the proposed commingled area. As shown on the map, there are five State of New Mexico leases (State Leases No. V-5351, E-1205, E-1205-2, B-11124-38 and E-3150-11)) within the commingled area.

Pogo Producing (San Juan) Company Mohave CDP Gas Gathering System San Juan County, New Mexico Page 3

Attachment No. 5 is a schematic diagram of the commingled facility showing the legal location, tanks, pipes, sales meters, and all other associated equipment. All equipment used in selling, storing and measuring combined production will meet the Onshore Oil & Gas Orders No. 3, Site Security; No. 4, Oil Measurement; and No. 5, Gas Measurement. None of the wells are Navajo allotted/royalty wells.

Attachment No. 6 is a gas analysis representative of the Fruitland Coal formation.

A notification letter (copy attached) and a copy of the application have been sent to all parties owning an interest within the proposed commingled area. In addition, enclosed is a list of the parties to which notice has been provided.

In summary, Pogo believes that the proposed surface commingling is in the best interest of conservation, prevention of waste and protection of correlative rights, and that the application should be approved.

Pogo has included with this application, a draft lease commingling order that summarizes the pertinent details.

If additional information is required, please contact me at (432) 684-6381.

Yours Truly,

Ann E. Ritchie, Regulatory Agent Pogo Producing (San Juan) Company P.O. Box 10340 Midland, Texas 79702 (432) 684-6381 (432) 682-1458-Fax

ann.ritchie@wtor.net

cc: Cathy Wright, Pogo Producing (San Juan) Company-Midland, Texas New Mexico Oil Conservation Division, 1000 Rio Brazos Rd. Aztec, NM 87410

Pogo Producing (San Juan) Company Mohave CDP Gas Gathering System

Dedicated Acreage	W/2 E/2
Lease Number	E-1205 V-5351
Lease Type	State State
Longitude	-108.2156 -108.20225
Latitude Longitude	36.90383 -108.2156 36.90518 -108.20225
Current Completion	Basin-Fruitland Coal Gas Pool Basin-Fruitland Coal Gas Pool
Well Location	682' FNL & 1297' FWL 800' FNL & 800' FEL
Range	13W 13W
Twn.	31N 31N
Unit Letter Section Twn. Range	16 16
Unit Letter	D A 16
API Number	30-045-30786 30-045-30150
Current Operator	Pogo Producing (San Juan) Company 30-045-30786 Pogo Producing (San Juan) Company 30-045-30150
Well Name & Number	La Plata 16 No. 1 Mohave No. 1

ATTACHMENT 1

•

.

## Pogo Producing (San Juan) Company Mohave CDP Gas Gathering System

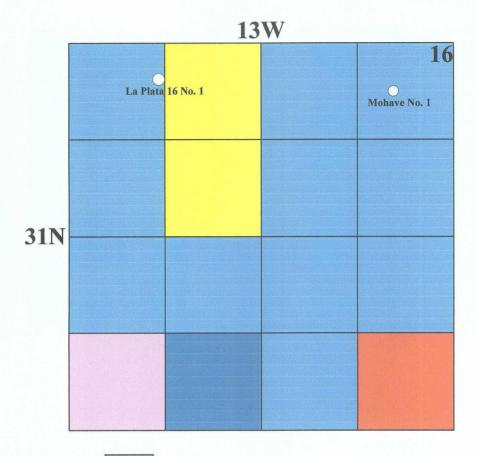
•

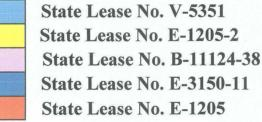
.

Well Name & Number	Producing Pool	Current Production (June 2007)
La Plata 16 No. 1	Basin-Fruitland Coal Gas Pool	3,569 MCF
Mohave No. 1	Basin-Fruitland Coal Gas Pool	142 MCF

# Total Production (June, 2007): 3,711 MCF

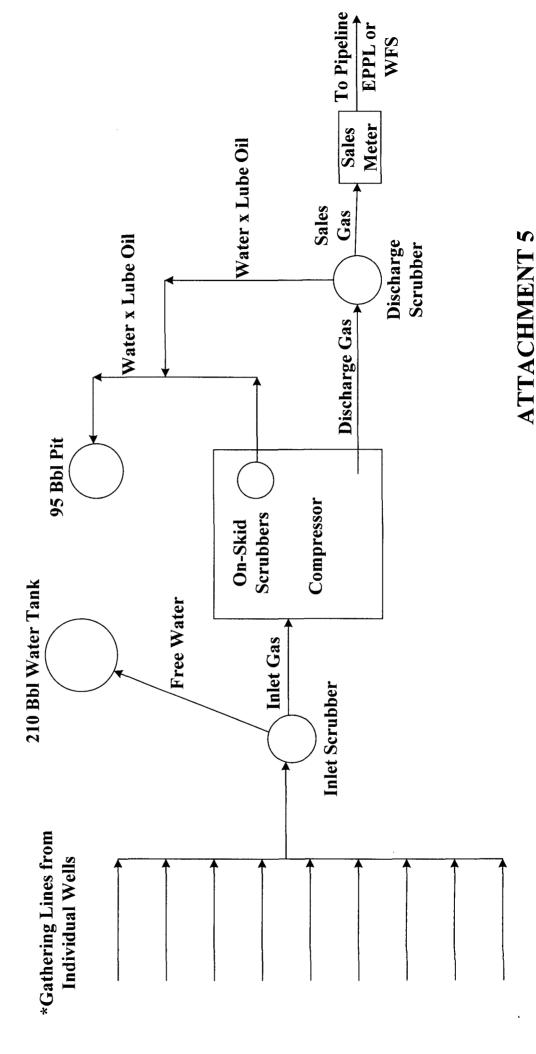
# Attachment 2





POGO PRODUCING (SAN JUAN) COMPANY MOHAVE CDP GAS GATHERING SYSTEM ATTACHMENT 4





\*Allocation Meters at Each Wellsite



2030 AFTON PLACE FARMINGTON, N.M. 87401 (505) 325-6622

 ANALYSIS NO.
 PC270023

 CUST. NO.
 62780 - 10480

## WELL/LEASE INFORMATION

CUSTOMER NAME	POGO PRODUCTION		SOURCE	WELLHEAD CASING
WELL NAME	SAN JUAN FEDERAL 1-T		PRESSURE	48 PSIG
COUNTY/ STATE	SAN JUAN	NM	SAMPLE TEMP	N/A DEG.F
LOCATION			WELL FLOWING	Y
FIELD			DATE SAMPLED	03/14/2007
FORMATION	FRUITLAND COAL		SAMPLED BY	JAMES MCGAHA
CUST.STN.NO.	202A357095		FOREMAN/ENGR.	
	T8409			

#### REMARKS

ANALYSIS				
COMPONENT	MOLE %	GPM**	B.T.U.*	SP.GR *
NITROGEN	0.159	. 0.0000	0.00	0.0015
CO2	1.272	0.0000	0.00	0.0193
METHANE	96.120	0.0000	973.02	0.5325
ETHANE	1.415	0.3782	25.10	0.0147
PROPANE	0.593	0.1633	14.96	0.0090
I-BUTANE	0.100	0.0327	3.26	0.0020
N-BUTANE	0.140	0.0441	4.58	0.0028
PENTANE	0.048	0.0176	1.92	0.0012
N-PENTANE	0.035	0.0127	1.41	0.0009
HEXANE PLUS	0.118	0.0519	6.07	0.0038
 FOTAL	100.000	0.7005	1,030.32	0.5877

COMPRESSIBLITY FACTOR	(1/Z)	1.0020
BTU/CU.FT (DRY) CORRECTED FOR	(1/Z)	1,032.6
BTU/CU.FT (WET) CORRECTED FOR (	(1/Z)	1,015.5
REAL SPECIFIC GRAVITY		0.5888

ANALYSIS RUN AT 14.730 PSIA & 60 DEGREES F

DRY BTU @ 15.025	1,053.3		B
DRY BTU @ 14.730	1,032.6		0
DRY BTU @ 14.696	1,030.2	CYLINDER PRESSURE	6
DRY BTU @ 14.650	1,027.0	CYLINDER #	-

## 7005 68 PSIG 03/14/2007 BRANDY ROBERTS

# **ATTACHMENT 6**

Pogo Producing (San Juan) Company P.O. Box 10340 Midland, Texas 79702

Contact Party: Ms. Ann E. Ritchie Regulatory Agent Phone (432) 684-6381

Re: Form C-107-B (Application for Surface Commingling) Mohave CDP Gas Gathering System All of Section 16, T-31 North, R-13 West, NMPM San Juan County, New Mexico

## TO ALL INTEREST OWNERS (LIST ATTACHED)

Enclosed please find a copy of Form C-107-B that has been filed with the New Mexico Oil Conservation Division, 1220 S. St. Francis Drive, Santa Fe, New Mexico 87505. As an interest owner in the wells to be surface commingled, you are being provided a copy of this application pursuant to Division Rule No. 19.15.5.303(B)(4)(d). Any objection to the application must be filed with the Oil Conservation Division at the above address, within 20 days. If you have questions concerning this application, please contact me at (432) 684-6381.

Sincerely,

Ann E. Ritchie Regulatory Agent