2/1/08 LOGGED IN NSL

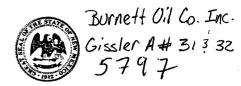
PKVR0804260348

ABOVE THIS LINE FOR DIVISION USE ONLY

NEW MEXICO OIL CONSERVATION DIVISION

- Engineering Bureau -

1220 South St. Francis Drive, Santa Fe, NM 87505



	A	DMINISTRATIVE APPLICATION COVERSHEET
ТН	IIS COVERSHEET IS	MANDATORY FOR ALL ADMINISTRATIVE APPLICATIONS FOR EXCEPTIONS TO DIVISION RULES AND REGULATIONS WHICH REQUIRE PROCESSING AT THE DIVISION LEVEL IN SANTA FE
Applic	cation Acronym	· · · · · · · · · · · · · · · · · · ·
•	[DHC-Down [PC-Pa	ndard Location] [NSP-Non-Standard Proration Unit] [SD-Simultaneous Dedication] nhole Commingling] [CTB-Lease Commingling] [PLC-Pool/Lease Commingling] ol Commingling] [OLS - Off-Lease Storage] [OLM-Off-Lease Measurement] [WFX-Waterflood Expansion] [PMX-Pressure Maintenance Expansion] [SWD-Salt Water Disposal] [IPI-Injection Pressure Increase] lified Enhanced Oil Recovery Certification] [PPR-Positive Production Response]
[1]	TYPE OF Al [A]	PPLICATION - Check Those Which Apply for [A] Location - Spacing Unit - Simultaneous Dedication NSP SD
	Check [B]	Cone Only for [B] or [C] Commingling - Storage - Measurement DHC CTB PC COLS COLM
	[C]	Injection - Disposal - Pressure Increase - Enhanced Oil Recovery WFX PMX SWD IPI EOR PPR
[2]	NOTIFICAT	TION REQUIRED TO: - Check Those Which Apply, or \Box Does Not Apply Ξ
	[A]	☐ Working, Royalty or Overriding Royalty Interest Owners
	[B]	☐ Offset Operators, Leaseholders or Surface Owner
	[C]	☐ Application is One Which Requires Published Legal Notice
	[D]	☐ Notification and/or Concurrent Approval by BLM or SLO U.S. Bureau of Land Management - Commissioner of Public Lands, State Land Office
	[E]	☐ For all of the above, Proof of Notification or Publication is Attached, and/or,
	[F]	☐ Waivers are Attached
[3]	INFORMAT	ION / DATA SUBMITTED IS COMPLETE - Certification
Oil com	Conservation Di aplete to the best I understand the and any requir	I, or personnel under my supervision, have reviewed the applicable Rules and Regulations of the vision. Further, I assert that the attached application for administrative approval is accurate and of my knowledge and where applicable, verify that all interest (WI, RI, ORRI) is common. It any omission of data (including API numbers, pool codes, etc.), pertinent information red notification is cause to have the application package returned with no action taken. Statement must be completed by an individual with managerial and/or supervisory capacity. Title Title
		e-mail Address



30-015-36035

February 8, 2008

New Mexico Oil Conservation Division 1220 South Saint Francis Drive Santa Fe, New Mexico 87504

Attn: Engineering Department

Ref: Gissler A #31 Federal Lease #NMLC 0029338A

Unit O, 790' FSL, 2380' FEL

SEC.14, T17S, R30E- Eddy County, New Mexico

Gentlemen:

Burnett Oil Co., Inc. respectfully requests an exception without notice and hearing to NMOCD Rule 104 for the Gissler A #31 (Loco Hills Paddock) well. The location was set during our staking with the BLM to work around some known blowout sites and an archaeological site in the area. The flowline will follow existing roadway to the Gissler A#2 tank battery on the lease. Our Federal lease NMLC 029338A includes the E ½ and SE ¼ of SW ½ of Section, 14 T17S, R30E and the NE ¼ of Section 23, T17S, R30E. The color plat shows most of the federal lease; the other shows the whole lease outlined in red. They both show we are the operator of record for the wells on all sides of the referenced well. **The interest ownership is the same for the entire lease.** A copy of our approved 3160-3 and the archaeological plat are also enclosed for your records.

Please contact the undersigned if you should need any more information or have any question.

Yours truly,

James H. Arline Materials Coordinator





Well Names

GA = Gissler A
GB = Gissler B
SA = Stevens A
GJSA = Grayburg Jackson
San Andres

Burnett Oil Co., Inc.

Gissler A #31 and Gissler A #32 Proposed Well Locations Map Reflects Burnett Operated Wells Only Eddy County, New Mexico

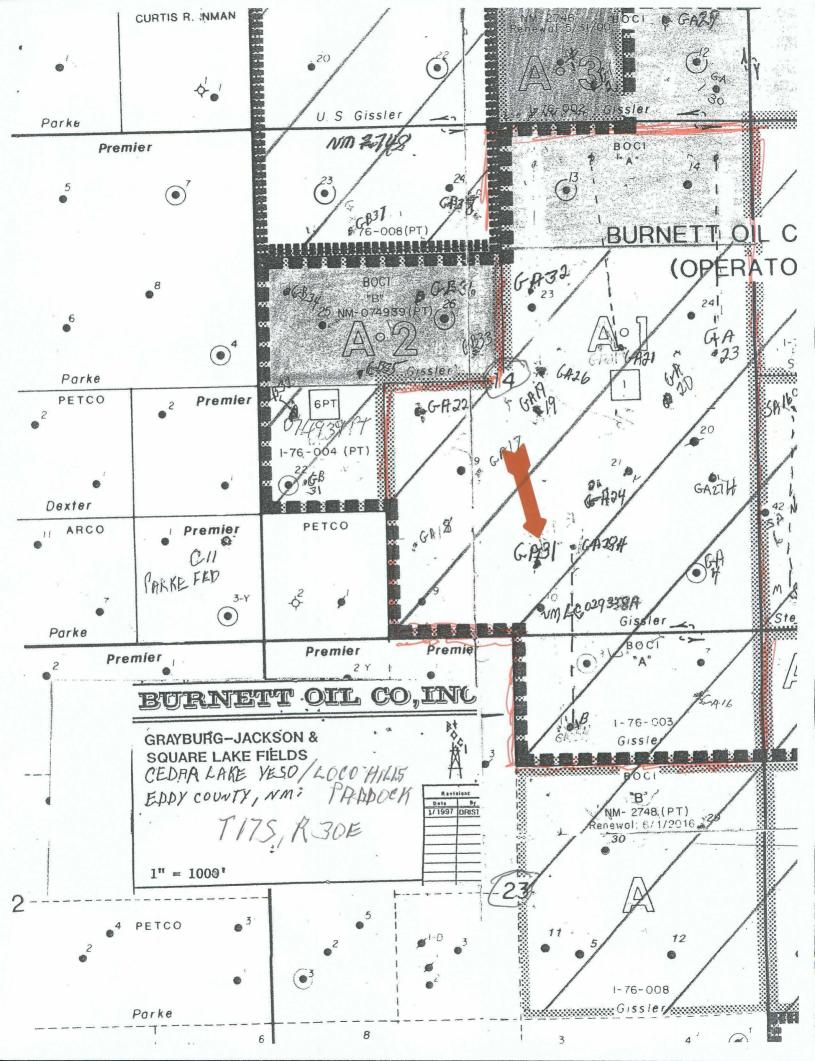
Author: S Spray, GeoTech		Date: 22 October, 2007
	Scale: 1" = 1,000'	

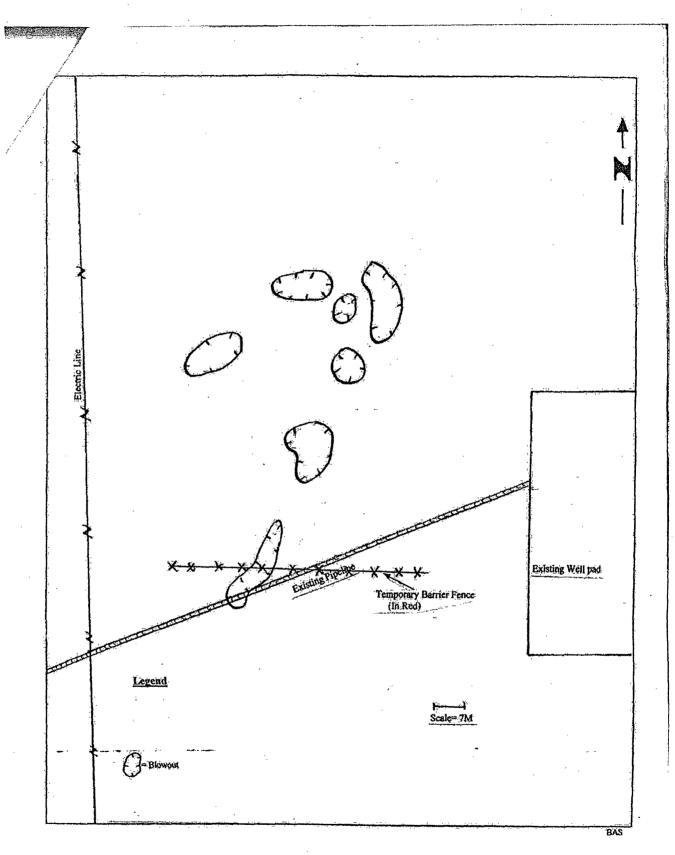
Gissler A#31

790 FSL, 2380 FEL, Unit O, Sect 14, NMLC029338A Lat/Long: 32.829340/-103.941357

Gissler A#32

1650 FNL, 2310 FEL, Unit G, Sect 14, NMLC029338A Lat/Long: 32.837120/-103.941087





CA #3/

Page 5 of 19