

# SONAR TESTS

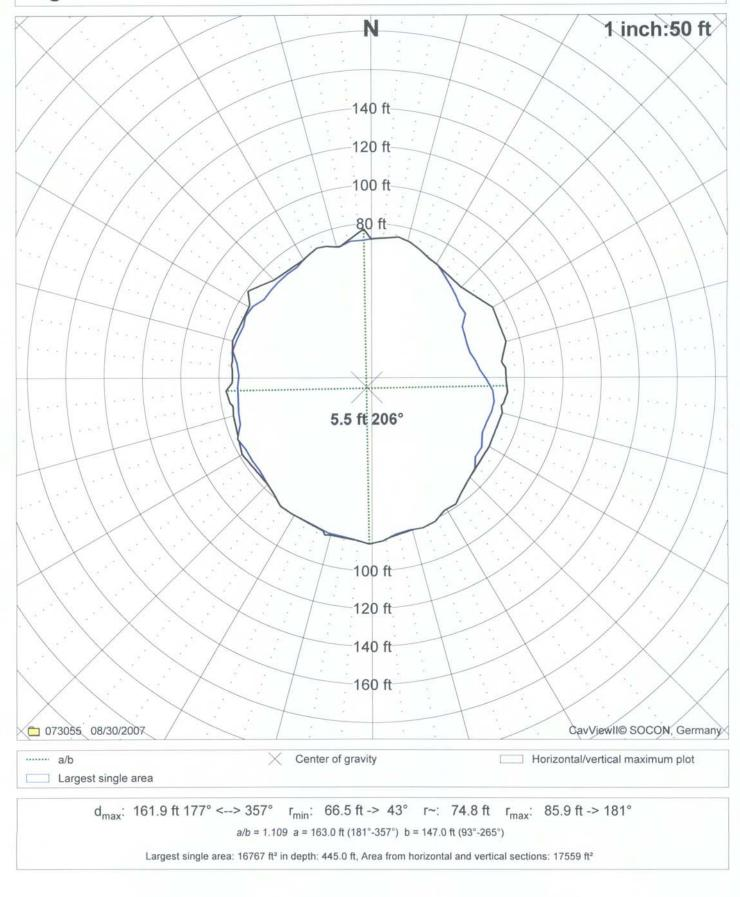
Socon SWS Sonar Well Services

SOCON Sonar Well Services, Inc.

# Eugenie #1

## MAXPLOT

# 08/30/2007



#### SONAR & WELL TESTING SERVICES, INC.

SONAR CALIPER SURVEY

FEE 00 114 APr 8 52

TREATMENT NO:

\* 3

JOB NO: 3092

#### WELL DATA

T.D. SONAR:	497 ft,	T.D. OPERATOR:	500 ft.
CASING SIZE:	5 1/2 in.	CASING DEPTH:	452 ft.
INTERMEDIATE SIZE: TUBING SIZE:	2 7/8 in.	INTER. DEPTH: TUBING DEPTH:	out

I & W, Inc. Eugenie No.1 Carlsbad, N.M. October 19,1996

#### GENERAL COMMENTS:

Zero at 5 1/2 in. casing flange. No depth corrections.

#### MAILING ADDRESS:

CUSTOMER REP:

P.O. Box 939 Lovington, N.M. 88260

Attn: George Parchman

#### George Parchman

SONAR ENGINEER:

Bill Schnitger

I & W, Inc. Eugenie No.1

'n

October 19,1996 JOB NO: 3092

#### VOLUME CALCULATIONS

	DEPTH	INCR CU FT	TOTAL CU FT	INCR BBLS	BBLS
ABOVE	452	54,064.	54,064.	9,629.	9,629.
	454	25,738.	79,802.	4,584.	14,213.
	456	20,976.	100,779.	3,736.	17,949.
	458	16,519.	117,297.	2,942.	20,892.
	460	13,125.	130,422.	2,338.	23,229.
	462	10,355.	140,777.	1,844.	25,074.
	464	8,270.	149,047.	1,473.	26,546.
	466	6,968.	156,015.	1,241.	27,787.
	468	5,628.	161,643.	1,002.	28,790.
	470	4,247.	165,890.	756.	29,546.
	472	3,092.	168,982.	551.	30,097.
	474	2,126.	171,108.	379.	30,476.
	476	1,405.	172,513.	250.	30,726.
	478	678.	173,190.	121.	30,846.
	480	139.	173,329.	25.	30,871.
	482	10.	173,339.	2.	30,873.
	484	28.	173,368.	5.	30,878.
	486	33.	173,400.	6.	30,884.
	488	8.	173,408.	1.	30,885.
	490	18.	173,426.	3.	30,888.
	492	29.	173,455.	5.	30,894.
	494	20.	173,475.	4.	30,897.

PAGE 1

I & W, Inc. Eugenie No.1 October 19,1996 JOB NO: 3092

PAGE

2

#### VOLUME CALCULATIONS

DEPTH	INCR CU FT	TOTAL CU FT	INCR BBLS	BBLS
496	10.	173,485.	2.	30,899.
497	3.	173,487.	0.	30,899.

I & W, Inc. Eugenie No.1 October 19,1996 JOB NO: 3092

			RADI	II IN FE	ET				
DEPTH	ANGLE	Ν	S	E	W	NE	SW	SE	NW
452	90	63.1	65.1	66.4	70.5	65.5	73.1	65.4	70.4
454	90	63.4	57.5	57.3	62.3	61.2	64.7	61.8	63.9
456	90	48.2	56.6	46.8	63.5	47.2	65.6	51.8	52.9
458	90	39.4	50.3	46.2	46.4	41.6	60.9	46.4	44.7
460	90	36.4	46.3	45.1	42.1	39.0	58.7	45.4	40.6
462	90	32.9	44.8	42.5	38.1	33.9	34.0	43.5	35.9
464	90	26.5	43.9	39.9	36.3	28.6	32.6	38.3	27.3
466	90	24.1	40.7	36.9	33.1	28.2	28.1	36.4	25.4
468	90	21.8	33.4	33.7	30.2	26.3	25.8	29.1	22.6
470	90	19.2	31.6	30.0	24.0	20.4	22.7	24.3	21.6
472	90	15.9	21.5	26.0	21.0	16.9	20.0	19.9	17.5
474	90	14.6	18.9	21.0	16.0	16.0	14.5	15.5	14.6.
476	90	10.0	10.6	17.0	14.0	10.9	13.5	16.0	12.0
478	90	4.7	5.4	5.5	10.2	4.0	10.4	2.1	8.2
480	90	1.8	1.5	2.1	1.1	1.6	1.4	1.9	1.2
482	90	0.9	0.7	0.8	0.8	0.9	0.8	0.9	0.8
484	90	3.6	3.5	2.7	0.8	3.1	3.0	3.3	3.7
486	90	0,8	2.3	0.8	0.8	0.9	0.7	0.8	0.8
488	90	1.0	1.1	0.8	1.2	0.8	1.2	1.1	1.2
490	90	1.8	2.3	1.0	2.0	0.8	4.2	2.9	2.3
492	90	2.2	1.9	0.6	2.8	0.9	2.8	0.8	3.1
494	90	1.8	0.7	1.6	0.9	1.7	1.4	0.8	2.3

I&W, Ir	nc.	
Eugenie M	10.1	,

			RADI	I IN FE	ET				
DEPTH	ANGLE	N	S	E	W	NE	SW	SE	NW
496	90	1.3	0.8	1.0	1.4	1.2	0.8	1.1	0.8
497	90	0.9	0.8	0.7	0.7	0.7	0.7	0.8	0.8

October 19,1996 JOB NO: 3092

PAGE 2

RADII IN FEET

I & W, Inc. Eugenie No.1

L

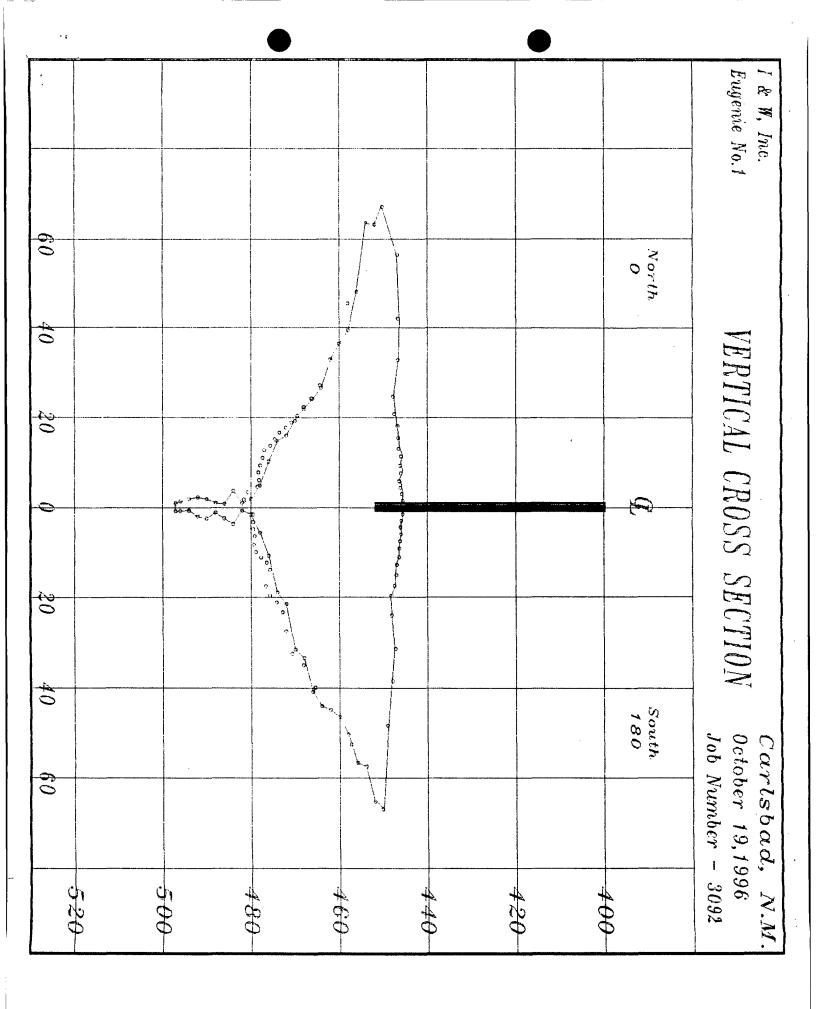
October 19,1996 JOB NO: 3092

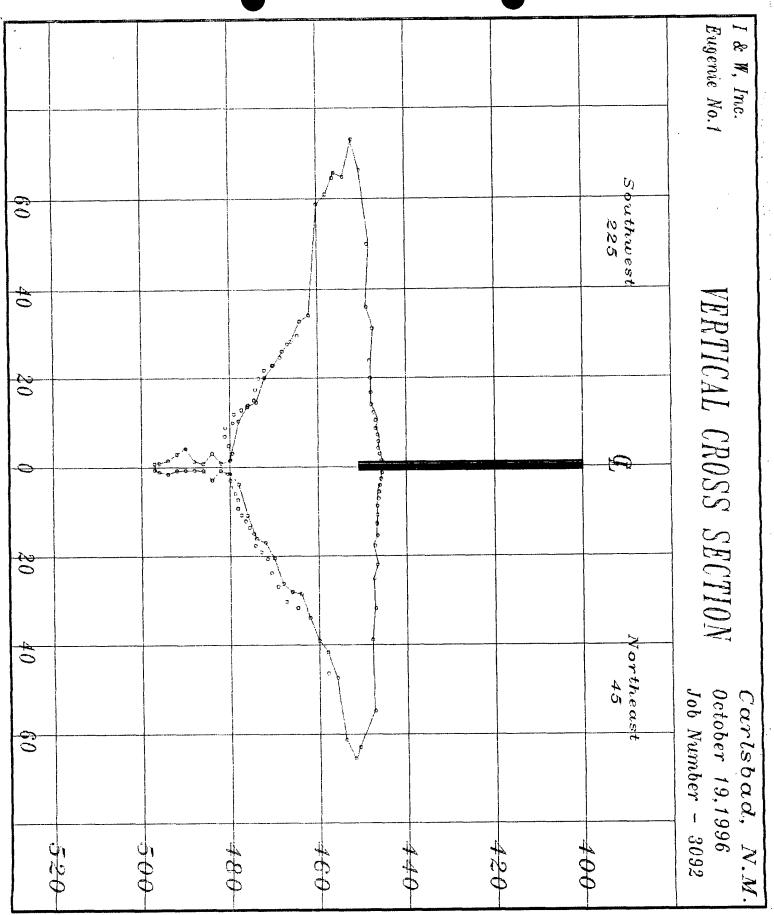
DEPTH	ANGLE	Ν	S	Ε	W	NE	SW	SE	NW
462	1	16.8	16.7	16.6	17.0	16.6	17.1	16.6	16.8
462	5	16.5	16.5	16.5	16.5	16.6	16.5	16.6	16.2
462	10	16.5	16.4	16.4	16.4	16.6	16.3	16.4	16.3
462	15	16.4	16.5	16.2	16.2	16.6	16.2	16.4	16.0
462	20	16.6	17.0	16.8	16.7	16.9	16.7	16.8	16.8
462	25	17.6	17.4	17.0	17.4	17.4	17.1	17.3	17.6
462	30	18.2	18.0	17.4	17.5	17.8	17.4	17.5	18.1
462	35	19.5	19.0	18.1	17.9	18.9	18.4	18.5	18.5
462	40	20.1	19.6	19.1	18.5	19.9	19.1	19.6	19.1
462	45	21.7	21.1	21.3	19.8	21.8	19.9	21.1	20.9
462	50	23.6	22.6	22.5	21.4	23.1	21.8	23.0	22.1
462	55	25.3	24.0	23.5	22.8	26.9	24.3	24.2	23.8
462	60	28.4	27.7	27.6	27.9	29.1	27.4	29.1	29.8
462	65	36.2	34.7	34.0	36.3	35.2	34.2	35.0	34.4
462	70	44.8	40.9	40.6	41.1	41.3	38.2	45.3	44.8
462	75	58.6	50.0	57.7	57.0	56.5	51.7	53.6	58.1
462	80	68.0	67.8	63.4	69.0	63.9	67.3	61.9	65.1
462	85	45.7	52.7	45.5	65.8	46.4	64.7	49.0	46.2

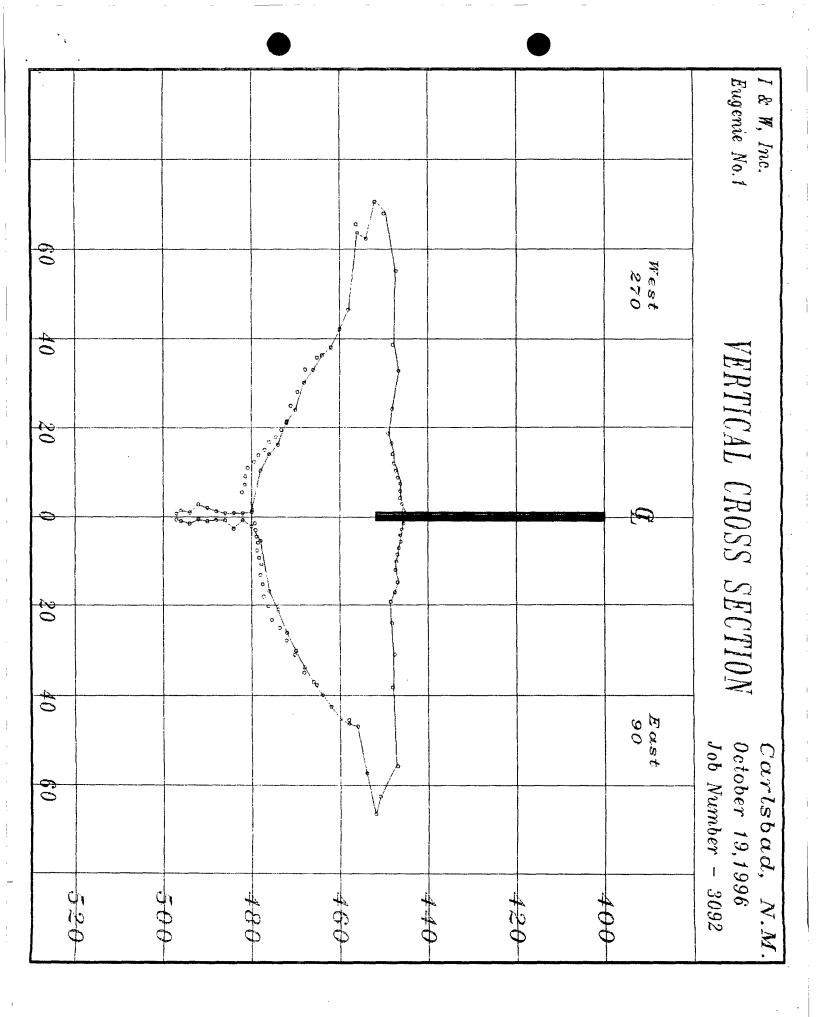
I & W, Inc. Eugenie No.1 October 19,1996 JOB NO: 3092

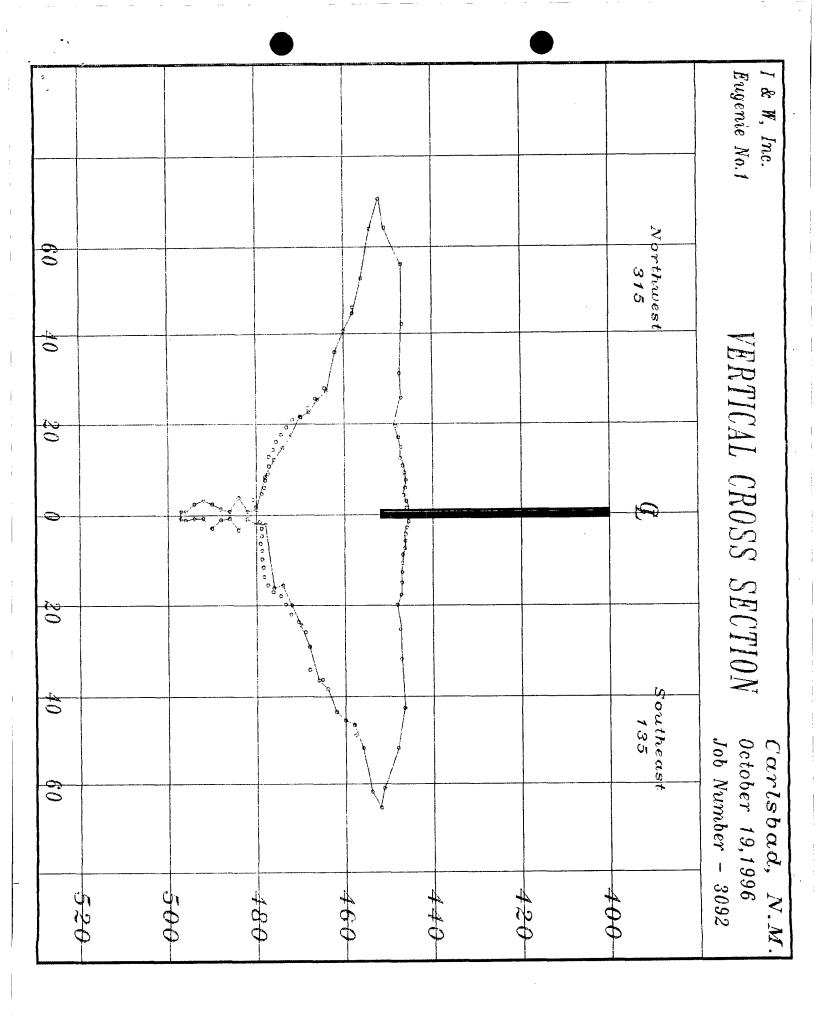
RADII IN FEET

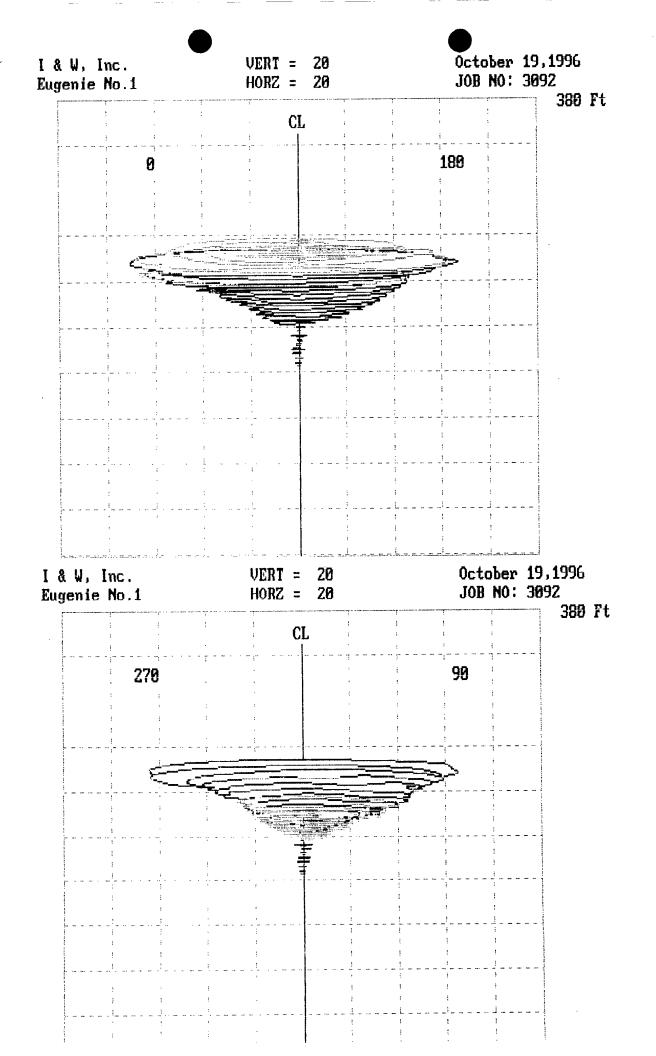
DEPTH	ANGLE	N	S	Ε	W	NE	SW	SE	NW
462	95	27.2	40.0	37.7	36.0	31.9	29.5	36.4	28.1
462	100	24.6	35.5	35.4	33.7	30.9	27.9	34.6	26.0
462	105	23.1	33.6	31.9	29.0	27.9	25.3	26.8	24.5
462	110	21.7	29.3	29.5	26.5	25.3	24.2	25.1	22.8
462	115	20.8	25.7	27.5	23.5	22.7	23.9	24.2	23.1
462	120	20.4	24.4	26.8	22.4	22.0	22.9	22.8	22.2
462	125	20.2	23.9	24.7	21.7	21.5	21.2	21.8	21.5
462	130	19.7	22.8	23.7	21.8	19.6	19.5	22.1	21.0
462	135	19.3	19.4	21.9	21.2	19.2	19.6	21.8	20.1
462	140	19.6	18.9	20.8	21.4	18.9	20.0	21.2	19.8
462	145	18.8	19.2	19.2	21.3	18.8	20.8	20.0	18.5
462	150	18.4	19.5	18.8	21.8	18.7	20.0	19.3	17.7
462	155	18.0	19.1	18.4	21.4	17.8	21.0	18.4	17.6
462	160	17.2	18.3	17.6	20.8	17.8	20.4	18.2	17.2
462	165	17.1	18.1	17.5	20.9	18.3	18.9	17.4	17.4
462	170	19.0	17.7	17.3	18.2	18.2	17.7	17.1	19.0
462	175	19.7	17.6	17.3	17.9	18.6	17.9	17.3	18.2















# SONAR TESTS



# ECHO - LOG


I&W Inc.

Eugenie #1

# Carlsbad, New Mexico

1st. Survey

08/30/2007 073055



 SOCON Sonar Well Services, Inc.

 11133 I-45 South, Ste. E
 Conroe, Texas 77302

 Phone (936) 441-5801
 Fax (936) 539-6847

 *e-mail:* soconusa@socon.com



ない、

P. State

Anter

14 States

at a th

10 m # 11

1. a. 1

1. J. W.

1. 8. A. C.

1.00.1

" See app."

1962.94 A

1. 3 h m

- 412 P

N. 10.

of the second

57.0

100 200

SOCON Sonar Well Services, Inc.

Eugenie #1

073055

08/30/2007

**Results of the Cavern Survey** 

By means of Echo-Sounding

In the cavern

Eugenie #1

Date: 08/30/2007

073055

Customer: I&W Inc.

Carlsbad, New Mexico

Responsible for the survey:

Surveyor: Richard Lawrence Leadership: Kevin Wilson Interpreter: Gunte Happe Control: Richard Lawrence

1



073055

08/30/2007

## Contents

1. a. a.

Martin .

1

S. baye

Sec. 2

, alka, 47

1. 18 V

Salatin Ser 9

ALL ST.

A March

1. 1 mg

90 75 0

Jaco 5 . 1. .

all same

35.0450

30.00

4 They say

Summary of results

Eugenie #1

Legend

Enclosures:

Volume (diagrams and lists)

Diameter and radii (diagrams and lists)

Perspective views

Maximum plots (top view)

Horizontal sections

Maximum plot (side view)

Vertical sections

Logs



1 P. 1 P.

ada.

1 2 E W.

A Tree

0 . C.

Je a way of

. In such .

1 - 1 - 1 - 1

1 . A. 2

1.

- **1**5

ىلىنەرىيە ئى<sup>لى</sup>

4 . 8

Ser the survey

WS SOCON Sonar Well Services, Inc.

Eugenie #1	073055	08/30/2007
Summary of results		
<u>Well details</u>		
All depths are given as:		MD
Datum level for all depths:		BHF
Shoe of the cemented 7"-casing	442 ft	
Reference depth for ECHO-LO	442 ft	
Depth correction:	-4 ft	
Pressure at the well head:		0 psi

# Details of survey equipment

Measuring vehicle used:	L 110
Tools used:	Echo tool BSF 39, BSF 39

### <u>General details</u>

Number of runs:	1
Measured horizontal sections:	12
Measured tilted sections:	42
Lowest survey depth:	466.0 ft

08/30/2007

magnetic north

#### Maximum and minimum dimensions with ref. to the measuring axis

073055

#### **Reference direction:**

Eugenie #1

1.4

. S. . . . . . . . .

1. 2. 1 (SP)

1. 28 Per-

1. A.

1. S.

Sec. 2.

1. O.S.

- 1 g\*

2. c. of

\$ 2 Ca.

1. 10

Determination out of 12 vertical sections derived from horizontally and tilted measured data at 5/15 degree intervals:

Minimum radius:	0.0 ft
Depth:	468.9 ft
Direction:	0°
Maximum radius:	85.5 ft
Depth:	445.0 ft
Direction:	180°
Highest point of cavern:	434.7 ft
Horizontal distance:	4.2 ft
Direction:	240°
Lowest point of cavern:	473.8 ft
Horizontal distance:	71.0 ft
Direction:	300°
Lowest point in the measuring axis:	468.9 ft

Determination out of 37 horizontal sections in the depths between 444 ft and 473 ft at 5 degree intervals:

Maximum radius:	85.9 ft
Depth:	445.0 ft
Direction:	181°
Maximum diameter:	158.1 ft
Depth:	445.0 ft
Direction:	1 - 181°
Volume	
Volume:	47,823 bbls

Depth range:



Eugenie #1

073055

08/30/2007

#### **Interpretation**

S. 6. 5

4.4.

Supposing a rectilinear propagation of ultrasonic waves all recorded echo travel times were converted into distances by using the subsequent speeds of sound:

1810.0 m/s (5938.3 ft/s) in brine (measured)

In the case of recording several echoes along one trace of echo signals, the representative echo signal was selected according to the level of amplitude, transmission time, and density of measured points and the shape of the cavern.

#### Horizontal sections

12 horizontal sections at following measured depths are included as graphical plots in this report:

444.0 ft	445.0 ft	450.0 ft	452.0 ft	454.0 ft	456.0 ft	458.0 ft
460.0 ft	462.0 ft	464.0 ft	465.0 ft	466.0 ft		

The following 7 sections are constructed:

	467.0 ft	468.0 ft	469.0 ft	470.0 ft	471.0 ft	472.0 ft	473.0 ft
--	----------	----------	----------	----------	----------	----------	----------

#### Tilted sections

42 sections recorded with tilted echo-transducer at following measured depths are presented in the vertical sections:

26 sections of these with upwards-tilted echo-transducer:

Depth / Tilting Angle

444.0/4	444.0/6	455.0 / 8	455.0 / 72	455.0 / 78	455.0 / 84
460.0/3	460.0/6	460.0 / 8	460.0 / 12	460.0 / 15	460.0 / 18
460.0 / 21	460.0 / 24	460.0 / 27	460.0 / 30	460.0 / 33	460.0 / 39
460.0 / 45	460.0 / 51	460.0 / 57	460.0 / 63	460.0 / 69	460.0 / 75
460.0 / 81	460.0 / 87				

16 sections of these with downwards-tilted echo-transducer:

Depth / Tilting Angle

444.0/2	444.0/4	444.0/6	455.0 / 12	455.0 / 18	455.0 / 24
455.0 / 30	455.0 / 36	455.0 / 42	455.0 / 48	455.0 / 57	455.0 / 63
455.0 / 75	455.0 / 78	455.0 / 81	455.0 / 84		



0.2010

SOCON Sonar Well Services, Inc.

Eugenie #1

073055

08/30/2007

#### Vertical sections

The shape of the cavern was determined by interpretation of all horizontally and tilted measured data and is presented by 12 vertical sections in this report.

#### Maximum plots (top view)

The maximum plot presents the largest extension of the cavern in a top view. The first picture shows the areas of all horizontal sections and the area resulting out of the vertical sections (hatched). The resulting total area is shown in the second picture (cross hatching) together with the largest single area.

In both pictures the total centre of gravity of the cavern is shown with its distance and its direction referring to the measuring axis.

The total centre of gravity is derived out of the envelope, which is the connection line of the largest cavern extension in every direction

#### Perspective views

Several perspective drawings are included in this report to give a quick review of detailed relations.

#### Pockets in the cavern wall

Pockets in the cavern wall, which have been identified by the tilted echo-transducer, were transferred from the vertical sections to the respective horizontal sections. The resulting additional areas have been added to the calculated areas.



Eugenie #1

073055

08/30/2007

#### LEGEND

- Measured point recorded with horizontal adjusted ultrasonic transducer
- O Measured point recorded with tilted or vertical orientated ultrasonic transducer
- $\Delta$  Interpolated point derived from the vertical sections
- \_\_\_\_ Connection line between two measured points in order to calculate the volume
- \_\_\_\_ Assumed connection line (in areas which are not sufficiently covered by measured points)
- N Magnetic north determined with compass inside the tool (Magnetic compass in areas without tubing) (Fibre gyro compass in areas with tubing)
- (N) Assumed north direction (for sections in magnetic disturbed surroundings without fibre gyro compass)
- a Longest extension in section (Without considering of hidden leached pockets)
- **b** Longest extension in section perpendicular to a (Without considering of hidden leached pockets)
- **a/b** Ratio of longest extensions in section which are perpendicular to each other
- (xx m<sup>2</sup>) Area in actual section resulting from hidden leached pockets
- r~ Average radius
- C 021835 29.04 2002 Job number and survey date





073055

08/30/2007



Eugenie #1 --> 0° <--



Eugenie #1 --> 60° <---



Eugenie #1 --> 120° <--





073055

08/30/2007



Eugenie #1 --> 180° <---



Eugenie #1 --> 240° <--

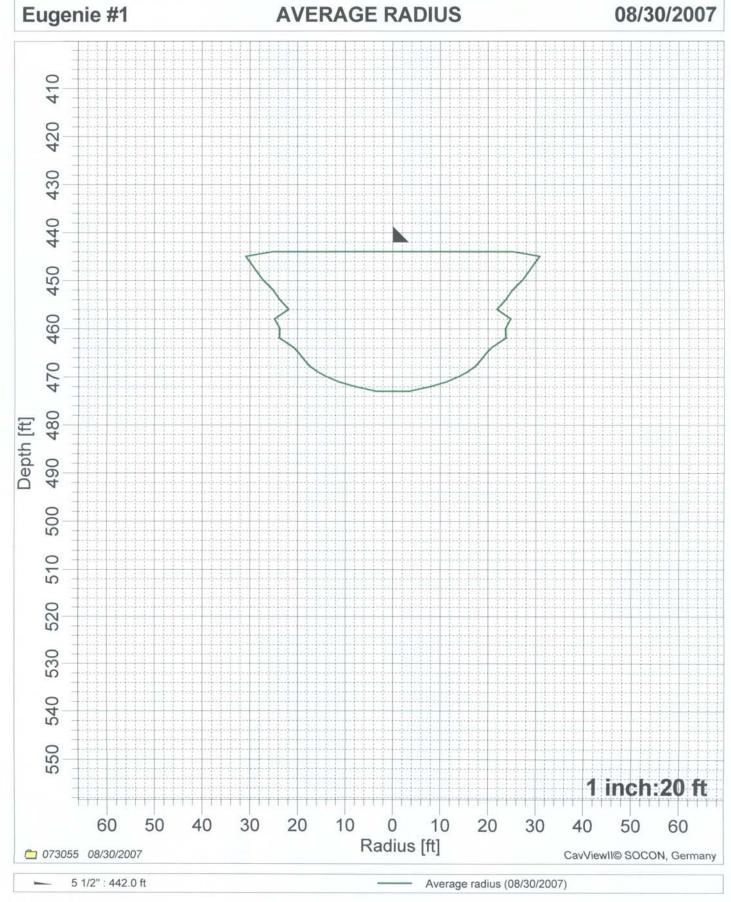


Eugenie #1 --> 300° <--

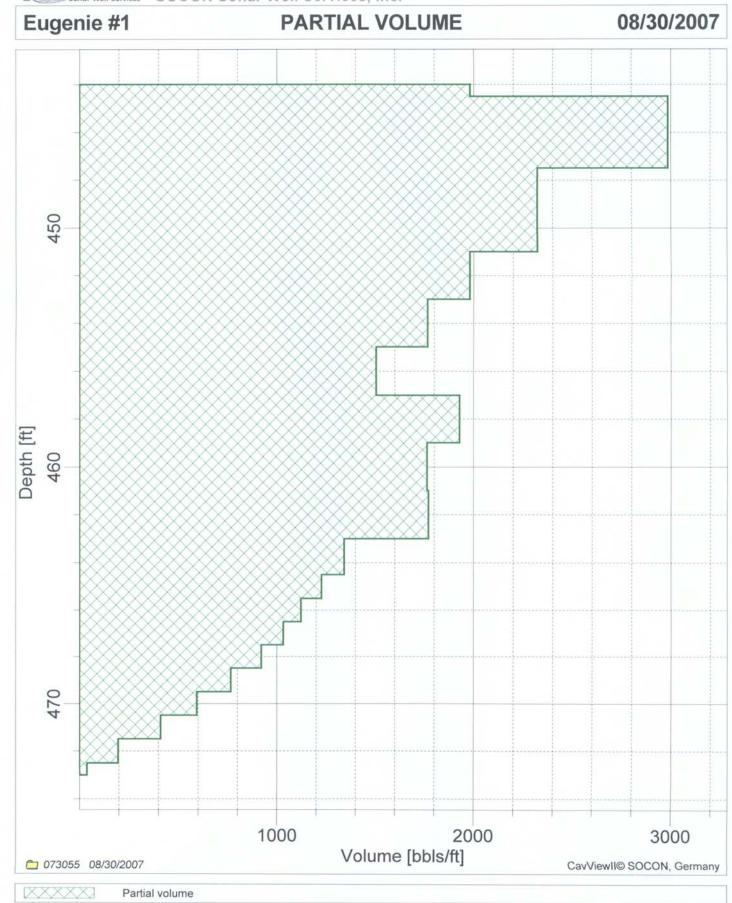


# **AVERAGE RADIUS**

# 08/30/2007









1. 6. 5

A. 1. 6

1 A.

NB PRID.

4.6

- 2 N

4 4 H

. .

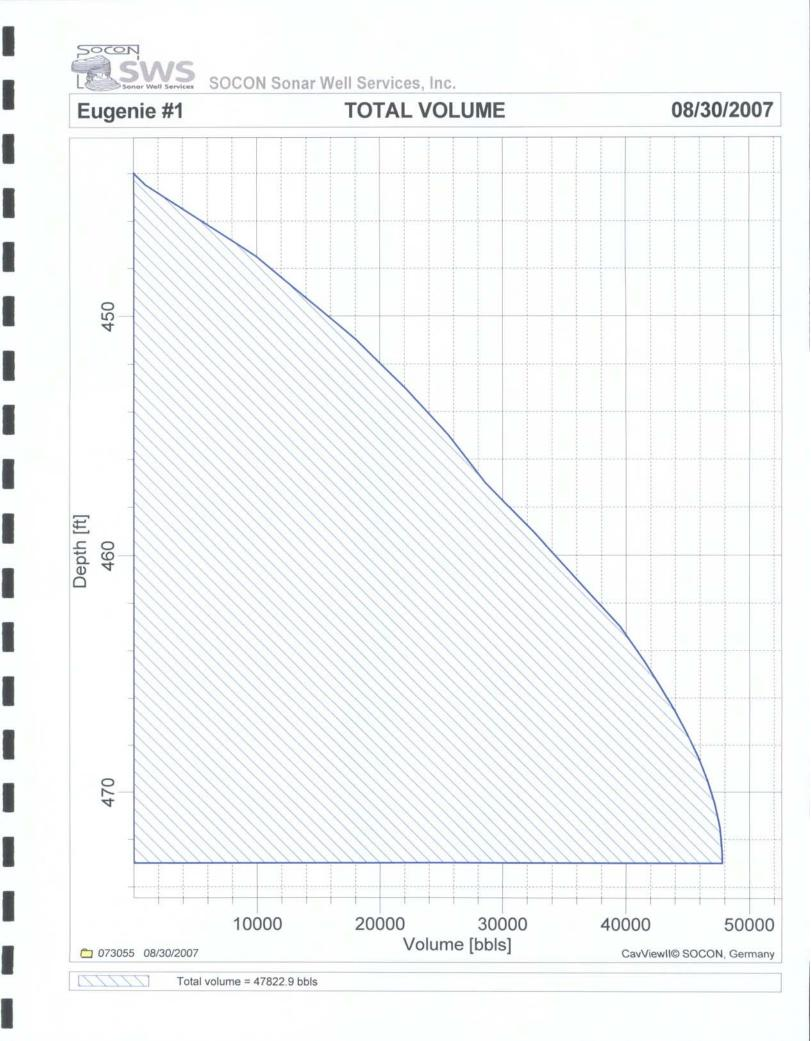
р , 9 , 2<sup>4</sup>

\*

# SWS Sonor Well Services SOCON Sonar Well Services, Inc.

### Volume list

Cavern: Eugenie #1					073055	08/30/2007
Depth [ft]	th [ft] Radius [ft] Area		Depth	n range [ft]	Volu	me [bbls]
			from	to	partial	total
444.0	59.5	11126	444.0	444.5	991	991
445.0	73.1	16767	444.5	447.5	8959	9949
450.0	64.4	13044	447.5	451.0	8131	18080
452.0	59.5	11122	451.0	453.0	3962	22042
454.0	56.2	9918	453.0	455.0	3533	25575
456.0	51.9	8454	455.0	457.0	3011	28586
458.0	58.7	10833	457.0	459.0	3859	32445
460.0	56.1	9902	459.0	461.0	3527	35972
462.0	56.3	9946	461.0	463.0	3543	39514
464.0	49.0	7538	463.0	464.5	2014	41528
465.0	46.8	6891	464.5	465.5	1227	42756
466.0	44.8	6304	465.5	466.5	1123	43878
467.0	43.0	5799	466.5	467.5	1033	44911
468.0	40.6	5178	467.5	468.5	922	45833
469.0	37.0	4303	468.5	469.5	766	46600
470.0	32.6	3339	469.5	470.5	595	47195
471.0	27.1	2313	470.5	471.5	412	47606
472.0	18.8	1107	471.5	472.5	197	47804
473.0	8.3	216	472.5	473.0	19	47823





8 . o. f

ę, \***p**, +

12000

5 **4** 5

, wa

.

2 2.40 . .

°.

4. 50

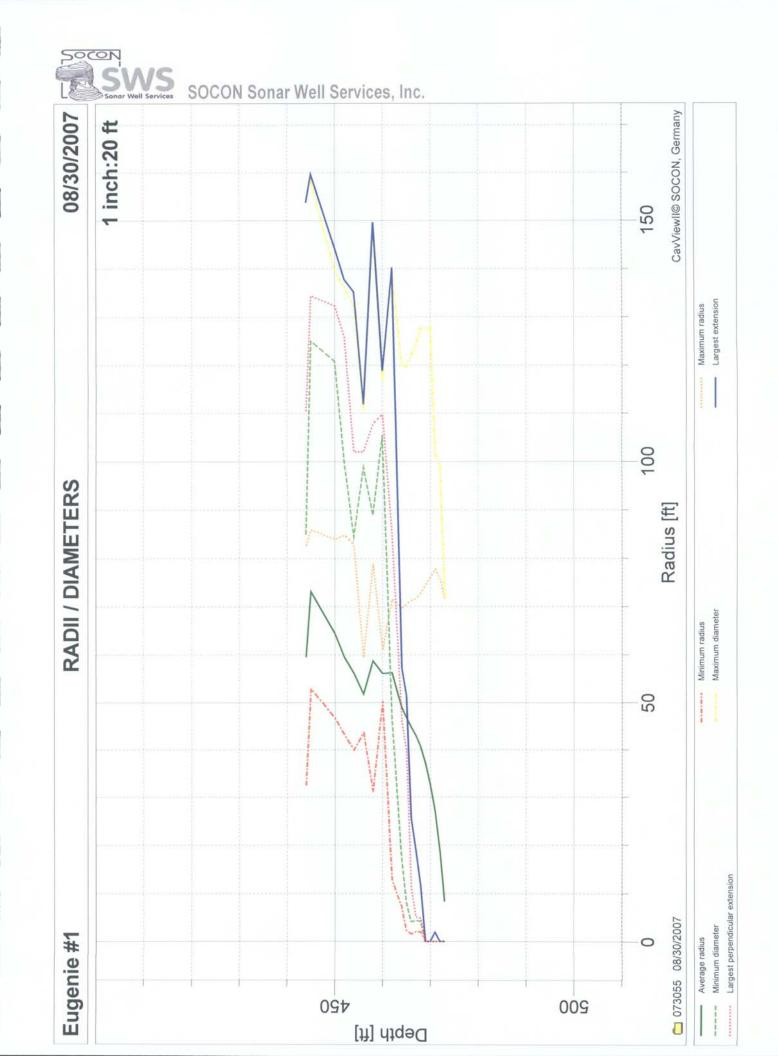
2 .05 4.

SOCON Sonar Well Services, Inc.

# Table of volumes (foot by foot)

Job-No.: 073055, Name: Eugenie #1, Date: 08/30/2007										
depth	volume	depth	volume	depth	volume	depth	volume	depth	volume	
[ft]	[bbls]	[ft]	[bbls]	[ft]	[bbls]	[ft]	[bbls]	[ft]	[bbls]	
								444	0	
445	2484	446	5470	447	8456	448	11111	449	13434	
450	15757	451	18080	452	20061	453	22042	454	23808	
455	25575	456	27081	457	28586	458	30516	459	32445	
460	34208	461	35972	462	37743	463	39514	464	40857	
465	42142	466	43317	467	44395	468	45372	469	46217	
470	46897	471	47400	472	47705	473	47823			

Cavity: Eugenie #1 Report number: 073055 Date: 08/30/2007





Sec.

2

. a

#

٩đ

4

1. A

3

**8**.7

# SOCON Sonar Well Services, Inc.

#### Table of radii and diameters

Cavern: Euge	m: Eugenie #1 073055				073055				
Depth	Radiu	s [MIN]	Radius	[MAX]	Diame	eter [MIN]	ון	MAX]	
[ft]	[ft]	[°]	[ft]	[°]	[ft]	[°]	[ft]	[°]	
444.0	20 5	113	82.6	180	84.9	113 <-> 293	154.6	0 <-> 180	
444.0	32.5	72	85.9	180	04.9 125.0	76 <-> 256	154.6	1 <-> 180	
445.0	53.0								
450.0	46.7	6	83.9	191	120.8	126 <-> 306	139.7	171 <-> 351	
452.0	43.2	332	84.9	197	100.0	27 <-> 207	136.1	12 <-> 192	
454.0	40.0	31	82.9	196	84.4	26 <-> 206	132.5	16 <-> 196	
456.0	43.6	350	59.4	270	98.8	44 <-> 224	110.6	90 <-> 270	
458.0	31.1	335	78.9	305	88.9	155 <-> 335	148.1	125 <-> 305	
460.0	50.4	33	61.0	263	105.5	33 <-> 213	117.2	83 <-> 263	
462.0	12.8	36	71.5	96	46.8	36 <-> 216	139.5	86 <-> 266	
464.0	7.2	203	69.7	270	17.5	25 <-> 205	120.1	75 <-> 255	
465.0	2.3	34	70.5	270	8.3	14 <-> 194	119.6	0 <-> 180	
466.0	1.6	190	71.3	270	4.1	95 <-> 275	121.9	0 <-> 180	
467.0	2.0	102	71.7	270	4.3	98 <-> 278	124.2	15 <-> 195	
468.0	2.0	100	72.8	240	4.2	98 <-> 278	127.7	15 <-> 195	
469.0	0.0	1	74.5	240	0.0	1 <-> 181	127.5	0 <-> 180	
470.0	0.0	1	76.1	240	0.0	1 <-> 181	127.8	0 <-> 180	
471.0	0.0	1	77.8	240	0.0	1 <-> 181	101.4	120 <-> 300	
472.0	0.0	1	75.7	240	0.0	1 <-> 181	99.3	120 <-> 300	
473.0	0.0	0	71.7	300	0.0	1 <-> 181	71.7	120 <-> 300	



30.00

. .

ر چار د

¥3 - -

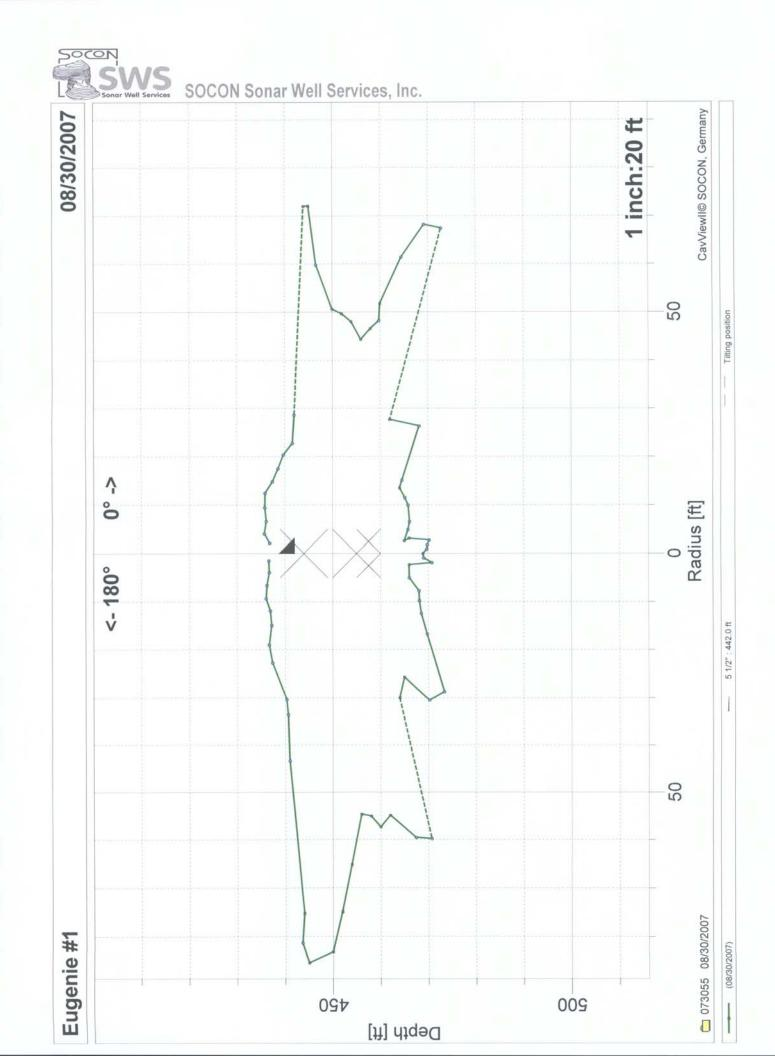
64. 4 60


. e 6.

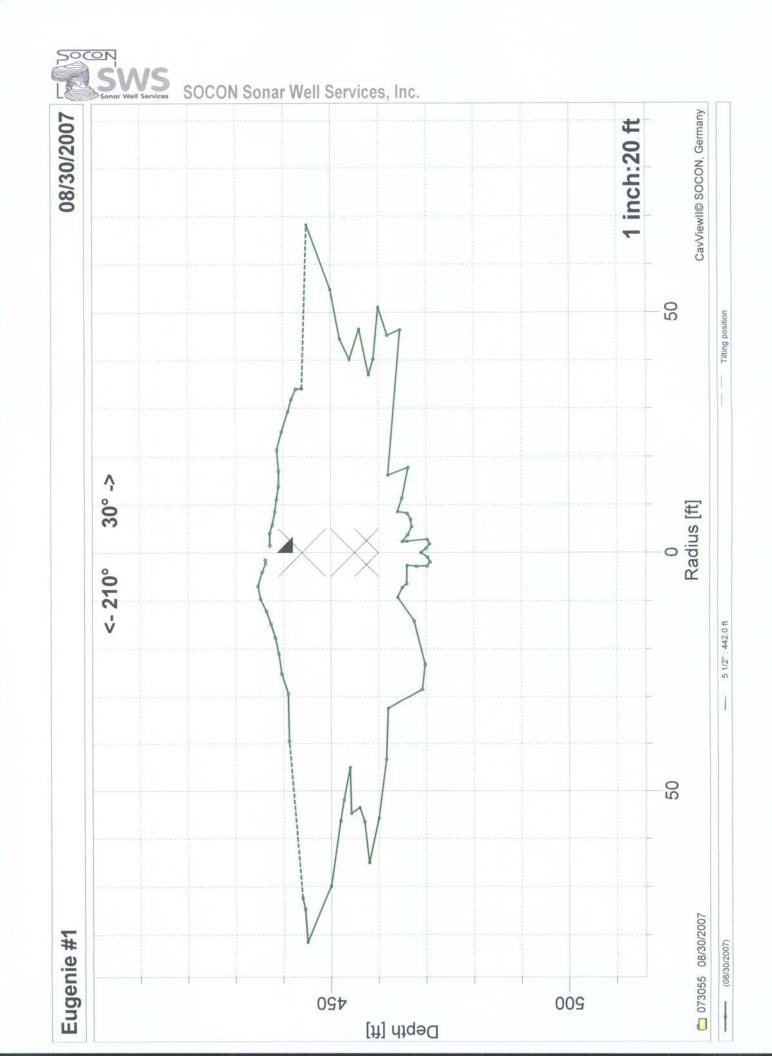
# SOCON Sonar Well Services, Inc. Table of radii in N-E-S-W-NE-SE-SW-NW presentation

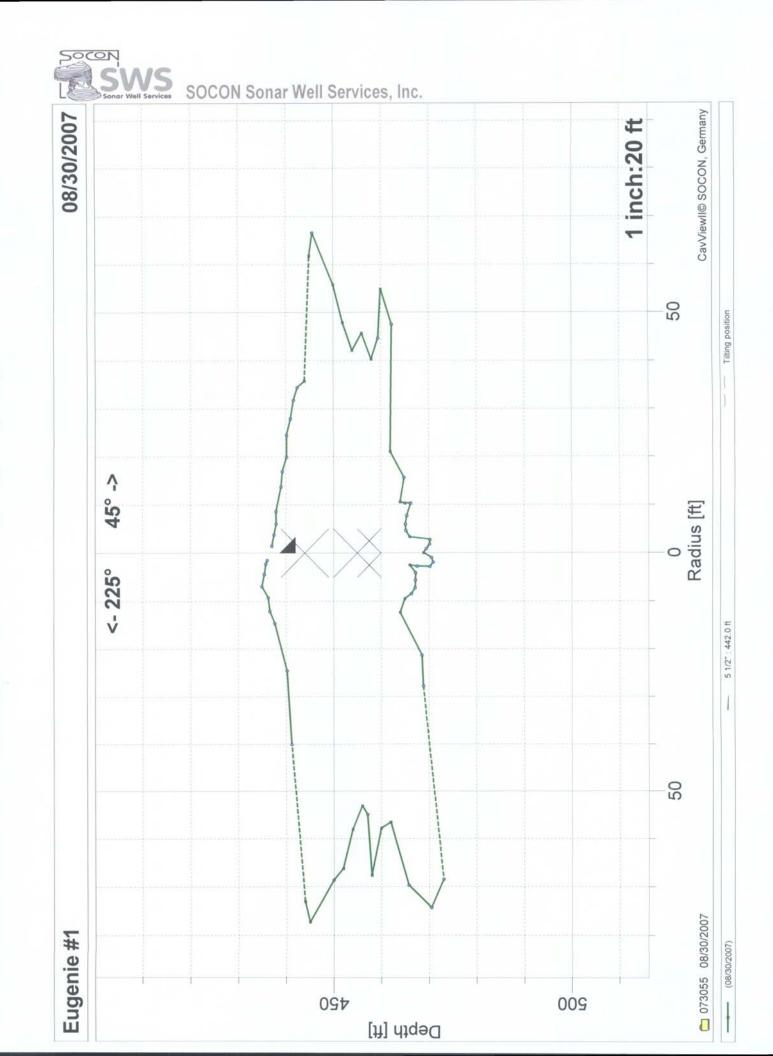
Cavern: Eu	igenie #1				073055			7	
Depth	<r></r>	N	E	S	W	NE	SE	SW	NW
[ft]	[ft]	[ft]	[ft]	[ft]	[ft]	[ft]	[ft]	[ <u>ft]</u>	[ft]
444.0	59.5	72.0	42.7	82.6	60.0	35.7	46.7	73.0	63.3
445.0	73.1	72.1	59.5	85.5	69.7	61.7	72.6	77.3	69.6
450.0	64.4	50.6	60.8	83.2	66.2	55.7	60.2	68.6	61.5
452.0	59.5	49.6	50.7	74.9	68.6	47.9	58.3	67.9	65.0
454.0	56.2	48.0	49.7	69.1	67.4	42.1	61.2	58.0	66.4
456.0	51.9	44.3	51.1	54.7	59.4	45.7	57.6	53.1	50.5
458.0	58.7	46.5	52.1	55.1	71.3	40.3	65.6	67.6	72.2
460.0	56.1	51.7	56.9	57.4	59.6	54.8	59.1	57.8	53.5
462.0	56.3	56.1	70.3	54.9	68.2	48.4	36.9	56.5	68.7
464.0	49.0	60.4	25.3	56.6	69.7	17.2	29.3	63.5	68.4
465.0	46.8	62.1	23.6	57.5	70.5	10.3	23.6	67.0	68.3
466.0	44.8	63.6	22.6	58.4	71.3	10.3	21.3	69.9	68.3
467.0	43.0	65.0	21.7	59.2	71.7	3.2	20.9	70.9	68.5
468.0	40.6	66.4	20.7	59.6	72.1	3.1	20.4	71.8	68.7
469.0	37.0	67.9	19.7	59.7	72.5	2.9	19.9	72.8	68.9
470.0	32.6	68.0	18.8	59.7	72.9	2.8	19.5	73.8	68.0
471.0	27.1	67.8	0.0	30.1	72.0	0.0	19.0	73.2	66.3
472.0	18.8	67.6		29.5	70.7	0.0	0.0	70.9	64.6
473.0	8.3	0.0	0.0	28.9	69.5	0.0	0.0	68.6	0.0

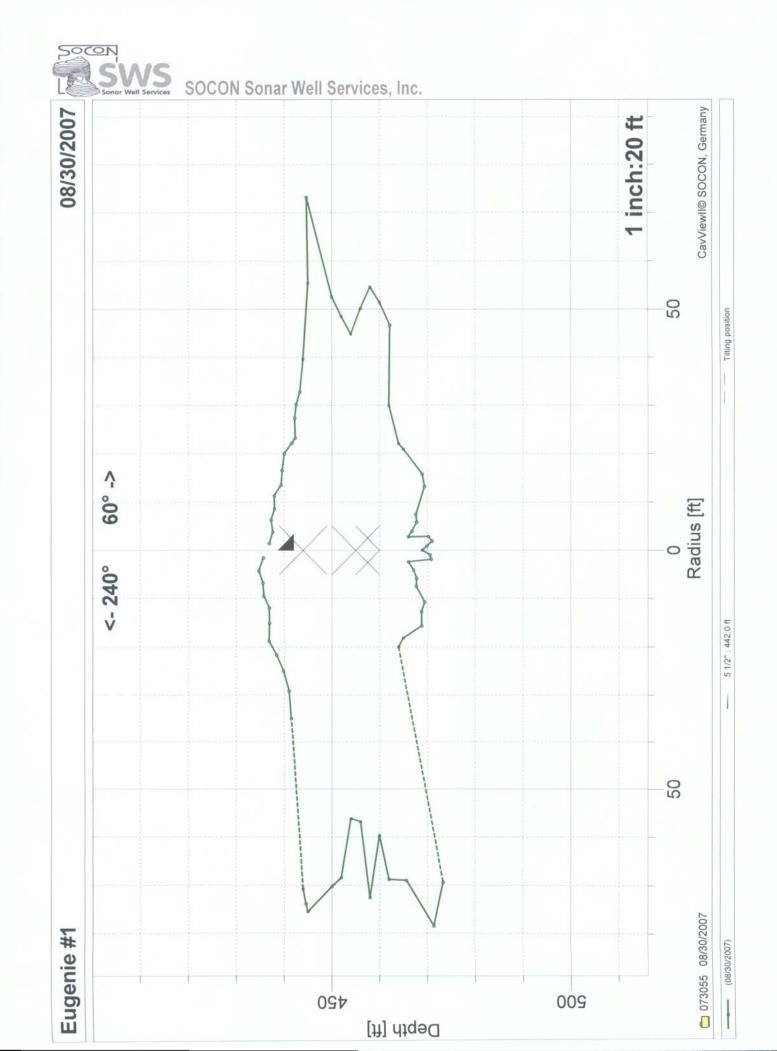


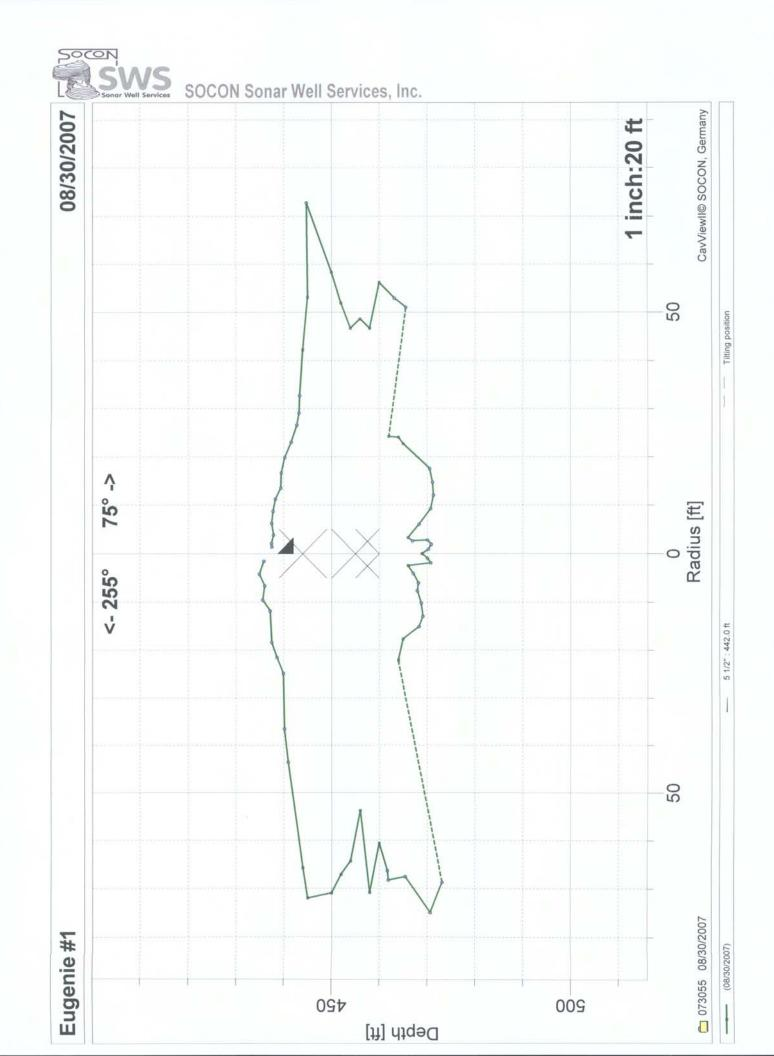





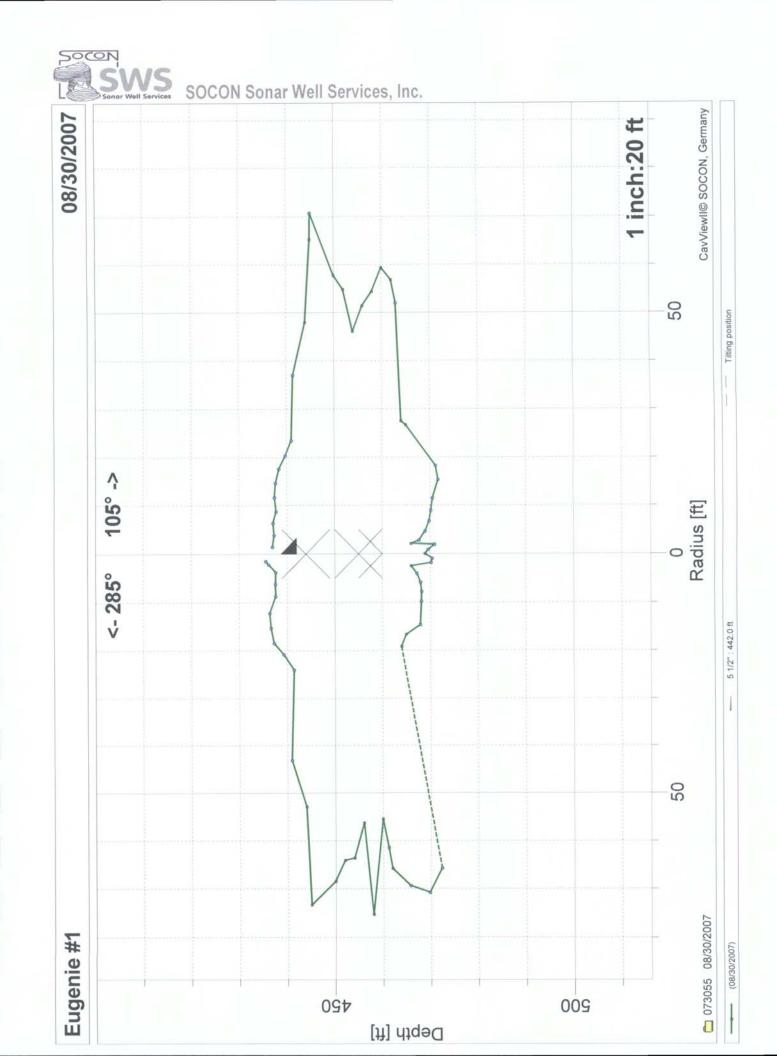


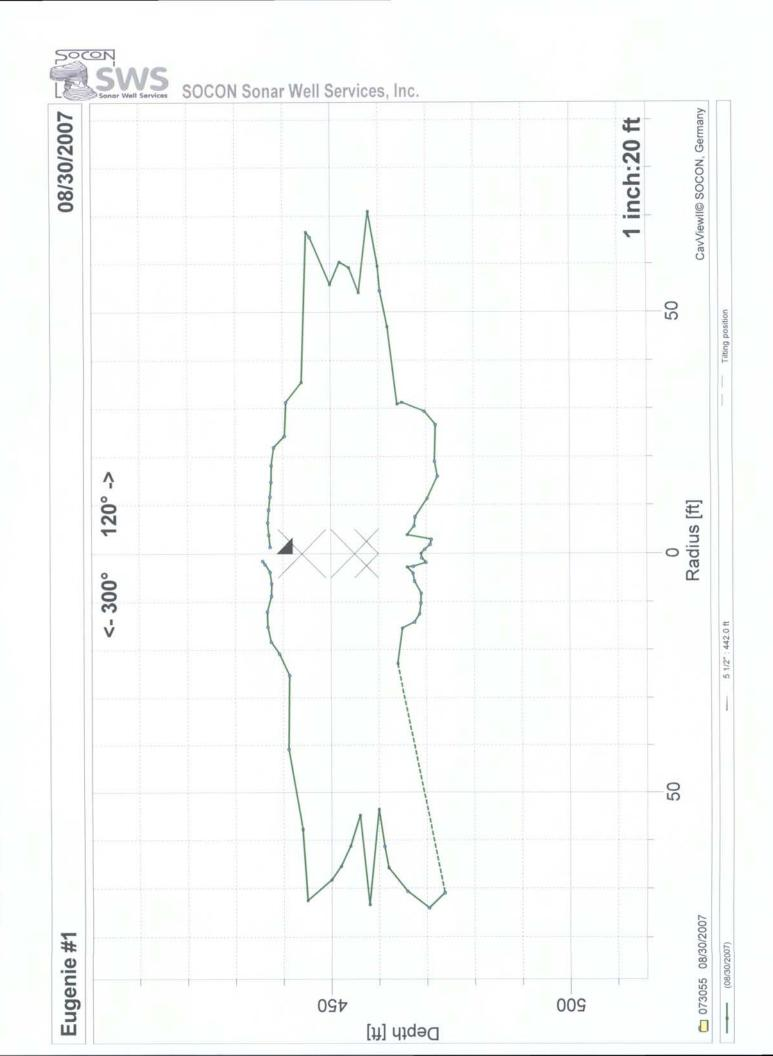





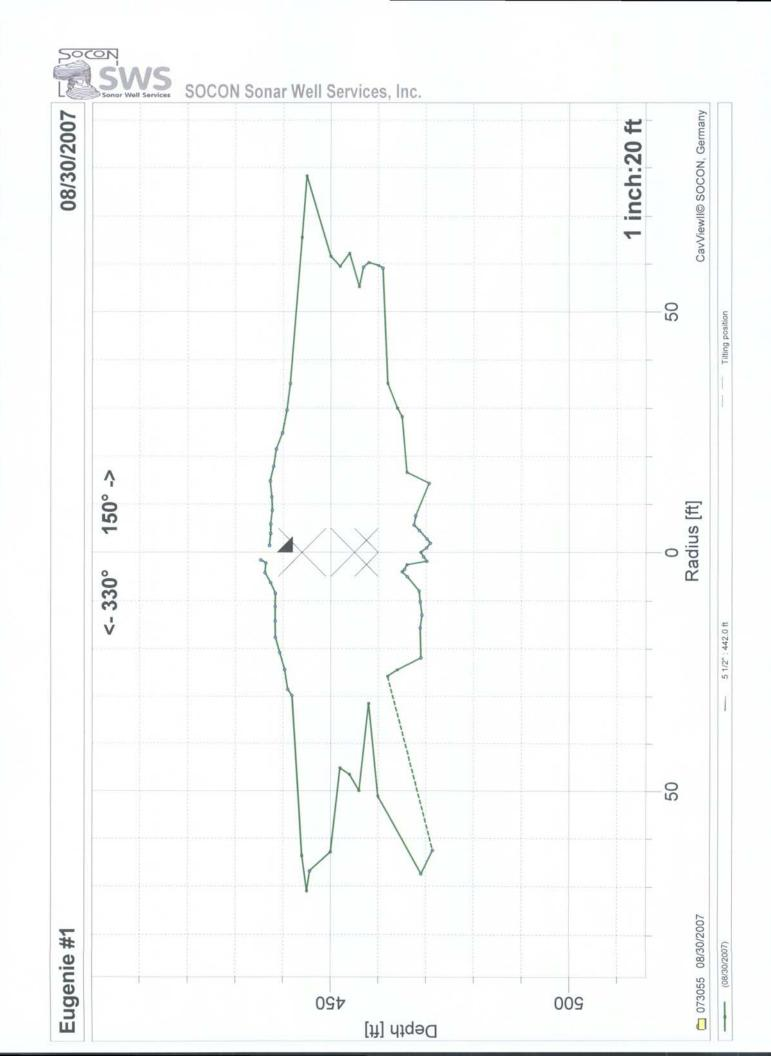


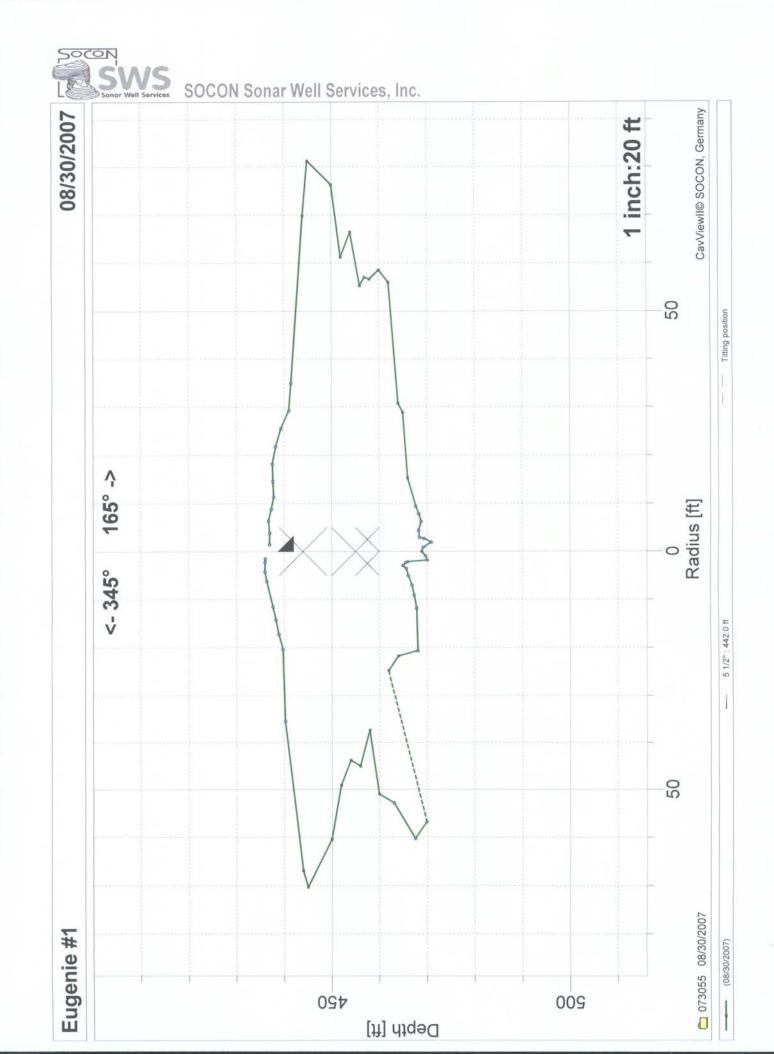














Eugenie #1

073055

08/30/2007

### HORIZONTAL SECTIONS

Cavern: Eugenie #1

а .

.

Report No.: 073055

Utilized speed of sound: 1810.0 m/s (5938.3 ft/s)

Measuring date: 08/30/2007

Scale: 1: 50

Horizontal sections measured at following depths:

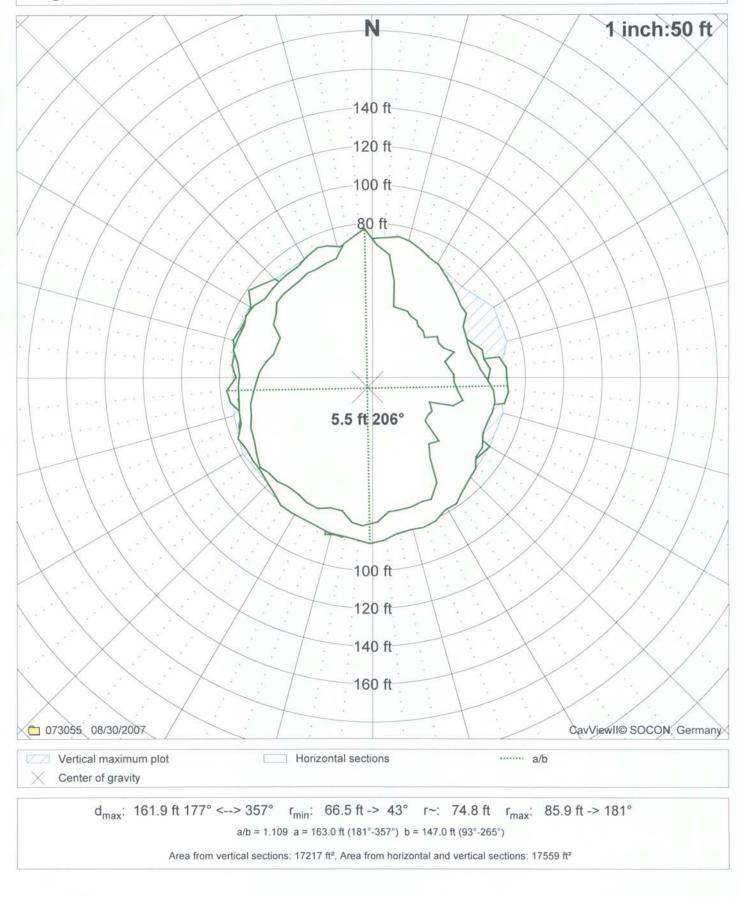
444.0 ft	445.0 ft	450.0 ft	452.0 ft	454.0 ft	456.0 ft	458.0 ft
460.0 ft	462.0 ft	464.0 ft	465.0 ft	466.0 ft		
The following	g 7 sections	are constru	cted:			
467.0 ft	468.0 ft	469.0 ft	470.0 ft	471.0 ft	472.0 ft	473.0 ft

SOCON Sonar Well Services, Inc.

# Eugenie #1

## MAXPLOT

# 08/30/2007




Socon SWS Sonar Well Services

SOCON Sonar Well Services, Inc.

# Eugenie #1

## MAXPLOT

# 08/30/2007





. .

¥. 11

. . .

1. S. S.

te te

.

19

# Sonar Well Services SOCON Sonar Well Services, Inc.

Table of radii

Cavern: Eu	genie #1					7:	3055	8/	30/2007	
Depth: 444	.0 ft				Radii in	[#1]				
[°] 0	72.0	66.5	58.3	43.8	38.3	38.6	38.2	37.5	36.6	35.7
50	35.1	36.3	39.6	43.0 39.5	42.0	42.2	39.5	41.3	42.7	43.6
100	46.1	47.9	41.0	33.4	35.5	35.1	37.9	46.7	46.1	53.9
150	65.5	69.7	69.3	69.7	69.8	71.6	75.2	76.5	73.5	70.6
200	71.7	73.2	72.4	71.4	72.0	73.0	73.9	73.2	70.8	69.1
250	67.6	65.8	64.1	61.9	60.0	57.9	55.0	52.9	52.5	54.7
300	59.1	61.2	63.4	63.3	63.0	63.4	63.6	63.6	64.1	66.9
350	72.2	75.6								
Depth: 445	5.0 ft									
[°]					Radii in					- · -
0	72.1	72.8	74.0	73.4	71.5	69.3	68.2	65.9	63.7	61.7
50	59.9	59.4	55.3	53.7	53.1	53.1	54.7	56.4	59.5	62.9
100	65.0	65.2	64.6	64.4	66.6	67.8	70.6	72.6	74.6	77.8
150	78.3	80.6 81 7	81.7	81.3	81.6	83.8	85.5	84.5 75 7	83.5 75 5	83.3 76.6
200 250	82.3 73.6	81.7 72.0	81.6 70.9	81.6 70.4	79.2 69.7	77.3 70.5	75.9 73.3	75.7 73.4	75.5 72.5	76.6 73.0
300	73.6 72.5	72.0 70.0	70.9 69.5	70.4 69.6	69.7 69.7	70.5 69.5	73.3 71.0	73.4 72.6	72.5	70.4
350	72.3	70.0	09.0	09.0	09.7	09.0	71.0	72.0	12.0	70.4
Depth: 450	).0 ft									
[°]					Radii in	[ft]				
0	50.6	47.2	49.2	50.9	52.0	53.6	54.8	56.6	56.7	55.7
50	54.2	53.4	52.5	52.3	54.5	58.3	59.1	61.3	60.8	59.9
100	59.0	57.7	56.4	55.9	55.7	56.8	58.8	60.2	60.6	60.3
150	61.6	67.7	74.4	76.2	79.4	82.0	83.2	81.5	83.3	83.5
200	80.5	73.9	69.9	68.3	68.2	68.6	68.1	69.0	70.3	70.4
250	71.8	71.0	71.1	64.7	66.2	67.9	67.5	68.5	69.8	70.1
300	68.2	64.4	64.2	61.5	62.0	62.5	62.8	63.6	61.7	60.4
350	59.6	56.6								
Depth: 452 [°]	2.0 ft				Radii in	[ft]				
0	49.6	51.1	52.6	51.2	46.8	44.4	44.4	44.8	45.6	47.9
50	49.1	49.2	48.5	48.6	50.8	51.9	50.4	50.0	50.7	51.7
100	53.2	54.8	58.7	61.2	60.3	59.1	58.4	58.3	58.2	58.3
150	59.4	60.9	61.4	61.2	63.3	68.4	74.9	79.4	82.0	84.1
200	64.3	55.6	56.4	60.3	65.4	67.9	70.3	69.6	68.4	68.0
250	67.0	67.1	67.1	68.5	68.6	66.4	65.5	64.1	62.6	62.4
300	65.5	68.7	69.6	65.0	54.9	49.5	45.2	44.4	46.3	49.1
350	50.7	50.0								



1. Mar 1. 1

Ţ.

° , ° ,

•

-

2 2 2

•

. .

.

12

1<del>4</del> 1

1995 - M

÷

# SWS Sonar Well Services, Inc.

Table of radii

Cavern: E	ugenie #1					7:	3055	8/	30/2007	
Depth: 45	4.0 ft				5					
[°]	40.0	47.5	10.5	10.1	Radii in		40.4	40.0	4 4 <del>-</del>	40.4
0	48.0	47.5	48.5	49.4	48.1	41.9	40.1	40.8	41.7	42.1
50	43.4	44.6	44.8	44.6	45.9	46.6	46.6	49.0	49.7	46.1
100	45.4	46.0	47.9	49.3	59.2	63.0	63.9	61.2	61.1	62.0
150	61.8	68.0	71.0	66.4	63.6	63.9	69.1	73.7	78.3	82.1
200	51.0	44.3	45.1	49.2	56.2	58.0	57.4	56.6	56.2	56.9
250	59.7	64.3	68.4	69.0	67.4	67.0	64.6	63.6	62.1	60.0
300	61.2	63.9	64.0	66.4	54.3	48.3	46.5	44.5	42.8	43.8
350	45.3	46.6								
Depth: 45	6.0 ft				<b>—</b>					
[°]		45.0			Radii in		40 5	40.4	40.0	45.7
0	44.3	45.9	47.4	47.7	46.7	46.6	46.5	46.4	46.3	45.7
50	46.3	47.8	50.1	50.7	49.3	48.6	47.6	46.6	51.1	52.5
100	52.1	51.4	53.9	53.4	54.0	54.8	55.0	57.6	56.0	55.0
150	55.1	56.1	55.8	55.2	56.3	55.5	54.7	55.2	53.1	52.6
200	52.7	53.2	53.6	53.0	52.8	53.1	53.4	54.0	56.8	53.1
250	54.3	53.8	55.0	53.7	59.4	55.3	55.9	56.3	56.2	53.7
300	54.9	54.3	51.7	50.5	50.2	51.6	50.0	46.7	45.9	45.1
350	43.6	44.3								
Depth: 45	8.0 ft									
[°]		10.0			Radii in					
0	46.5	46.2	45.1	43.4	37.9	38.9	36.9	41.4	42.7	40.3
50	45.7	49.8	54.5	50.1	48.1	46.6	47.3	54.7	52.1	48.2
100	48.7	54.3	52.6	49.3	70.9	69.2	68.1	65.6	64.0	62.0
150	60.2	57.8	57.5	56.6	55.1	54.7	55.1	56.9	58.5	59.6
200	60.8	63.2	65.0	65.1	65.1	67.6	69.3	70.4	72.5	75.1
250	74.4	70.9	75.3	76.5	71.3	73.7	73.2	75.3	73.4	72.8
300	73.4	78.9	75.3	72.2	57.0	44.4	31.5	31.1	36.8	37.4
350	40.7	45.1								
Depth: 46	0.0 ft				<b>D</b> 1					
[°]	<b>54 7</b>	54.0	50.0	50.0	Radii in	• •	<b>54</b> 4	50.0	50.0	54.0
0	51.7	51.8	52.9	52.9	52.9	52.4	51.1	50.6	52.0	54.8
50	56.3	54.0	51.4	51.6	53.8	56.1	56.3	56.3	56.9	57.7
100	58.6	59.3	58.8	58.9	59.5	58.5	57.6	59.1	59.5	59.9
150	59.6	59.2	58.7	58.5	58.3	57.5	57.4	57.5	57.4	57.7
200	57.0	56.4	55.8	56.4	58.2	57.8	58.0	59.0	59.7	59.8
250	60.0	60.6	60.8	60.5	59.6	58.6	56.9	55.5	55.5	55.1
300	53.6	52.7	53.0	53.5	53.4	52.4	51.2	51.2	51.1	51.0
350	51.3	51.8								



· \* \* \*

.

Star.

1

.

i

s .

-

# Sonor Well Services SOCON Sonar Well Services, Inc.

Table of radii

Cavern: Eu	genie #1					7:	3055	8/	30/2007	
Depth: 462 [°]	2.0 ft				Radii in	[ft]				
0	29.1	29.7	25.2	26.1	27.5	26.8	17.6	13.4	13.1	21.0
50	26.3	26.4	29.9	27.8	25.6	24.2	49.4	69.6	70.3	71.2
100	70.5	56.8	52.7	49.6	46.9	43.3	40.4	36.9	33.4	31.8
150	35.1	52.7	58.6	55.9	54.5	54.0	54.9	56.5	58.0	59.4
200	33.8	31.5	32.5	33.7	36.0	56.5	66.9	67.8	68.8	67.7
250	67.7	68.3	69.4	69.3	68.2	68.0	66.2	65.8	65.7	66.1
300	65.8	31.4	24.8	24.3	25.7	25.5	25.2	24.1	24.4	24.8
350	26.6	28.7								
Depth: 464	I.0 ft									
[°]					Radii in					
0	13.5	11.5	10.7	10.5	10.3	9.5	8.5	9.0	9.9	10.5
50	12.2	15.4	22.0	25.1	25.1	24.1	23.9	24.3	25.3	25.6
100	26.0	27.5	31.1	32.6	30.9	30.5	30.8	29.3	26.7	27.8
150	30.0	30.6	30.1	30.7	31.3	30.5	30.0	28.1	31.7	58.0
200	7.3	8.0	9.3	9.4	10.3	12.4	16.6	19.8	20.0	19.6
250	19.9	22.1	23.8	23.2	21.7	19.8	18.5	19.1	21.5	23.7
300	22.9	21.3	21.2	22.6	24.0	24.3	24.5	23.6	27.0	54.4
350	16.2	15.1								
Depth: 465	5.0 ft									
[°]	0.0	0.7	0.4	0.5	Radii in		2.2	0.0	2.0	10.0
0	2.6	2.7	2.4	2.5	2.7	2.5	2.3	2.3	2.8	10.3
50	12.2	13.1	20.8	22.0	23.2	22.7	22.4	22.5 23.6	23.6	24.0
100 150	25.7 28.2	26.7 28.4	28.6 28.8	29.3 28.8	31.2 27.7	30.9 27.8	29.7 25.7	23.0	24.8 14.8	25.8 6.0
200	20.2 6.9	20.4 7.0	28.8 7.3	28.8 8.1	8.6	27.8 9.4	10.8	23.2 18.5	14.0	17.9
200 250	17.2	17.7	20.9	21.7	21.4	9.4 19.4	17.8	16.6	16.0	16.0
300	15.5	15.7	18.0	68.3	5.7	4.4	4.0	3.8	3.3	3.0
350	2.8	2.7	10.0	00.0	0.7	т.т	ч. <b>0</b>	0.0	0.0	0.0
Depth: 466	5.0 ft									
[°]					Radii in	i [ft]				
0	63.6	2.6	3.0	59.2	2.6	2.7	17.6	2.6	2.4	10.3
50	2.8	3.5	19.5	2.8	4.5	21.8	5.3	6.2	22.6	2.0
100	2.0	25.3	2.7	3.6	30.8	19.0	21.6	21.3	19.2	17.3
150	16.6	16.1	15.6	15.3	14.8	14.1	58.4	1.7	1.6	61.5
200	3.4	3.4	30.2	2.6	2.8	69.9	2.7	2.3	69.5	2.4
250	2.4	68.4	2.2	2.2	71.3	2.1	2.4	69.5	2.3	2.7
300	70.7	3.3	3.8	68.3	2.4	3.0	61.9	2.6	2.0	57.7
350	2.9	3.4								



# Horizontal slices 1 - 12

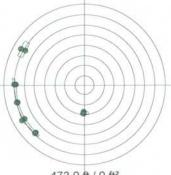
Cavity: Eugenie #1 Report number: 073055 Date: 08/30/2007 450.0 ft / 13044 ft<sup>2</sup> 444.0 ft / 10820 ft2 445.0 ft / 16175 ft2 454.0 ft / 9918 ft2 456.0 ft / 8454 ft2 452.0 ft / 11122 ft2 460.0 ft / 9902 ft2 462.0 ft / 7260 ft2 458.0 ft / 10833 ft<sup>2</sup> 464.0 ft / 1563 ft2 465.0 ft / 1086 ft2 466.0 ft / 168 ft2

The distance between 2 circles equals 10 ft

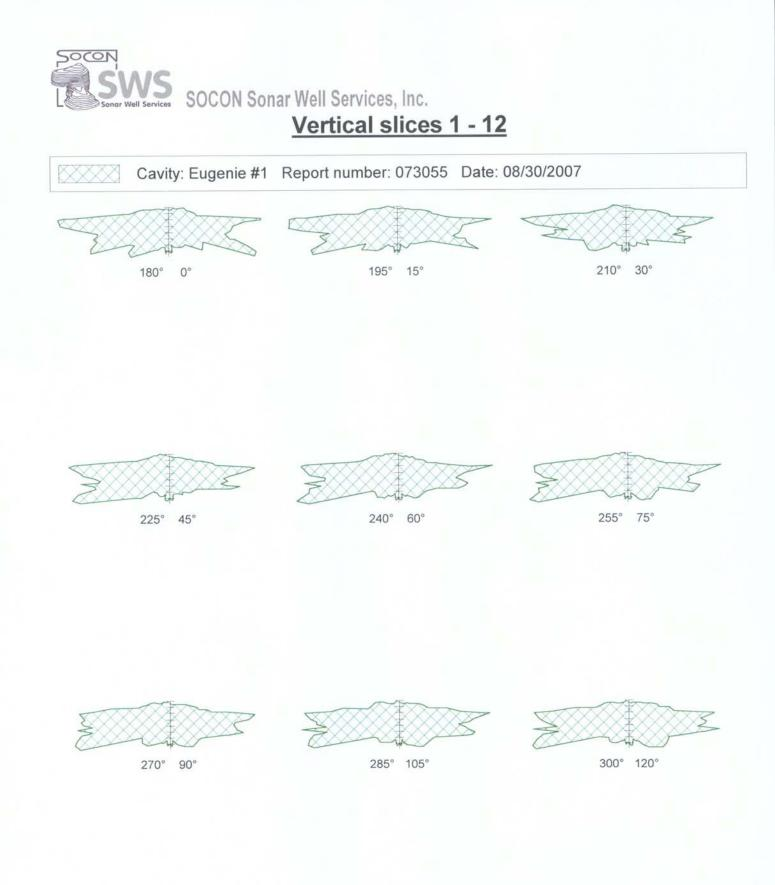


Horizontal slices 13 - 19

Cavity: Eugenie #1 Report number: 073055 Date: 08/30/2007 . 8 469.0 ft / 0 ft2 467.0 ft / 69 ft2 468.0 ft / 32 ft2 472.0 ft / 0 ft<sup>2</sup> 470.0 ft / 0 ft<sup>2</sup> 471.0 ft / 11 ft<sup>2</sup>



473.0 ft / 0 ft2



315° 135° Range from 434 ft to 473 ft, step 5 ft



330° 150°



#### Monitor readings prompt group to re-cap well - Carlsbad Current-Argus

#### Page 1 of 2



POST YOUR COMMENTS: Read 1 comment »

#### Type in your comments below

Name (appears on your post)



# **ECHO - LOG**

I&W Inc.

Eugenie #1

# Carlsbad, New Mexico

1st. Survey

08/30/2007 073055



SOCON Sonar Well Services, Inc. 11133 I-45 South, Ste. E Conroe, Texas 77302 Phone (936) 441-5801 Fax (936) 539-6847 e-mail: soconusa@socon.com



19. A.

12 1 10

Anter

14 A A A

Dates

1. S. 1.

1. 2 m

1. 8 A.

1.20

S. 6. 3. 4

1 Sec. 46

うたいないない

2. 3. A. C. 2.

Sec. Real

and a state

5× 0

1. 1. B.

# SOCON Sonar Well Services, Inc.

Eugenie #1

073055

08/30/2007

**Results of the Cavern Survey** 

By means of Echo-Sounding

In the cavern

Eugenie #1

Date: 08/30/2007

073055

Customer: I&W Inc.

Carlsbad, New Mexico

Responsible for the survey:

Surveyor: Richard Lawrence Leadership: Kevin Wilson Interpreter: Gunte Happe Control: Richard Lawrence



Sec.

4-31 Back

100

S. Sugar

あませい

1. E.S.

, and the

the set of

Ant So , 8

See and

A ARE .

o "Aus

Jeu 5, 1. .

Same is

20 0 450

Te .

1 Star Say

# SOCON Sonar Well Services, Inc.

073055

08/30/2007

## Contents

Summary of results

Eugenie #1

Legend

Enclosures:

Volume (diagrams and lists)

Diameter and radii (diagrams and lists)

Perspective views

Maximum plots (top view)

Horizontal sections

Maximum plot (side view)

Vertical sections

Logs



1.8 1.42

20.2 2 1

A T TW

A . A. 4

n is well of

3. Junt.

20 + 1 + 2 + 5

12 B 4

1.

jan v

\* \*

Sugar Bar

99 14 2

San the same

WS SOCON Sonar Well Services, Inc.

Eugenie #1	073055	08/30/2007
Summary of results		
Well details		
All depths are given as:		MD
Datum level for all depths:		BHF
Shoe of the cemented 7"-casing:	:	442 ft
Reference depth for ECHO-LO	G:	442 ft
Depth correction:		-4 ft
Pressure at the well head:		0 psi

## **Details of survey equipment**

Measuring vehicle used:	L 110
Tools used:	Echo tool BSF 39, BSF 39

## <u>General details</u>

Number of runs:	1
Measured horizontal sections:	12
Measured tilted sections:	42
Lowest survey depth:	466.0 ft

08/30/2007

### Maximum and minimum dimensions with ref. to the measuring axis

073055

#### **Reference direction:**

Eugenie #1

2 at 16

4. Se . . . . . . .

· .......

1.00

1. A

₽° .3

1990 A

1. O.S.

2 - Co. 4

1. S. R. S.

magnetic north

444 ft <--> 473 ft

Determination out of 12 vertical sections derived from horizontally and tilted measured data at 5/15 degree intervals:

Minimum radius: Depth: Direction:	0.0 ft 468.9 ft 0°
Maximum radius:	85.5 ft
Depth:	445.0 ft
Direction:	180°
Highest point of cavern:	434.7 ft
Horizontal distance:	4.2 ft
Direction:	<b>24</b> 0°
Lowest point of cavern:	473.8 ft
Horizontal distance:	71.0 ft
Direction:	300°
Lowest point in the measuring axis:	468.9 ft

Determination out of 37 horizontal sections in the depths between 444 ft and 473 ft at 5 degree intervals:

Maximum radius:	85.9 ft
Depth:	445.0 ft
Direction:	181°
Maximum diameter:	158.1 ft
Depth:	445.0 ft
Direction:	1 - 181°
Volume	
Volume:	47,823 bbls

Depth range:



Eugenie #1

073055

08/30/2007

#### **Interpretation**

Supposing a rectilinear propagation of ultrasonic waves all recorded echo travel times were converted into distances by using the subsequent speeds of sound:

1810.0 m/s (5938.3 ft/s) in brine (measured)

In the case of recording several echoes along one trace of echo signals, the representative echo signal was selected according to the level of amplitude, transmission time, and density of measured points and the shape of the cavern.

#### Horizontal sections

5 A 6 "

12 horizontal sections at following measured depths are included as graphical plots in this report:

444.0 ft	445.0 ft	450.0 ft	452.0 ft	454.0 ft	456.0 ft	458.0 ft
460.0 ft	462.0 ft	464.0 ft	465.0 ft	466.0 ft		

The following 7 sections are constructed:

	467.0 ft	468.0 ft	469.0 ft	470.0 ft	471.0 ft	472.0 ft	473.0 ft
--	----------	----------	----------	----------	----------	----------	----------

#### Tilted sections

42 sections recorded with tilted echo-transducer at following measured depths are presented in the vertical sections:

26 sections of these with upwards-tilted echo-transducer:

Depth / Tilting Angle

444.0/4	444.0/6	455.0 / 8	455.0 / 72	455.0 / 78	455.0 / 84
460.0/3	460.0/6	460.0/8	460.0 / 12	460.0 / 15	460.0 / 18
460.0 / 21	460.0 / 24	460.0 / 27	460.0 / 30	460.0 / 33	460.0 / 39
460.0 / 45	460.0 / 51	460.0 / 57	460.0 / 63	460.0 / 69	460.0 / 75
460.0 / 81	460.0 / 87				

16 sections of these with downwards-tilted echo-transducer:

Depth / Tilting Angle

444.0/2	444.0/4	444.0/6	455.0 / 12	455.0 / 18	455.0 / 24
455.0 / 30	455.0 / 36	455.0 / 42	455.0 / 48	455.0 / 57	455.0 / 63
455.0 / 75	455.0 / 78	455.0 / 81	455.0 / 84		

5



0.2010

SOCON Sonar Well Services, Inc.

Eugenie #1

073055

08/30/2007

#### Vertical sections

The shape of the cavern was determined by interpretation of all horizontally and tilted measured data and is presented by 12 vertical sections in this report.

#### Maximum plots (top view)

The maximum plot presents the largest extension of the cavern in a top view. The first picture shows the areas of all horizontal sections and the area resulting out of the vertical sections (hatched). The resulting total area is shown in the second picture (cross hatching) together with the largest single area.

In both pictures the total centre of gravity of the cavern is shown with its distance and its direction referring to the measuring axis.

The total centre of gravity is derived out of the envelope, which is the connection line of the largest cavern extension in every direction

#### Perspective views

Several perspective drawings are included in this report to give a quick review of detailed relations.

#### Pockets in the cavern wall

Pockets in the cavern wall, which have been identified by the tilted echo-transducer, were transferred from the vertical sections to the respective horizontal sections. The resulting additional areas have been added to the calculated areas.



to Way

SOCON Sonar Well Services, Inc.

Eugenie #1

073055

08/30/2007

### LEGEND

- Measured point recorded with horizontal adjusted ultrasonic transducer
- O Measured point recorded with tilted or vertical orientated ultrasonic transducer
- $\Delta$  Interpolated point derived from the vertical sections
- \_\_\_\_ Connection line between two measured points in order to calculate the volume
- \_\_\_\_ Assumed connection line (in areas which are not sufficiently covered by measured points)
- N Magnetic north determined with compass inside the tool (Magnetic compass in areas without tubing) (Fibre gyro compass in areas with tubing)
- (N) Assumed north direction (for sections in magnetic disturbed surroundings without fibre gyro compass)
- a Longest extension in section (Without considering of hidden leached pockets)
- **b** Longest extension in section perpendicular to a (Without considering of hidden leached pockets)
- a/b Ratio of longest extensions in section which are perpendicular to each other
- (xx m<sup>2</sup>) Area in actual section resulting from hidden leached pockets
- r~ Average radius

□ 021835 29.04 2002 Job number and survey date



Eugenie #1

073055

08/30/2007



Eugenie #1 --> 0° <---



Eugenie #1 --> 60° <---



Eugenie #1 --> 120° <---





073055

08/30/2007



Eugenie #1 --> 180° <---



Eugenie #1 --> 240° <---

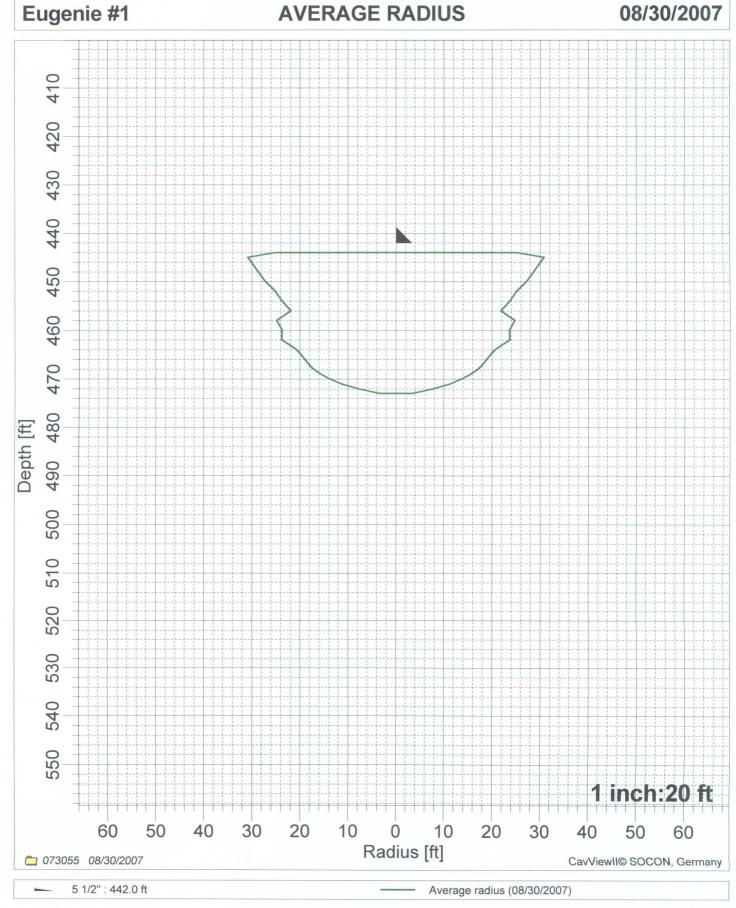


Eugenie #1 --> 300° <---

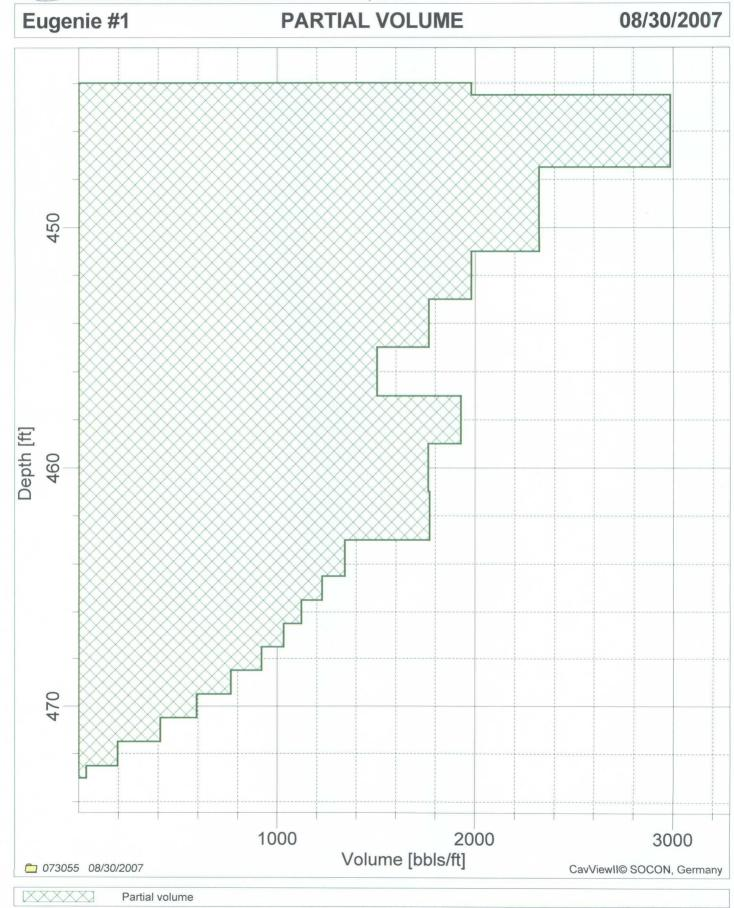


## **AVERAGE RADIUS**

# 08/30/2007









1. 4.3

A. 4. 4. 6.

- 1. je -

18 8 F

1. 20

a and a second

1 2 A

1 2 C

1 V 3

•

, e, - 7

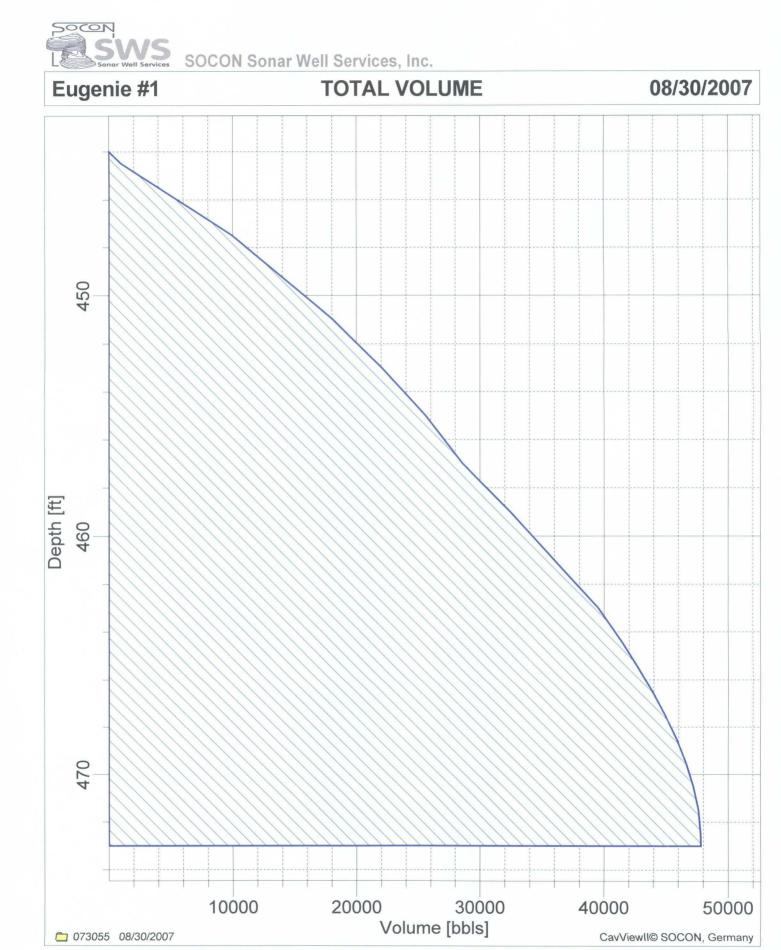
1. Y 3.

\*

# SWS Sonar Well Services SOCON Sonar Well Services, Inc.

### Volume list

Cavern: Euge	nie #1	073055	08/30/2007				
Depth [ft]	Radius [ft]	Area [ft <sup>2</sup> ]	Depth	range [ft]	Volur	Volume [bbls]	
			from	to	partial	total	
444.0	59.5	11126	444.0	444.5	991	991	
445.0	73.1	16767	444.5	447.5	8959	9949	
450.0	64.4	13044	447.5	451.0	8131	18080	
452.0	59.5	11122	451.0	453.0	3962	22042	
454.0	56.2	9918	453.0	455.0	3533	25575	
456.0	51.9	8454	455.0	457.0	3011	28586	
458.0	58.7	10833	457.0	459.0	3859	32445	
460.0	56.1	9902	459.0	461.0	3527	35972	
462.0	56.3	9946	461.0	463.0	3543	39514	
464.0	49.0	7538	463.0	464.5	2014	41528	
465.0	46.8	6891	464.5	465.5	1227	42756	
466.0	44.8	6304	465.5	466.5	1123	43878	
467.0	43.0	5799	466.5	467.5	1033	44911	
468.0	40.6	5178	467.5	468.5	922	45833	
469.0	37.0	4303	468.5	469.5	766	46600	
470.0	32.6	3339	469.5	470.5	595	47195	
471.0	27.1	2313	470.5	471.5	412	47606	
472.0	18.8	1107	471.5	472.5	197	47804	
473.0	8.3	216	472.5	473.0	19	47823	



Total volume = 47822.9 bbls



**A** . .

e, .e. .

10.20

5 **8** 8

1 N 1

1. A. .

2 B. 14

Ú.

1 di 19

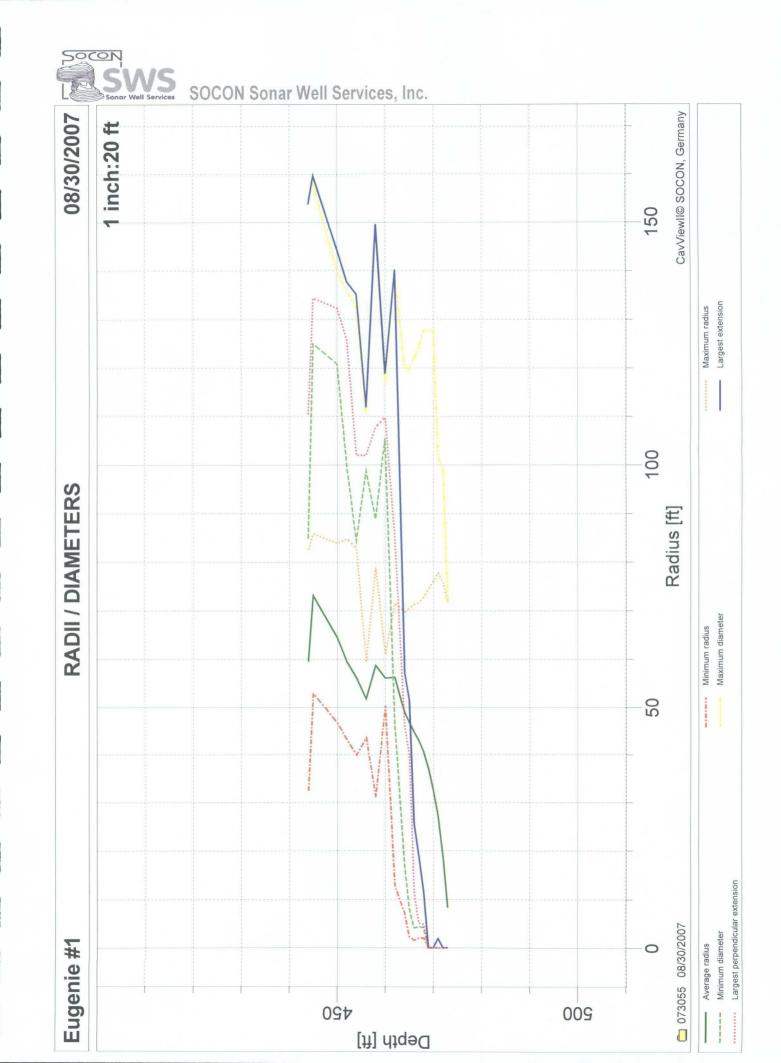
2 . of u.

SOCON Sonar Well Services, Inc.

# Table of volumes (foot by foot)

Job-No.: 073055, Name: Eugenie #1, Date: 08/30/2007									
depth	volume	depth	volume	depth	volume	depth	volume	depth	volume
[ft]	[bbls]	[ft]	[bbls]	[ft]	[bbls]	[ft]	[bbls]	[ft]	[bbls]
								444	0
445	2484	446	5470	447	8456	448	11111	449	13434
450	15757	451	18080	452	20061	453	22042	454	23808
455	25575	456	27081	457	28586	458	30516	459	32445
460	34208	461	35972	462	37743	463	39514	464	40857
465	42142	466	43317	467	44395	468	45372	469	46217
470	46897	471	47400	472	47705	473	47823		

Cavity: Eugenie #1 Report number: 073055 Date: 08/30/2007





1000 × 10

Sec. 2

. .

\*

۰đ

••

4.5

1 - R - - -

4

### SOCON Sonar Well Services, Inc.

#### Table of radii and diameters

Cavern: Euge	nie #1				08/30/2007			
Depth	Radius [MIN]		Radius [MAX]		Diameter [MIN]		[MAX]	
[ft]	[ft]	[°]	[ft]	[°]	[ft]	[°]	[ft]	[°]
444.0	32.5	113	82.6	180	84.9	113 <-> 293	154.6	0 <-> 180
445.0	53.0	72	85.9	181	125.0	76 <-> 256	158.1	1 <-> 181
450.0	46.7	6	83.9	191	120.8	126 <-> 306	139.7	171 <-> 351
452.0	43.2	332	84.9	197	100.0	27 <-> 207	136.1	12 <-> 192
454.0	40.0	31	82.9	196	84.4	26 <-> 206	132.5	16 <-> 196
456.0	43.6	350	59.4	270	98.8	44 <-> 224	110.6	90 <-> 270
458.0	31.1	335	78.9	305	88.9	155 <-> 335	148.1	125 <-> 305
460.0	50.4	33	61.0	263	105.5	33 <-> 213	117.2	83 <-> 263
462.0	12.8	36	71.5	96	46.8	36 <-> 216	139.5	86 <-> 266
464.0	7.2	203	69.7	270	17.5	25 <-> 205	120.1	75 <-> 255
465.0	2.3	34	70.5	270	8.3	14 <-> 194	119.6	0 <-> 180
466.0	1.6	190	71.3	270	4.1	95 <-> 275	121.9	0 <-> 180
467.0	2.0	102	71.7	270	4.3	98 <-> 278	124.2	15 <-> 195
468.0	2.0	100	72.8	240	4.2	98 <-> 278	127.7	15 <-> 195
469.0	0.0	1	74.5	240	0.0	1 <-> 181	127.5	0 <-> 180
470.0	0.0	1	76.1	240	0.0	1 <-> 181	127.8	0 <-> 180
471.0	0.0	1	77.8	240	0.0	1 <-> 181	101.4	120 <-> 300
472.0	0.0	1	75.7	240	0.0	1 <-> 181	99.3	120 <-> 300
473.0	0.0	0	71.7	300	0.0	1 <-> 181	71.7	120 <-> 300



30.00 5

е. Т

1 × 1

,

972 1

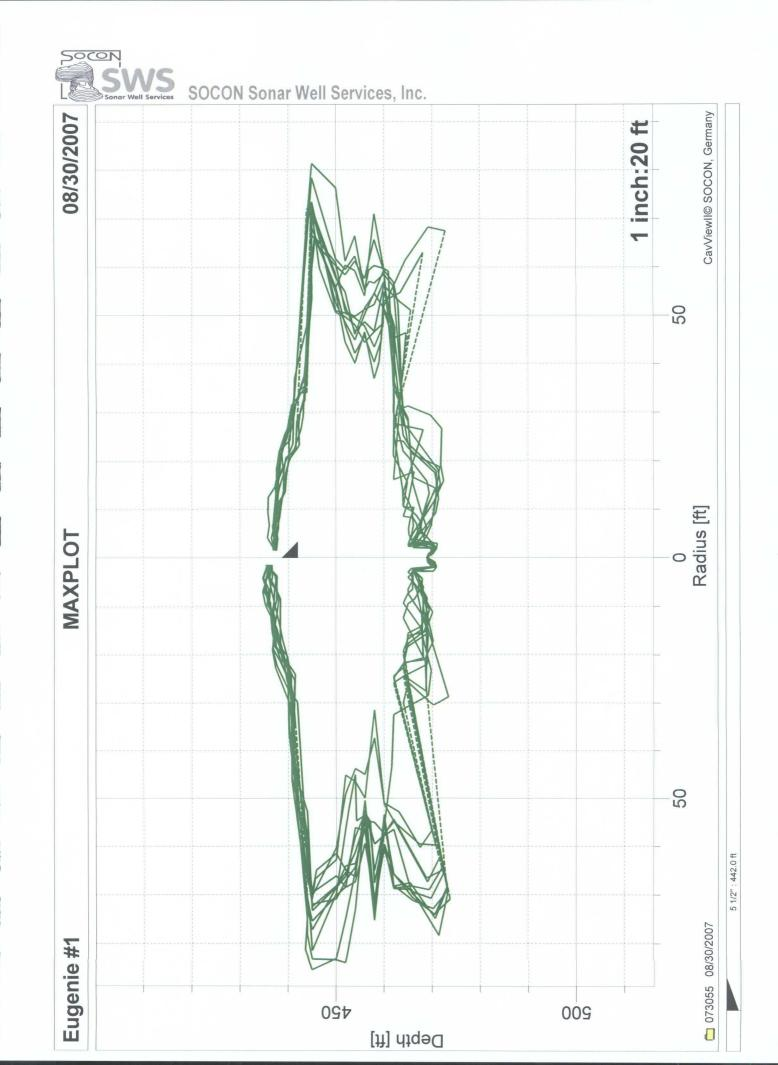
į

1. A 4.

A 2.


Table of radii in N-E-S-W-NE-SE-SW-NW	presentation
---------------------------------------	--------------

Cavern: Eu		073055		08/30/2007					
Depth	<r></r>	N	E	S	W	NE	SE	SW	NW
[ft]	[ft]	[ft]	[ft]	[ft]	[ft]	[ft]	[ft]	[ft]	[ft]
444.0	59.5	72.0	42.7	82.6	60.0	35.7	46.7	73.0	63.3
445.0	73.1	72.1	59.5	85.5	69.7	61.7	72.6	77.3	69.6
450.0	64.4	50.6	60.8	83.2	66.2	55.7	60.2	68.6	61.5
452.0	59.5	49.6	50.7	74.9	68.6	47.9	58.3	67.9	65.0
454.0	56.2	48.0	49.7	69.1	67.4	42.1	61.2	58.0	66.4
456.0	51.9	44.3	51.1	54.7	59.4	45.7	57.6	53.1	50.5
458.0	58.7	46.5	52.1	55.1	71.3	40.3	65.6	67.6	72.2
460.0	56.1	51.7	56.9	57.4	59.6	54.8	59.1	57.8	53.5
462.0	56.3	56.1	70.3	54.9	68.2	48.4	36.9	56.5	68.7
464.0	49.0	60.4	25.3	56.6	69.7	17.2	29.3	63.5	68.4
465.0	46.8	62.1	23.6	57.5	70.5	10.3	23.6	67.0	68.3
466.0	44.8	63.6	22.6	58.4	71.3	10.3	21.3	69.9	68.3
467.0	43.0	65.0	21.7	59.2	71.7	3.2	20.9	70.9	68.5
468.0	40.6	66.4	20.7	59.6	72.1	3.1	20.4	71.8	68.7
469.0 470.0	40.0 37.0 32.6	67.9 68.0	19.7 18.8	59.7 59.7	72.5 72.9	2.9 2.8	19.9 19.5	72.8 73.8	68.9 68.0
471.0	27.1	67.8	0.0	30.1	72.0	0.0	19.0	73.2	66.3
472.0	18.8	67.6	0.0	29.5	70.7	0.0	0.0	70.9	64.6
473.0	8.3	0.0	0.0	28.9	69.5	0.0	0.0	68.6	0.0

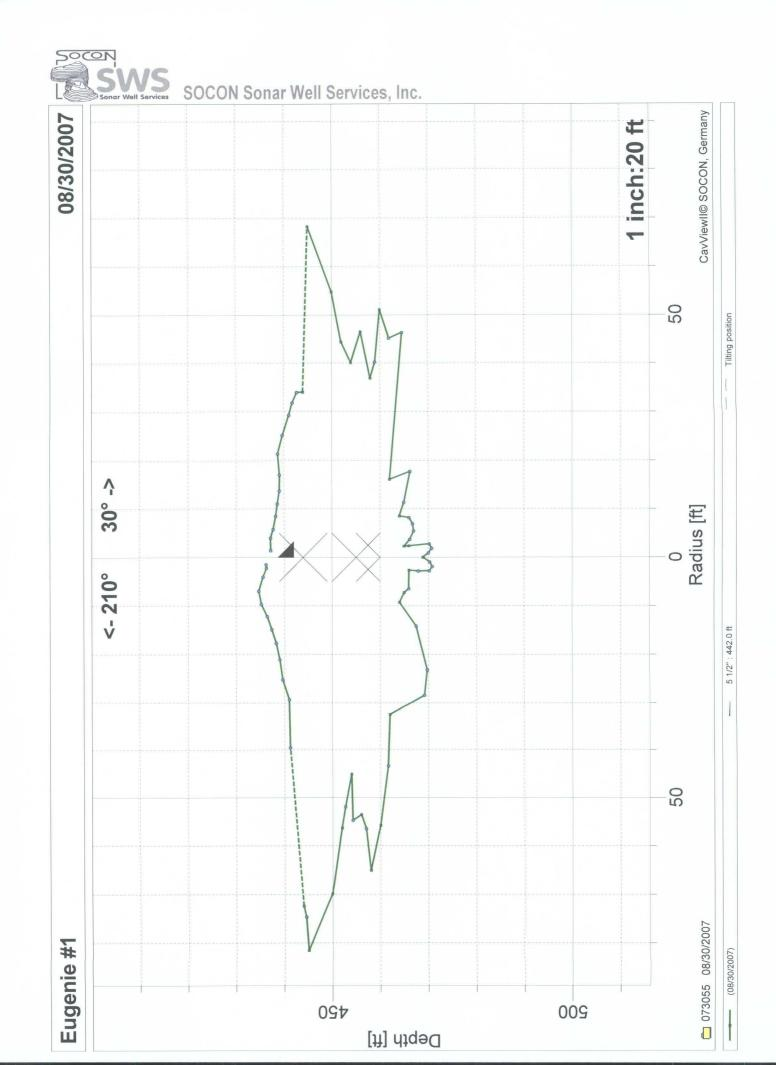


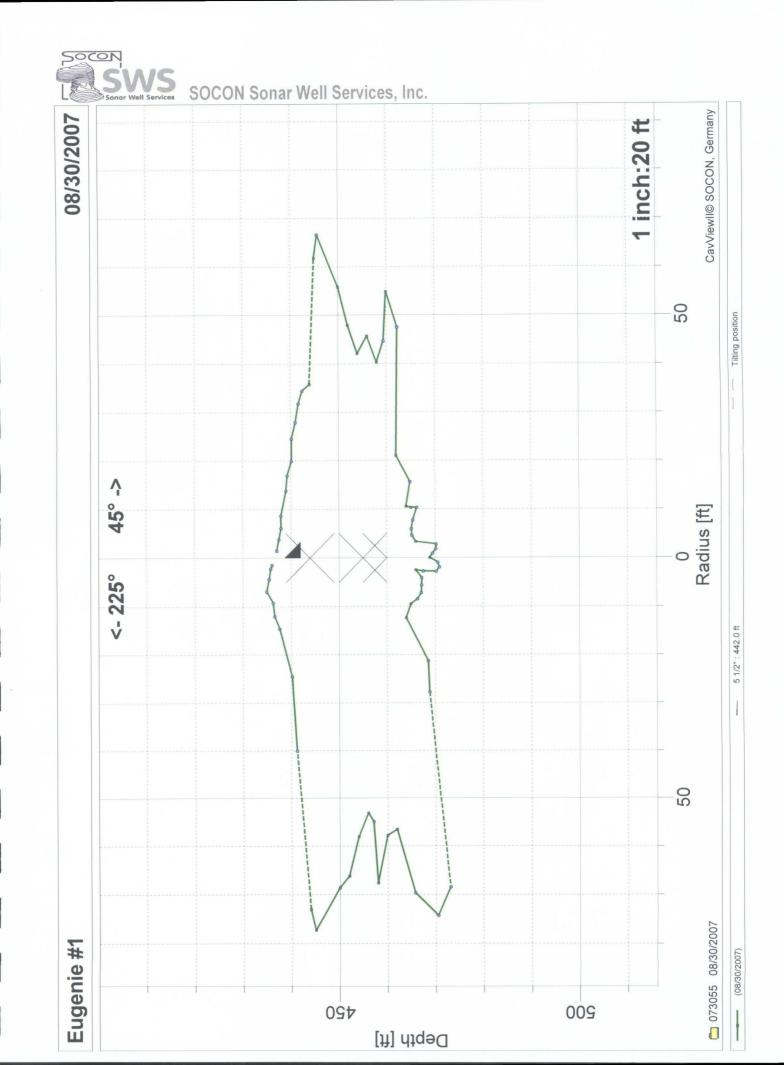


SOCON Sonar Well Services, Inc.



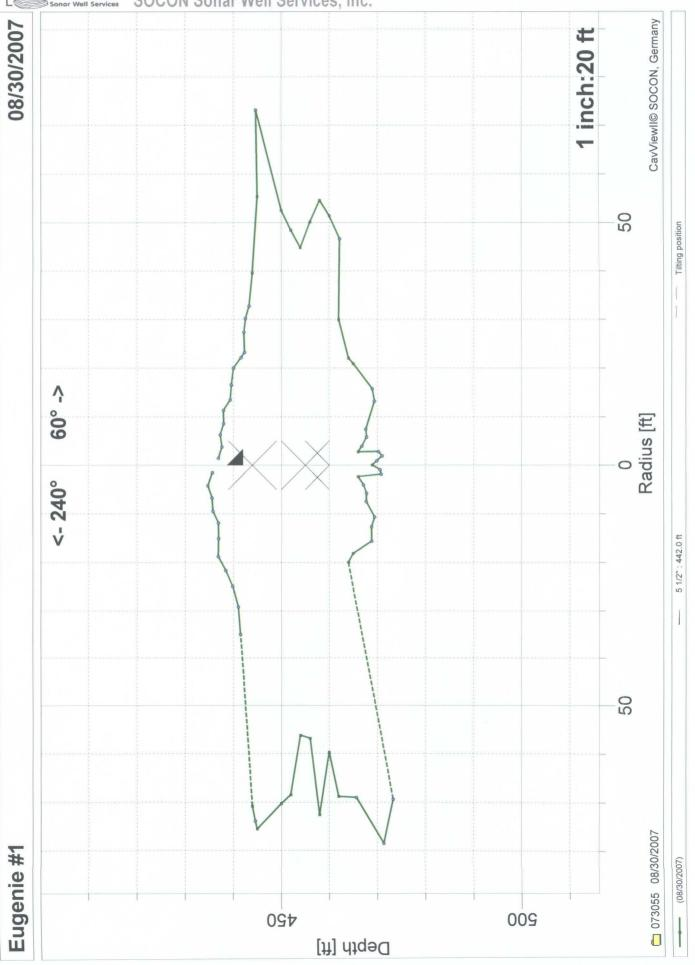


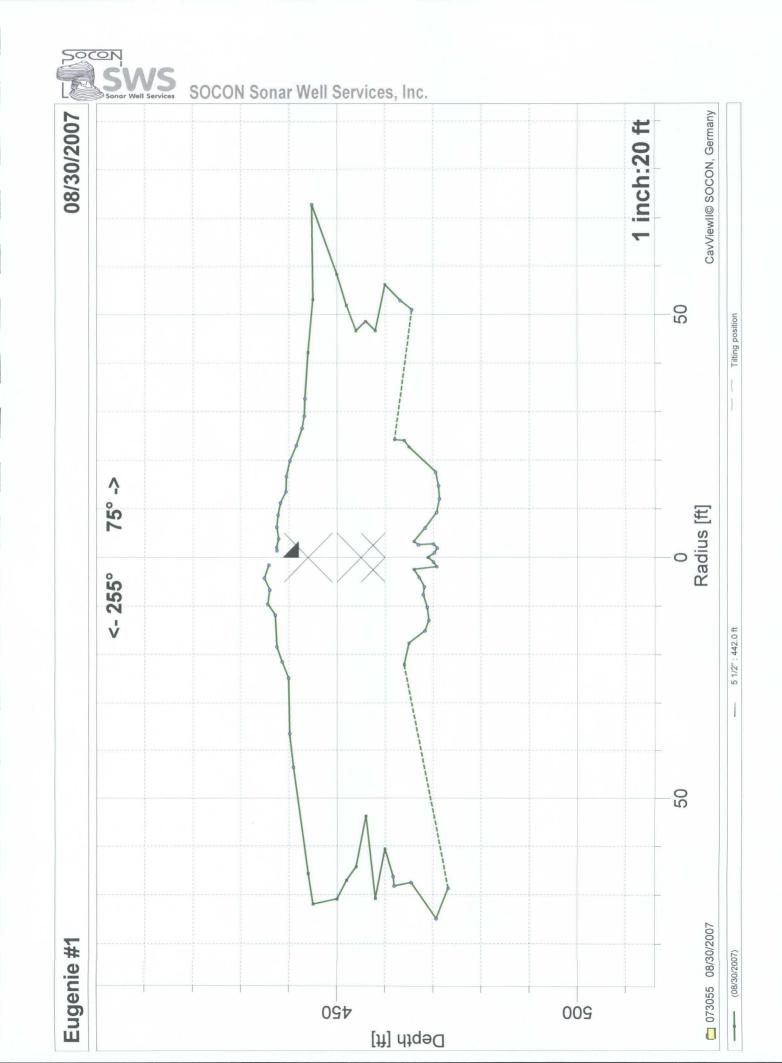





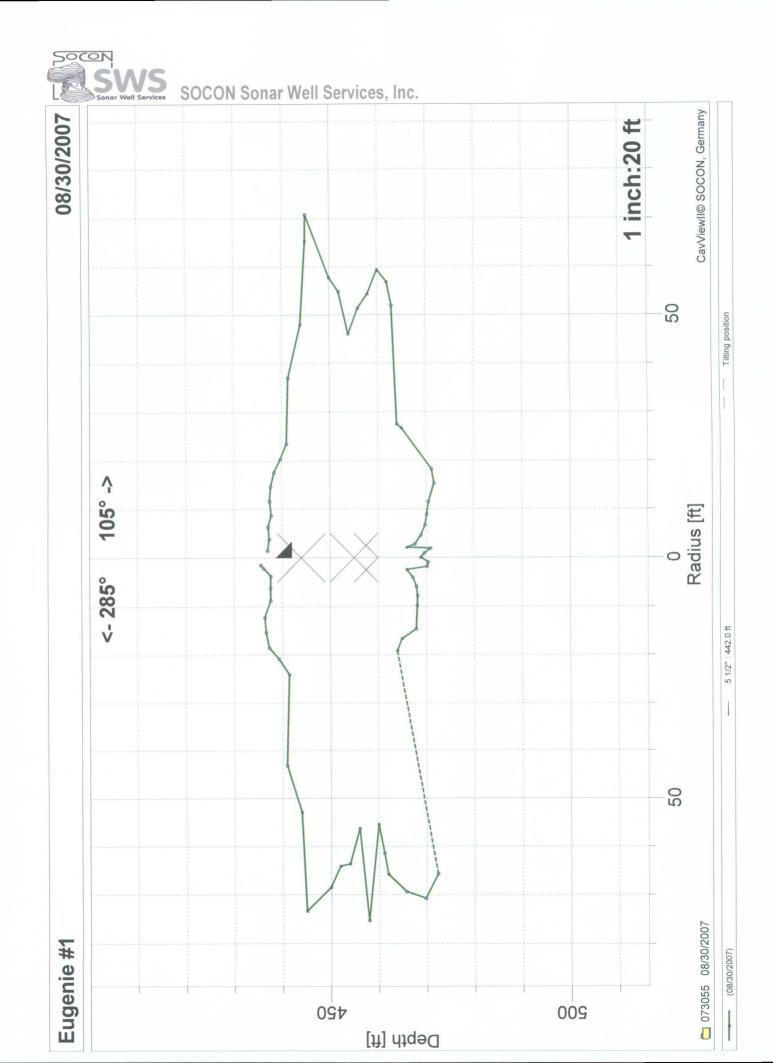



SOCON Sonar Well Services, Inc.



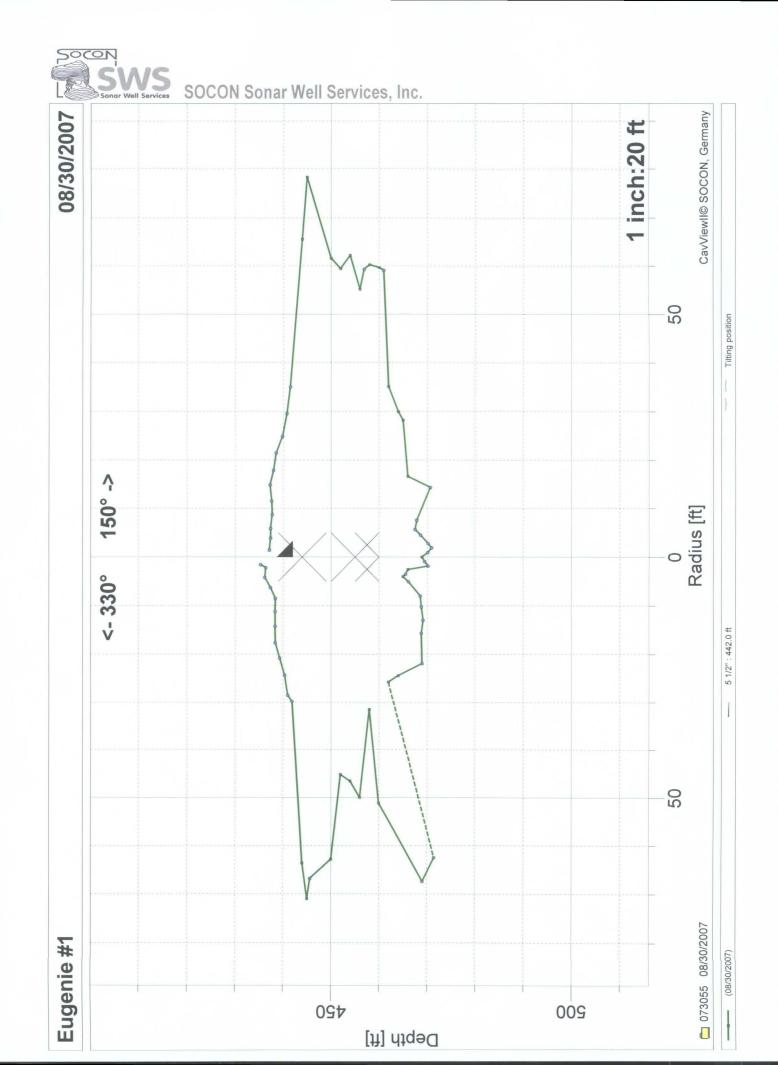


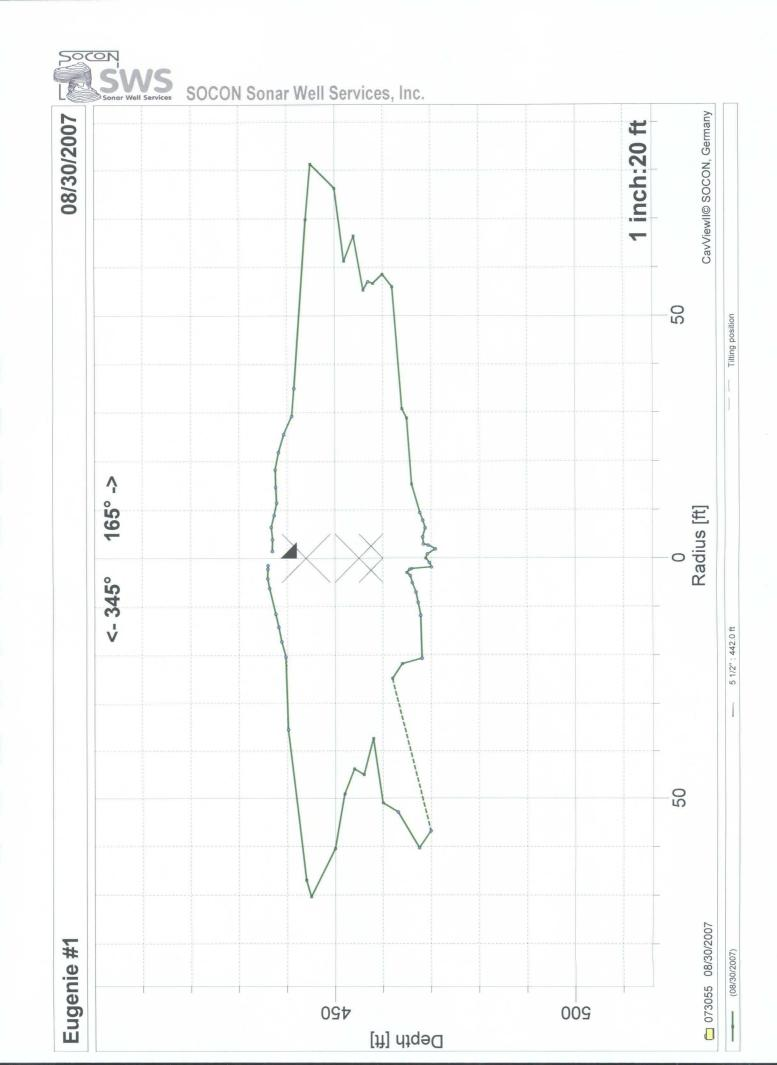














SOCON Sonar Well Services, Inc.

Eugenie #1

073055

08/30/2007

#### HORIZONTAL SECTIONS

Cavern: Eugenie #1

.

н. . . .

.

Report No.: 073055

Utilized speed of sound: 1810.0 m/s (5938.3 ft/s)

Measuring date: 08/30/2007

Scale: 1: 50

Horizontal sections measured at following depths:

444.0 ft 460.0 ft	445.0 ft 462.0 ft	450.0 ft 464.0 ft	452.0 ft 465.0 ft	454.0 ft 466.0 ft	456.0 ft	458.0 ft			
The following 7 sections are constructed:									
467.0 ft	468.0 ft	469.0 ft	470.0 ft	471.0 ft	472.0 ft	473.0 ft			

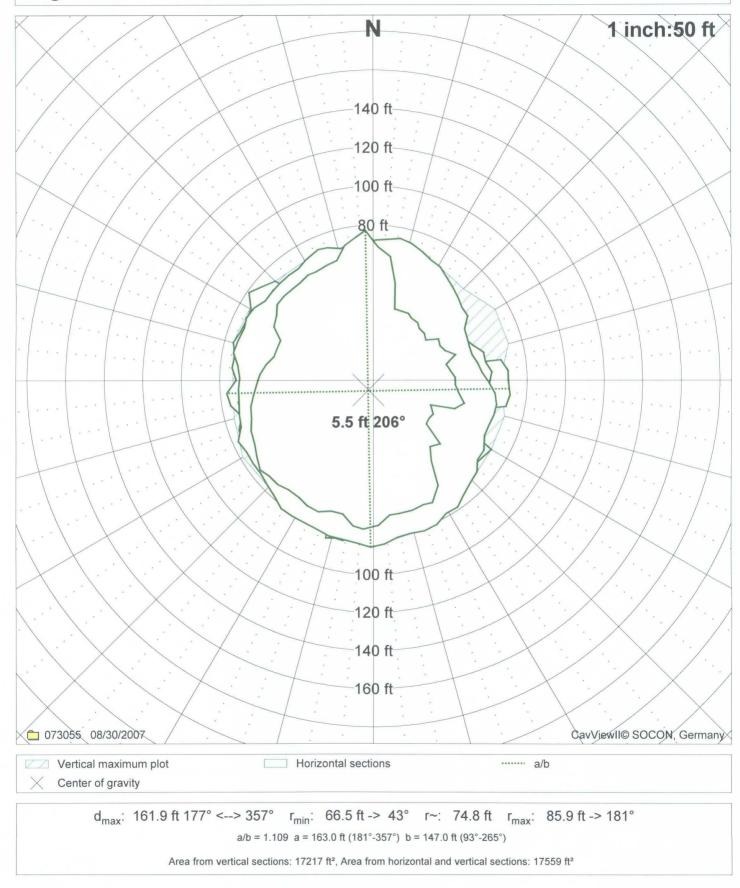
Well Services SOCON Sonar Well Services, Inc.

#### Eugenie #1

DOCON

#### MAXPLOT

#### 08/30/2007



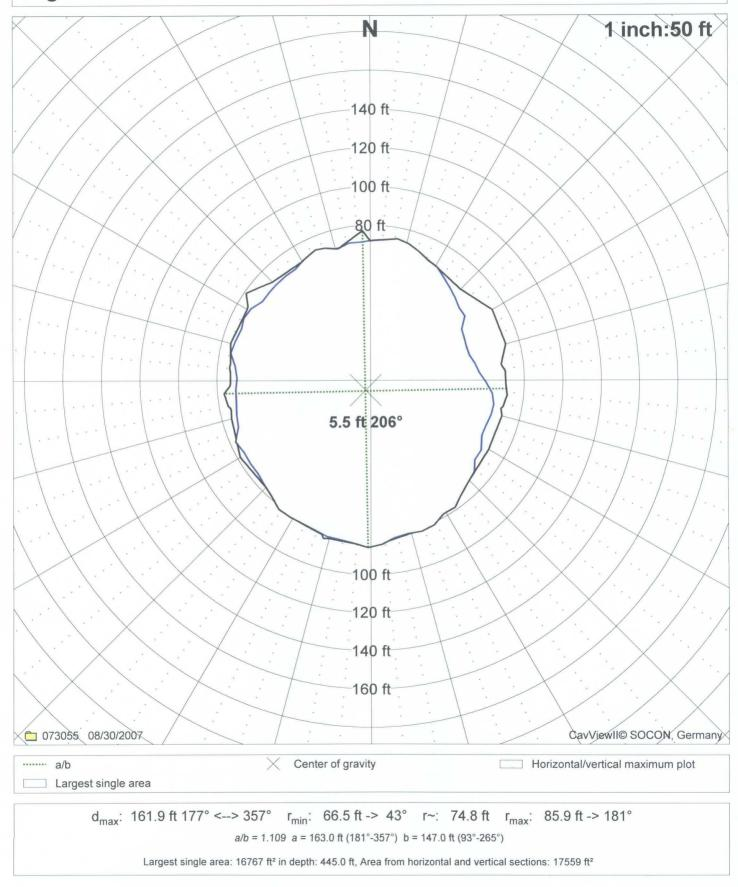
SOCON

Well Services SOCON Sonar Well Services, Inc.

#### Eugenie #1

#### MAXPLOT

#### 08/30/2007





4 - 5 - 1 - 1

а. Н

i

hat y

. .

1.978

- 25

### SWS Sonar Well Services, Inc.

Table of radii

Cavern: Eu	genie #1	73055 8/30/2			30/2007					
Depth: 444	.0 ft				Radii in	. [#1]				
[°]	72.0	66.5	58.3	43.8	38.3	38.6	38.2	37.5	36.6	35.7
0	72.0		39.6					37.5 41.3	30.0 42.7	43.6
50	35.1	36.3		39.5	42.0 25.5	42.2	39.5 27.0			43.0 53.9
100	46.1	47.9	41.0	33.4	35.5	35.1	37.9 75.0	46.7 76 5	46.1 72.5	
150	65.5	69.7	69.3	69.7	69.8 72.0	71.6	75.2	76.5	73.5	70.6
200	71.7	73.2	72.4	71.4	72.0	73.0	73.9	73.2	70.8	69.1
250	67.6	65.8	64.1	61.9	60.0	57.9	55.0	52.9	52.5	54.7
300	59.1	61.2	63.4	63.3	63.0	63.4	63.6	63.6	64.1	66.9
350	72.2	75.6								
Depth: 445	.0 ft									
[°]					Radii in					
0	72.1	72.8	74.0	73.4	71.5	69.3	68.2	65.9	63.7	61.7
50	59.9	59.4	55.3	53.7	53.1	53.1	54.7	56.4	59.5	62.9
100	65.0	65.2	64.6	64.4	66.6	67.8	70.6	72.6	74.6	77.8
150	78.3	80.6	81.7	81.3	81.6	83.8	85.5	84.5	83.5	83.3
200	82.3	81.7	81.6	81.6	79.2	77.3	75.9	75.7	75.5	76.6
250	73.6	72.0	70.9	70.4	69.7	70.5	73.3	73.4	72.5	73.0
300	72.5	70.0	69.5	69.6	69.7	69.5	71.0	72.6	72.5	70.4
350	71.2	71.4								
Depth: 450	0.0 ft									
[°]					Radii in	i [ft]				
0	50.6	47.2	49.2	50.9	52.0	53.6	54.8	56.6	56.7	55.7
50	54.2	53.4	52.5	52.3	54.5	58.3	59.1	61.3	60.8	59.9
100	59.0	57.7	56.4	55.9	55.7	56.8	58.8	60.2	60.6	60.3
150	61.6	67.7	74.4	76.2	79.4	82.0	83.2	81.5	83.3	83.5
200	80.5	73.9	69.9	68.3	68.2	68.6	68.1	69.0	70.3	70.4
250	71.8	71.0	71.1	64.7	66.2	67.9	67.5	68.5	69.8	70.1
300	68.2	64.4	64.2	61.5	62.0	62.5	62.8	63.6	61.7	60.4
350	59.6	56.6								
Depth: 452	.0 ft									
[°]					Radii in	(ft)				
0	49.6	51.1	52.6	51.2	46.8	44.4	44.4	44.8	45.6	47.9
50	49.1	49.2	48.5	48.6	50.8	51.9	50.4	50.0	50.7	51.7
100	53.2	54.8	58.7	61.2	60.3	59.1	58.4	58.3	58.2	58.3
150	59.4	60.9	61.4	61.2	63.3	68.4	74.9	79.4	82.0	84.1
200	64.3	55.6	56.4	60.3	65.4	67.9	70.3	69.6	68.4	68.0
250	67.0	67.1	67.1	68.5	68.6	66.4	65.5	64.1	62.6	62.4
300	65.5	68.7	69.6	65.0	54.9	49.5	45.2	44.4	46.3	49.1
350	50.7	50.0								



1. Han 1. 1.

.

· · · · · ·

Ì

.

5 55<sup>1</sup>

12 . .

and the

# Sonar Well Services SOCON Sonar Well Services, Inc.

Table of radii

Cavern: Eu	Eugenie #1 73055			3055	8/30/2007					
Depth: 454	1.0 ft									
[°]			<i></i>		Radii in		40.4	40.0		40.4
0	48.0	47.5	48.5	49.4	48.1	41.9	40.1	40.8	41.7	42.1
50	43.4	44.6	44.8	44.6	45.9	46.6	46.6	49.0	49.7	46.1
100	45.4	46.0	47.9	49.3	59.2	63.0	63.9	61.2	61.1	62.0
150	61.8	68.0	71.0	66.4	63.6	63.9	69.1	73.7	78.3	82.1
200	51.0	44.3	45.1	49.2	56.2	58.0	57.4	56.6	56.2	56.9
250	59.7	64.3	68.4	69.0	67.4	67.0	64.6	63.6	62.1	60.0
300	61.2	63.9	64.0	66.4	54.3	48.3	46.5	44.5	42.8	43.8
350	45.3	46.6								
Depth: 456	5.0 ft				D III in	<b>[61</b> ]				
[°]	44.2	45.0	47.4	477	Radii in		46.5	AC 4	46.2	45 7
0 50	44.3 46.3	45.9	47.4	47.7 50.7	46.7 49.3	46.6 48.6	46.5 47.6	46.4 46.6	46.3 51.1	45.7 52.5
100	46.3 52.1	47.8	50.1 53.9	50.7 53.4		40.0 54.8	47.0 55.0	40.0 57.6		52.5 55.0
		51.4	55.8	55.4 55.2	54.0 56.3	54.0 55.5	55.0 54.7	57.6 55.2	56.0 53.1	55.0 52.6
150 200	55.1 52.7	56.1 53.2	55.6 53.6	55.2 53.0	56.5 52.8	55.5 53.1	54.7 53.4	55.2 54.0	55.1 56.8	52.6 53.1
200 250	52.7 54.3	53.2 53.8	55.0 55.0	53.0 53.7	52.8 59.4	55.3	55.9	54.0 56.3	56.8 56.2	53.1 53.7
250 300	54.5 54.9	53.8 54.3	55.0 51.7	53.7 50.5	59.4 50.2	55.5 51.6	55.9 50.0	56.5 46.7	56.2 45.9	55.7 45.1
300	54.9 43.6	54.5 44.3	51.7	50.5	<u>30.2</u>	51.0	50.0	40.7	45.9	45.1
550	43.0	44.5								
Depth: 458	3.0 ft				Dedii in	[4]				
[°] 0	46.5	46.2	45.1	43.4	Radii in 37.9	38.9	36.9	41.4	42.7	40.3
50	46.5 45.7	40.2 49.8	45.1 54.5	43.4 50.1	37.9 48.1	36.9 46.6	30.9 47.3	41.4 54.7	42.7 52.1	40.3 48.2
100	45.7	49.8 54.3	54.5 52.6	49.3	40.1 70.9	40.0 69.2	47.3 68.1	65.6	64.0	40.2 62.0
150	60.2	57.8	57.5	49.3 56.6	55.1	54.7	55.1	56.9	58.5	59.6
200	60.2 60.8	63.2	65.0	65.1	65.1	67.6	69.3	70.4	72.5	75.1
250	74.4	70.9	75.3	76.5	71.3	73.7	73.2	75.3	73.4	72.8
300	73.4	78.9	75.3	72.2	57.0	44.4	31.5	31.1	36.8	37.4
350	40.7	45.1	10.0	12.2	07.0		01.0	01.1	00.0	
Depth: 460	) () <del>()</del>									
[°]					Radii in	(ft)				
0	51.7	51.8	52.9	52.9	52.9	52.4	51.1	50.6	52.0	54.8
50	56.3	54.0	51.4	51.6	53.8	56.1	56.3	56.3	56.9	57.7
100	58.6	59.3	58.8	58.9	59.5	58.5	57.6	59.1	59.5	59.9
150	59.6	59.2	58.7	58.5	58.3	57.5	57.4	57.5	57.4	57.7
200	57.0	56.4	55.8	56.4	58.2	57.8	58.0	59.0	59.7	59.8
250	60.0	60.6	60.8	60.5	59.6	58.6	56.9	55.5	55.5	55.1
300	53.6	52.7	53.0	53.5	53.4	52.4	51.2	51.2	51.1	51.0
350	51.3	51.8						- · · · ·		\$ 1.¥



- 7. e

· · · · ·

.

1350

.

. J'a .

1

- - -

-

## Well Services SOCON Sonar Well Services, Inc.

Table of radii

Cavern: Eu	genie #1				73055 8/30/			30/2007		
Depth: 462 [°]	2.0 ft				Radii in	[ft]				
0	29.1	29.7	25.2	26.1	27.5	26.8	17.6	13.4	13.1	21.0
50	26.3	26.4	29.9	27.8	25.6	24.2	49.4	69.6	70.3	71.2
100	70.5	56.8	52.7	49.6	46.9	43.3	40.4	36.9	33.4	31.8
150	35.1	52.7	58.6	55.9	54.5	54.0	54.9	56.5	58.0	59.4
200	33.8	31.5	32.5	33.7	36.0	56.5	66.9	67.8	68.8	67.7
250	67.7	68.3	69.4	69.3	68.2	68.0	66.2	65.8	65.7	66.1
300	65.8	31.4	24.8	24.3	25.7	25.5	25.2	24.1	24.4	24.8
350	26.6	28.7								
Depth: 464	1.0 ft									
[°]					Radii in	(ft]				
0	13.5	11.5	10.7	10.5	10.3	9.5	8.5	9.0	9.9	10.5
50	12.2	15.4	22.0	25.1	25.1	24.1	23.9	24.3	25.3	25.6
100	26.0	27.5	31.1	32.6	30.9	30.5	30.8	29.3	26.7	27.8
150	30.0	30.6	30.1	30.7	31.3	30.5	30.0	28.1	31.7	58.0
200	7.3	8.0	9.3	9.4	10.3	12.4	16.6	19.8	20.0	19.6
250	19.9	22.1	23.8	23.2	21.7	19.8	18.5	19.1	21.5	23.7
300	22.9	21.3	21.2	22.6	24.0	24.3	24.5	23.6	27.0	54.4
350	16.2	15.1								
Depth: 465	5.0 ft									
[°]					Radii in					
0	2.6	2.7	2.4	2.5	2.7	2.5	2.3	2.3	2.8	10.3
50	12.2	13.1	20.8	22.0	23.2	22.7	22.4	22.5	23.6	24.0
100	25.7	26.7	28.6	29.3	31.2	30.9	29.7	23.6	24.8	25.8
150	28.2	28.4	28.8	28.8	27.7	27.8	25.7	23.2	14.8	6.0
200	6.9	7.0	7.3	8.1	8.6	9.4	10.8	18.5	18.2	17.9
250	17.2	17.7	20.9	21.7	21.4	19.4	17.8	16.6	16.0	16.0
300	15.5	15.7	18.0	68.3	5.7	4.4	4.0	3.8	3.3	3.0
350	2.8	2.7								
Depth: 466	5.0 ft					(4)				
[°]	<u> </u>	2.6	2.0	50.2	Radii in	ι [π] 2.7	17.6	26	2.4	10.2
0	63.6	2.6	3.0 10.5	59.2	2.6		17.6	2.6	2.4	10.3
50 100	2.8 2.0	3.5 25.3	19.5 2.7	2.8 3.6	4.5 30.8	21.8 19.0	5.3 21.6	6.2 21.3	22.6 19.2	2.0 17.3
100	2.0 16.6	25.3 16.1	2.7 15.6	3.6 15.3	30.8 14.8	19.0 14.1	21.0 58.4	21.3 1.7	19.2	61.5
200	3.4	3.4	30.2	2.6	2.8	69.9	2.7	2.3	69.5	2.4
200 250	3.4 2.4		2.2	2.0	2.0 71.3	2.1	2.7	69.5	2.3	2.4
300	70.7	3.3	3.8	68.3	2.4	3.0	61.9	2.6	2.0	57.7
350	2.9	3.3 3.4	0.0	00.0	£.7	0.0	01.9	2.0	2.0	51.1
550	2.0	0.7								



Cavity: Eugenie #1 Report number: 073055 Date: 08/30/2007 444.0 ft / 10820 ft<sup>2</sup> 445.0 ft / 16175 ft<sup>2</sup> 450.0 ft / 13044 ft<sup>2</sup> 456.0 ft / 8454 ft<sup>2</sup> 452.0 ft / 11122 ft<sup>2</sup> 454.0 ft / 9918 ft<sup>2</sup> 460.0 ft / 9902 ft2 462.0 ft / 7260 ft2 458.0 ft / 10833 ft<sup>2</sup> 466.0 ft / 168 ft<sup>2</sup>

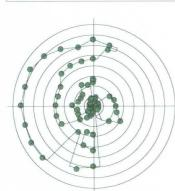
464.0 ft / 1563 ft2

465.0 ft / 1086 ft<sup>2</sup>

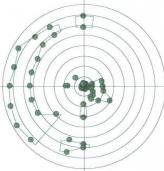


Horizontal slices 13 - 19

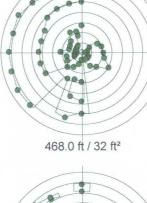
Cavity: Eugenie #1 Report number: 073055 Date: 08/30/2007



467.0 ft / 69 ft<sup>2</sup>

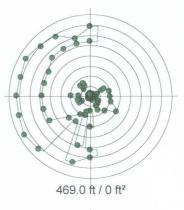


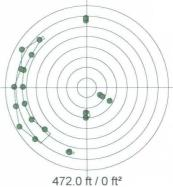
470.0 ft / 0 ft<sup>2</sup>

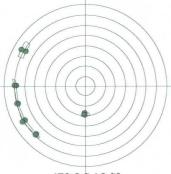




471.0 ft / 11 ft<sup>2</sup>

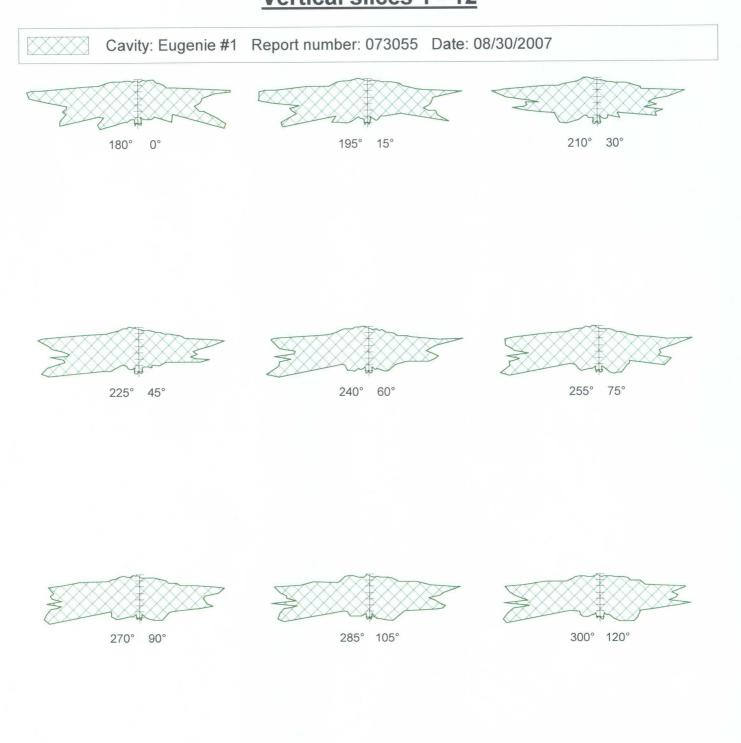






473.0 ft / 0 ft<sup>2</sup>







315° 135° Range from 434 ft to 473 ft, step 5 ft



330° 150°

