ABOVE THIS LINE FOR DIVISION USE ONLY

NEW MEXICO OIL CONSERVATION DIVISION

- Engineering Bureau -

1220 South St. Francis Drive, Santa Fe, NM 87505



ADMINISTRATIVE APPLICATION CHECKLIST

	[EOR-Qua	[WFX-Waterflood Expansion] [PM [SWD-Salt Water Disposal] lified Enhanced Oil Recovery Certif	e Storage] [OLM-Off-Lease Mease MX-Pressure Maintenance Expansio [IPI-Injection Pressure Increase] fication] [PPR-Positive Production	on]
[1]	TYPE OF AI [A]	PPLICATION - Check Those Which Location - Spacing Unit - Simultan		30-615-
	Check [B]	COne Only for [B] or [C] Commingling - Storage - Measure DHC CTB PLC		2008 SEP
	[C]	Injection - Disposal - Pressure Inc. WFX PMX SWI		H PM
	[D]	Other: Specify		3 [7]
[2]	NOTIFICAT [A]	TION REQUIRED TO: - Check The Working, Royalty or Overridi	ose Which Apply, or Does Not Apping Royalty Interest Owners	
	[B]	Offset Operators, Leaseholde	rs or Surface Owner	
	[C]	Application is One Which Re	equires Published Legal Notice	
	[D]	Notification and/or Concurred U.S. Bureau of Land Management - Commiss	nt Approval by BLM or SLO sioner of Public Lands, State Land Office	
	[E]	For all of the above, Proof of	Notification or Publication is Attache	ed, and/or,
	[F]	Waivers are Attached		
[3]		CURATE AND COMPLETE INF ATION INDICATED ABOVE.	ORMATION REQUIRED TO PR	OCESS THE TYPE
	val is accurate a		rmation submitted with this application ledge. I also understand that no action are submitted to the Division.	
	Note	(vidual with managerial and/or supervisory o	capacity.
	S A. EDWARDS or Type Name	Phylles acc	Herande REGULATORY ANALYST Title	9-3-08 Date
			_pedwards@conchoresou e-mail Address	rces.com

COG proposes to drill a NW/4 of NW/4 of N/2, 40 acre spacing
Empire; Glorieta-Yeso, East Oil Well
TD of approximately 5500'

Non-Standard Location:

SHL: 1250' ENII 2 2007

SHL: 1250' FNL & 330' FWL Sec 17, T17S, R29E, Unit D Sec 17, T17S, R29E, Unit E BHL: 1650' FNL & 330' EWL

YESO PENETRATION POINT:

1552' FNL & 331' FWL Sec 17, T17S, R29E, Unit E

This well had to be drilled at a non-standard location due to Archeological Issues.

This well is to be completed in the Empire; Glorieta-Yeso, East (96610) formation. We won't know the exact perfs until we drill & log it, but it will be very similar to the Folk Federal #4 which was completed in October 2007 and is located 2310' FNL & 2110' FWL, Unit F in Sec 17, T17S, R29E.

Folk Federal #4 has Yeso open perfs from: 4300' – 5160' overall, but broken up into 3 separate intervals, with 3 separate fracs:

1st interval: 4960' – 5160' acidized w/ 5000 gals.

frac w/ 69,248 gals gel, & 61,172# 16/30 sand, & 5676# LiteProp

2nd interval: 4510 ' – 4710' acidized w/ 5000 gals.

frac w/ 68,981 gals gel, & 61,488# 16/30 sand, & 5766# LiteProp

3rd interval: 4300 ' – 4440' acidized w/ 5000 gals, frac w/ 68,906 16/30 sand, & 4330# LiteProp

Attachment 1

Plat

Attachment 2

Map & legend of offset wells.

Attachment 3

Updated land plat showing that COG Operating LLC owns offset acreage. The acreage we are encroaching is the NW/4 & The NW/4 of Section 17.

All interests are the same.

COG Operating LLC respectfully requests permission to have this NSL approved.

State of New Mexico

DISTRICT I 1625 N. FRENCH DR., HOBBS, NM 88240

Energy, Minerals and Natural Resources Department

Form C-102

DESTRICT II 180: W. CRAND AVENUE, ARTESIA, NM 88210

OIL CONSERVATION DIVISION Submit to Appropriate District Office 1220 SOUTH ST. FRANCIS DR.

Revised October 12, 2005 State Lease - 4 Copies Fee Lease - 3 Copies

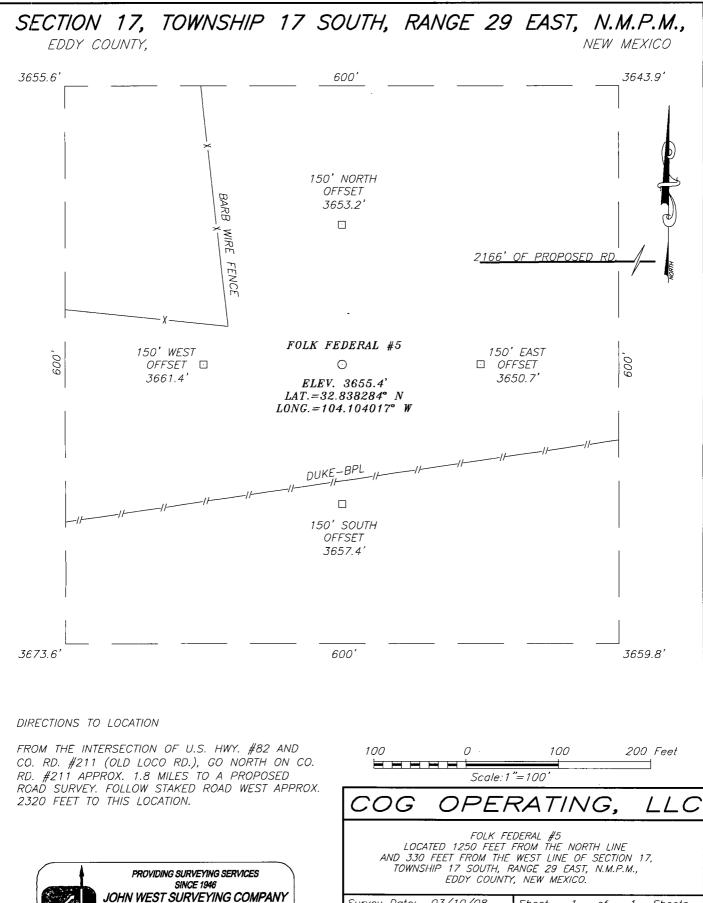
Certificate No. GARY EIDSON

RONALD J. EIDSON

12641

3239

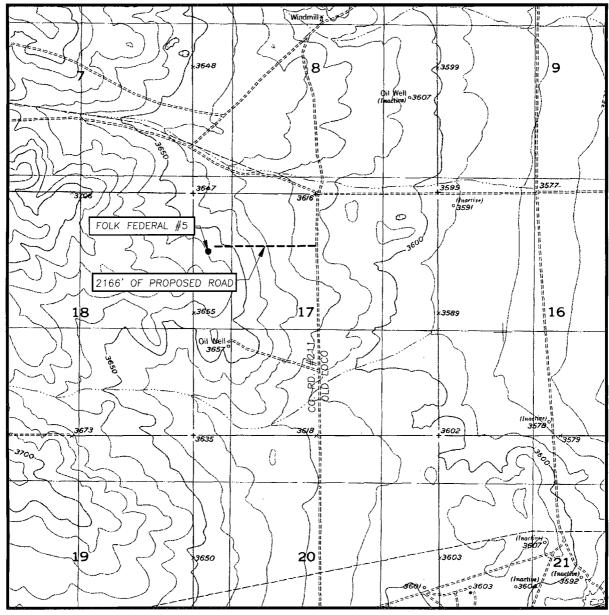
1000 Rio Brazos F	Rd., Aztec, N	M 87410			•	exico 87505		A A	c o copic
DISTRICT IV		7	WELL LO	CATION	AND ACREA	AGE DEDICATI	ON PLAT	OF IERO	ED REPOR'
1220 S. ST. FRANCIS I	Number	NM 87505		Pool Code			Pgol Name	AMEND	ED REFUR
30-015-				96610		гтмот	RE; YESO, EAST		
Property (Code				Property Nan	ne Liu	الكام والمعالم والكام	Well Nu	mber
302495					FOLK FEDE	RAL East	Empire-Clor	1 eta Veso 5	
OGRID No	о.			~~.	Operator Nam	ne		Elevati	
229137				CO(G OPERATIN	G, LLC		365	5′
					Surface Loc	ation			
UL or lot No.	Section	Township	Range	Lot Idn	Feet from the	North/South line	Feet from the	East/West line	County
D	17	17-S	29-E		1250	NORTH	330	WEST	EDDY
			Bottom	Hole Loc	cation If Diffe	erent From Sur	face		
UL or lot No.	Section	Township	Range	Lot Idn	Feet from the	North/South line	Feet from the	East/West line	County
E	17	17-S	29-E		1650	NORTH	330	WEST	EDDY
Dedicated Acres	Joint o	r Infill Co	nsolidation	Code Or	der No.			·	
40									
NO ALLO	WABLE W	ILL BE AS	SSIGNED '	ro this	COMPLETION U	JNTIL ALL INTE	RESTS HAVE BE	EEN CONSOLIDA	ATED
		OR A N	ION-STAN	DARD UN	IT HAS BEEN	APPROVED BY	THE DIVISION		
330 B.H. BOTTOM Y=	DETAIL D. AZ. = 17 D. AZ. = 1	P.	3643.9' 3659.8' ENETRAT	TON SUF Y X LAT. LONG.	ETIC COORDINAT NAD 27 NME RFACE LOCATION =668755.3 N =570432.5 E =32.838284 I .=104.104017	v v	I hereby herein is true my knowledge organization ei or unleased mi including the por has a right location pursus owner of such or to a volunte compulsory poe by the division Signature Phyllis Printed Nam Regulato SURVEYO I hereby shown on this notes of actual under my supetrue and correct	Da A. Edwards e ry Analyst OR CERTIFICAT certify that the well plat was plotted from surveys made by the ry sinon, and that the ct to the best of m G. Eld and and and G. Eld and G. El	ormation e best of t this r interest e land e location t this ith an interest, int or a re entered I location m field ne or a t best or a field ne or a e best or e same is



JOHN WEST SURVEYING COMPAN 412 N. DAL PASO HOBBS, N.M. 88240 (505) 393-3117

Survey Date: 03	3/10/08	She	eet	1 c	of	1	Sheets
W.O. Number: 08.	11.0141 Di	r By:	AR		Re	v 1:	N/A
Date: 3/15/08			08110	0141		Scale	e:1"=100'

LOCATION VERIFICATION MAP



SCALE: 1" = 2000'

RED LAKE SE, N.M.

CONTOUR INTERVAL: RED LAKE SE, N.M. - 10'

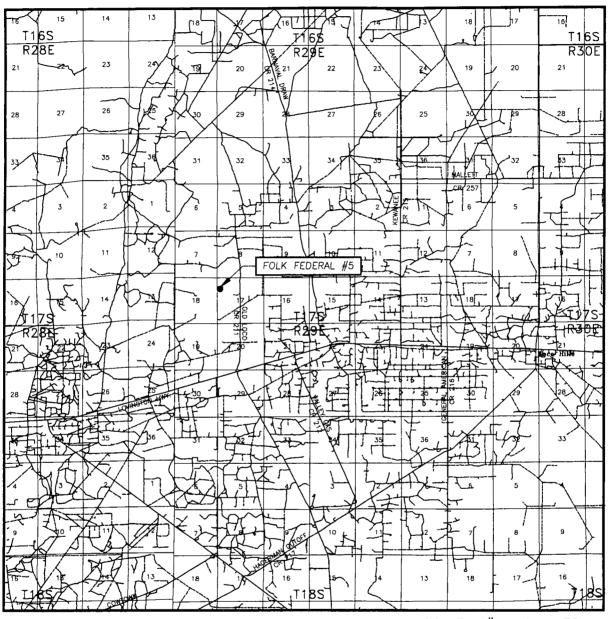
SEC. <u>17</u>	_ TWP. <u>_17</u>	<u>7—S</u> Ri	GE. <u>2</u>	<u>9-E</u>
SURVEY		V.M.P.N	Л.	
COUNTY				
DESCRIPTION				
ELEVATION				
OPERATOR				
LEASE	FOL	K FED	ERAL	
U.S.G.S. To	OPOGRAF	PHIC N	1AP	



PROVIDING SURVEYING SERVICES
SINCE 1946


JOHN WEST SURVEYING COMPANY
412 N. DAL PASO
HOBBS, N.M. 88240
(505) 393-3117

VICINITY MAP



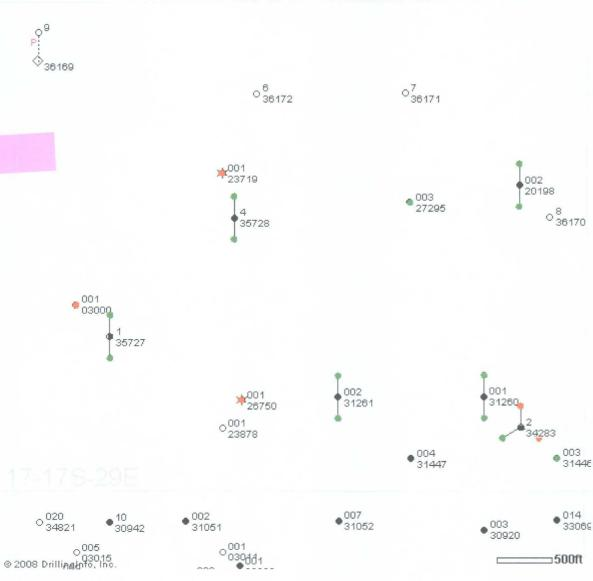
SCALE: 1" = 2 MILES

SEC. <u>17</u> T	WP. <u>17-S</u> RGE. <u>29-E</u>	
SURVEY	N.M.P.M.	
COUNTYEE	DDY STATE NEW MEX	(100
DESCRIPTION	1250' FNL & 330' F	-WL
ELEVATION	3655'	
OPERATOR	COG OPERATING, LLC	;
I FASE	FOLK FEDERAL	





8-17S-29E



Folk Federal #5 Offset Wells

10,915 Act	5,600 Act	5,123 Act	5,600 Act	5,123 Act
АВО	YESO, EAST	YESO, EAST		
S:17, T:17S, May 2006 Sep 2007 EMPIRE R:29E	Oct 2007 Dec 2007 EMPIRE	Nov 2007 Dec 2007 EMPIRE	EMPIRE GLORIETA YESO, EAST	EMPIRE; GLORIETA-YESO, EAST
S:17, T:17S, R:29E	S:17, T:17S, R:29E	S:17, T:17S, R:29E	S:17, T:17S, R:29E	S:17, T:17S, R:29E
2 EDDY	4 EDDY	1 EDDY	4 EDDY	1 EDDY
MUSKEGON 17 FEDERAL COM	FOLK FEDERAL	FOLK FEDERAL	FORK FEDERAL	FOLK FEDERAL
CIMAREX 30-015-34283 ENERGY CO. OF COLORADO	30-015-35728 COG OPERATING	30-015-35727 COG OPERATING	30-015-35728 COG OPERATING	30-015-35727 COG OPERATING

Acongo C.A. Pure Continger Bulliagram	DEMINES Levers Fee 97874 475 Cont 1 0344	1 031717 1 12764 5 03	Wright Grag D sc 555 Te 2711 picksorful s
Poice Guin le 275	7 2500' Fee & 34 - 7	B Larue No. 31 Carve Muncy Larue (Kewanee)	BE MUNCULATED AND AND AND AND AND AND AND AND AND AN
32 31 32 31	T/A (West) Fristman (Jamehum) (Jameh	Mecurdy 21 Sunersy (Ledbet 11:2005 (62500)	conard state with "Et."
(Tates Testival) 2 Corper (States Testival) 2 Corper (Blazer Oil) State 10 3900, State 240.02	Tresher 13, 61 4 3985 7 3 39.67 2	toubling 1 1 2: B Collect) 1 5 C.O. Guif-St Cent 102583	erstone 1 1 384 (138 4
140.05 3139 87 2139.69 139.66 (LB nogges) Frostman UII	PB 18-11662 1 OII Frostman 5 1162	Rodney COFUTOR (Gulf) FOIL ST.	Mack Webboil 317 5
Conce (ed. 1982) 6 1134 1 1 1 1 1 1 1 1 1 1 1 1 1 1 1 1 1	Fore- 52 Staff 1967 251 17 18 18 18 18 18 18 1	Marbob 8 set 10252 1000	751 159 7749 275 Webbuil 1 751 1 103 275 Webbuil 1 751 1 103 275 Webbuil 1 103
((Chase (h)) Devan Yorks ((Chase (h)) Devan Yo	700 Freshman Freshman Operana Strain Shipley (Dublin)	State All St. Gayron	001 011 2 105 7752 7 2 1550 1 105 7752 7 2 1550
Devon ed Com C.S X Free Oil Free Oil Free Oil Free Oil	35 34 SPR Amode 1, 102590 E 4200 (J.B. Adorrson 011731 F 450 SP. Adorrson Market Marke	018131Amcco D303 018186 Webb01 7773 07 1773 07 1773 07 1773 07 07 07 07 07 07 07	108 108
(General Establishment) (General Establishment) (General Establishment) (General Establishment) (General Establishment) (General Establishment) (Green Establishment)	Marbob etti 10 2445 12 Cockburn 1004 11/2 12/4 12 Cockburn 1004 11/2 12/4 12/4 12/4 12/4 12/4 12/4 12/	28-WI 26 27-WI 23 74 2 79-Webb 01 10 2700 55 66 55 66 Webb 01 1	751 Roof pt 112 Eter
Aspen Oil Arco-St Res Arrowhead Oil) Red Oil 967 II Mewbourne To 2364 Sold Oil 967 II M	Gult) Gult Street BeathEpt Barrison General Street Barrison General Street Barrison General Street Barrison General Street General Street	ango no Fed ango in Transition of the state	10 10 10 10 10 10 10 10 10 10 10 10 10 1
PLANE TO THE TOTAL OF THE PRINTED TO	Marken 105000 2770 104000 1050000 105000 1050000 1050000 1050000 1050000 1050000 1050000 1050000 1050000 1050000 1050000 1050000 1050000 1050000 1050000 10500000 10500000 10500000 105000000 105000000 1050000000 10500000000 105000000000 1050000000000	102873 52 Wife of Marbob 50 48 47	Marboo (Crauburd T719) 0 2 6 784 TD 11042 0 2 6 784 TD 11042 85 15 14 9 952 (2) 14 KFFI UNII
ChoseOil) State (Fig. 1997) ChoseOil (Fig. 1	Fig. 2 (1954) 1974 1974 1974 1974 1974 1974 1974 1974	Marbob (Sun) 1 18 65 22 65 3 63 MARB	OB ENER (OP) 20 108 572 954 9 9 9 374 215 760 9 2206 6 9560
Gonnental Newbourne Leafolk Fed. Help St. Le	tham Green take to the total t	AY, Dodd Fed H. Brown, Peri 500 AY, 100dd Fed A3 30 U 5 45 36 36 35 10 00dd Fed A3 30 U 5 45 36 36	34 0 952 A" 963 364 32 T/A 3 028 764 U.S. 33 "Keely" 210 49 768 37.49
Sowest Sowe	255 T0 303 2, State Legislary Recedit (El Paso) 1 25 T0 303 2, State Legislary Recedit	1 Mar 1 36 Martob 43 Marto	311 67 67 67 67 67 67 67 67 67 67 67 67 67
Membourne 7 Empire de Coulom 1 11 11 11 11 11 11 11 11 11 11 11 11	15 15 15 15 15 15 15 15	028731 63 211 7/2 - 24 376 299 80 317 83 317 317 318 318 318 318 318 318 318 318 318 318	85 87 24 91 28 85 87 221 W 84.7 9 230 86 M 315 89 221 W 84.7 9 230 86 M 315 89 235 170
1033 1 1033 1 707 1 1 1 1 1 1 1 1 1 1 1 1 1 1 1 1 1	Chase Property P		7 230 66 m 315
The state of the s	WFS BOO OT OP WITH STATE OF THE PROPERTY BY SEA STATE OF THE PROPERTY BY S	YESOPIS 33 1 2 127 348 128 251 40 240 31 357 1256 251 Meraph 306 9 0 157 157 157 157 157 157 157 157 157 157	736 W1 25 15 15 15 15 15 15 15 15 15 15 15 15 15
Age	TOTAL STATES OF THE PROPERTY O	38 Marbob 12 W P/I 166 307 178 43 887/3 6 288 306 10 10 178 43	183 186 155 L
Vote (2,1441)	Charles Char	28 ARCO A 13 35 P29 WI 207 205 203	180 (81) Gruyon 2 20 (81) (81) Gruyon 2 20 (81) (81) (81) (81) (81) (81) (81) (81)
Only Johnson S 101 1 1 1 1 1 1 1 1 1 1 1 1 1 1 1 1 1	1 1 1 1 1 1 1 1 1 1	Jackson FCa. Eller Jin	Gen Amer, and Gen Am.
etall peake (Gen'l America Johnston) Webbon	WEBB OIL OPER 10 065100 , Yet	ARCO) 38 (ARCO) 38 (A2023 Coshilla Caza Shilla Shill Shi
innstal I a Fed Medical Miles	Soft 5-12 F240 F240 F240 Vates	HR.Co. Street 5	Sand Tanking (Beinorth) Reas IT (New House By 1) Reas IT (New House By 1) Reas IT (New House By 1)
Turnion Sees Helby Graham Roys Cave 33 Randel 4 Graham Roys Cave 33 Randel 4 12579 Green Roys Cave 34 Randel 4 12579 G	106000 TE	Myco Ind. 18555 (NO) 38 Biological Street (Wood) 1867 (NO) 1867 (N	Tr. 23 State a DE B-17/2 124 Farron Q & Bellard. Fee
B 4458 3 10 678 450 (5) Shift (18 10 10 10 10 10 10 10 10 10 10 10 10 10	Arrayhead File 17 etti 9	anerto Partners 6 4 1 1 1 1 1 1 1 1 1 1 1 1 1 1 1 1 1 1	Fr. 16 AMPT Yates Per least the
1 Pringht To The Control of The Cont	Amount Tries Fred Com	5 Tr. 34, 6 sayo 2 1 1 1 1 1 1 1 1 1 1 1 1 1 1 1 1 1 1	551 Tr. 75 Tr. 25 Tr. 27 Tr. 25 Tr. 27
Arrowhedd (50. Roy) 2 (50. Roy) 1 (70.2750) W TO 2750	MI) Harlan Prod Weich Smith (Wo) Tr.	Former of Simples Tr. 29 (OPER)	77240 Tr 26 votes U 5287
BS Oper 23414 Soc Tilles Yares, et al. (UR) Arrowhead 7	TARREST AND ALL OWNERS AND ALL OWNER	vates 1 (Fair Oil et at) Vates 1 (Fair Oil et at) Vates 2 (Fair Oil et at) Vates 5 (Fair Oil et at) Vates 6 (Fair Oil et at) Vates 6 (Fair Oil et at) Vates 7 (Fair Oil et at) Vates 8 (Fair Oil	P. Brinson 3 Yates Pet 1 1 1069904 17 170274 54

Brooks, David K., EMNRD

From:

Phyllis Edwards [PEdwards@conchoresources.com]

Sent:

Monday, October 06, 2008 1:29 PM

To:

Brooks, David K., EMNRD

Subject:

FW: Folk Federal #5 - NSL Application

Attachments: 5.pdf

Dear Mr. Brooks,

Attached is the additional information you requested before the above mentioned NSL application could be processed. Please let me know if you require any additional information.

Thanks for your help !!!

Phyllis Edwards

Regulatory Analyst



COG Operating LLC

Fasken Tower II

550 W. Texas Avenue, Suite 1300

Midland, TX 79701

432-685-4340 P

432-685-4399 F

pedwards@conchoresources.com

From: Kendal Baker

Sent: Thursday, September 11, 2008 11:17 AM

To: Phyllis Edwards

Subject: RE: Folk Federal #5 - NSL Application

Ok after some research it looks like we need to send out two notices, one to Clayton Williams and one to ConocoPhillips. It looks like Clayton Williams may be the operator of the N/2 of Sec. 18, but ConocoPhillips has the leasehold rights for the N/2 of Sec. 18. I asked Stuart and Brent and they suggested to send notice to both companies, their thought was it is better to send it to too many people than not enough. I hope this is of some help and please don't hesitate if you need anything else.

Thanks, Kendal



Kendal L. Baker Land Coordinator 550 W. Texas Ave, Suite 1300

Midland, Texas 79701 Phone: 432-686-3031

Email: Kbaker@conchoresources.com

From: Phyllis Edwards

Sent: Wednesday, September 10, 2008 9:42 AM

To: Kendal Baker Cc: Robyn Odom

Subject: FW: Folk Federal #5 - NSL Application

Kendal,

I sent the attached land plat with a NSL application. Please read the examiner's e-mail below and let me know what I need to submit.

Thanks for your help!!!

Phyllis Edwards

Regulatory Analyst



COG Operating LLC

Fasken Tower II

550 W. Texas Avenue, Suite 1300

Midland, TX 79701

432-685-4340 P

432-685-4399 F

pedwards@conchoresources.com

From: Brooks, David K., EMNRD [mailto:david.brooks@state.nm.us]

Sent: Tuesday, September 09, 2008 3:36 PM

To: Phyllis Edwards

Subject: Folk Federal #5 - NSL Application

Dear Ms. Edwards

It appears that once again we have the question of encroachment towards a diagonal offset.

This well encroaches not only toward the NW/4 NW/4 (Unit D) of Section 17, but also, on the diagonal, toward the adjoining unit to the northwest, presumably Unit A of Section 18, about which we were furnished no title information.

OCD records do not indicate that there are any wells in Unit A of Section 18. Accordingly, there is presumably no division-designated operator.

Please ascertain the working interest ownership of this diagonally adjoining unit, so we can ascertain if there are additional parties who must be noticed.

Sincerely,

David K. Brooks Legal Examiner 505-476-3450

Confidentiality Notice: This e-mail, including all attachments is for the sole use of the intended recipient (s) and may contain confidential and privileged information. Any unauthorized review, use, disclosure or distribution is prohibited unless specifically provided under the New Mexico Inspection of Public Records Act. If you are not the intended recipient, please contact the sender and destroy all copies of this message. -- This email has been scanned by the Sybari - Antigen Email System.

This inbound email has been scanned by the MessageLabs Email Security System.

COG OPERATING LLC 550 W. TEXAS, SUITE 1300 MIDLAND. TX 79701

September 23, 2008

Clayton Williams Energy Six Desta Drive, Suite 3000 Midland, TX 79705

Re:

Request for Unorthodox Well Location

To Whom It May Concern:

This letter will serve as notice under Rule 104.F (3) that COG Operating LLC has requested administrative approval from the Oil Conservation Division in Santa Fe, NM for an unorthodox Empire: YESO, EAST oil well.

Folk Federal #5 **Eddy County, NM**

SHL: 1250' FNL & 330' FWL Sec 17, T17S, R29E, Unit D BHL: 1650' FNL & 330' FWL Sec 17, T17S, R29E, Unit E

Should your company have any objection, it must be filed in writing within twenty (20) days from the date of this notice. The Division Director may allow COG to produce from the unorthodox location after the well is drilled, if no objection has been made within the 20 days after the application has been received.

Sincerely,

COG Operating LLC

Phyllis A. Edwards Regulatory Analyst

432-685-4340

pedwards@conchoresources.com

COG OPERATING LLC 550 W. TEXAS, SUITE 1300 MIDLAND, TX 79701

Sepember 11, 2008

Conoco – Phillips Mid-Continent Business Unit 3300 North A Street, Bldg 6 Midland, TX 79705

Re: Request for Unorthodox Well Location

To Whom It May Concern:

This letter will serve as notice under Rule 104.F (3) that COG Operating LLC has requested administrative approval from the Oil Conservation Division in Santa Fe, NM for an unorthodox Empire: YESO, EAST oil well.

Folk Federal #5 Eddy County, NM

SHL: 1250' FNL & 330' FWL Sec 17, T17S, R29E, Unit D BHL: 1650' FNL & 330' FWL Sec 17, T17S, R29E, Unit E

Should your company have any objection, it must be filed in writing within twenty (20) days from the date of this notice. The Division Director may allow COG to produce from the unorthodox location after the well is drilled, if no objection has been made within the 20 days after the application has been received.

Sincerely,

COG Operating LLC

Thy Clis T. Edward.

Phyllis A. Edwards Regulatory Analyst

432-685-4340

pedwards@conchoresources.com

SENDER: COMPLETE THIS SECTION	and the first the contract of
The o St. Mindson wet the sea of the season of	COMPLETE THIS SECTION ON DELIVERY
 Complete items 1, 2, and 3. Also complete item 4 if Restricted Delivery is desired. Print your name and address on the reverse so that we can return the card to you. Attach this card to the back of the mailpiece, or on the front if space permits. 	A Signature Agent Addressee B. Received by (Printed Name) C. Date of Delivery CATAY C. Date of Delivery CATAY C. Date of Delivery
1. Article Addressed to:	D. Is deliver∮ address different from item 1? ☐ Yes If YES, enter delivery address below: ☐ No
¹ €la yton Williams Energy	12 Service Tree
Six Desta Drive, Suite 3000 Midland, TX 79705	3. Service Type Certified Mail Registered Receipt for Merchandise C.O.D.
	4. Restricted Delivery? (Extra Fee)
2. Article Number (Transfer from service 7005 0390	0000 6041 4919
PS Form 3811, February 2004 Domestic I	Return Receipt 102595-02-M-1540
SENDER: COMPLETE THIS SECTION	COMPLETE THIS SECTION ON DELIVERY
 Complete items 1, 2, and 3. Also complete item 4 if Restricted Delivery is desired. Print your name and address on the reverse so that we can return the card to you. Attach this card to the back of the mailpiece, or on the front if space permits. 	A. Signature X
 item 4 if Restricted Delivery is desired. Print your name and address on the reverse so that we can return the card to you. Attach this card to the back of the mailpiece, or on the front if space permits. 	A. Signature X
item 4 if Restricted Delivery is desired. Print your name and address on the reverse so that we can return the card to you. Attach this card to the back of the mailpiece, or on the front if space permits. 1. Article Addressed to: Conoco — Phillips Mid-Continent Business Unit	A. Signature X
item 4 if Restricted Delivery is desired. Print your name and address on the reverse so that we can return the card to you. Attach this card to the back of the mailpiece, or on the front if space permits. 1. Article Addressed to: Conoco — Phillips	A. Signature X
item 4 if Restricted Delivery is desired. Print your name and address on the reverse so that we can return the card to you. Attach this card to the back of the mailpiece, or on the front if space permits. 1. Article Addressed to: Conoco — Phillips Mid-Continent Business Unit 3300 North A Street, Bldg 6 Midland, TX 79705	A. Signature X
item 4 if Restricted Delivery is desired. Print your name and address on the reverse so that we can return the card to you. Attach this card to the back of the mailpiece, or on the front if space permits. Article Addressed to: Conoco — Phillips Mid-Continent Business Unit 3300 North A Street, Bldg 6	A. Signature X

Brooks, David K., EMNRD

From: Brooks, David K., EMNRD

Sent: Tuesday, September 09, 2008 1:36 PM

To: 'Phyllis Edwards'

Subject: Folk Federal #5 - NSL Application

Dear Ms. Edwards

It appears that once again we have the question of encroachment towards a diagonal offset.

This well encroaches not only toward the NW/4 NW/4 (Unit D) of Section 17, but also, on the diagonal, toward the adjoining unit to the northwest, presumably Unit A of Section 18, about which we were furnished no title information.

OCD records do not indicate that there are any wells in Unit A of Section 18. Accordingly, there is presumably no division-designated operator.

Please ascertain the working interest ownership of this diagonally adjoining unit, so we can ascertain if there are additional parties who must be noticed.

Sincerely,

David K. Brooks Legal Examiner 505-476-3450