SUSPENSE

Brooks

9116/08

NSC


PKVR0826032397

ABOVE THIS LINE FOR DIVISION USE ONLY

## NEW MEXICO OIL CONSERVATION DIVISION

- Engineering Bureau -

1220 South St. Francis Drive, Santa Fe, NM 87505



## ADMINISTRATIVE APPLICATION CHECKLIST THIS CHECKLIST IS MANDATORY FOR ALL ADMINISTRATIVE APPLICATIONS FOR EXCEPTIONS TO DIVISION RULES AND REGULATIONS WHICH REQUIRE PROCESSING AT THE DIVISION LEVEL IN SANTA FE **Application Acronyms:** [NSL-Non-Standard Location] [NSP-Non-Standard Proration Unit] [SD-Simultaneous Dedication] [DHC-Downhole Commingling] [CTB-Lease Commingling] [PLC-Pool/Lease Commingling] [PC-Pool Commingling] [OLS - Off-Lease Storage] [OLM-Off-Lease Measurement] [WFX-Waterflood Expansion] [PMX-Pressure Maintenance Expansion] [SWD-Salt Water Disposal] [IPI-Injection Pressure Increase] [EOR-Qualified Enhanced Oil Recovery Certification] [PPR-Positive Production Response] [1] **TYPE OF APPLICATION -** Check Those Which Apply for [A] Location - Spacing Unit - Simultaneous Dedication ✓ NSL □ NSP □ SD Check One Only for [B] or [C] Commingling - Storage - Measurement ☐ DHC ☐ CTB ☐ PLC ☐ PC ☐ OLS ☐ OLM Injection - Disposal - Pressure Increase - Enhanced Oil Recovery [C] ☐ WFX ☐ PMX ☐ SWD ☐ IPI ☐ EOR ☐ PPR [D] Other: Specify [2] **NOTIFICATION REQUIRED TO:** - Check Those Which Apply, or Does Not Apply Working, Royalty or Overriding Royalty Interest Owners [A] [B] Offset Operators, Leaseholders or Surface Owner [C] Application is One Which Requires Published Legal Notice [D] Notification and/or Concurrent Approval by BLM or SLO U.S. Bureau of Land Management - Commissioner of Public Lands, State Land Office For all of the above, Proof of Notification or Publication is Attached, and/or, [E] [F] Waivers are Attached [3] SUBMIT ACCURATE AND COMPLETE INFORMATION REQUIRED TO PROCESS THE TYPE OF APPLICATION INDICATED ABOVE. [4] **CERTIFICATION:** I hereby certify that the information submitted with this application for administrative approval is accurate and complete to the best of my knowledge. I also understand that no action will be taken on this application until the required information and notifications are submitted to the Division. Note: Statement must be completed by an individual with managerial and/or supervisory capacity. Eddie W Seav Agent Print or Type Name Signature seay04@leaco.net

e-mail Address

# PETROHAWK OPERATING CO STATE A A/C 2 # 97

Petrohawk respectfully requests administrative approval of an unorthodox oil well location for the following well:

State A A/C 2 # 97 1304 FSL 2627 FEL, SW/4 SE/4 of Section 5, T22S, R36E, Unit Letter O Lea County, New Mexico

The proposed well will be an infill producer in the Eunice; Seven Rivers-Queen, South oil pool {Pool Code: 24130}, which is an oil pool spaced on 40 acres. Order number R-3200, dated March 14, 1967, found the wells in the project area were in an advanced state of depletion and should be classified as "stripper" wells and authorized the institution of the State Waterflood Project in the South Eunice Pool in Sections 5,8 and 9 of T22S, R36E. In 1983, NSL-1729-O approved the drilling of 6 non-standard location infill oil wells in Sections 8 and 9 of T22S, R36E. Since the late 1980's, 46 of the 56 wells on the State A A/C 2 lease have either been plugged back to the Jalmat Pool or have been plugged and abandoned. Of the 10 wells remaining in the South Eunice Pool only 2 oil wells remain active in Section 8 T22S, R 36E and 8 wells are TA'd.

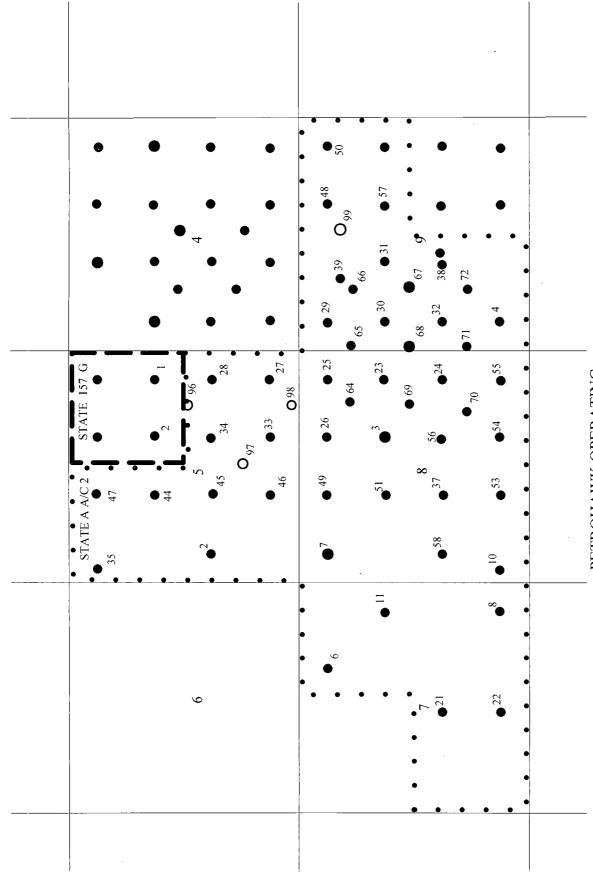
# **Supporting Data**

- 1. Petrohawk Operating Company (Petrohawk) is the operator of the proposed State A A/C 2 # 97. The proposed total depth is 4000' in the lower Queen formation.
- 2. The completion will be in the Eunice; Seven Rivers-Queen, South oil pool and the proposed location will not encroach on any wells. The following adjacent Petrohawk wells in the South Eunice pool, State A A/C 2 # 33, 34, 45 and 46 have been plugged back to the Jalmat Gas Pool.
- 3. The cumulative production in the adjacent wells indicates a tight reservoir that where the wells are not usually capable of draining a 40 acre proration unit.

State A A/C 2 # 33 O-5-T22S-R36E Cum Oil 119554 Bls State A A/C 2 # 34 J-5-T22S-R36E Cum Oil 169781 Bls State A A/C 2 # 45 K-5-T22S-R36E Cum Oil 53104 Bls State A A/C 2 # 46 N-5-T22S-R36E Cum Oil 67945 Bls

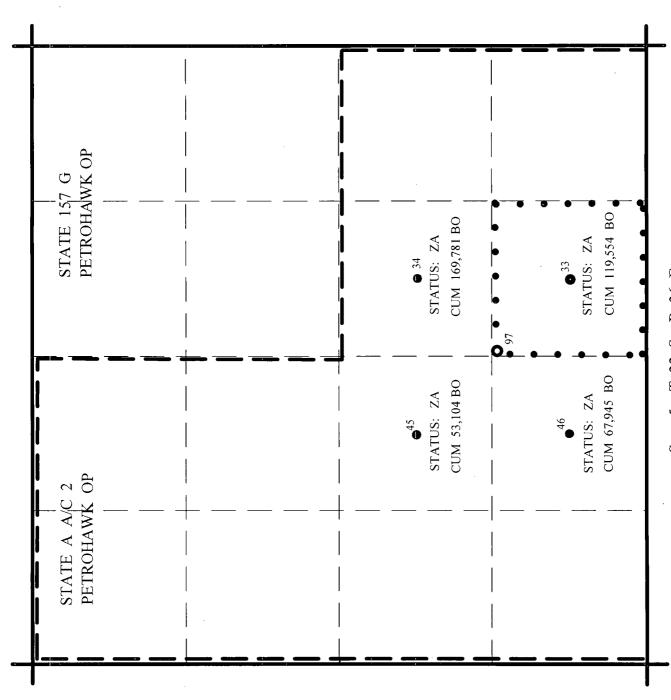
4. The NW/4 and the S/2 of Section 5 is covered by a single state lease which has common royalty and working interest ownership. Petrohawk is the operator and 100% working interest of wells on the State A A/C 2 lease.

5.	Approval of this application will allow for the recovery of oil and gas reserves which would not otherwise be recovered.							



PETROHAWK OPERATING STATE A A/C 2 AND STATE 157 G LEASE T 22 S R 36 E

EUNICE; SEVEN RIVERS-QUEEN, SOUTH



Sec 5 T 22 S R 36 E
PETROHAWK OPERATING COMPANY
EUNICE;SEVEN RIVERS-QUEEN, SOUTH OIL POOL

#### State of New Mexico

DISTRICT I

1304 N. FRENCH DR., HOBBS, NM 88240

Energy, Minerals and Natural Resources Department

Form C-102

Revised October 12, 2005 Submit to Appropriate District Office

State LEAse - 4 Copies Fee LEAse - 3 Copies

#### DISTRICT II 1301 W. GRAND AVENUE, ARTESIA. NM 88210

#### DISTRICT III 1000 Rio Brazos Rd., Aztec, NM 87410

### OIL CONSERVATION DIVISION 1220 SOUTH ST. FRANCIS DR. Santa Fe, New Mexico 87505

DISTRICT IV

1220 S. ST. FRANCIS DR., SANTA FE, NM 87505

WELL LOCATION AND ACREAGE DEDICATION PLAT

□ AMENDED REPORT

30-025 - 39177	24130	EUNICE SEVEN RIVE	Name RS-QUEEN, SOUTH	
Property Code 302433		Property Name TE A A/C 2	Well Number 97	
OGRID No. 194849		Operator Name IAWK OPERATING	Klevation 3586'	

Surface Location

UL or lot No.	Section	Township	Range	Lot Idn	Feet from the	North/South line	Feet from the	East/West line	County
0	5	22-S	36-E		1304	SOUTH	2627	EAST	LEA

Bottom Hole Location If Different From Surface

			,						
UL or lot No.	Section	Township	Range	Lot Idn	Feet from the	North/South line	Feet from the	East/West line	County
			<b>-</b>			·		1	
1			i	1		1	1	i	
			1	İ	1	i		1	1
	T			<u> </u>		J	L	L	L
Dedicated Acres	o Joint o	r Infill   Co	nsolidation	Code   Or	der No.				
		i		1					

NO ALLOWABLE WILL BE ASSIGNED TO THIS COMPLETION UNTIL ALL INTERESTS HAVE BEEN CONSOLIDATED OR A NON-STANDARD UNIT HAS BEEN APPROVED BY THE DIVISION

LOT 4	LOT 3	LOT 2	LOT 1	$\lceil \rceil$
			'	
	1	1		
			1	1
	_		1	
GEODETIC CO				1
NAD 27 SURFACE			,	-
JONIACE	LOCATION		·	
Y=5170				
X=8229	11.7 E	ſ		
LAT.=32.4	1707E* N		1	1
LAT.=32.4 LONG.=103.	17033 N 286926" W			
		1		F
			1	
		1		
			1	
	1	1		1
	1			
		· ·	1	-
	1	1. 10 16		
		0-1/- 1/- 1/20		
		Ł.	+	
	1	1	1	
		1 4	*	1
	1	130	,	
		上		$\vdash$
	Į.	7	1	
		MM		
		<u> </u>		_

### OPERATOR CERTIFICATION

I hereby certify that the information herein is true and complete to the best of my knowledge and belief, and that this organization either owns a working interest or unleased mineral interest in the land including the proposed bottom hole location or has a right to drill this well at this location pursuant to a contract with an owner of such mineral or working interest, or to a voluntary nooling agreement or a or to a voluntary pooling agreement or a compulsory pooling order heretofore entered by the division.

ططرو Printed Name

#### SURVEYOR CERTIFICATION

I hereby certify that the well location shown on this plat was plotted from field notes of actual surveys made by me or under my supervision, and that the same is true and correct to the best of my belief.

JONE 30, 2008, Date Surveyed

Signature & Seal of Professional Surveyor

08.11.1040

DSS

Certificate No. CARY G. RIDSON 12641 RONALD J. EIDSON