
DATE IN SUSPENSE ENGINEER DB. LOGGED IN 8.16.10 TYPE NSL APP NO. 1022847513

ABOVE THIS LINE FOR DIVISION USE ONLY

NEW MEXICO OIL CONSERVATION DIVISION

- Engineering Bureau -

1220 South St. Francis Drive, Santa Fe, NM 87505



Mcotarkey o burnettoil. com

ADMINISTRATIVE APPLICATION CHECKLIST 30 715 24915

THIS CHECKLIST IS MANDATORY FOR ALL ADMINISTRATIVE APPLICATIONS FOR EXCEPTIONS TO DIVISION RULES AND REGULATIONS WHICH REQUIRE PROCESSING AT THE DIVISION LEVEL IN SANTA FE 30-d5-37675 **Application Acronyms:** [NSL-Non-Standard Location] [NSP-Non-Standard Proration Unif] [SD-Simultaneous Dedication] [DHC-Downhole Commingling] [CTB-Lease Commingling] [PLC-Pool/Lease Commingling] [PC-Pool Comming|ing] [OLS - Off-Lease Storage] [OLM-Off-Lease Measurement] [WFX-Waterflood Expansion] [PMX-Pressure Maintenance Expansion] [SWD-Salt Water Disposal] [IPI-Injection Pressure Increase] [EOR-Qualified Enhanced Oil Recovery Certification] [PPR-Positive Production Response] PECENTED OCT [1] **TYPE OF APPLICATION -** Check Those Which Apply for [A] Location - Spacing Unit - Simultaneous Dedication [A] \square NSL \square NSP \square SD Check One Only for [B] or [C] Commingling - Storage - Measurement \square DHC \square CTB \square PLC \square PC \square OLS \square OLM Injection - Disposal - Pressure Increase - Enhanced Oil Recovery [C]☐ WFX ☐ PMX ☐ SWD ☐ IPI ☐ EOR ☐ PPR [D] Other: Specify [2] NOTIFICATION REQUIRED TO: - Check Those Which Apply, or Does Not Apply Working, Royalty or Overriding Royalty Interest Owners [A] [B] Offset Operators, Leaseholders or Surface Owner [C] Application is One Which Requires Published Legal Notice [D]Notification and/or Concurrent Approval by BLM or SLO U.S. Bureau of Land Management - Commissioner of Public Lands, State Land Office [E]For all of the above, Proof of Notification or Publication is Attached, and/or, [F]Waivers are Attached [3] SUBMIT ACCURATE AND COMPLETE INFORMATION REQUIRED TO PROCESS THE TYPE OF APPLICATION INDICATED ABOVE. **CERTIFICATION:** I hereby certify that the information submitted with this application for administrative approval is accurate and complete to the best of my knowledge. I also understand that no action will be taken on this application until the required information and notifications are submitted to the Division. Note: Statement must be completed by an individual with managerial and/or supervisory capacity.



August 12, 2010

New Mexico Oil Conservation Division 1220 South Saint Francis Drive Santa Fe, New Mexico 87504

Attn: Engineering Department

Re: Gissler B #61

Unit K, 1486' FSL, 2300' FWL

SEC.11, T17S, R30E- Eddy County, New Mexico

Gentlemen:

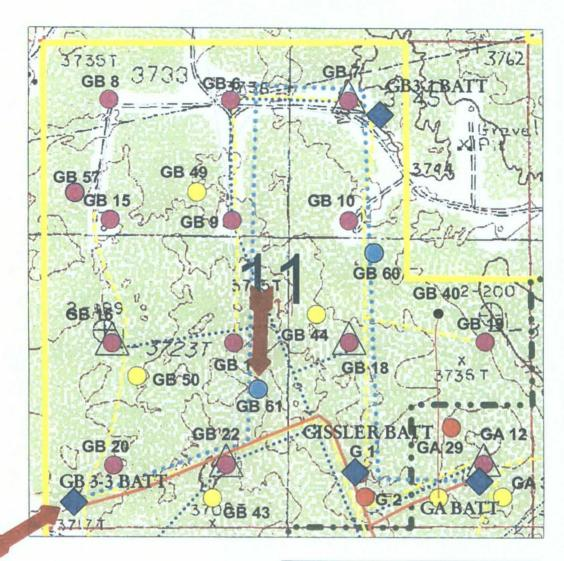
Burnett Oil Co., Inc. respectfully request an exception without notice and hearing to NMOCD Rule 104 for the Gissler B #61 new drill (Loco Hills Glorieta Yeso) well. Our original spot of 1650' from the South line for a standard location was moved by order of the Bureau Of Land Management at the time of staking. The attached plat shows we are the Operator of Record for all the wells on all sides of this well site. All of the interest ownership for this entire lease is exactly the same. AFE approval letter from the working interest owners are included for your easy reference.

Please contact the undersigned if you should need any more information or have any question.

Yours truly,

Mary Carter Starkey

Regulatory Coordinator



Well Names

GA = Gissler A

GB = Gissler B

SA = Stevens A

SB = Stevens B

GJSA = Grayburg Jackson San Andres

JA = Jackson A

JB = Jackson B

Burnett Oil Co., Inc.

Gissler B61 Proposed Well Location (Map Reflects Burnett Operated Wells Only) Eddy County, New Mexico

Author: C Kecton, Eng Tech		Date: December 10, 2009
	Scale: 1" = 1,000"	

GISSLER B #61 SURFACE EXHIBIT B

Gissler B61

T17S, R30E, Sect 11, Unit J, NM2748 1486' FSL, 2300' FWL, GB 3-3 Battery Lat/Long: 32.845711, -103.943182 DISTRICT I 1625 N. French Dr., Hobbs, NM 88240 DISTRICT II

State of New Mexico Energy, Minerals and Natural Resources Department

Form C-102 Revised October 15, 2009

Submit one copy to appropriate District Office

1301 W. Grand Avenue, Artesia, NM 88210 DISTRICT III 1000 Rio Brazos Rd., Aztec, NM 87410

OIL CONSERVATION DIVISION

WELL LOCATION AND ACREAGE DEDICATION PLAT

1220 South St. Francis Dr.


DISTRICT IV 1220 S. St. Francis Dr., Santa Fe, NM 87505

3767

Santa Fe, New Mexico 87505

□ AMENDED REPORT

30-015- 249				Pool Code 96718		LOCO HILLS GLORIETA YESO				
Property 0 0023	Sode 889		Property Name GISSLER "B"					Well Number 61		
ogrid N. 308	80		Operator Name BURNETT OIL COMPANY, INC.				Elevation 3717'			
Surface Location										
UL or lot No.	Section	Township	Range	Lot Idn	Feet from the	North/South line	Feet from the	East/West line	County	
K	11	17 S	30 E		1486	SOUTH	2300	WEST	EDDY	
Bottom Hole Location If Different From Surface										
UL or lot No.	Section	Township	Range	Lot Idn	Feet from the	North/South line	Feet from the	East/West line	County	
Dedicated Acres Joint or Infill Consolidation Code Order No.										
NO ALLO	WARLE V	VILL BE AS	SIGNED	TO THIS	COMPLETION I	UNTIL ALL INTER	RESTS HAVE BI	EEN CONSOLIDA	TED	





February 4, 2010

RECEIVED

FEB 22 2010

Yates Petroleum Corporation 105 South Fourth Street Artesia, New Mexico 88210 Attn: Land Department.

Re: Gissler B #61 Federal Lease NMNM2748
Unit G, 1486' FSL, 2300' FWL C=004
SEC. 11, T17S, R30E- Eddy County, New Mexico

Gentlemen:

We propose to drill and complete this referenced new well to test the Loco Hills Glorieta Yeso formation. The location was to be a standard forty (40) acre tract in this section. We plan to pipe this production through a separate flow line into the existing on-lease Pool commingled Gissler B#3-3 Tank Battery in Section 11 on this federal lease. All production in this battery is allocated based on periodic individual well test.

We request your approval on behalf of Yates Drilling, Abo Petroleum, Myco Industries and Yates Petroleum to complete this work. Please signify your approval for all this work by signing a copy of this letter and the enclosed AFE #2068 and returning them as soon as possible. A copy of the unapproved APD is enclosed for you file.

Please contact our Mr. Mark Jacoby or the undersigned if you need additional information.

Yours truly,

James H. Arline

Materials Coordinator

mes of arkine

Yates Petroleum Corporation

18.055600%

Yates Drilling Company

3.094200%

Abo Petroleum Corporation

3.094300%

Myconndustries Inc.

3.094300%

By: Carolyn Bulovas Yates

Title: Reservoir Engineering Manager

ENGINEERING MANAGER

Date: 2-18-2010