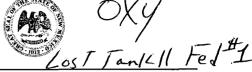
DATE IN 8,25,10	SUSPENSE	ENGINEER DB.	LOGGED IN 8,25./U	TYPENSL	APP NO. 10237491	6

ABOVE THIS LINE FOR DIVISION USE ONLY

## \* RECEIVED OCDNEW MEXICO OIL CONSERVATION DIVISION - Engineering Bureau 2010 AUG 25 D 12: 59 1220 South St. Francis Drive, Santa Fe, NM 87505



NU AUG 25	P 12: 5	——————————————————————————————————————	Tita Fe, NM 67505	Los	I TanKII Fe
		ADMINISTRATIVE APP	LICATION CH	ECKLIST	30-015-3796
Applicatio	n Acronym: SL-Non-Stai [DHC-Dowi [PC-Po	ndard Location] [NSP-Non-Standard nhole Commingling]	T THE DIVISION LEVEL IN SAN Proration Unit] [SD-S Commingling] [PLC-P Storage] [OLM-Off-L IX-Pressure Maintenand IPI-Injection Pressure I	ITA FE imultaneous De Pool/Lease Comi Lease Measurer ce Expansion] ncrease]	edication 630. mingling] ment]
[1] <b>TY</b>	(PE OF AP [A]	PLICATION - Check Those Which Location - Spacing Unit - Simultan NSL NSP SD			
	Check [B]	One Only for [B] or [C]  Commingling - Storage - Measuren  DHC CTB PLC		OLM	
	[C]	Injection - Disposal - Pressure Incre WFX PMX SWD			
	[D]	Other: Specify			
[2] <b>N</b> C	OTIFICAT [A]	ION REQUIRED TO: - Check Those Working, Royalty or Overriding			
	[B]	Offset Operators, Leaseholder	s or Surface Owner		
	[C]	Application is One Which Rec	quires Published Legal N	Votice	
	[D]	Notification and/or Concurren	t Approval by BLM or Soner of Public Lands, State Land Offi	SLO	
	[E]	For all of the above, Proof of I	Notification or Publication	on is Attached, a	and/or,
	[F]	☐ Waivers are Attached			
		CURATE AND COMPLETE INFO	DRMATION REQUIR	RED TO PROC	ESS THE TYPE
approval is	accurate a	<b>FION:</b> I hereby certify that the information and complete to the best of my knowled quired information and notifications are	edge. I also understand	that no action w	
	Note:	Statement must be completed by an indivi	dual with managerial and/or	<del>-supervisory cap</del> ac	zity
Dosid S Print or Typ	Hew art e Name	Signature ,	Sv. Ras Title	. August Stewarte	= <u>Elzzlio</u> Date
			e-mail Addr	rèss	

Oxy usu Inc. Lost Tank II Fed #1



## OXY USA Inc.

PO Box 50250 Midland, TX 79710-0250

August 23, 2010

New Mexico Oil Conservation Division 1220 South St. Francis Dr. Santa Fe, NM 87505

Attention: Richard Ezeanyim

Re: Application for Administrative Approval of Non-Standard Location -

Lost Tank Delaware, West Lost Tank 11 Federal #1

Surface/Penetration Point - 350 FSL 250 FEL Ut P - Sec 3 T22S R31E

Bottom Hole - 927 FNL 866 FWL Ut D - Sec 11 T22S R31E

Eddy County, New Mexico

Dear Mr. Ezeanyim:

OXY USA Inc. respectfully requests administrative approval under Rule 104 (F) of this application for the subject non-standard well location on the Lost Tank 11 Federal #1. The #1 well is proposed in the Delaware with a TVD of 8250'. The kickoff point for the well is at approximately 4200' and the top of the Delaware formation is expected at 4035', which is above the kickoff point. The wellbore will not be orthodox at either the top of the Delaware or when it penetrates the Delaware Brushy Canyon reservoir. The non-standard location is necessary for reasons of potash surface restrictions and topography, as required by the BLM.

The #1 encroaches on the 40-acre spacing units of M-Sec 2, P-Sec 3, A-Sec 10 of T23S R31E. All of the interest owners have joined in the drilling of the #1 and waivers have been attached from affected parties.

To support this request, the following information has been submitted for your review:

- 1. Application for Permit to Drill.
- 2. NMOCD C-102 Plat for the proposed well with offsetting well and affected spacing units.
- 3. List of affected offset parties that adjoin the non-standard well and the spacing unit being encroached upon, along with a copy of the certified returned receipts and signed waivers. Copies of the signed certified receipts will be furnished upon request.
- 4. Proposed Directional Survey

If you need any additional information, please call me at 432-685-5717.

Sincerely,

**David Stewart** 

Sr. Regulatory Analyst

OXY USA Inc.

Attachments

CC: NMOCD-Artesia, BLM-Carlsbad, Service List

Form 3150-3 (August 1999)

## UNITED STATES DEPARTMENT OF THE INTERIOR BUREAU OF LAND MANAGEMENT

OCD Artesia

6K

AT5-08-501

FORM APPROVED OMB NO. 1004-0136 Expires. November 30, 2000 KM

APPLICATION FOR PERMIT TO DR	tAGE 120.	NMNM0417696-S	NMNM0417506-BH		
la. Type of Work X DRILL REI	ENTER JUN 2	<b>2</b> 201 <b>0</b>	6. If Indian, Allotee or		
lb Type of Well	X Single Zone OCD	APTESIA	7. Unit or CA Agreeme	ent Name and No.	
2. Name of Operator  OXY USA Inc.  3a Address  P.O. Box 50250 Midland, TX 79710-0250  4. Location of Well (Report location clearly and in accordance with an At surface 350 FSL 250 FESE (P)  At proposed prod. zone 927 FWL 866 FWL  14 Distance in miles and direction from nearest town or post office*  20 miles northeast fr	16696  36. Rhone Mo. (included and state equirements) NOK I  Sec 3 LOCA  WWW.XO) Sec	de area code) 5717 11000 1	8. Lease Name and We Lost Tank 11 9 API Well No 30-015-77 0. Field and Pool, or Ex Lost Tank Del 1. Sec., T., R, M., or B Sec 3-S 11-B 2. County or Parish Eddy Cong Unit dedicated to to	Federal # I  GO  Applorators West  Alk and Survey or Arca  H T22S R31E  13 State  NM	
location to nearest property or lease line, ft (Also to nearest drg unit line, if any)	40	, , , span	40		
18 Distance from proposed location* to nearest well, drilling, completed, applied for, on this lease, ft.	19. Proposed Depth 84.13' 32.51 8700'M8800'		M/BIA Bond No. on fi ES0136		
21 Elevations (Show whether DF, KDB, RT, GL, etc.	22. Approximate date wo	rk will start*	23. Estimated duration 45		
<ol> <li>Well plat certified by a registered surveyor</li> <li>A Drilling Plan</li> <li>A Surface Use Plan (if the location is on National Forest System La SUPO shall be filed with the appropriate Forest Service Office)</li> </ol>	4 Bond to cover Item 20 above) 5 Operator certif	the operations unle . ication specific information	ss covered by an existing on and/or plans as may		
25 Signuature  On State  Title	Name (Printed/Typed) David Stewart		Date	5(14(09	
Sr. Regulatory Analyst  Approved by (Signature)  IS/W:///am Merhage  Title STATE DIRECTOR	Namc (Printed/Typed)  18/ U/1/1/1/1/1/1/1/1/1/1/1/1/1/1/1/1/1/1/		Date // Date /	11-10	
Application approval does not warrant or certify that the applicant hold conduct operations thereon Conditions of approval, if any, are attached	Is legal or equitable title to those	rights in the subje		* *	
Title 18 U.S.C. Section 1001 and Title 43 U.S.C. Section 1212, make United States any false, fictitious or fraudulent statements or representat	it a crime for any person knowl ions as to any matter within its ju	ngly and willfully risdiction.	to make to any depart	tment or agency of the	
*(Instructions on Reverse)  OCD CONDITION OF APPROVAL for Intent to drill ONLY CANNOT pro Location has been approved by OCD	duce until the Non-Standard 📑		TACHED FO TONS OF A		
Carlsbad Controlled Water Basin	Va	_			

APPROVAL SOCIALITY OF GENERAL REQUIREMENTS AND SPECIAL STIPULATIONS ATTACHED

District 1

1625 N. French Dr., Hobbs, NM 88240

District #

1301 W. Grand Avenue, Artesia, NM 88210

District III

1000 Rio Brazos Rd., Aztec, NM 87410

District IV

1220 S. St. Francis Dr., Santa Fe, NM 87505

State of New Mexico

Energy, Minerals & Natural Resources Department

OIL CONSERVATION DIVISION 1220 South St. Francis Dr.

Santa Fe, NM 87505

Form C-102

Revised October 12, 2005

Submit to Appropriate District Office


State Lease- 4 Copies Fee Lease-3 Copies

AMENDED REPORT

WELL LOCATION AND ACREAGE DEDICATION PLAT API Number Pool Code Pool Name 30-015 - 37962 96582 Property Code Property Name Well Number **8218** LOST TANK 11 FED. 1 OGRID No. Operator Name Elevation OXY USA INC. 3507.7 16696

				Surf	tace_	Location				
UL or lot no.	Section	Township	Range		Lot Idn	Feet from the	North/South line	Feet from the	East/West line	County
P	3	22 SOUTH	31 EAST, N.	M. P. M.		350'	SOUTH	250'	EAST	EDDY
	Bottom Hole Location If Different From Surface									
UL or lot no.	Section	Township	Range		Lot Idn	Feet from the	North/South line	Feet from the	East/West line	County
D	11	22 SOUTH	31 EAST, N.	M. P. M.		927'	NORTH	866'	WEST	EDDY
Dedicated 40	Acres	Joint or Infill	Consolidation Code	Order No.						

No allowable will be assigned to this completion until all interests have been consolidated or a non-standard unit has been approved by the division.



District I 1625 N. French Dr., Hobbs, NM 88240 District II

1301 W. Grand Avenue, Artesia, NM 88210 District III 1000 Rio Brazos Rd., Aztec, NM 87410 District IV

1220 S. St. Francis Dr., Santa Fe, NM 87505

ADI Mumbor

State of New Mexico Energy, Minerals & Natural Resources Department

> OIL CONSERVATION DIVISION 1220 South St. Francis Dr. Santa Fe, NM 87505

Form C-102
Revised October 12, 2005
Submit to Appropriate District Office
State Lease- 4 Copies
Fee Lease- 3 Copies

☐ AMENDED REPORT

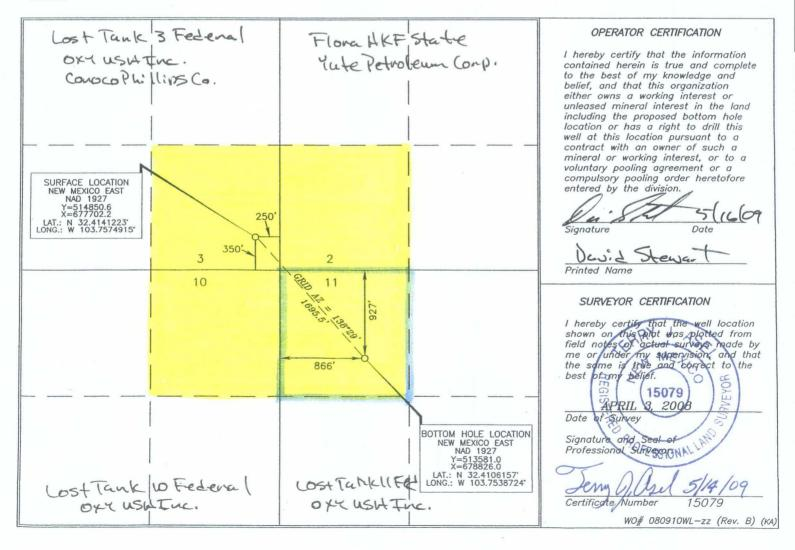
WELL LOCATION AND ACREAGE DEDICATION PLAT

	API	Number	1 1	ool Code				Pool Name				
30-	015	5 96532 Lost Tank Delaware									1	
Pro	perty Co	de	Property Name  LOST TANK 11 FED.									
00	GRID No.		Operator Name									
166	96		OXY USA INC. 3507.								507.7	
				Sui	rface	Location						
UL or lot no.	Section	Township	F	Range	Lot Idn	Feet from the	North/South line	Feet from the	East/Wes	st line	County	
P	3	22 SOUTH	SOUTH 31 EAST, N.M.P.M. 350' SOUTH 250' EA							AST	EDDY	
			Botto	m Hole Loca	ation	If Differen	t From Sur	face			1	
11 1 1	0 1	T			11 1 11	1516 11	AL U IO U I'	C	- 1 has	1 11		

UL or lot no. Section Township Range Lot Idn | Feet from the | North/South line | Feet from the East/West line County D11 22 SOUTH 31 EAST, N.M.P.M. 927 NORTH WEST EDDY866 Dedicated Acres Joint or Infill Consolidation Code Order No.

Go N Consolidation Code Order No.

No allowable will be assigned to this completion until all interests have been consolidated or a non-standard unit has been approved by the division.



, Service List – NSL OXY USA Inc. Lost Tank 11 Federal #1 SL - Sec 3 T22S R31E BHL – Sec 11 T22S R31E

United States Dept of Interior Bureau of Land Management 620 E. Greene Street Carlsbad, NM 88220-6292

New Mexico Oil Conservation Division 1301 W. Grand Ave.
Artesia, NM 88210

New Mexico Oil Conservation Division 1220 South St. Francis Dr. Santa Fe, NM 87505

### **Affected Offset Parties:**

OXY USA Inc. P.O. Box 50250 Midland, TX 79710

Conoco Phillips Co. Attn: Tom Scarbrough 550 Westlake Park Blvd. Houston, TX 77252-2197

Yates Petroleum Corp. 105 S. Fourth St. Artesia, NM 88210

## **OXY USA Inc.**

PO Box 50250 Midland, TX 79710-0250

August 23, 2010

CERTIFIED MAIL - RETURN RECEIPT REQUESTED

Conoco Phillips Co. Attn: Tom Scarbrough 550 Westlake Park Blvd. Houston, TX 77252-2197

Re: Application for Administrative Approval of Non-Standard Location –

Lost Tank Delaware, West
Lost Tank 11 Federal #1
Surface/Penetration Point - 350 FSL 250 FEL Ut P - Sec 3 T22S R31E
Bottom Hole - 927 FNL 866 FWL Ut D - Sec 11 T22S R31E
Eddy County, New Mexico

#### Ladies and Gentlemen:

Enclosed is a copy of an application, filed with the New Mexico Oil Conservation Division by OXY USA Inc., requesting administrative approval under Rule 104 (F) of an unorthodox well location. As an affected party, notice is being provided to you pursuant to Rule 104 (F). The well is located in the SESE/4 of Section 3 T22S R31E, Eddy County, NM. If you object to the well's location, you must notify the Division in writing no later than 20 days from the date the application is received by the NMOCD (1220 South St. Francis Drive, Santa Fe, NM 87505; Attention: Richard Ezeanyim).

If you need any additional information, please call me at 432-685-5717.

Sincerely,

David Stewart Sr. Regulatory Analyst

OXY USA WTP LP

Attachments



ConocoPhillips Company 550 Westlake Park Blvd. Houston, TX 77252-2197 Attention: Tom Scarbrough

RE:

Lost Tank 11 Federal #1

250' FEL & 350' FSL (surface location) (SE SE)

Section 3-22S-31E

927' FNL & 866' FWL (bottom hole location) (NW NW)

Section 11-22S-31E Eddy County, New Mexico

#### Gentlemen:

The surface location for the Lost Tank 11 Federal #1 well is located in the SE/4 SE/4 of Section 3-22S-31E, Eddy County, NM. The well will be drilled directionally to a bottom hole location in the NW/4 NW/4 of Section 11-22S-31E, Eddy County, NM. The well is at an unorthodox location where the it penetrates portions of the Delaware formation.

The well will be drilled vertically to approximately 4,200' at which depth it will penetrate the top of the Delaware formation. The well will then be drilled directionally and penetrate the top of the objective Brushy Canyon A portion of the Delaware formation at a standard location approximately 690' FNL & 730' FWL of Section 11-22S-31E, Eddy County, NM.

OXY is filing an application with the New Mexico Oil Conservation Division (OCD) for administrative approval of this non-standard location (NSL). Your execution of this waiver will facilitate administrative approval of OXY's NSL application. OXY requests that you waive any protest or objection to the NSL for the referenced well.

Your favorable consideration and early reply will be appreciated. Please return a signed copy of this waiver letter to me at the address shown above.

Very truly yours,

OXY USA Inc.

Donna G Havins Land Negotiator Dir: (713) 215-7232 Cell: (713) 202-7559 Fax: (713) 985-1818

email: donna\_havins@oxy.com

Based on the information provided herein, ConocoPhillips Company hereby waives any protest or objection to the non-standard location of the Lost Tank 11 Federal #1 well.

ConocoPhillips Company

By Robert A. Will

Dated 7-28-10

715

August 23, 2010

CERTIFIED MAIL - RETURN RECEIPT REQUESTED

Yates Petroleum Corp. 105 S. Fourth St. Artesia, NM 88210

Re: Application for Administrative Approval of Non-Standard Location –

Lost Tank Delaware, West
Lost Tank 11 Federal #1
Surface/Penetration Point - 350 FSL 250 FEL Ut P - Sec 3 T22S R31E
Bottom Hole - 927 FNL 866 FWL Ut D - Sec 11 T22S R31E
Eddy County, New Mexico

### Ladies and Gentlemen:

Enclosed is a copy of an application, filed with the New Mexico Oil Conservation Division by OXY USA Inc., requesting administrative approval under Rule 104 (F) of an unorthodox well location. As an affected party, notice is being provided to you pursuant to Rule 104 (F). The well is located in the SESE/4 of Section 3 T22S R31E, Eddy County, NM. If you object to the well's location, you must notify the Division in writing no later than 20 days from the date the application is received by the NMOCD (1220 South St. Francis Drive, Santa Fe, NM 87505; Attention: Richard Ezeanyim).

If you need any additional information, please call me at 432-685-5717.

Sincerely,

David Stewart Sr. Regulatory Analyst OXY USA WTP LP

Attachments



Yates Petroleum Corporation 105 S. 4<sup>th</sup> Street Artesia, NM 88210

RE:

Lost Tank 11 Federal #1

250' FEL & 350' FSL (surface location) (SE SE)

Section 3-22S-31E

927' FNL & 866' FVVL (bottom hole location) (NW NW)

Section 11-22S-31E Eddy County, New Mexico

#### Gentlemen:

The surface location for the Lost Tank 11 Federal #1 well is located in the SE/4 SE/4 of Section 3-22S-31E, Eddy County, NM. The well will be drilled directionally to a bottom hole location in the NW/4 NW/4 of Section 11-22S-31E, Eddy County, NM. The well is at an unorthodox location where the it penetrates portions of the Delaware formation.

The well will be drilled vertically to approximately 4,200' at which depth it will penetrate the top of the Delaware formation. The well will then be drilled directionally and penetrate the top of the objective Brushy Canyon A portion of the Delaware formation at a standard location approximately 690' FNL & 730' FWL of Section 11-22S-31E, Eddy County, NM.

OXY is filing an application with the New Mexico Oil Conservation Division (OCD) for administrative approval of this non-standard location (NSL). Your execution of this waiver will facilitate administrative approval of OXY's NSL application. OXY requests that you waive any protest or objection to the NSL for the referenced well.

Your favorable consideration and early reply will be appreciated. Please return a signed copy of this waiver letter to me at the address shown above.

Very truly yours,

OXY USA Inc.

Donna G Havins Land Negotiator Dir: (713) 215-7232 Cell: (713) 202-7559 Fax: (713) 985-1818

email: donna\_havins@oxy.com

Yates Petroleum Corporation hereby waives any protest or objection to the non-standard location of the Lost Tank 11 Federal #1 well.

Yates Petroleum Corporation

Dated 8/5/10

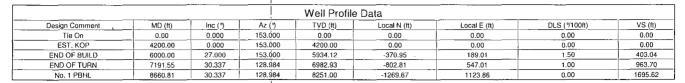



## **OXY** Permian

Location: Eddy County, NM
Field: (Lost) Sec 3, T22S, R31E
Facility: Lost Tank 11 Fed No. 1

Slot: No. 1 SHL Well: No. 1 Wellbore: No. 1 PWB









## Planned Wellpath Report Plan #3 Page 1 of 4



REFER	ENCE WELLPATH IDENTIFICATION		
Operator	OXY Permian	Slot	No. 1 SHL
Area	Eddy County, NM	Well	No. 1
Field	(Lost) Sec 3, T22S, R31E	Wellbore	No. 1 PWB
11	Lost Tank 11 Fed No. 1		

REPORT SETUP	INFORMATION		
Projection System	NAD27 / TM New Mexico State Planes, Eastern Zone (3001), US feet	Software System	WellArchitect® 2.0
North Reference	Grid	User	Victor Hernandez
Scale	0.999945	Report Generated	7/9/2010 at 11:36:38 AM
Convergence at slot	0.31° East	Database/Source file	WA_Midland/No1_PWB.xml

WELLPATH LOCATION									
	Local coo	rdinates	Grid co	ordinates	Geographic coordinates				
	North[ft]	East[ft]	Ėasting[USft]	Northing[USft]	Latitude	Longitude			
Slot Location	0.00	0.00	677702.20	514850.60	32°24'50.840"N	103°45'26.970"W			
Facility Reference Pt			677702,20	514850.60	32°24'50.840"N	103°45'26.970"W			
Field Reference Pt			677702.20	514850.60	32°24'50.840"N	103°45'26.970"W			

WELLPATH DATUM			
Calculation method	Minimum curvature	Rig on No. 1 SHL (KB) to GL	16.50ft
Horizontal Reference Pt	Slot	Rig on No. 1 SHL (KB) to Mean Sea Level	3524.20ft
Vertical Reference Pt	Rig on No. 1 SHL (KB)	GL to Mud Line (Facility)	0.00ft
MD Reference Pt	Rig on No. 1 SHL (KB)	Section Origin	N 0.00, E 0.00 ft
Field Vertical Reference	Mean Sea Level	Section Azimuth	138.49°



## Planned Wellpath Report Plan #3 Page 2 of 4



<b>शिक्षणक्षरा</b>	ENCE WELLPATH IDENTIFICATION		
Operator	OXY Permian	Slot	No. 1 SHL
Area	Eddy County, NM	Well	No. 1
Field	(Lost) Sec 3, T22S, R31E	Wellbore	No. 1 PWB
Facility	Lost Tank 11 Fed No. 1		

MD	Inclination	Azimuth	TVD	Vert Sect	North	East	trapolated	Grid North	Latitude	Longitude	DLS	Comments
[ft]	[°]	[°]	[ft]	[ft]	[ft]	[ft]	[srv ft]	[srv ft]	Lamute	Longitude	[°/100ft]	Comments
0.00	0.000	153.000	0.00	0.00	0.00	0.00	677702.20	514850.60	32°24'50.840"N	103°45'26.970"W	0.00	Tie On
4200.00	0.000	153.000	4200.00	0.00	0.00	0.00	677702.20	514850.60	32°24'50.840"N	103°45'26.970"W	0.00	EST. KOP
4300.00†	1.500	153.000	4299.99	1.27	-1.17	0.59	677702.79	514849.43	32°24'50.829"N	103°45'26.963"W	1.50	
4400.00†	3.000	153.000	4399.91	5.07	-4.66	2.38	677704.58	514845.94	32°24'50.794"N	103°45'26.942"W	1.50	
4500:00†	4.500	153.000	4499.69	11.40	-10:49	5.35	677707:55	514840.11	32°24'50.736"N	103°45'26.908"W	1.50	
4600.00†	6.000	153.000	4599.27	20.26	-18.64	9.50	677711.70	514831.96	32°24'50.655"N	103°45'26.860"W	1.50	
4700.00†	7.500	153.000	4698.57	31.64	-29.12	14.84	677717.03	514821.49	32°24'50.551"N	103°45'26.799"W	1.50	
4800.00†	9.000	153.000	4797.54	45.53	-41.90	21.35	677723.55	514808.70	32°24'50.424"N	103°45'26.723"W	1.50	
4900.00†	10.500	153.000	4896.09	61.92	-56.99	29.04	677731.24	514793.61	32°24'50.275"N	103°45'26.635"W	1.50	
5000.00†	12:000	153.000	4994.16	80.81	-74.37	37.89	677740.09	514776.23	32°24'50.102"N	103°45'26:533"W	1.50	
5100.00†	13.500	153.000	5091.70	102.17	-94.04	47.91	677750.11	514756.57	32°24'49.907"N	103°45'26.417"W	1.50	
5200.00†	15.000	153.000	5188.62	126.00	-115.97	59.09	677761.29	514734.64	32°24'49.690"N	103°45'26.288"W	1.50	
5300.00†	· · · · · · · · · · · · · · · · · · ·	153.000		152.28	-140.15	71.41	677773.61	514710.46	32°24'49.450"N	103°45'26.146"W	1.50	
5400.00†	<u> </u>	153.000		180.98	-166.57	84.87	677787.07	514684.04	32°24'49.187"N	103°45'25.990"W	1.50	
5500.00†	19.500	153.000	5475.05	212:10	-195.21	99.47	677801.66	514655.40	32°24'48.903"N	103°45'25.822"W	* 1.50	
5600.00†	21.000			245.61	-226.05	115.18	677817.37	514624.56	32°24'48.597"N	103°45'25.641"W	1.50	
5700.00†	22.500		5661.74	281.48	-259.07	132.00	677834.19	514591.55	32°24'48.270"N	103°45'25.446"W	1.50	
5800.00†				319.69	-294.24	149.92	677852.11	514556.38	32°24'47.921"N	103°45'25.240"W	1.50	
5900.00†		153.000	denomination of the second	360.22	-331.54	168.93	677871.12	514519.08	32°24'47.551"N	103°45'25.020"W	1.50	
6000:00		153.000		403.04		The state of the s	677891.20	514479.67	32°24'47.160"N	103°45'24:789"W	1.50	END OF BUILD
6100.00†		150.815		447.27		210.42	677912.61	514439.56	32°24'46.761"N	103°45'24.541"W	1.00	
6200.00†	27.254		6112.13	492.07	-450.51	233.45	677935.64	514400.11	32°24'46.370"N	103°45'24.275"W	1.00	
6300.00†	27.431	146.505	6200.96	537.42	-489.28	258.07	677960.26	514361.35	32°24'45.985"N	103°45'23.990"W	1.00	
6400.00†		144.390		583.30	-527.34	284.29	677986.48	514323.29	32°24'45.607"N	103°45'23.687"W	1.00	
6500.00†	27.880	142.306	6378.13	629.70	-564.70	312.09	678014.28	514285.93	32°24'45.236"N	\$ 103°45'23.365"W	1.00	
6600.00†		140.257		676.61	-601.35	341.47	678043.65	514249.29	32°24'44.872"N	103°45'23.025"W	1.00	
6700.00†	28.453	138.246		724.02	-637.26	372.42	678074.60	514213.38	32°24'44.515"N	103°45'22.666"W	1.00	
6800.00†				771.90	-672.43	404.93	678107.10	514178.21	32°24'44.165"N	103°45'22.289"W	1.00	
6900.00†	29.142	134.347		820.24	-706.85	438.98	678141.16	514143.79	32°24'43.823"N	103°45'21.894"W	1.00	
7000.00†	29:528	132.464	6816.92	×869.03	-740:50	474.57	678176.75	514110.14	32°24'43.488''N	103°45'21.481"W	1.00	



# Planned Wellpath Report Plan #3 Page 3 of 4



REFER	ENCE WELLPATH IDENTIFICATION			
Operator	OXY Permian	Slot	No. 1 SHL	
Area	Eddy County, NM	Well	No. 1	
Field	(Lost) Sec 3, T22S, R31E	Well	oore No. 1 PWB	
Facility	Lost Tank 11 Fed No. 1			

WELLP	PATH DA	TA (48	stations	i = i	nterpola	ted/extr	apolated s	station				
MD [ft]	Inclination [°]	Azimuth [°]	TVD [ft]	Vert Sect [ft]	North [ft]	East [ft]	Grid East [srv ft]	Grid North [srv ft]	Latitude	Longitude	DLS [°/100ft]	Comments
7100.00†	29.939	130.626	6903.76	918.26	-773.39	511.69	678213.86	514077.25	32°24'43.160"N	103°45'21.050"W	1.00	
7191.55	30.337	128.984	6982.93	963.70	-802.81	547.01	678249.17	514047.83	32°24'42.867"N	103°45'20.640"W	1.00	END OF TURN
7200.00†	30.337	128.984	6990.22	967.91	-805.50	550.32	678252.49	514045.15	32°24'42.840"N	103°45'20.601"W	0.00	
7300.00†	30.337	128.984	7076.53	1017.72	-837.27	589.58	678291.75	514013.38	32°24'42.524"N	103°45'20.145"W	0.00	
7400.00†	30.337	128.984	7162.84	1067.54	-869.05	628.85	678331.01	513981:60	32°24'42.207"N	. 103°45'19.689"W	0.00	
7500.00†	30.337	128.984	7249.14	1117.35	-900.82	668.11	678370.27	513949.83	32°24'41.891"N	103°45'19.233"W	0.00	
7600.00†	30.337	128.984	7335.45	1167.17	-932.60	707.37	678409.53	513918.06	32°24'41.574"N	103°45'18.778"W	0.00	
7700.00†	30.337	128.984	7421.76	1216.99	-964.37	746.63	678448.79	513886.28	32°24'41.258"N	103°45'18.322"W	0.00	
7800.00†	30.337	128.984	7508.06	1266.80	-996.15	785.89	678488.05	513854.51	32°24'40.941"N	103°45'17.866"W	0.00	
7900:00†	30.337	128.984	7594.37	1316 62	-1027.92	825.16	678527.31	513822.74	32°24'40.625"N	103°45'17.410"W	0.00	
8000.00†	30.337	128.984	7680.68	1366.43	-1059.70	864.42	678566.57	513790.96	32°24'40.308"N	103°45'16.954"W	0.00	
8100.00†	30.337	128.984	7766.98	1416.25	-1091.47	903.68	678605.83	513759.19	32°24'39.992"N	103°45'16.498"W	0.00	
8200.00†	30.337	128.984	7853.29	1466.07	-1123.25	942.94	678645.09	513727.42	32°24'39.675"N	103°45'16.042"W	0.00	
8300.00†	30.337	128.984	7939.60	1515.88	-1155.02	982.20	678684.35	513695.64	32°24'39.359"N	103°45'15.586"W	0.00	
8400:00†	30.337	128.984	8025.90	1565.70	-1186.80	1021.46	678723.61	513663.87	32°24'39.042"N	103°45'15.130"W	0.00	
8500.00†	30.337	128.984	8112.21	1615.51	-1218.57	1060.73	678762.87	513632.09	32°24'38.726"N	103°45'14.674"W	0.00	
8600.00†	30.337	128.984	8198.52	1665.33	-1250.35	1099.99	678802.13	513600.32	32°24'38.409"N	103°45'14.218"W	0.00	
8660.81	30.337	128.984	8251.00 <sup>1</sup>	1695.62	-1269.67	1123.86	678826.00	513581.00	32°24'38.217"N	103°45'13.941"W	0.00	No. 1 PBHL



## Planned Wellpath Report Plan #3 Page 4 of 4



REFER	ENCE WELLPATH IDENTIFICATION		
Operator	OXY Permian	Slot	No. 1 SHL
Area	Eddy County, NM	Well	No. 1
Field	(Lost) Sec 3, T22S, R31E	Wellbore	No. 1 PWB
Facility	Lost Tank 11 Fed No. 1		

TARGETS									
Name	MD [ft]	TVD [ft]	North [ft]	East [ft]	Grid East [srv ft]	Grid North [srv ft]	Latitude	Longitude	Shape
SW Corner - Sec 2		0.00	-349.52	251.71	677953.90	514501.10	32°24'47.368"N	103°45'24.056"W	circle
1) No. 1 PBHL	8660.81	8251.00			marine in the control of the second	<u> </u>	32°24'38.217"N	103°45'13.941"W	point

SURVEY PRO	GRAM Ref V	Wellbore: No. 1 PWB Ref Wellpath: Plan #	3	
Start MD	End MD	Positional Uncertainty Model	Log Name/Comment	Wellbore
[ft]	[ft]	,		
16.50	8660.81	NaviTrak (Standard)		No. 1 PWB

Print your name and address on the so that we can return the card to y	ie.ieveise į		☐ Addressee
Attach this card to the back of the	/ou. mailniece	B. Received by (Printed Name) C. Da	te of Delivery
or on the front if space permits.	· · · · · · · · · · · · · · · · · · ·	D. Is delivery address different from Item 1?	☐ Yes
Article Addressed to:	!	,	on ⊑
STATE OF NEW MEXICO	·		1
ENERGY & MINERALS DEPA			
OIL CONSERVATION DIVIS		3. Service Type	
' SANTA FE, NM 87505		☐ Certified Mail ☐ Express Mail ☐ Registered ☐ Return Receipt for	Merchandise
•		☐ Insured Mail ☐ C.O.D.	<del></del>
2, Article Number		4. Restricted Delivery? (Extra Fee)	Yes
(Transfer from service label)	7005	0390 0002 9920 7801	
PS Form 3811, February 2004	Damestic R	eturn Receipt 10	1595-02-M-1540
SENDER COMPLETETHIS SECT	- Commission of the commission	COMPLETE THIS SECTION ON DELIVERY  A. Signature	
■ Complete items 1, 2, and 3. Also ditem 4 if Restricted Delivery is des  Item 5 if Restricted Delivery is des  Item 6 if Restricted Delivery is des  Item 7 if Restricted Delivery	ired.	v	Agent
■ Print your name and address on the so that we can return the card to your name.	you.		Addressee te of Delivery
Attach this card to the back of the or on the front if space permits.	: manpiece;		
Article Addressed to:			⊒ Yes ⊒ No
· OR NEW MEYICO	į		l 
STATE OF NEW MEXICO ENERGY & MINERALS DEPA	ARTMENT		- }
OIL CONSERVATION DIVIS	NOIE	3. Service Type	
ARTESIA, NM 88210		Certified Mail  Express Mail	Manufacture
•	ŀ	☐ Registered ☐ Return Receipt for ☐ Insured Mail ☐ C.O.D.	werchandise
<u> </u>	!	4. Restricted Delivery? (Extra Fee)	□ Yes
Article Number     (Transfer from service label)	7005 0	8187 052 9920 7818	***
PS Form 3811, February 2004	Domestic F	teturn Receipt 10	2595-02-M-1540
			-
SENDER COMPLETE THIS SECTION	ON STATE	COMPLETE THIS SECTION ON DELIVERY	
Complete items 1, 2, and 3. Also c item 4 if Restricted Delivery is desi	omplete ired.		3 Agent
Print your name and address on the so that we can return the card to y	e reverse ou.	[ <del></del>	Addressee e of Delivery
Attach this card to the back of the or on the front if space permits.	malipiece,	S. Hosoirou of I rimou riame) (C. Da	
Article Addressed to:		D. In delivery dedicate district the first term 1.	] Yes
			1
BLM	1		1
620 E. Greene	84.		
620 E. Greene Carlobad, NM	1	3. Service Type  ☐ Certified Mail ☐ Express Mail	
خ ا	8220	☐ Registered ☐ Return Receipt for ☐ Insured Mail ☐ C.O.D.	Merchandise
			☐ Yes
2. Article Number	7005	0390 0002 9920 7825	
(Transfer from service label)			<del></del>
· · · · · · · · · · · · · · · · · · ·		COMPLETE THIS SECTION ON DELIVERY,	
SENDER: COMPLETE THIS SECTION	ON THE STATE OF		
SENDER: COMPLETE THIS SECTION COMPLETE THIS	omplete	A. Signature	
item 4 if Restricted Delivery is design Print your name and address on the	ired. ne reverse	A. Signature	☐ Agent ☐ Addressee
item 4 if Restricted Delivery is desi Print your name and address on the so that we can return the card to y  Attach this card to the back of the	ired. ne reverse /ou.	A. Signature	
item 4 if Restricted Delivery is desi Print your name and address on the so that we can return the card to y Attach this card to the back of the or on the front if space permits.	ired. ne reverse /ou.	A. Signature  X.  B. Received by (Printed Name)  D. Is delivery address different from Item 17	Addressee te of Delivery Yes
item 4 if Restricted Delivery is desi Print your name and address on the so that we can return the card to y  Attach this card to the back of the	ired. ne reverse /ou.	A. Signature  X  B. Received by (Printed Name)  D. Is delivery address different from item 1?	Addressee te of Delivery
item 4 if Restricted Delivery is des  Print your name and address on it so that we can return the card to y that we can return the card to y that this card to the back of the or on the front if space permits.  1. Article Addressed to:	ired. ne reverse you. mailpiece,	A. Signature  X.  B. Received by (Printed Name)  D. Is delivery address different from Item 17	Addressee te of Delivery Yes
item 4 if Restricted Delivery is designed.  Print your name and address on it is on that we can return the card to ye.  Attach this card to the back of the or on the front if space permits.  1. Article Addressed to:	ired. no reverse //ou. mailpiece,	A. Signature  X.  B. Received by (Printed Name)  D. Is delivery address different from Item 17	Addressee te of Delivery Yes
item 4 if Restricted Delivery is des  Print your name and address on it  Point your name and address on it  so that we can return the card to y  Attach this card to the back of the or on the front if space permits.  1. Article Addressed to:  Conoco Phi Hips  550 Westacke Par	ired.  le reverse pou.  mailpiece,  le Double.	A. Signature  X.  B. Received by ( <i>Printed Name</i> )  D. Is delivery address different from item 17  If YES, enter delivery address below:	Addressee te of Delivery Yes
item 4 if Restricted Delivery is designed.  Print your name and address on it is on that we can return the card to ye.  Attach this card to the back of the or on the front if space permits.  1. Article Addressed to:	ired.  le reverse pou.  mailpiece,  le Double.	A. Signature  X.  B. Received by (Printed Name)  D. Is delivery address different from item 1?  If YES, enter delivery address below:  3. Service Type  Greatfield Mail   Express Mail   Return Receipt for	☐ Addressee .  Le of Delivery }  ☐ Yes ☐ No
item 4 if Restricted Delivery is des  Print your name and address on it  Point your name and address on it  so that we can return the card to y  Attach this card to the back of the or on the front if space permits.  1. Article Addressed to:  Conoco Phi Hips  550 Westacke Par	ired.  le reverse pou.  mailpiece,  le Double.	A. Signature  X.  B. Received by ( <i>Printed Name</i> )  D. Is delivery address different from item 17  If YES, enter delivery address below:  3. Service Type    Certified Mail   Express Mail   Registered   Return Receipt for   Insured Mail   C.O.D.	Addressee e of Delivery  Yes No  Merchandise
item 4 if Restricted Delivery is desi Print your name and address on it so that we can return the card to y is Attach this card to the back of the or on the front if space permits.  1. Article Addressed to:  Conoco Phi Hips ( 550 Westlake Ra Houston, TT 772	ired. is reverse le reverse lou. mailpiece, mailpiece, le D(J)	A. Signature  X.  B. Received by (Printed Name)  D. Is delivery address different from Item 1?  If YES, enter delivery address below:  3. Service_Type  Gertified Mail   Express Mail   Return Receipt for   Insured Mail   C.O.D.  4. Restricted Delivery? (Extra Fee)	☐ Addressee .  Le of Delivery }  ☐ Yes ☐ No
Item 4 if Restricted Delivery is desi Print your name and address on it Print your name and address on it So that we can return the card to y If Attach this card to the back of the or on the front if space permits.  1. Article Addressed to:  Conoco Phi Hips ( 550 West Hake Par Houston, TH 772  2. Article Number (Transfer from service label)	ried. in er reverse lou. mailpiece, mailpiece, 252	A. Signature  X.  B. Received by (Printed Name)  D. Is delivery address different from Item 1?  If YES, enter delivery address below:  3. Service_Type    Certified Mail   Express Mail   Registered   Return Receipt for   Insured Mail   C.O.D.  4. Restricted Delivery? (Extra Fee)    ODD 2 9920 7832	☐ Addressee le of Delivery ☐ Yes ☐ No ☐ Merchandise
item 4 if Restricted Delivery is desi Print your name and address on it so that we can return the card to y is Attach this card to the back of the or on the front if space permits.  1. Article Addressed to:  Conoco Phi Hips ( 550 Westlake Ra Houston, TT 772	ried. in er reverse lou. mailpiece, mailpiece, 252	A. Signature  X.  B. Received by (Printed Name)  D. Is delivery address different from item 1?  If YES, enter delivery address below:  3. Service Type    Certified Mail   Express Mail   Registered   Return Receipt for   Insured Mail   C.O.D.  4. Restricted Delivery? (Extra Fee)    ODD 2 7920 7832	Addressee e of Delivery  Yes No  Merchandise
item 4 if Restricted Delivery is desi Print your name and address on it so that we can return the card to y if attach this card to the back of the or on the front if space permits.  1. Article Addressed to:  Conoco Phi Highs ( 550 West Lake Par Houston, T.4 772  2. Article Number (Transfer from service label) PS Form 3811, February 2004	ried. is reverse for reverse four. mailpiece, mailpiece	A. Signature  X.  B. Received by (Printed Name)  D. Is delivery address different from item 1?  If YES, enter delivery address below:  3. Service Type    Certified Mail   Express Mail   Registered   Return Receipt for   Insured Mail   C.O.D.  4. Restricted Delivery? (Extra Fee)  39   002 992 7832	☐ Addressee le of Delivery ☐ Yes ☐ No ☐ Merchandise
Item 4 if Restricted Delivery is designed.  Print your name and address on it is on that we can return the card to yes attach this card to the back of the or on the front if space permits.  1. Article Addressed to:  Conoco Phi, Illips ( 550 West Lake Park Houston, TH 772  2. Article Number (Transfer from service label)  PS Form 3811, February 2004	red. ired. i	A. Signature  X.  B. Received by (Printed Name)  D. Is delivery address different from Item 1?  If YES, enter delivery address below:  3. Service Type    Certified Mail   Express Mail   Registered   Return Receipt for   Insured Mail   C.O.D.  4. Restricted Delivery? (Extra Fee)    DDD 7920 7832	☐ Addressee de of Delivery ☐ Yes ☐ No ☐ Merchandise
item 4 if Restricted Delivery is desi Print your name and address on it so that we can return the card to y so that we can return the card to y so that we can return the card to y so that can be back of the or on the front if space permits.  1. Article Addressed to:  Covoco Phi Hips (  The Stock of the control of the card of the	red. ired. ired. ired. ired. ired. ired. ired. ire reverse /ou. mailpiece, ma	A. Signature  X.  B. Received by (Printed Name)  D. Is delivery address different from item 1?  If YES, enter delivery address below:  3. Service Type    Continued Mail   Express Mail   Registered   Return Receipt for   Insured Mail   C.O.D.  4. Restricted Delivery? (Extra Fee)    COMPLETE THIS SECTION ON DELIVERY  A. Signature	☐ Addressee le of Delivery ☐ Yes ☐ No ☐ Merchandise ☐ Yes ☐ No ☐ Merchandise ☐ Yes ☐ Merchandise ☐ Agent ☐ Agent
item 4 if Restricted Delivery is desi Print your name and address on it so that we can return the card to y so that we can return the card to y so that hack of the or on the front if space permits.  1. Article Addressed to:  Covoco Phi. Highs Covoco Phi. Highs 1. Article Number (Transfer from service label) PS Form 3811, February 2004  SENDERGOOMET TRANSFER  Complete lems 1, 2, and 3. Also item 4 if Restricted Delivery is des Print your name and address on to so that we can return the card to	red. is er everse /ou. mailpiece,	A. Signature  X.  B. Received by (Printed Name)  D. Is delivery address different from item 1?  If YES, enter delivery address below:  3. Service Type    Certified Mail   Express Mail   Registered   Return Receipt for   Insured Mail   C.O.D.  4. Restricted Delivery? (Extra Fee)  39   002 9920 7832  sturn Receipt   102    COMPLETE THIS SECTION ON DELIVERY A. Signature	Addressee e of Delivery  ☐ Yes ☐ No  Merchandise ☐ Yes ☐ S95-02-M-1540
item 4 if Restricted Delivery is desi Print your name and address on it so that we can return the card to y at Attach this card to the back of the or on the front if space permits.  1. Article Addressed to:  Conoco Phi llips ( 550 lubs f(alce far louston, Tf 77;  2. Article Number (Transfer from service label)  PS Form 3811, February 2004  STIDES COMPLET FROM SERVICE SERV	red. is er everse /ou. mailpiece,	A. Signature  X.  B. Received by ( Printed Name) C. Da  D. Is delivery address different from Item 17 If If YES, enter delivery address below:  3. Service-Type    Postrified Mail   Express Mail   Resturn Receipt for Insured Mail   C.O.D.  4. Restricted Delivery? (Extra Fee)    Postricted Delivery? (Extra Fee)   COMPLETE   ITIS SECTION ON DELIVERY   COMPLETE   COMPLE	Addressee e of Delivery  Yes No  Merchandise  Yes  4 Agent Addressee ate of Delivery
item 4 if Restricted Delivery is desi Print your name and address on it so that we can return the card to y at Attach this card to the back of the or on the front if space permits.  1. Article Addressed to:  Covoco Phi llips ( 550 West-Cake Par  Louston, T.4 772  2. Article Number (Transfer from service label)  PS Form 3811, February 2004  SINDET COMPUTE IF TUSSED EMP if Restricted Delivery is det in the first your name and address on to so that we can return the card to attach this card to the back of the	red. is er everse /ou. mailpiece,	A. Signature  X.  B. Received by (Printed Name)  D. Is delivery address different from item 1?  If YES, enter delivery address below:  3. Service Type    Certified Mail   Express Mail   Registered   Return Receipt for   Insured Mail   C.O.D.  4. Restricted Delivery? (Extra Fee)  39   002 9920 7832  sturn Receipt   102    COMPLETE THIS SECTION ON DELIVERY A. Signature	☐ Addressee le of Delivery ☐ Yes ☐ No ☐ Merchandise ☐ Yes ☐ Addressee atte of Delivery ☐ Yes ☐ Addressee atte of Delivery ☐ Yes ☐ Yes ☐ Yes ☐ Yes ☐ Addressee ☐ Yes ☐ Y
item 4 if Restricted Delivery is designed.  Print your name and address on it so that we can return the card to ye attach this card to the back of the or on the front if space permits.  1. Article Addressed to:  Covoco Phi Hips (  550 Lubs Hake Raw  Louston, TH 772  2. Article Number (Transfer from service label)  PS Form 3811, February 2004  SINDER CONTRESIENT IS GEO  Complete Items 1, 2, and 3. Also item 4 if Restricted Delivery is designed address on so that we can return the card to so that we can return the card to a front or on the front if space permits.  1. Article Addressed to:	red. is er everse /ou. mailpiece,	A. Signature  X.  B. Received by (Printed Name)  D. Is delivery address different from item 1?  If YES, enter delivery address below:  3. Service Type    Certified Mail   Express Mail   Registered   Return Receipt for   Insured Mail   C.O.D.  4. Restricted Delivery? (Extra Fee)    D. Is delivery address different from item 1?  COMPLETE THIS SECTION ON DELIVERY    A. Signature   C.D.   C.D.   C.D.	☐ Addressee le of Delivery ☐ Yes ☐ No ☐ Merchandise ☐ Yes ☐ Addressee atte of Delivery ☐ Yes ☐ Addressee atte of Delivery ☐ Yes ☐ Yes ☐ Yes ☐ Yes ☐ Addressee ☐ Yes ☐ Y
item 4 if Restricted Delivery is desi Print your name and address on it so that we can return the card to y attach this card to the back of the or on the front if space permits.  1. Article Addressed to:  Conoco Phi llips (  STO West (alce Par  Louston, T.f. 772  2. Article Number (Transfer from service label)  PS Form 3811, February 2004  STOPING (Transfer from service label)  Complete items 1, 2, and 3, Also item 4 if Restricted Delivery is des item 5 if Transfer from service label)  Restricted Transfer from service label)	red. be reverse you.  7005 03  Domestic R  Complete sired.  e mailpiece,	A. Signature  X.  B. Received by (Printed Name)  D. Is delivery address different from item 1?  If YES, enter delivery address below:  3. Service Type    Certified Mail   Express Mail   Registered   Return Receipt for   Insured Mail   C.O.D.  4. Restricted Delivery? (Extra Fee)    D. Is delivery address different from item 1?  COMPLETE THIS SECTION ON DELIVERY    A. Signature   C.D.   C.D.   C.D.	☐ Addressee le of Delivery ☐ Yes ☐ No ☐ Merchandise ☐ Yes ☐ Addressee atte of Delivery ☐ Yes ☐ Addressee atte of Delivery ☐ Yes ☐ Yes ☐ Yes ☐ Yes ☐ Addressee ☐ Yes ☐ Y
item 4 if Restricted Delivery is desi Print your name and address on it so that we can return the card to y attach this card to the back of the or on the front if space permits.  1. Article Addressed to:  Conoco Phi llips (  STO West (alce Par  Louston, T.f. 772  2. Article Number (Transfer from service label)  PS Form 3811, February 2004  STOPING (Transfer from service label)  Complete items 1, 2, and 3, Also item 4 if Restricted Delivery is des item 5 if Transfer from service label)  Restricted Transfer from service label)	red. be reverse you.  7005 03  Domestic R  Complete sired.  e mailpiece,	A. Signature  X  B. Received by (Printed Name)  D. Is delivery address different from item 1?  If YES, enter delivery address below:  3. Service Type    Profrified Mail   Express Mail   Registered   Return Receipt for   Insured Mail   C.O.D.  4. Restricted Delivery? (Extra Fee)    Profridation   Restricted Delivery? (Extra Fee)    Receipt   Receipt   Return Receipt for   Insured Mail   C.O.D.    Restricted Delivery? (Extra Fee)    Restricted Delivery? (Extra Fee)   Receipt   Insured Mail   C.O.D.    Restricted Delivery? (Extra Fee)   Insured Mail   C.O.D.    Restricted Delivery (Printed Name)   C.D.    D. Is delivery address different from item 1?   If YES, enter delivery address below:	☐ Addressee le of Delivery ☐ Yes ☐ No ☐ Merchandise ☐ Yes ☐ Addressee atte of Delivery ☐ Yes ☐ Addressee atte of Delivery ☐ Yes ☐ Yes ☐ Yes ☐ Yes ☐ Addressee ☐ Yes ☐ Y
item 4 if Restricted Delivery is desi Print your name and address on it so that we can return the card to y attach this card to the back of the or on the front if space permits.  1. Article Addressed to:  Covoco Phillips ( 550 West-Cake Ran Louston, TH Tra  2. Article Number (Transfer from service label)  PS Form 3811, February 2004  SINDER CONTRELIBER  Complete items 1, 2, and 3. Also item 4 if Restricted Delivery is des item 4 if Restricted Delivery is des print your name address on a so that we can return the card to Attach this card to the back of the or on the front if space permits.  1. Article Addressed to:  Yates Petroleu.  105 5. Fourture	red. is er everse /ou. mailpiece,	A. Signature  X.  B. Received by (Printed Name)  D. Is delivery address different from item 1?  If YES, enter delivery address below:  3. Service_Type    Certified Mail   Express Mail   Registered   Return Receipt for   Insured Mail   C.O.D.  4. Restricted Delivery? (Extra Fee)  39   002 9920 7832  sturn Receipt   102  COMPLETE THIS SECTION ON DELIVERY  A. Signature  X.  B. Received by (Printed Name)   C. D.  D. Is delivery address different from item 1?  If YES, enter delivery address below:  3. Service Type    Complete Type   Complete	Addressee   le of Delivery     Yes     No     Merchandise     Yes     Agent     Addressee   late of Delivery     Yes     No
item 4 if Restricted Delivery is desi Print your name and address on it so that we can return the card to y attach this card to the back of the or on the front if space permits.  1. Article Addressed to:  Conoco Phi llips (  STO West (alce Par  Louston, T.f. 772  2. Article Number (Transfer from service label)  PS Form 3811, February 2004  STOPING (Transfer from service label)  Complete items 1, 2, and 3, Also item 4 if Restricted Delivery is des item 5 if Transfer from service label)  Restricted Transfer from service label)	red. is er everse /ou. mailpiece,	A. Signature  X.  B. Received by (Printed Name) C. Da  D. Is delivery address different from Item 1? If YES, enter delivery address below:  3. Service Type    Certified Mail   Express Mail   Return Receipt for   Insured Mail   C.O.D.  4. Restricted Delivery? (Extra Fee)        D. Is delivery address different from Item 1? If YES, enter delivery address below:    D. Is delivery address different from Item 1? If YES, enter delivery address below:  3. Service Type	Addressee   le of Delivery     Yes     No     Merchandise     Yes     Agent     Addressee   late of Delivery     Yes     No



## **OXY USA Inc.**

PO Box 50250 Midland, TX 79710-0250

1 pretsil

### CORRECTED

September 2, 2010

New Mexico Oil Conservation Division 1220 South St. Francis Dr. Santa Fe. NM 87505

Attention: Richard Ezeanyim

Re: Application for Administrative Approval of Non-Standard Location -

Lost Tank Delaware, West Lost Tank 11 Federal #1

Surface/Penetration Point - 350 FSL 250 FEL Ut P - Sec 3 T22S R31E

Bottom Hole - 927 FNL 866 FWL Ut D - Sec 11 T22S R31E

Eddy County, New Mexico

Dear Mr. Ezeanyim:

OXY USA Inc. respectfully requests administrative approval under Rule 104 (F) of this application for the subject non-standard well location on the Lost Tank 11 Federal #1. The #1 well is proposed in the Delaware with a TVD of 8250'. The kickoff point for the well is at approximately 4200' and the top of the Delaware formation is expected at 4035', which is above the kickoff point. The wellbore will not be orthodox at either the top of the Delaware or when it penetrates the Delaware Brushy Canyon reservoir. The non-standard location is necessary for reasons of potash surface restrictions and topography, as required by the BLM.

The #1 encroaches on the 40-acre spacing units of M-Sec 2, P-Sec 3, A-Sec 10 of T22S R31E. All of the interest owners have joined in the drilling of the #1 and waivers have been attached from affected parties.

To support this request, the following information has been submitted for your review:

- 1. Application for Permit to Drill.
- 2. NMOCD C-102 Plat for the proposed well with offsetting well and affected spacing units.
- 3. List of affected offset parties that adjoin the non-standard well and the spacing unit being encroached upon, along with a copy of the certified returned receipts and signed waivers. Copies of the signed certified receipts will be furnished upon request.
- 4. Proposed Directional Survey

If you need any additional information, please call me at 432-685-5717.

Sincerely,

David Stewart

Sr. Regulatory Analyst

OXY USA Inc.

Attachments

CC: NMOCD-Artesia, BLM-Carlsbad, Service List

### Brooks, David K., EMNRD

From:

David Stewart@oxy.com

Sent:

Thursday, September 02, 2010 7:53 AM

To:

Brooks, David K., EMNRD

Subject:

RE: Lost Tank 10 Federal #1,2,3,4,5 - Lost Tank 11 Federal #1; NSL applications

Attachments:

img-902072932-0001 pdf

Dear Mr. Brooks

I reviewed the cover letters on the following wells for the NSL applications and found that I made the same mistake on the township, it should be T22S, also one of them had the wrong well number(LT10F2). Please see attached and I also faxed corrected copies of the cover letters. I applicate for any inconvenience this may have caused and I appreciate your help.

Lost Tank 10 Federal #1, 2, 3, 4, 5 Lost Tank 11 Federal #1

Thanks, David S. 432-685-5717

From: Stewart, David

Sent: Thursday, September 02, 2010 7:55 AM

To: 'Brooks, David K., EMNRD'

Subject: RE: Lost Tank 3 Federal #24; NSL application

I apologize for the errors in the application, see below and attached for a new cover letter.

- 1. The location should be 250 FSL 250 FEL of Sec 3.
- 2. Yes, Unit M of Sec 2 is an affected spacing unit and Yates Petroleum was notified of this NSL application and signed a waiver for the NSL.
- 3. Yes it should be T22S.

I appreciate the help and will also fax you a copy of the corrected cover letter.

Thanks, David S. 432-685-5717

From: Brooks, David K., EMNRD [mailto:david.brooks@state.nm.us]

Sent: Wednesday, September 01, 2010 5:22 PM

To: Stewart, David

Subject: Lost Tank 3 Federal #24; NSL application

Dear Mr. Stewart

Some discrepancies exist in your application for this well. I am inclined to assume that they are typographical errors, but am requesting clarification or correction.

First, your letter identifies the location as 2350 FSL and 250 FEL of Section 3. However, all of the attached documents show the location to be 250 FSL and 250 FEL.

### Brooks, David K., EMNRD

From:

Sent:

Brooks, David K., EMNRD Friday, September 03, 2010 11:16 AM

To:

'David Stewart@oxy!com'

Subject:

Lost Tank 10 Fed ## 1-5 and Lost Tank 11 Fed #1; NSL Applications

Dear Mr. Stewart

Thanks for furnishing the corrected applications for these wells and for the Lost Tank 3 Fed #24.

I have, however, an additional question concerning the referenced wells. It seems that the 10 ##1-5 and the 11 #1 are all directional wells. The applications do not include C-102s designating project areas. Will these wells be completed only in the spacing units corresponding to the bottom hole location? If not, we will need project area designations.

Thanks

David K. Brooks Legal Examiner