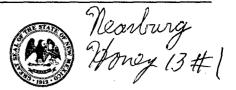
3-16.11 VSC LOGGED IN 3, 16, 1 SUSPENSE ENGINEER

ABOVE THIS LINE FOR DIVISION USE ONLY

NEW MEXICO OIL CONSERVATION DIVISION

- Engineering Bureau -1220 South St. Francis Drive, Santa Fe, NM 87505



		WINIA	BIKALIAE	FFLICAT	ON CHECK	VE191 20 -	-073	<u>900</u> 0
7	THIS CHECKLIST IS M		DR ALL ADMINISTRATIVE A HICH REQUIRE PROCESSII				EGULATIONS	ZIL)
Appli	ication Acronym	ıs:					/ 690	94/
	[DHC-Dow	nhole Commool Commin WFX-Wate SWD	gling] [OLS - Off-Le	ase Comminglin ease Storage] [PMX-Pressure [IPI-Injection	g] [PLC-Pool/L [OLM-Off-Lease Maintenance Ex Pressure Increa	ease Commingli • Measurement] ·pansion] ·se]	ing]	
[1]	TYPE OF A		ON - Check Those W					
	[A]		- Spacing Unit - Simu NSP S	iltaneous Dedica D	ation			
	Check [B]	-	for [B] or [C] gling - Storage - Meas	urement				
	رط	DHO			OLS	OLM		
	[C]		- Disposal - Pressure			PPR		
	[D]	Other: Sp	ecify					
[2]	NOTIFICAT [A]		JIRED TO: - Check king, Royalty or Over			ot Apply		
	[B]	Offs	et Operators, Leaseho	lders or Surface	Owner			
	[C]	App	lication is One Which	Requires Publi	shed Legal Notice	;		
	[D]	Noti	fication and/or Concureau of Land Management - Con	rrent Approval I	by BLM or SLO			
	[E]	⊠ For a	all of the above, Proof	of Notification	or Publication is	Attached, and/or	,	
	[F]	☐ Waiv	vers are Attached			•		
[3]			AND COMPLETE I DICATED ABOVE.	NFORMATIO	N REQUIRED T	TO PROCESS T	THE TYP	E
	val is accurate a	ind complet	reby certify that the ine to the best of my kn mation and notification	owledge. I also	understand that n			
	Note	: Statement m	nust be completed by an i		-	•		
T. Print	SWY MAL or Type Name	<u></u>	7. 1 yeur Signature	reall	Title		3:15.7 Date	100
	>p		7.1 veri Signature		shallemo	DIGNER.CO	m	
					e-mail Address		•	



11

J. SCOTT HALE //FD OCTO Office: (505) 986-2646 Email: shall@montand.com Reply To: Santa Fel Office 1: 57

March 16, 2011

Mr. Daniel Sanchez, Acting Director New Mexico Oil Conservation Division 1220 S. St. Francis Drive Santa Fe, NM 87505 **Hand Delivered**

Re:

Nearburg Producing Company

Request for Administrative Approval, Unorthodox Well Location

South Humble City-Strawn Pool (33500)

Honey 13 Well No. 1 API No. 30-025-40083

280' FNL and 2450' FEL (B) (Surface)

723' FNL and 2149' FEL (B) (Bottom hole)

Section 13, T17S, R37E Lea County, New Mexico

Dear Mr. Sanchez:

On behalf of Nearburg Producing Company ("Nearburg") and pursuant to Division Rule 19.15.15.13 and the applicable rules governing oil well locations for the South Humble City-Strawn Pool (33500;Order No. R-6913, as amended), we request administrative approval for an unorthodox well location for the Honey 13 Well No. 1 at the surface and bottom-hole locations reflected above.

This well will be drilled to a depth sufficient to test the Strawn formation within the boundaries of the South Humble City-Strawn Oil Pool. The rules for the pool currently provide that wells shall be located within 150 feet of the center of a governmental quarter-quarter section or lot, with 80-acre units dedicated to the wells. The C-101 along with the C-102 plat showing the W/2 NE/4 spacing unit and the proposed unorthodox location for the Honey 13 Well No. 1 are attached as Exhibit A.

Nearburg seeks an exception from the applicable well location rules for the well for the following reasons: (1) The surface is utilized as irrigated crop land and at a standard location under the pool rules, the well would interfere with a pivot-point

REPLY TO:

325 Paseo de Peralta Santa Fe, New Mexico 87501 Telephone (505) 982-3873 • Fax (505) 982-4289

Post Office Box 2307 Santa Fe, New Mexico 87504-2307 6301 Indian School Road NE, Suite 400 Albuquerque, New Mexico 87110 Telephone (505) 884-4200 • Fax (505) 888-8929

Mr. Daniel Sanchez, Acting Director March 16, 2011 Page 2

irrigation system. The irrigation system and proposed location are demonstrated on the enclosed aerial photo (Exhibit "B"); (2) The well will be drilled from a pre-existing rig pad that was constructed but not utilized. The use of the pre-existing pad will avoid the need to disturb additional surface; (3) Based on development in the adjoining units and on Nearburg's interpretation of geologic and geophysical data, the well would be optimally situated to encounter and produce from an isolated algal mound typical of Strawn formation reservoirs in the area. (See attached affidavit, Exhibit "C").

There is presently no Strawn formation well or dedicated spacing unit in the offsetting 80-acre spacing unit toward which the proposed location encroaches in the E/2 NW/4 of Section 13 T17S R37E. Nearburg owns 69.79180% of the leasehold working interest in the adjoining spacing unit, Chesapeake owns approximately 2.08125% and the remaining interests are unleased. Nearburg is providing notification to and obtaining waivers of objections from the other working interest owner and the owners of the unleased mineral interests. (See notice list, Exhibit "D").

The Division's Administrative Application Checklist is enclosed.

Thank you for your consideration of this request. Should more information be required, please do not hesitate to contact me.

Very truly yours,

MONTGOMERY & ANDREWS, P. A.

1. I wen that J. Scott Hall

Attorneys for Nearburg Producing Company

JSH:kw

Enclosures:
Exhibit A C-102
Exhibit B Aerial Photo
Exhibit C Affidavit
Exhibit D List of affected persons

Administrative Application Checklist

<u>District I</u> 1625 N. French Dr., Hobbs, NM 88240 Phone:(505) 393-6161 Fax:(505) 393-0720

State of New Mexico

Form C-101 Permit 128602

Energy, Minerals and Natural Resources

Oil Conservation Division 1220 S. St Francis Dr.

					anta Fe,						
AP	PLICATIO	1. Op	erator Name	O DRILL, R and Address ODUCING CO	E-ENTE	R, DEE	PEN	I, PLUGBA	2. OGRID		
1	PO BOX 823085 DALLAS , TX 75382						3. API Number				
		D/	ALLAS,	X /5382					30-025-	-40083	
-	4. Property Co	ie		5.	Property Nam	ie		1		6, Well No.	
	38534				HONEY 13					001	
<u> </u>				7. Su	rface Loc	ation					
UL-L	ot Section	Township	Range	Lot Idn	Feet From	N/S L	ine	Feet From	E/W Line	County	
В	13	178	37E	В	280	N		2450	Е	LEA	
L		<u> </u>	<u> </u>	8 Por	ol Inform	ation			1		
HUMB	LE CITY;STR	AWN, SOUT	H	0.10	01 211101111	411011				3350	
				Additiona	1 Wall Ind	`~ www.a.4i					
9. V	ork Type	10. Well 7	vne		le/Rotary	orman		2. Lease Type	13 Gr	ound Level Elevation	
1	w Well	OIL	71.		,			Private	12.5	3724	
14	. Multiple	15. Propose	d Denth	16 F	Formation	······································		17. Contractor		18. Spud Date	
	N	1210	. 1		trawn			·		3/15/2011	
	Depth to Ground v				n nearest fresh		<u></u> _		Distance		
l	er: Synthetic		nils thick	Clay Pit Volu		bbls Di			Distance to	nearest surface water	
	sed Loop System		nis tnick	Clay Pit volu	me.				Diesel/Oil-bas	ed 🗆 Gas/Air 🗆	
			19.]	Proposed Cas	sing and C	Cement	Pro	eram			
Type	Hole Size	Casing Ty		Casing Weight/f		ing Dep		Sacks of C	ement	Estimated TOC	
Surf	17.5	13.375		48		465	425			0	
Intl	11	8.625		24		4650		1600			
Prod	7.875	5.5		17		12100		1600)	3000	
			Casing	Cement Pro	gram: Ad	ditiona	l Co	mments			
		1000									
			Pr	oposed Blowe	out Preve	ntion P	rogr	am			
	Гуре	V	Vorking P	ressure		Test Pressure		ire	M	anufacturer	
A	nnular		5000			5	000			Shaffer	
best of m	y knowledge and certify that the	belief. Brilling pit will	be construc	and complete to th		OIL	, CO	NSERVA	TION DI	VISION	
NMOCD guidelines , a general permit , or an (attached) alternative OCD-approved plan						ved By:	Paul	Kautz			
	Name: Electro	nically filed	by Sarah J	ordan		Geolog					
Title: N	lanager					oved Dat		4/2011	Expiration	Date: 3/14/2013	
Email A	Address: sjorda	ın@nearburg.	com								
Date: 3	/11/2011	P	hone: 432-	686-8235	Conc	litions of	Appı	roval Attached			

Permit Conditions of Approval

Operator: NEARBURG PRODUCING CO, 15742 Well: HONEY 13 #001 API: 30-025-40083

OCD Reviewer	Condition
pkautz	Once the well is spud, to prevent ground water contamination through whole or partial conduits from the surface, the operator shall drill without interruption through the fresh water zone or zones and shall immediately set in cement the water protection string
pkautz	Will require administrative order for non-standard location

Permit Comments

Operator: NEARBURG PRODUCING CO, 15742 Well: HONEY 13 #001 API:

Created By	Comment	Comment Date
pkautz	Land P/P	3/14/2011
DMULL	OCD Hobbs office received form C-144. OCD Permit Number P1-02999.	3/14/2011

Form C-102 Permit 128602

District I

1625 N. French Dr., Hobbs, NM 88240 Phone:(505) 393-6161 Fax:(505) 393-0720

District II

1301 W. Grand Ave., Artesia, NM 88210 Phone: (505) 748-1283 Fax: (505) 748-9720

District III

1000 Rio Brazos Rd., Aztec, NM 87410 Phone:(505) 334-6178 Fax:(505) 334-6170

<u>District IV</u>

1220 S. St Francis Dr., Santa Fe, NM 87505 Phone:(505) 476-3470 Fax:(505) 476-3462

WELL LOCATION AND ACREAGE DEDICATION PLAT

State of New Mexico

Energy, Minerals and Natural Resources
Oil Conservation Division

1220 S. St Francis Dr.

Santa Fe, NM 87505

• • • • • • • • • • • • • • • • • • • •	DE DO CHILIOTTIATE	TIBILOS SABIOTICAS CONTRACTOR CON	· · · · · · · · · · · · · · · · · · ·
1. API Number	2. Pool Code 3. Pool 3		I Name
30-025-40083	33500 HUMBLE CITY;ST		STRAWN, SOUTH
4. Property Code 38534	5. Property Name HONEY 13		6. Well No. 001
7. OGRID No. 15742	8. Operator Name NEARBURG PRODUCING CO		9. Elevation 3724
	1. API Number 30-025-40083 4. Property Code 38534	1. API Number 2. Pool Code 30-025-40083 33500 4. Property Code 5. Prop 38534 HON 7. OGRID No. 8. Oper	30-025-40083 33500 HUMBLE CITY;\$ 4. Property Code 5. Property Name HONEY 13 7. OGRID No. 8. Operator Name

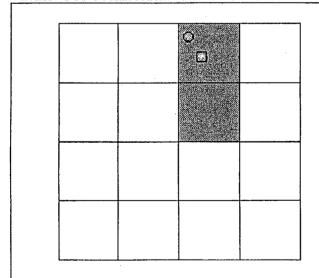
10. Surface Location

UL - Lot	Section	Township	Range	Lot Idn	Feet From	N/S Line	Feet From	E/W Line	County
В	13	17S	37E		280	N	2450	E	LEA

11. Bottom Hole Location If Different From Surface

UL - Lot	Section	Township	Range	Lot Id:	Feet From	N/S Line	Feet From	E/W Line	County
В	13	17S	37E	В	723	N	2149	Е	LEA
	cated Acres	13. 3	Joint or Infill		14. Consolidation	Code		15. Order No.	

NO ALLOWABLE WILL BE ASSIGNED TO THIS COMPLETION UNTIL ALL INTERESTS HAVE BEEN CONSOLIDATED OR A NON-STANDARD UNIT HAS BEEN APPROVED BY THE DIVISION



OPERATOR CERTIFICATION

I hereby certify that the information contained herein is true and complete to the best of my knowledge and belief, and that this organization either owns a working interest or unleased mineral interest in the land including the proposed bottom hole location(s) or has a right to drill this well at this location pursuant to a contract with an owner of such a mineral or working interest, or to a voluntary pooling agreement or a compulsory pooling order heretofore entered by the division.


E-Signed By: Sarah Jordan

Title: Manager
Date: 3/11/2011

SURVEYOR CERTIFICATION

I hereby certify that the well location shown on this plat was plotted from field notes of actual surveys made by me or under my supervision, and that the same is true and correct to the best of my belief.

Surveyed By: Ronald Eidson Date of Survey: 10/26/2010 Certificate Number: 3239



PETRA 3/15/2011 4:12:09 PM

STATE OF TEXAS)	
)	SS
COUNTY OF MIDLAND)	

AFFIDAVIT

- 1. My name is Bill Elton. I am a geologist for Nearburg Producing Company in the company's Midland, Texas office. I am familiar with the subject matter of this Application and am otherwise competent to testify to the matters set forth herein.
- 2. Nearburg Producing Company seeks approval of an unorthodox well location as follows:

Honey 13 Well No. 1 API No. 30-025-40083 280' FNL and 2450' FEL (B) (Surface) 723' FNL and 2149' FEL (B) (Bottom hole) Section 13, T17S, R37E Lea County, New Mexico

- 3. This well will be drilled to the Strawn formation. The applicable pool rules for the South Humble City-Strawn pool in this area provide that wells must be located within 150 feet of the center of a quarter-quarter section.
- 4. I have examined and geologic and geophysical data of the Strawn formation in the NE/4 of Section 13. The Strawn formation production in the area is typically from isolated algal mounds that are of limited areal extent. Based on my interpretation of the available data, I have concluded that a well drilled to the proposed bottom hole location will be better situated to more completely and efficiently recover Strawn formation reserves than would be likely if the well were drilled at a standard location. Further, because of the limited size of the isolated Strawn formation mound being targeted, the correlative rights of owners in the adjacent section are not likely to be impaired.

Bill Elton, GEOLOGIST

SUBSCRIBED AND SWORN before me on this Law of March, 2011.

NOTARY PUBLIC

My Commission expires:

September 30, 2012



Chesapeake Exploration, L.L.C. Attn: James W. Wimmler P.O. Box 18496 Oklahoma City, OK 73154

Norman M. Brewer 922 Boxwood Drive Lewisville, TX 75067

Betty A. Brewer 311 West Wheeler Breckenridge, TX 76424

Ann Alycin Hayes 1606 NW 31 Place Gainesville, FL 32605

Estate of John Elliott Hayes 1606 NW 31 Place Gainesville, FL 32605

Alice Katherine Brewer 310 Van Row Duncanville, TX 75116

Barbara L. DeVoss Junker P. O. Box 53546 Lubbock, TX 79454 John Nickson Beers and Marcelyn J. Beers, Co-Trustees Of the Beers Family Trust dated 8.21.2008 20579 Missionary Ridge Walnut, CA 91789

Martha Nickson Estate % Ned Nickson, Jr., Executor P.O. Box 1587 Denison, TX 75021

Joseph Richard Nickson And Guy Nickson, Co-Trustees Of the Joseph Richard Nickson Trust dated 12/15/1997 205 W. 19th Street New York, NY 10011

Katherine May Waldron Wilson 12215 Old Oaks Houston, TX 77024

STATE OF NEW MEXICO DEPARTMENT OF ENERGY, MINERALS AND NATURAL RESOURCES OIL CONSERVATION COMMISSION

IN THE MATTER OF THE ADMINISTRATIVE APPLICATION OF NEARBURG PRODUCING COMPANY FOR UNORTHODOX WELL LOCATION, LEA COUNTY, NEW MEXICO.

		AFFIDAVII
STATE OF NEW MEXICO)	
) ss.	
COUNTY OF SANTA FE)	

J. SCOTT HALL, attorney and authorized representative of Nearburg Producing Company, the Applicant herein, being first duly sworn, upon oath, states that the notice provisions of Rule 19.15.4.12 of the New Mexico Oil Conservation Division have been complied with, that Applicant has caused to be conducted a good faith diligent effort to find the correct addresses of all interested persons entitled to receive notice, as shown by Exhibit "A" attached hereto, and that pursuant to Rule 19.15.4.12, notice has been given at the correct addresses or last known addresses provided by such rule.

J. SCOTT HALL

J. SCOTT HALL

Notary Public

J. SCOTT HALL

J. SCOTT HALL

J. SCOTT HALL

Notary Public

EXHIBIT A

Chesapeake Exploration, L.L.C. Attn: James W. Wimmler P.O. Box 18496 Oklahoma City, OK 73154

Norman M. Brewer 922 Boxwood Drive Lewisville, TX 75067

Betty A. Brewer 311 West Wheeler Breckenridge, TX 76424

Ann Alycin Hayes 1606 NW 31 Place Gainesville, FL 32605

Estate of John Elliott Hayes 1606 NW 31 Place Gainesville, FL 32605

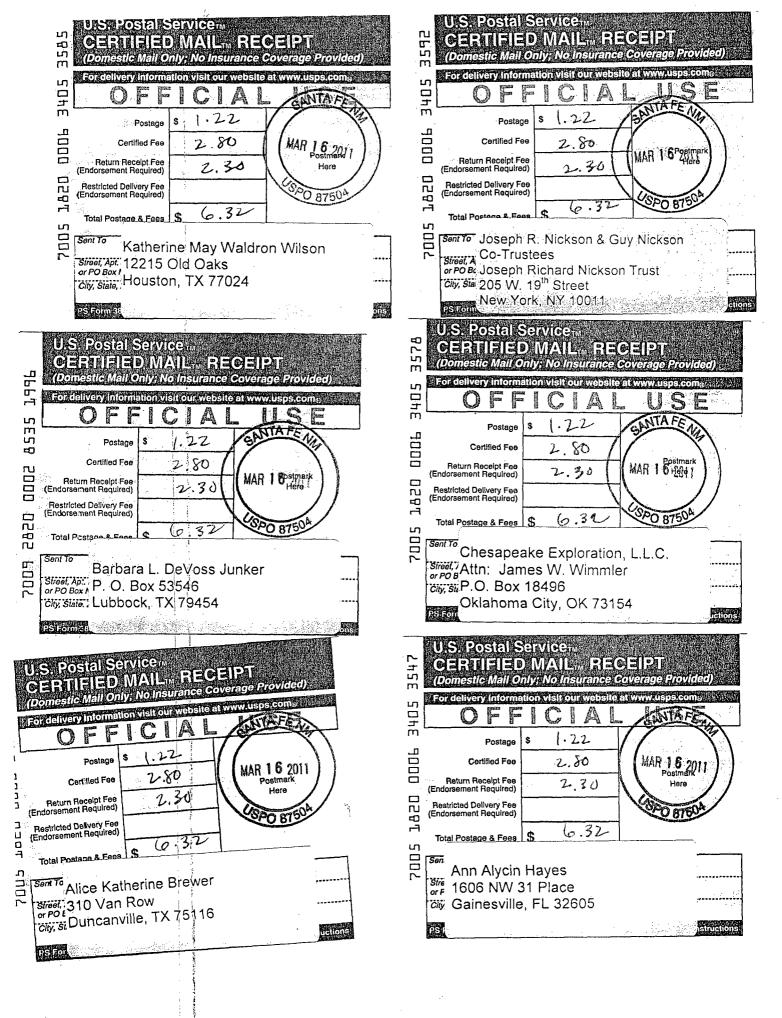
Alice Katherine Brewer 310 Van Row Duncanville, TX 75116

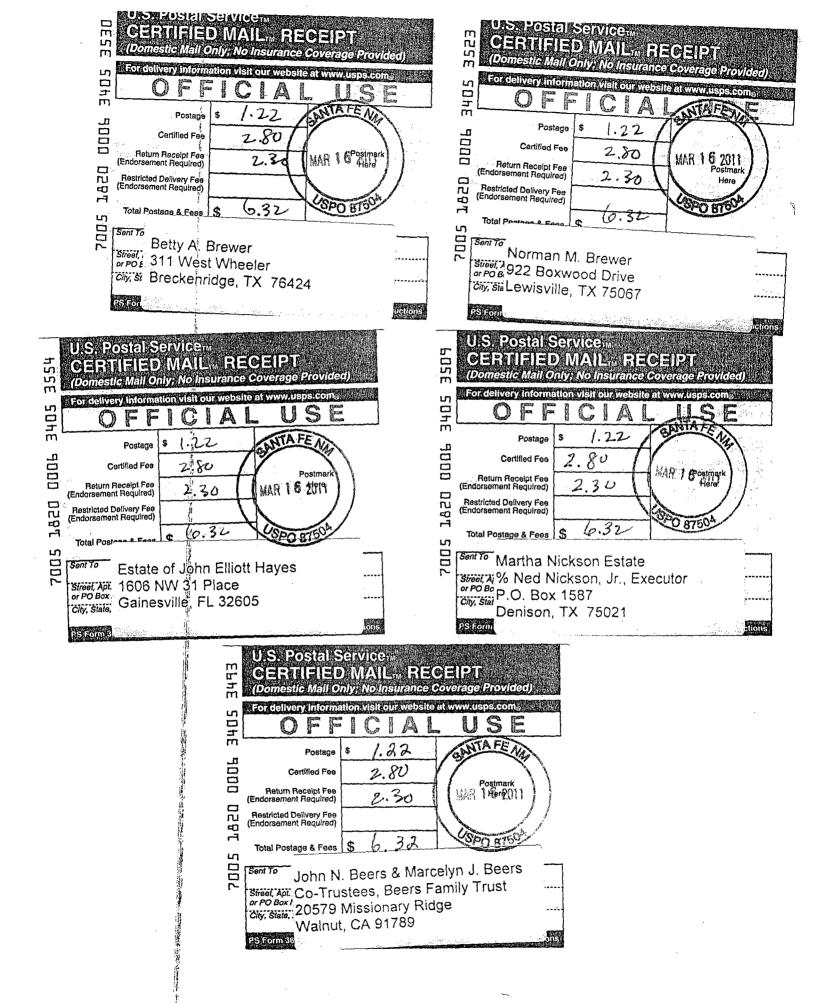
Barbara L. DeVoss Junker P. O. Box 53546 Lubbock, TX 79454 John Nickson Beers and Marcelyn J. Beers, Co-Trustees Of the Beers Family Trust dated 8/21/2008 20579 Missionary Ridge Walnut, CA 91789

Martha Nickson Estate % Ned Nickson, Jr., Executor P.O. Box 1587 Denison, TX 75021

Joseph Richard Nickson And Guy Nickson, Co-Trustees Of the Joseph Richard Nickson Trust dated 12/15/1997 205 W. 19th Street New York, NY 10011

Katherine May Waldron Wilson 12215 Old Oaks Houston, TX 77024







Office: (505) 986-2646
Email: shall@montand.com

Reply To:

Santa Fe Office

www.montand.com

March 16, 2011

Chesapeake Exploration, L.L.C. Attn: James W. Wimmler P.O. Box 18496 Oklahoma City, OK 73154 CERTIFIED MAIL
RETURN RECEIPT REQUESTED

Re:

Nearburg Producing Company

Request for Administrative Approval, Unorthodox Well Location

South Humble City-Strawn Pool (33500)

Honey 13 Well No. 1 API No. 30-025-40083 280' from the North line and 2450' from the East line (B) (Surface) 723' from the North line and 2149' from the East line (B) (Bottom hole) Section 13, T17S, R37E Lea County, New Mexico

Dear Mr. Wimmler:

Pursuant to New Mexico Oil Conservation Division (NMOCD) Rule 19.15.15.13 D, you are hereby notified that on March 16, 2011, Nearburg Producing Company made application to the NMOCD for administrative approval for an unorthodox well location for its Honey 13 Well No. 1 at the surface and bottom-hole locations reflected above for a well to be drilled to the Strawn formation, South Humble City-Strawn Pool, in Lea County, New Mexico. A copy of the application is enclosed.

As the owner of an interest that may be affected, you have the right to object to the application. To do so, you must file a written protest with the NMOCD within twenty days. Failure to do so will prevent you from challenging the matter at a later time. A letter of protest may be sent to the NMOCD at 1220 South St. Francis Drive, Santa Fe, New Mexico 87505.

REPLY TO:

325 Paseo de Peralta Santa Fe, New Mexico 87501 Telephone (505) 982-3873 • Fax (505) 982-4289

Post Office Box 2307 Santa Fe, New Mexico 87504-2307 6301 Indian School Road NE, Suite 400 Albuquerque, New Mexico 87110 Telephone (505) 884-4200 • Fax (505) 888-8929

Chesapeake Exploration, L.L.C. March 16, 2011 Page 2

262021

Should you consent to the application and the proposed unorthodox well location, you are requested to indicate your waiver of objection by signing where indicated below and then returning this letter to me at your earliest convenience.

Sincerely,

1. Scott Hall

JSH:kw

CONSENT:

Chesapeake Exploration, L.L.C.



Office: (505) 986-2646
Email: shall@montand.com
Reply To: Santa Fe Office

www.montand.com

March 16, 2011

Norman M. Brewer 922 Boxwood Drive Lewisville, TX 75067 CERTIFIED MAIL
RETURN RECEIPT REQUESTED

Re:

Nearburg Producing Company

Request for Administrative Approval, Unorthodox Well Location

South Humble City-Strawn Pool (33500)

Honey 13 Well No. 1 API No. 30-025-40083 280' from the North line and 2450' from the East line (B) (Surface) 723' from the North line and 2149' from the East line (B) (Bottom hole) Section 13, T17S, R37E Lea County, New Mexico

Dear Mr. Brewer:

Pursuant to New Mexico Oil Conservation Division (NMOCD) Rule 19.15.15.13 D, you are hereby notified that on March 16, 2011, Nearburg Producing Company made application to the NMOCD for administrative approval for an unorthodox well location for its Honey 13 Well No. 1 at the surface and bottom-hole locations reflected above for a well to be drilled to the Strawn formation, South Humble City-Strawn Pool, in Lea County, New Mexico. A copy of the application is enclosed.

As the owner of an interest that may be affected, you have the right to object to the application. To do so, you must file a written protest with the NMOCD within twenty days. Failure to do so will prevent you from challenging the matter at a later time. A letter of protest may be sent to the NMOCD at 1220 South St. Francis Drive, Santa Fe, New Mexico 87505.

REPLY TO:

325 Paseo de Peralta Santa Fe, New Mexico 87501 Telephone (505) 982-3873 • Fax (505) 982-4289

Post Office Box 2307 Santa Fe, New Mexico 87504-2307 6301 Indian School Road NE, Suite 400 Albuquerque, New Mexico 87110 Telephone (505) 884-4200 • Fax (505) 888-8929

Norman M. Brewer March 16, 2011 Page 2

262023

Should you consent to the application and the proposed unorthodox well location, you are requested to indicate your waiver of objection by signing where indicated below and then returning this letter to me at your earliest convenience.

Sincerely,

7. Such that the state of the st



Office: (505) 986-2646
Email: shall@montand.com
Reply To: Santa Fe Office

www.montand.com

March 16, 2011

Betty A. Brewer 311 West Wheeler Breckenridge, TX 76424 CERTIFIED MAIL
RETURN RECEIPT REQUESTED

Re:

Nearburg Producing Company

Request for Administrative Approval, Unorthodox Well Location

South Humble City-Strawn Pool (33500)

Honey 13 Well No. 1 API No. 30-025-40083 280' from the North line and 2450' from the East line (B) (Surface) 723' from the North line and 2149' from the East line (B) (Bottom hole) Section 13, T17S, R37E Lea County, New Mexico

Dear Ms. Brewer:

Pursuant to New Mexico Oil Conservation Division (NMOCD) Rule 19.15.15.13 D, you are hereby notified that on March 16, 2011, Nearburg Producing Company made application to the NMOCD for administrative approval for an unorthodox well location for its Honey 13 Well No. 1 at the surface and bottom-hole locations reflected above for a well to be drilled to the Strawn formation, South Humble City-Strawn Pool, in Lea County, New Mexico. A copy of the application is enclosed.

As the owner of an interest that may be affected, you have the right to object to the application. To do so, you must file a written protest with the NMOCD within twenty days. Failure to do so will prevent you from challenging the matter at a later time. A letter of protest may be sent to the NMOCD at 1220 South St. Francis Drive, Santa Fe, New Mexico 87505.

325 Paseo de Peralta Santa Fe, New Mexico 87501 Telephone (505) 982-3873 • Fax (505) 982-4289

Post Office Box 2307 Santa Fe, New Mexico 87504-2307 6301 Indian School Road NE, Suite 400 Albuquerque, New Mexico 87110 Telephone (505) 884-4200 • Fax (505) 888-8929

Betty A. Brewer March 16, 2011 Page 2

Should you consent to the application and the proposed unorthodox well location, you are requested to indicate your waiver of objection by signing where indicated below and then returning this letter to me at your earliest convenience.

Sincerely,

J. Scott Hall

1. I wen wall

JSH:kw

CONSENT:

Betty A. Brewer



Office: (505) 986-2646 Email: shall@montand.com

Santa Fe Office Reply To:

www.montand.com

March 16, 2011

Ann Alycin Hayes 1606 NW 31 Place Gainesville, FL 32605 **CERTIFIED MAIL** RETURN RECEIPT REQUESTED

Re:

Nearburg Producing Company

Request for Administrative Approval, Unorthodox Well Location

South Humble City-Strawn Pool (33500)

Honey 13 Well No. 1 API No. 30-025-40083 280' from the North line and 2450' from the East line (B) (Surface) 723' from the North line and 2149' from the East line (B) (Bottom hole) **Section 13, T17S, R37E** Lea County, New Mexico

Dear Ms. Hayes:

Pursuant to New Mexico Oil Conservation Division (NMOCD) Rule 19.15.15.13 D, you are hereby notified that on March 16, 2011, Nearburg Producing Company made application to the NMOCD for administrative approval for an unorthodox well location for its Honey 13 Well No. 1 at the surface and bottom-hole locations reflected above for a well to be drilled to the Strawn formation, South Humble City-Strawn Pool, in Lea County, New Mexico. A copy of the application is enclosed.

As the owner of an interest that may be affected, you have the right to object to the application. To do so, you must file a written protest with the NMOCD within twenty days. Failure to do so will prevent you from challenging the matter at a later time. A letter of protest may be sent to the NMOCD at 1220 South St. Francis Drive, Santa Fe, New Mexico 87505.

325 Paseo de Peralta Santa Fe, New Mexico 87501 Telephone (505) 982-3873 • Fax (505) 982-4289

Post Office Box 2307 Santa Fe, New Mexico 87504-2307 6301 Indian School Road NE, Suite 400 Albuquerque, New Mexico 87110 Telephone (505) 884-4200 • Fax (505) 888-8929

Ann Alycin Hayes March 16, 2011 Page 2

Should you consent to the application and the proposed unorthodox well location, you are requested to indicate your waiver of objection by signing where indicated below and then returning this letter to me at your earliest convenience.

7. Sum-dall

J. Scott Hall

JSH:kw

CONSENT:

Ann Alycin Hayes



Office: (505) 986-2646 Email: shall@montand.com Santa Fe Office

Reply To:

www.montand.com

March 16, 2011

Estate of John Elliott Haves 1606 NW 31 Place Gainesville, FL 32605

CERTIFIED MAIL RETURN RECEIPT REQUESTED

Re:

Nearburg Producing Company

Request for Administrative Approval, Unorthodox Well Location

South Humble City-Strawn Pool (33500)

Honey 13 Well No. 1 API No. 30-025-40083

280' from the North line and 2450' from the East line (B) (Surface)

723' from the North line and 2149' from the East line (B) (Bottom hole)

Section 13, T17S, R37E Lea County, New Mexico

Dear Sir or Madam:

Pursuant to New Mexico Oil Conservation Division (NMOCD) Rule 19.15.15.13 D, you are hereby notified that on March 16, 2011, Nearburg Producing Company made application to the NMOCD for administrative approval for an unorthodox well location for its Honey 13 Well No. 1 at the surface and bottom-hole locations reflected above for a well to be drilled to the Strawn formation, South Humble City-Strawn Pool, in Lea County, New Mexico. A copy of the application is enclosed.

As the owner of an interest that may be affected, you have the right to object to the application. To do so, you must file a written protest with the NMOCD within twenty days. Failure to do so will prevent you from challenging the matter at a later time. A letter of protest may be sent to the NMOCD at 1220 South St. Francis Drive, Santa Fe, New Mexico 87505.

REPLY TO:

325 Paseo de Peralta Santa Fe, New Mexico 87501 Telephone (505) 982-3873 • Fax (505) 982-4289

Post Office Box 2307 Santa Fe, New Mexico 87504-2307 6301 Indian School Road NE, Suite 400 Albuquerque, New Mexico 87110 Telephone (505) 884-4200 • Fax (505) 888-8929

Estate of John Elliott Hayes March 16, 2011 Page 2

262042

Should you consent to the application and the proposed unorthodox well location, you are requested to indicate your waiver of objection by signing where indicated below and then returning this letter to me at your earliest convenience.

	Sincerely,
	1.5 min
	J. Scott Hall
JSH:kw	
CONSENT:	•
CONSENT.	
Estate of John Elliott Hayes	
Ву	



Office: (505) 986-2646
Email: shall@montand.com
Reply To: Santa Fe Office

www.montand.com

March 16, 2011

Alice Katherine Brewer 310 Van Row Duncanville, TX 75116 CERTIFIED MAIL
RETURN RECEIPT REQUESTED

Re:

Nearburg Producing Company

Request for Administrative Approval, Unorthodox Well Location

South Humble City-Strawn Pool (33500)

Honey 13 Well No. 1 API No. 30-025-40083 280' from the North line and 2450' from the East line (B) (Surface) 723' from the North line and 2149' from the East line (B) (Bottom hole) Section 13, T17S, R37E Lea County, New Mexico

Dear Ms. Brewer:

Pursuant to New Mexico Oil Conservation Division (NMOCD) Rule 19.15.15.13 D, you are hereby notified that on March 16, 2011, Nearburg Producing Company made application to the NMOCD for administrative approval for an unorthodox well location for its Honey 13 Well No. 1 at the surface and bottom-hole locations reflected above for a well to be drilled to the Strawn formation, South Humble City-Strawn Pool, in Lea County, New Mexico. A copy of the application is enclosed.

As the owner of an interest that may be affected, you have the right to object to the application. To do so, you must file a written protest with the NMOCD within twenty days. Failure to do so will prevent you from challenging the matter at a later time. A letter of protest may be sent to the NMOCD at 1220 South St. Francis Drive, Santa Fe, New Mexico 87505.

REPLY TO:

325 Paseo de Peralta Santa Fe, New Mexico 87501 Telephone (505) 982-3873 • Fax (505) 982-4289

Post Office Box 2307 Santa Fe, New Mexico 87504-2307 6301 Indian School Road NE, Suite 400 Albuquerque, New Mexico 87110 Telephone (505) 884-4200 • Fax (505) 888-8929

Alice Katherine Brewer March 16, 2011 Page 2

262047

Should you consent to the application and the proposed unorthodox well location, you are requested to indicate your waiver of objection by signing where indicated below and then returning this letter to me at your earliest convenience.

Sincerely,

1. 1 wir well

J. Scott Hall

JSH:kw

CONSENT:

Alice Katherine Brewer



Office: (505) 986-2646 Email: shall@montand.com Reply To: Santa Fe Office

www.montand.com

March 16, 2011

Barbara L. DeVoss Junker P. O. Box 53546 Lubbock, TX 79454

CERTIFIED MAIL
RETURN RECEIPT REQUESTED

Re:

Nearburg Producing Company

Request for Administrative Approval, Unorthodox Well Location

South Humble City-Strawn Pool (33500)

Honey 13 Well No. 1 API No. 30-025-40083

280' from the North line and 2450' from the East line (B) (Surface)

723' from the North line and 2149' from the East line (B) (Bottom hole)

Section 13, T17S, R37E Lea County, New Mexico

Dear Ms. Junker:

Pursuant to New Mexico Oil Conservation Division (NMOCD) Rule 19.15.15.13 D, you are hereby notified that on March 16, 2011, Nearburg Producing Company made application to the NMOCD for administrative approval for an unorthodox well location for its Honey 13 Well No. 1 at the surface and bottom-hole locations reflected above for a well to be drilled to the Strawn formation, South Humble City-Strawn Pool, in Lea County, New Mexico. A copy of the application is enclosed.

As the owner of an interest that may be affected, you have the right to object to the application. To do so, you must file a written protest with the NMOCD within twenty days. Failure to do so will prevent you from challenging the matter at a later time. A letter of protest may be sent to the NMOCD at 1220 South St. Francis Drive, Santa Fe, New Mexico 87505.

REPLY TO:

325 Paseo de Peralta Santa Fe, New Mexico 87501 Telephone (505) 982-3873 • Fax (505) 982-4289

Post Office Box 2307 Santa Fe, New Mexico 87504-2307 6301 Indian School Road NE, Suite 400 Albuquerque, New Mexico 87110 Telephone (505) 884-4200 • Fax (505) 888-8929

Barbara L. DeVoss Junker March 16, 2011 Page 2

Should you consent to the application and the proposed unorthodox well location, you are requested to indicate your waiver of objection by signing where indicated below and then returning this letter to me at your earliest convenience.

7. Swindel

J. Scott Hall

JSH:kw

CONSENT:

Barbara L. DeVoss Junker



Office: (505) 986-2646
Email: shall@montand.com
Reply To: Santa Fe Office

www.montand.com

March 16, 2011

John Nickson Beers and Marcelyn J. Beers, Co-Trustees Of the Beers Family Trust dated 8/21/2008 20579 Missionary Ridge Walnut, CA 91789 CERTIFIED MAIL
RETURN RECEIPT REQUESTED

Re: Nearburg Producing Company

Request for Administrative Approval, Unorthodox Well Location

South Humble City-Strawn Pool (33500)

Honey 13 Well No. 1 API No. 30-025-40083 280' from the North line and 2450' from the East line (B) (Surface) 723' from the North line and 2149' from the East line (B) (Bottom hole) Section 13, T17S, R37E Lea County, New Mexico

Dear Ms. Beers and Mr. Beers:

Pursuant to New Mexico Oil Conservation Division (NMOCD) Rule 19.15.15.13 D, you are hereby notified that on March 16, 2011, Nearburg Producing Company made application to the NMOCD for administrative approval for an unorthodox well location for its Honey 13 Well No. 1 at the surface and bottom-hole locations reflected above for a well to be drilled to the Strawn formation, South Humble City-Strawn Pool, in Lea County, New Mexico. A copy of the application is enclosed.

As the owner of an interest that may be affected, you have the right to object to the application. To do so, you must file a written protest with the NMOCD within twenty days. Failure to do so will prevent you from challenging the matter at a later time. A letter of protest may be sent to the NMOCD at 1220 South St. Francis Drive, Santa Fe, New Mexico 87505.

REPLY TO:

325 Paseo de Peralta Santa Fe, New Mexico 87501 Telephone (505) 982-3873 • Fax (505) 982-4289

Post Office Box 2307 Santa Fe, New Mexico 87504-2307 6301 Indian School Road NE, Suite 400 Albuquerque, New Mexico 87110 Telephone (505) 884-4200 • Fax (505) 888-8929

John Nickson Beers and Marcelyn J. Beers March 16, 2011 Page 2

262157

Should you consent to the application and the proposed unorthodox well location, you are requested to indicate your waiver of objection by signing where indicated below and then returning this letter to me at your earliest convenience.

Sincerely,

J. Scott Hall

JSH:kw

CONSENT:
The Beers Family Trust

By ______
John Nickson Beers, Co-Trustee

By ______
Marcelyn J. Beers, Co-Trustee



Office: (505) 986-2646 Email: shall@montand.com Reply To: Santa Fe Office

www.montand.com

March 16, 2011

Martha Nickson Estate c/o Ned Nickson, Jr., Executor P.O. Box 1587 Denison, TX 75021 CERTIFIED MAIL
RETURN RECEIPT REQUESTED

Re: Nearburg Producing Company

Request for Administrative Approval, Unorthodox Well Location

South Humble City-Strawn Pool (33500)

Honey 13 Well No. 1 API No. 30-025-40083 280' from the North line and 2450' from the East line (B) (Surface) 723' from the North line and 2149' from the East line (B) (Bottom hole) Section 13, T17S, R37E Lea County, New Mexico

Dear Mr. Nickson:

Pursuant to New Mexico Oil Conservation Division (NMOCD) Rule 19.15.15.13 D, you are hereby notified that on March 16, 2011, Nearburg Producing Company made application to the NMOCD for administrative approval for an unorthodox well location for its Honey 13 Well No. 1 at the surface and bottom-hole locations reflected above for a well to be drilled to the Strawn formation, South Humble City-Strawn Pool, in Lea County, New Mexico. A copy of the application is enclosed.

As the owner of an interest that may be affected, you have the right to object to the application. To do so, you must file a written protest with the NMOCD within twenty days. Failure to do so will prevent you from challenging the matter at a later time. A letter of protest may be sent to the NMOCD at 1220 South St. Francis Drive, Santa Fe, New Mexico 87505.

REPLY TO:

325 Paseo de Peralta Santa Fe, New Mexico 87501 Telephone (505) 982-3873 • Fax (505) 982-4289

Post Office Box 2307 Santa Fe, New Mexico 87504-2307 6301 Indian School Road NE, Suite 400 Albuquerque, New Mexico 87110 Telephone (505) 884-4200 • Fax (505) 888-8929

Martha Nickson Estate March 16, 2011 Page 2

262166

Should you consent to the application and the proposed unorthodox well location, you are requested to indicate your waiver of objection by signing where indicated below and then returning this letter to me at your earliest convenience.

Sincerely,

1. Swirdell

J. Scott Hall

JSH:kw

CONSENT:

Martha Nickson Estate

By ______

Ned Nickson, Jr., Executor



Office: (505) 986-2646
Email: shall@montand.com
Reply To: Santa Fe Office

www.montand.com

March 16, 2011

Joseph Richard Nickson and Guy Nickson, Co-Trustees Of the Joseph Richard Nickson Trust dated 12/15/1997 205 W. 19th Street New York, NY 10011 CERTIFIED MAIL
RETURN RECEIPT REQUESTED

Re: Nearburg Producing Company

Request for Administrative Approval, Unorthodox Well Location South Humble City-Strawn Pool (33500)

Honey 13 Well No. 1 API No. 30-025-40083 280' from the North line and 2450' from the East line (B) (Surface) 723' from the North line and 2149' from the East line (B) (Bottom hole) Section 13, T17S, R37E Lea County, New Mexico

Dear Messrs, Nickson:

Pursuant to New Mexico Oil Conservation Division (NMOCD) Rule 19.15.15.13 D, you are hereby notified that on March 16, 2011, Nearburg Producing Company made application to the NMOCD for administrative approval for an unorthodox well location for its Honey 13 Well No. 1 at the surface and bottom-hole locations reflected above for a well to be drilled to the Strawn formation, South Humble City-Strawn Pool, in Lea County, New Mexico. A copy of the application is enclosed.

As the owner of an interest that may be affected, you have the right to object to the application. To do so, you must file a written protest with the NMOCD within twenty days. Failure to do so will prevent you from challenging the matter at a later time. A letter of protest may be sent to the NMOCD at 1220 South St. Francis Drive, Santa Fe, New Mexico 87505.

REPLY TO:

325 Paseo de Peralta Santa Fe, New Mexico 87501 Telephone (505) 982-3873 • Fax (505) 982-4289

Post Office Box 2307 Santa Fe, New Mexico 87504-2307 6301 Indian School Road NE, Suite 400 Albuquerque, New Mexico 87110 Telephone (505) 884-4200 • Fax (505) 888-8929

Joseph Richard Nickson Trust March 16, 2011 Page 2

Should you consent to the application and the proposed unorthodox well location, you are requested to indicate your waiver of objection by signing where indicated below and then returning this letter to me at your earliest convenience.

Sincerely,

J. Scott Hall

JSH:kw

CONSENT:
Joseph Richard NicksonTrust

By _______
Joseph Richard Nickson, Co-Trustee

By ______
Guy Nickson, Co-Trustee



Office: (505) 986-2646
Email: shall@montand.com
Reply To: Santa Fe Office

www.montand.com

March 16, 2011

Katherine May Waldron Wilson 12215 Old Oaks Houston, TX 77024 CERTIFIED MAIL
RETURN RECEIPT REQUESTED

Re: Neart

Nearburg Producing Company

Request for Administrative Approval, Unorthodox Well Location

South Humble City-Strawn Pool (33500)

Honey 13 Well No. 1 API No. 30-025-40083 280' from the North line and 2450' from the East line (B) (Surface) 723' from the North line and 2149' from the East line (B) (Bottom hole) Section 13, T17S, R37E Lea County, New Mexico

Dear Ms. Wilson:

Pursuant to New Mexico Oil Conservation Division (NMOCD) Rule 19.15.15.13 D, you are hereby notified that on March 16, 2011, Nearburg Producing Company made application to the NMOCD for administrative approval for an unorthodox well location for its Honey 13 Well No. 1 at the surface and bottom-hole locations reflected above for a well to be drilled to the Strawn formation, South Humble City-Strawn Pool, in Lea County, New Mexico. A copy of the application is enclosed.

As the owner of an interest that may be affected, you have the right to object to the application. To do so, you must file a written protest with the NMOCD within twenty days. Failure to do so will prevent you from challenging the matter at a later time. A letter of protest may be sent to the NMOCD at 1220 South St. Francis Drive, Santa Fe, New Mexico 87505.

REPLY TO:

325 Paseo de Peralta Santa Fe, New Mexico 87501 Telephone (505) 982-3873 • Fax (505) 982-4289

Post Office Box 2307 Santa Fe, New Mexico 87504-2307 6301 Indian School Road NE, Suite 400 Albuquerque, New Mexico 87110 Telephone (505) 884-4200 • Fax (505) 888-8929

Katherine May Waldron Wilson March 16, 2011 Page 2

Should you consent to the application and the proposed unorthodox well location, you are requested to indicate your waiver of objection by signing where indicated below and then returning this letter to me at your earliest convenience.

Sincerely,

J. Scott Hall

1. Sou lall

JSH:kw

CONSENT:

Katherine May Waldron Wilson



Office: (505) 986-2646

Email: shall@mbntand.com/--) () () Reply To: Santa Fel Office ()

www.montand.com

2011 HAR 22 A 11: 47

March 22, 2011

Mr. David Brooks New Mexico Oil Conservation Division 1220 S. St. Francis Drive Santa Fe, NM 87505

Hand Delivered

Re: Nearburg Producing Company

Request for Administrative Approval, Unorthodox Well Location

South Humble City-Strawn Pool (33500)

Honey 13 Well No. 1 API No. (pending)

280' FNL and 2450' FEL (B) (Surface)

723' FNL and 2149' FEL (B) (Bottom hole)

Section 13, T17S, R37E Lea County, New Mexico

Dear Mr. Brooks:

Nearburg Producing Company has been able to obtain consents from the working interest owner and from each of the unleased mineral interest owners in the 80 acres immediately adjoining the unit for the above-referenced unorthodox location. Copies of these consents are enclosed. Please note that on the list of affected persons receiving notice, the interest shown for the Estate of John Elliott Hayes is now owned by Ann Alycin Hayes.

This will allow the application to proceed to approval under the provisions of rule 19.15.15.13 D.

Very truly yours,

MONTGOMERY & ANDREWS, P. A.

1. I wan dall

J. Scott Hall

JSH:kw Enclosure

Ken Dixon CC:

00262456

REPLY TO:

325 Paseo de Peralta Santa Fe, New Mexico 87501 Telephone (505) 982-3873 • Fax (505) 982-4289

Post Office Box 2307 Santa Fe, New Mexico 87504-2307 6301 Indian School Road NE, Suite 400 Albuquerque, New Mexico 87110 Telephone (505) 884-4200 • Fax (505) 888-8929



Office: (505) 986-2646
Email: shall@montand.com
Reply To: Santa Fe Office

www.montand.com

March 16, 2011

Joseph Richard Nickson and Guy Nickson, Co-Trustees Of the Joseph Richard Nickson Trust dated 12/15/1997 205 W. 19th Street New York, NY 10011 CERTIFIED MAIL
RETURN RECEIPT REQUESTED

Re:

Nearburg Producing Company

Request for Administrative Approval, Unorthodox Well Location South Humble City-Strawn Pool (33500)

Honey 13 Well No. 1
API No. 30-025-40083
280' from the North line and 2450' from the East line (B) (Surface)
723' from the North line and 2149' from the East line (B) (Bottom hole)
Section 13, T17S, R37E
Lea County, New Mexico

Dear Messrs, Nickson:

Pursuant to New Mexico Oil Conservation Division (NMOCD) Rule 19.15.15.13 D, you are hereby notified that on March 16, 2011, Nearburg Producing Company made application to the NMOCD for administrative approval for an unorthodox well location for its Honey 13 Well No. 1 at the surface and bottom-hole locations reflected above for a well to be drilled to the Strawn formation, South Humble City-Strawn Pool, in Lea County, New Mexico. A copy of the application is enclosed.

As the owner of an interest that may be affected, you have the right to object to the application. To do so, you must file a written protest with the NMOCD within twenty days. Failure to do so will prevent you from challenging the matter at a later time. A letter of protest may be sent to the NMOCD at 1220 South St. Francis Drive, Santa Fe, New Mexico 87505.

REPLY TO:

325 Peseo de Peralta Santa Fe, New Mexico 87501 Telephone (505) 982-3873 • Fax (505) 982-4289

Post Office Box 2307 Santa Fe, New Mexico 87504-2307 6301 Indian School Road NE, Suite 400 Albuquerque, New Mexico 87110 Telephone (505) 884-4200 • Fex (505) 888-8929

Joseph Richard Nickson Trust March 16, 2011 Page 2

Should you consent to the application and the proposed unorthodox well location, you are requested to indicate your waiver of objection by signing where indicated below and then returning this letter to me at your earliest convenience.

Sincerely,

J. Scott Hall

7. I wer tall

JSH:kw

CONSENT:

Joseph Richard NicksonTrust

Вγ

loseph Richard Nickson, Co-Trustee

Bv

Guy Nickson, Co-Trustee



Office: (505) 986-2646
Email: shall@montand.com
Reply To: Santa Fe Office

www.montand.com

March 16, 2011

John Nickson Beers and Marcelyn J. Beers, Co-Trustees Of the Beers Family Trust dated 8/21/2008 20579 Missionary Ridge Walnut, CA 91789 CERTIFIED MAIL
RETURN RECEIPT REQUESTED

Re:

Nearburg Producing Company

Request for Administrative Approval, Unorthodox Well Location

South Humble City-Strawn Pool (33500)

Honey 13 Well No. 1 API No. 30-025-40083 280' from the North line and 2450' from the East line (B) (Surface) 723' from the North line and 2149' from the East line (B) (Bottom hole) Section 13, T17S, R37E Lea County, New Mexico

Dear Ms. Beers and Mr. Beers:

Pursuant to New Mexico Oil Conservation Division (NMOCD) Rule 19.15.15.13 D, you are hereby notified that on March 16, 2011, Nearburg Producing Company made application to the NMOCD for administrative approval for an unorthodox well location for its Honey 13 Well No. 1 at the surface and bottom-hole locations reflected above for a well to be drilled to the Strawn formation, South Humble City-Strawn Pool, in Lea County, New Mexico. A copy of the application is enclosed.

As the owner of an interest that may be affected, you have the right to object to the application. To do so, you must file a written protest with the NMOCD within twenty days. Failure to do so will prevent you from challenging the matter at a later time. A letter of protest may be sent to the NMOCD at 1220 South St. Francis Drive, Santa Fe, New Mexico 87505.

REPLY TO:

325 Paseo de Peralta Santa Fe, New Mexico 87501 Telephone (505) 982-3873 • Fax (505) 982-4289

Post Office Box 2307 Santa Fe, New Mexico 87504-2307 6301 Indian School Road NE, Suite 400 Albuquerque, New Mexico 87110 Telephone (505) 884-4200 • Fax (505) 888-8929

John Nickson Beers and Marcelyn J. Beers March 16, 2011 Page 2

Should you consent to the application and the proposed unorthodox well location, you are requested to indicate your waiver of objection by signing where indicated below and then returning this letter to me at your earliest convenience.

Sincerely,

1. I wan dall

J. Scott Half

JSH:kw

CONSENT:

The Beers Family Trust

By John Nickson Beers, Co-Trustee

Bymandley A Den 2/17/2011 Marcelyn J. Beers, Co-Trustee



J. SCOTT HALL Office: (505) 986-2646

Email: shall@montand.com
Reply To: Santa Fe Office

www.montand.com

March 16, 2011

Barbara L. DeVoss Junker P. O. Box 53546 Lubbock, TX 79454 CERTIFIED MAIL
RETURN RECEIPT REQUESTED

Re: Nearburg Producing Company

Request for Administrative Approval, Unorthodox Well Location

South Humble City-Strawn Pool (33500)

Honey 13 Well No. 1 API No. 30-025-40083

280' from the North line and 2450' from the East line (B) (Surface)

723' from the North line and 2149' from the East line (B) (Bottom hole)

Section 13, T17S, R37E Lea County, New Mexico

Dear Ms. Junker:

Pursuant to New Mexico Oil Conservation Division (NMOCD) Rule 19.15.15.13 D, you are hereby notified that on March 16, 2011, Nearburg Producing Company made application to the NMOCD for administrative approval for an unorthodox well location for its Honey 13 Well No. 1 at the surface and bottom-hole locations reflected above for a well to be drilled to the Strawn formation, South Humble City-Strawn Pool, in Lea County, New Mexico. A copy of the application is enclosed.

As the owner of an interest that may be affected, you have the right to object to the application. To do so, you must file a written protest with the NMOCD within twenty days. Failure to do so will prevent you from challenging the matter at a later time. A letter of protest may be sent to the NMOCD at 1220 South St. Francis Drive, Santa Fe, New Mexico 87505.

REPLY TO:

325 Paseo de Peralta Santa Fe, New Mexico 87501 Telephone (505) 982-3873 • Fax (505) 982-4289

Post Office Box 2307 Santa Fe, New Mexico 87504-2307 6301 Indian School Road NE, Suite 400 Albuquerque, New Mexico 87110 Telephone (505) 884-4200 • Fax (505) 888-8929

Barbara L. DeVoss Junker March 16, 2011 Page 2

Should you consent to the application and the proposed unorthodox well location, you are requested to indicate your waiver of objection by signing where indicated below and then returning this letter to me at your earliest convenience.

Sincerely,

7. Score Hall

JSH:kw

CONSENT:

Barbara K. DeVoss Junker



Office: (505) 986-2646 Email: shall@montand.com Reply To: Santa Fe Office

www.montand.com

March 16, 2011

Chesapeake Exploration, L.L.C. Attn: James W. Wimmler P.O. Box 18496 Oklahoma City, OK 73154 CERTIFIED MAIL
RETURN RECEIPT REQUESTED

Re: N

Nearburg Producing Company

Request for Administrative Approval, Unorthodox Well Location

South Humble City-Strawn Pool (33500)

Honey 13 Well No. 1
API No. 30-025-40083
280' from the North line and 2450' from the East line (B) (Surface)
723' from the North line and 2149' from the East line (B) (Bottom hole)
Section 13, T17S, R37E
Lea County, New Mexico

Dear Mr. Wimmler:

Pursuant to New Mexico Oil Conservation Division (NMOCD) Rule 19.15.15.13 D, you are hereby notified that on March 16, 2011, Nearburg Producing Company made application to the NMOCD for administrative approval for an unorthodox well location for its Honey 13 Well No. 1 at the surface and bottom-hole locations reflected above for a well to be drilled to the Strawn formation, South Humble City-Strawn Pool, in Lea County, New Mexico. A copy of the application is enclosed.

As the owner of an interest that may be affected, you have the right to object to the application. To do so, you must file a written protest with the NMOCD within twenty days. Failure to do so will prevent you from challenging the matter at a later time. A letter of protest may be sent to the NMOCD at 1220 South St. Francis Drive, Santa Fe, New Mexico 87505.

REPLY TO:

325 Paseo de Peralta Santa Fe, New Mexico 87501 Telephone (505) 982-3873 • Fax (505) 982-4289

Post Office Box 2307 Santa Fe, New Mexico 87504-2307 6301 Indian School Road NE, Suite 400 Albuquerque, New Mexico 87110 Telephone (505) 884-4200 • Fax (505) 888-8929

Chesapeake Exploration, L.L.C. March 16, 2011 Page 2

Should you consent to the application and the proposed unorthodox well location, you are requested to indicate your waiver of objection by signing where indicated below and then returning this letter to me at your earliest convenience.

Sincerely.

J. Scott Hall

1. I won well

JSH:kw

CONSENT:

 $\label{eq:chesapeake} \textbf{Chesapeake exploration}, \textbf{L.L.C.}$

an Oklahoma limited liability company

By: Dave Bolton, Land Manager - Permian



J. SCOTT HALL
Office: (505) 986-2646
Email: shail@montand.com
Reply To: Santa Fe Office
www.montand.com

 $\pi_{i}(x) \approx \chi^{2}(1) + \chi^{2}(x) + \chi^{2}(1) + \chi^{2}(1)$

March 16, 2011

Charles Wilson, Individually, and as Independent Executor of the Estate of Katherine May Waldron Wilson 12215 Old Oaks Houston, TX 77024

CERTIFIED MAIL
RETURN RECEIPT REQUESTED

Re:

Nearburg Producing Company

Request for Administrative Approval, Unorthodox Well Location South Humble City-Strawn Pool (33500)

Honey 13 Well No. 1
API No. 30-025-40083
280' from the North line and 2450' from the East line (B) (Surface)
723' from the North line and 2149' from the East line (B) (Bottom hole)
Section 13, T17S, R37E
Lea County, New Mexico

Dear Mr. Wilson:

Pursuant to New Mexico Oil Conservation Division (NMOCD) Rule 19.15.15.13 D, you are hereby notified that on March 16, 2011, Nearburg Producing Company made application to the NMOCD for administrative approval for an unorthodox well location for its Honey 13 Well No. 1 at the surface and bottom-hole locations reflected above for a well to be drilled to the Strawn formation, South Humble City-Strawn Pool, in Lea County, New Mexico. A copy of the application is enclosed.

As the owner of an interest that may be affected, you have the right to object to the application. To do so, you must file a written protest with the NMOCD within twenty days. Failure to do so will prevent you from challenging the matter at a later time. A letter of protest may be sent to the NMOCD at 1220 South St. Francis Drive, Santa Fe, New Mexico 87505.

REPLY TO:

325 Paseo de Peralta Santa Fe, New Mexico 87501 Telephone (505) 982-3873 - Fax (505) 982-4289

Post Office Box 2307 Senta Fo, New Mexico 87504-2307 6301 Indian School Road NE, Suite 400 Albuquerque, New Mexico 87110 Telephone (505) 884-4200 • Fax (505) 888-8929

Estate of Katherine May Waldron Wilson March 16, 2011 Page 2

Should you consent to the application and the proposed unorthodox well location, you are requested to indicate your waiver of objection by signing where indicated below and then returning this letter to me at your earliest convenience.

Sincerely,

J. Scott Hall

JSH:kw Enclosure

CONSENT:

Estate of Katherine May Waldron Wilson

Charles Wilson, Independent Executor



Office: (505) 986-2646
Email: shall@montand.com
Reply To: Santa Fe Office

www.montand.com

March 16, 2011

Alice Katherine Brewer 310 Van Row Duncanville, TX 75116 CERTIFIED MAIL
RETURN RECEIPT REQUESTED

Re: Nearburg Producing Company

Request for Administrative Approval, Unorthodox Well Location

South Humble City-Strawn Pool (33500)

Honey 13 Well No. 1
API No. 30-025-40083
280' from the North line and 2450' from the East line (B) (Surface)
723' from the North line and 2149' from the East line (B) (Bottom hole)
Section 13, T17S, R37E
Lea County, New Mexico

Dear Ms. Brewer:

Pursuant to New Mexico Oil Conservation Division (NMOCD) Rule 19.15.15.13 D, you are hereby notified that on March 16, 2011, Nearburg Producing Company made application to the NMOCD for administrative approval for an unorthodox well location for its Honey 13 Well No. 1 at the surface and bottom-hole locations reflected above for a well to be drilled to the Strawn formation, South Humble City-Strawn Pool, in Lea County, New Mexico. A copy of the application is enclosed.

As the owner of an interest that may be affected, you have the right to object to the application. To do so, you must file a written protest with the NMOCD within twenty days. Failure to do so will prevent you from challenging the matter at a later time. A letter of protest may be sent to the NMOCD at 1220 South St. Francis Drive, Santa Fe, New Mexico 87505.

REPLY TO:

325 Paseo de Peralta Santa Fe, New Mexico 87501 Telephone (505) 982-3873 • Fax (505) 982-4289

Post Office Box 2307 Santa Fe, New Mexico 87504-2307 6301 Indian School Road NE, Suite 400 Albuquerque, New Mexico 87110 Telephone (505) 884-4200 • Fax (505) 888-8929

Alice Katherine Brewer March 16, 2011 Page 2

Should you consent to the application and the proposed unorthodox well location, you are requested to indicate your waiver of objection by signing where indicated below and then returning this letter to me at your earliest convenience.

Sincerely,

1. I wur real

J. Scott Hall

JSH:kw

CONSENT:

Alice Kathérine Brewer



J. SCOTT HALL
Office: (505) 986-2646
Email: shall@montand.com
Reply To: Santa Fe Office

www.montand.com

March 16, 2011

Betty A. Brewer 311 West Wheeler Breckenridge, TX 76424 CERTIFIED MAIL
RETURN RECEIPT REQUESTED

Re: Nearburg Producing Company

Request for Administrative Approval, Unorthodox Well Location

South Humble City-Strawn Pool (33500)

Honey 13 Well No. 1
API No. 30-025-40083
280' from the North line and 2450' from the East line (B) (Surface)
723' from the North line and 2149' from the East line (B) (Bottom hole)
Section 13, T17S, R37E
Lea County, New Mexico

Dear Ms. Brewer:

Pursuant to New Mexico Oil Conservation Division (NMOCD) Rule 19.15.15.13 D, you are hereby notified that on March 16, 2011, Nearburg Producing Company made application to the NMOCD for administrative approval for an unorthodox well location for its Honey 13 Well No. 1 at the surface and bottom-hole locations reflected above for a well to be drilled to the Strawn formation, South Humble City-Strawn Pool, in Lea County, New Mexico. A copy of the application is enclosed.

As the owner of an interest that may be affected, you have the right to object to the application. To do so, you must file a written protest with the NMOCD within twenty days. Failure to do so will prevent you from challenging the matter at a later time. A letter of protest may be sent to the NMOCD at 1220 South St. Francis Drive, Santa Fe, New Mexico 87505.

Betty A. Brewer March 16, 2011 Page 2

Should you consent to the application and the proposed unorthodox well location, you are requested to indicate your walver of objection by signing where indicated below and then returning this letter to me at your earliest convenience.

Sincerely,

J. Scott Hall

JSH:kw

CONSENT:



Office: (505) 986-2646
Email: shall@montand.com
Reply To: Santa Fe Office

Reply To: Sa www.montand.com

March 16, 2011

MAR 2 1 2011

Ann Alycin Hayes 1606 NW 31 Place Gainesville, FL 32605

CERTIFIED MAIL
RETURN RECEIPT REQUESTED

Re: Nearburg Producing Company

Request for Administrative Approval, Unorthodox Well Location

South Humble City-Strawn Pool (33500)

Honey 13 Well No. 1
API No. 30-025-40083
280' from the North line and 2450' from the East line (B) (Surface)
723' from the North line and 2149' from the East line (B) (Bottom hole)
Section 13, T17S, R37E
Lea County, New Mexico

Dear Ms. Haves:

Pursuant to New Mexico Oil Conservation Division (NMOCD) Rule 19.15.15.13 D, you are hereby notified that on March 16, 2011, Nearburg Producing Company made application to the NMOCD for administrative approval for an unorthodox well location for its Honey 13 Well No. 1 at the surface and bottom-hole locations reflected above for a well to be drilled to the Strawn formation, South Humble City-Strawn Pool, in Lea County, New Mexico. A copy of the application is enclosed.

As the owner of an interest that may be affected, you have the right to object to the application. To do so, you must file a written protest with the NMOCD within twenty days. Failure to do so will prevent you from challenging the matter at a later time. A letter of protest may be sent to the NMOCD at 1220 South St. Francis Drive, Santa Fe, New Mexico 87505.

REPLY TO:

325 Paseo de Peralta Santa Fe, New Mexico 87501 Telephone (505) 982-3873 • Fax (505) 982-4289

Post Office Box 2307 Santa Fe, New Mexico 87504-2307 6301 Indian School Road NE, Suite 400 Albuquerque, New Mexico 87110 Telephone (505) 884-4200 • Fax (505) 888-8929

Ann Alycin Hayes March 16, 2011 Page 2

Should you consent to the application and the proposed unorthodox well location, you are requested to indicate your waiver of objection by signing where indicated below and then returning this letter to me at your earliest convenience.

Sincerely,

J. Scott Hall

1. Sun-del

JSH:kw

CONSENT:



Office: (505) 986-2646
Email: shall@montand.com
Reply To: Santa Fe Office

www.montand.com

March 16, 2011

Norman M. Brewer 922 Boxwood Drive Lewisville, TX 75067 CERTIFIED MAIL
RETURN RECEIPT REQUESTED

Re: Nearburg Producing Company

Request for Administrative Approval, Unorthodox Well Location

South Humble City-Strawn Pool (33500)

Honey 13 Well No. 1 API No. 30-025-40083 280' from the North line and 2450' from the East line (B) (Surface) 723' from the North line and 2149' from the East line (B) (Bottom hole) Section 13, T17S, R37E Lea County, New Mexico

Dear Mr. Brewer:

Pursuant to New Mexico Oil Conservation Division (NMOCD) Rule 19.15.15.13 D, you are hereby notified that on March 16, 2011, Nearburg Producing Company made application to the NMOCD for administrative approval for an unorthodox well location for its Honey 13 Well No. 1 at the surface and bottom-hole locations reflected above for a well to be drilled to the Strawn formation, South Humble City-Strawn Pool, in Lea County, New Mexico. A copy of the application is enclosed.

As the owner of an interest that may be affected, you have the right to object to the application. To do so, you must file a written protest with the NMOCD within twenty days. Failure to do so will prevent you from challenging the matter at a later time. A letter of protest may be sent to the NMOCD at 1220 South St. Francis Drive, Santa Fe, New Mexico 87505.

Norman M. Brewer March 16, 2011 Page 2

Should you consent to the application and the proposed unorthodox well location, you are requested to indicate your waiver of objection by signing where indicated below and then returning this letter to me at your earliest convenience.

Sincerely,

7. I wen that

J. Scott Hall

JSH:kw

CONSENT:

Norman M. Brewer



Office: (505) 986-2646
Email: shall@montand.com
Reply To: Santa Fe Office

www.montand.com

March 16, 2011

Martha Nickson Estate c/o Ned Nickson, Jr., Executor P.O. Box 1587 Denison, TX 75021 CERTIFIED MAIL
RETURN RECEIPT REQUESTED

Re:

Nearburg Producing Company

Request for Administrative Approval, Unorthodox Well Location

South Humble City-Strawn Pool (33500)

Honey 13 Well No. 1 API No. 30-025-40083

280' from the North line and 2450' from the East line (B) (Surface) 723' from the North line and 2149' from the East line (B) (Bottom hole)

Section 13, T17S, R37E Lea County, New Mexico

Dear Mr. Nickson:

Pursuant to New Mexico Oil Conservation Division (NMOCD) Rule 19.15.15.13 D, you are hereby notified that on March 16, 2011, Nearburg Producing Company made application to the NMOCD for administrative approval for an unorthodox well location for its Honey 13 Well No. 1 at the surface and bottom-hole locations reflected above for a well to be drilled to the Strawn formation, South Humble City-Strawn Pool, in Lea County, New Mexico. A copy of the application is enclosed.

As the owner of an interest that may be affected, you have the right to object to the application. To do so, you must file a written protest with the NMOCD within twenty days. Failure to do so will prevent you from challenging the matter at a later time. A letter of protest may be sent to the NMOCD at 1220 South St. Francis Drive, Santa Fe, New Mexico 87505.

REPLY TO:

325 Paseo de Peralta Santa Fe, New Mexico 87501 Telephone (505) 982-3873 • Fax (505) 982-4289

Post Office Box 2307 Santa Fe, New Mexico 87504-2307 6301 Indian School Road NE, Suite 400 Albuquerque, New Mexico 87110 Telephone (505) 884-4200 • Fax (505) 888-8929

Martha Nickson Estate March 16, 2011 Page 2

Should you consent to the application and the proposed unorthodox well location, you are requested to indicate your waiver of objection by signing where indicated below and then returning this letter to me at your earliest convenience.

Sincerely,

7. Swirley

J. Scott Hall

JSH:kw

CONSENT:

Martha Nickson Estate

Ned Nickson, Jr., Executor