

New Mexico Energy, Minerals, and Natural Resources Department Oil Conservation Division 2040 South Pacheco Street Santa Fe, New Mexico 87505

OGT 2.2

Attention:

Ben Stone

RE:

Lease Commingling

Dear Mr. Stone:

Marbob Energy Corporation respectfully submits for administrative approval under Rule 309-B, this Application to commingle production from the Birdie Federal No. 5 lease (NM-074936) with production from the Birdie Federal lease (LC-86025) in a common tank battery.

In this time of depressed oil prices, Marbob Energy proposes to commingle production from Marbob's Birdie Federal No. 5 located at 2080' FNL and 330' FEL in Section 17 of Township 17 South, Range 30 East with production from Marbob's Birdie Federal lease covering the N/2SW/4 and the SW/4NE/4. Therefore, saving the costs of constructing and maintaining an additional tank battery.

Enclosed herewith, in triplicate, is a plat showing lands covered by the different leases as well as the base lease they were derived from. Well spots, producing zone, and formation are labeled and a plat is marked as Exhibit "A". A more detailed plat of Section 17 of Township 17 South, Range 30 East showing well spots with flowlines and a site diagram for the existing Birdie Federal tank battery is labeled Exhibit "B".

Ownership in both, lease NM-074936 and lease LC-86025, is identical and has approved the submission of this Application.

Production from these leases is from the Paddock at approximately 4235' to 4539' beneath the surface. It is expected that the hydrocarbons produced will be of the same quality and grade as the presently produced hydrocarbons. The existing Birdie Federal tank battery facilities located at 1650' FSL and 1650' FWL in Section 17 of Township 17 South, Range 30 East includes a test treater for determining production from each well. Testing by field personnel is conducted on a regular basis.

Please be advised that the Bureau of Land Management approved proposed commingling subject to like approval by the New Mexico Oil Conservation Division. Any assistance to expedite this Application would be greatly appreciated. Please do not hesitate to contact me should you have any questions or require additional information.

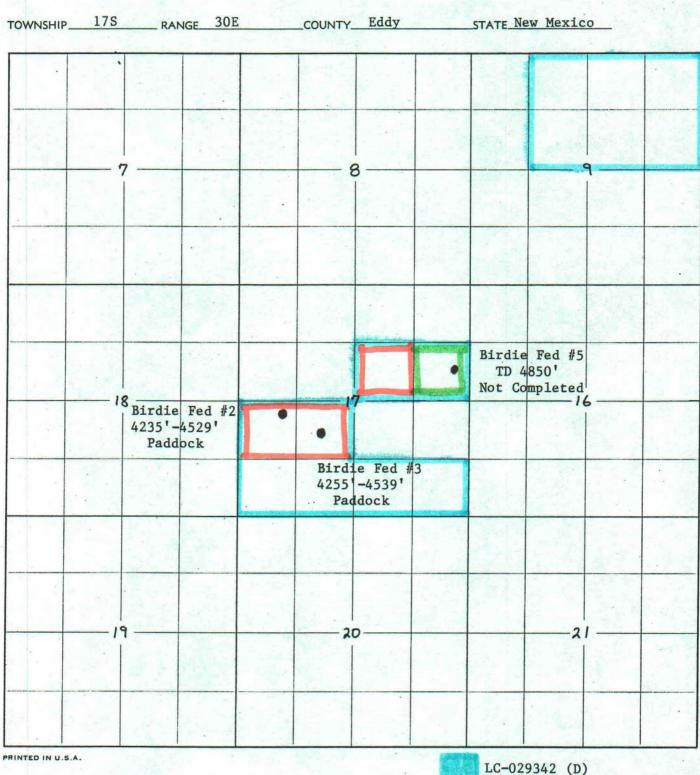
Sincerely

Dean Chumbley
Land Department

DC/mm

918 BOX 800 74101 NINE-SECTION PLAT Scale: 1 inch = 2200 feet Printed in U. S. A.

EXHIBIT "A"



LC-86025 NM-074936

Birdie Fed #5 Proration Unit

SECTION PLAT Scale: 1 inch = 660 feet Printed in U.S.A.

EXHIBIT "B"

SECTION	17	TOWNSHIP	<u>178</u>	RANGE	30E	_COUNTY_	EDDY	STATE!	IM .
00	500 bbl 0i	1 Tanks							
0	500 bbl Wa	ter Tank	·.						•
00	Production Test Treat Water Knoc Flowline H	er !		,e ^a					
	_ Detail	1	• .						
			•						
					# - 21			2080' F1	NL & 330' FEL Bir <u>die F</u> edera #5
			·· · · · · · · · · · · · · · · · · · ·					/	
	Birdie	Federal #2	·						
	990' FWL	Bii	die Feder	al 1650' 1	FL & 1650	' FWL	· ·	_ }	
		1 12	#3 Irdie Fede	ral y				: :	
		(8	see detail)					
. 43	. *								
									, ;



Darlene Boyce 2009 Briscoe Avenue Artesia, New Mexico 88210

RE: Birdie Federal Commingling

Dear Darlene:

Marbob Energy Corporation proposes to commingle production from the Birdie Federal #5 located at 2080' FNL and 330' FEL in Section 17 of Township 17 South, Range 30 East with current Birdie Federal lease production from the N/2SW/4 of Section 17 of Township 17 South, Range 30 East.

The Birdie Federal #5 is covered by lease NM-074936. The N/2SW/4 of Section 17 is covered by lease LC-86025. Ownership of both leases is identical as is the producing formation (Paddock).

Upon your approval, Marbob Energy will submit for administrative approval, an Application for lease commingling under New Mexico Oil Conservation Division Rule 309-B. Please contact me should you have any questions or need additional information.

Dean Chumbley
Land Department


DC/mm

Darlene Boyce

Approves submitting Application disapproves submitting Application

By: Sarlene Bayee

Title: Lafewrer



energy corporation

October 15, 1998

Raye Miller 2306 Sierra Vista Drive Artesia, New Mexico 88210

RE: Birdie Federal Commingling

Dear Mr. Miller:

Marbob Energy Corporation proposes to commingle production from the Birdie Federal #5 located at 2080' FNL and 330' FEL in Section 17 of Township 17 South, Range 30 East with current Birdie Federal lease production from the N/2SW/4 of Section 17 of Township 17 South, Range 30 East.

The Birdie Federal #5 is covered by lease NM-074936. The N/2SW/4 of Section 17 is covered by lease LC-86025. Ownership of both leases is identical as is the producing formation (Paddock).

Upon your approval, Marbob Energy will submit for administrative approval, an Application for lease commingling under New Mexico Oil Conservation Division Rule 309-B. Please contact me should you have any questions or need additional information.

Dean Chumbley
Land Department

DC/mm	
Raye Mille	er
	approves submitting Application disapproves submitting Application
By: Title: Date:	Ray Miller



Pitch Energy Corporation
Post Office Box 304
Artesia, New Mexico 88211-0304

RE: Birdie Federal Commingling

Gentlemen:

Marbob Energy Corporation proposes to commingle production from the Birdie Federal #5 located at 2080' FNL and 330' FEL in Section 17 of Township 17 South, Range 30 East with current Birdie Federal lease production from the N/2SW/4 of Section 17 of Township 17 South, Range 30 East.

The Birdie Federal #5 is covered by lease NM-074936. The N/2SW/4 of Section 17 is covered by lease LC-86025. Ownership of both leases is identical as is the producing formation (Paddock).

Upon your approval, Marbob Energy will submit for administrative approval, an Application for lease comminging under New Mexico Oil Conservation Division Rule 309-B. Please contact me should you have any questions or need additional information.

Sincerely.

Dean Chumbley Land Department

DC/mm

Pitch Energy Corporation

__X__

approves submitting Application disapproves submitting Application

By:

Title:

10 - 19 - 19

DO Decidor Adecida New March 20044 2007 (707) 717 700



Phillips 66 Company Post Office Box 5400 Bartlesville, Oklahoma 74005

RE: Birdie Federal Commingling

Gentlemen:


Marbob Energy Corporation proposes to commingle production from the Birdie Federal #5 located at 2080' FNL and 330' FEL in Section 17 of Township 17 South, Range 30 East with current Birdie Federal lease production from the N/2SW/4 of Section 17 of Township 17 South, Range 30 East.

The Birdie Federal #5 is covered by lease NM-074936. The N/2SW/4 of Section 17 is covered by lease LC-86025. Ownership of both leases is identical as is the producing formation (Paddock).

Upon your approval, Marbob Energy will submit for administrative approval, an Application for lease commingling under New Mexico Oil Conservation Division Rule 309-B. Please contact me should you have any questions or need additional information.

Sincerely,
Dean Chumbley
Land Department

DC/mm	
Phillips 66 C	ompany
	approves submitting Application disapproves submitting Application
By:	



energy corporation

October 15, 1998

Conoco, Inc. 10 Desta Drive, Suite 550E Midland, Texas 79705

RE: Birdie Federal Commingling

Gentlemen:

Marbob Energy Corporation proposes to commingle production from the Birdie Federal #5 located at 2080' FNL and 330' FEL in Section 17 of Township 17 South, Range 30 East with current Birdie Federal lease production from the N/2SW/4 of Section 17 of Township 17 South, Range 30 East.

The Birdie Federal #5 is covered by lease NM-074936. The N/2SW/4 of Section 17 is covered by lease LC-86025. Ownership of both leases is identical as is the producing formation (Paddock).

Upon your approval, Marbob Energy will submit for administrative approval, an Application for lease commingling under New Mexico Oil Conservation Division Rule 309-B. Please contact me should you have any questions or need additional information.

Sincerely,

Dean Chumbley

Land Department

DC/mm	
Conoco, Inc.	
	approves submitting Application disapproves submitting Application
By: Title:	

Atlantic Richfield Company

Attn: Lee Scarborough Post Office Box 1610 Midland, Texas 79702

OCT 21 1998

RE:

Birdie Federal Commingling

Dear Lee:

Marbob Energy Corporation proposes to commingle production from the Birdie Federal #5 located at 2080' FNL and 330' FEL in Section 17 of Township 17 South, Range 30 East with current Birdie Federal lease production from the N/2SW/4 of Section 17 of Township 17 South, Range 30 East.

The Birdie Federal #5 is covered by lease NM-074936. The N/2SW/4 of Section 17 is covered by lease LC-86025. Ownership of both leases is identical as is the producing formation (Paddock).

Upon your approval, Marbob Energy will submit for administrative approval, an Application for lease commingling under New Mexico Oil Conservation Division Rule 309-B. Please contact me should you have any questions or need additional information.

Sincerely,

Dean Chumbley

Land Department

DC/mm

Atlantic Richfield Company

approves submitting Application disapproves submitting Application

By: Thelis Geller
Title: 5FNM Asset Manager
Date: 10/14/98