PLC 10/25/71

159



20 North Broadway, Suite 1500 Oklahoma City, Oklahoma 73102-8260 Telephone 405/235-3611 FAX 405/552-4550

Candace R. Graham Telephone 405/552-4520 FAX 405/552-4621

September 29, 1999

Certified Mail No. P 164 789 610

STATE OF NEW MEXICO Energy, Minerals and Natural Resources Dept. Oil Conservation Division, District II 2040 South Pacheco Santa Fe, NM 87505

OCT 4 1939 OIL CONTENNATION OF

RE: Authorization to Commingle at Surface Inexco "17" Federal #1 API 30-015-21136 Inexco "17" Federal #2 API 30-015-27804 Section 17-21S-26E Eddy County, New Mexico

Gentlemen:

This is our application for administrative approval to surface commingle gas production from the referenced wells. This production will be commingled at the surface in order to more efficiently produce and market gas from the wells.

These are federal leases and like application has been made to Bureau of Land Management. A copy of that application is attached. A schematic of the proposed operation, a plat showing both wells to be commingled and the pool from which each well produces are all included in the BLM filing.

Please direct inquiries concerning this matter to Wally Frank, District Engineer, at (405) 552-4595.

Yours truly,

DEVON ENERGY CORPORATION (NEVADA)

Candace R. Graham

Candace R. Graham Engineering Tech.

/cg Enclosures copy: NMOCD in Artesia (Certified Mail No. P 164 789 613) engr, foreman, files **Devon** ENERGY CORPORATION

20 North Broadway, Suite 1500 Oklahoma City, Oklahoma 73102-8260 Telephone 405/235-3611 FAX 405/552-4550

Candace R. Graham Telephone 405/552-4520 FAX 405/552-4621

September 29, 1999

CERTIFIED MAIL NO. P 164 789 608

US DEPT OF THE INTERIOR BUREAU OF LAND MANAGEMENT Post Office Box 1778 Carlsbad, New Mexico 88221-1778

RE: Authorization to Commingle at Surface Inexco "17" Federal #1 NM-NM0400877C Inexco "17" Federal #2 NM-NM84 Section 17-215-26E Eddy County, New Mexico

Gentlemen:

Concerning the referenced, enclosed please find original and five copies, with attachments, of Form 3160-5 Sundry Notice of commingling at surface. Attached is an Application for surface commingling/offleasestorage/measurement approval which is being filed in response to Form 3160-9 dated 8/26/1999 Number 99-GH-1135.

Inquiries concerning this matter may be directed to Wally Frank, District Engineer, at (405) 235-3611, X4595.

Yours truly,

DEVON ENERGY CORPORATION (NEVADA)

dace R. Graham

Ms. Candace R. Graham Engineering Tech.

/cg Enclosures copy: NMOCD (Santa Fe & Artesia), WIO's, Engr, Foreman, file

Form 3160-5	UNI	TED STATES	
(June 1990)	DEPARTMEN	T OF THE INTERIOR	
		AND MANAGEMENT	FORM APPROVED Budget Bureau No. 1004-0135 Expires March 31, 1993
	SUNDRY NOTICES	AND REPORTS ON WELLS	5. Lease Designation and Serial No.
Do not use this fo	orm for proposals to drill o	r to deepen or reentry to a different reservoir.	NM-NM0400877C & NM-NM84
	Use "APPLICATION FC	R PERMIT—" for such proposals	6. If Indian, Allottee or Tribe Name
	SUBMIT	IN TRIPLICATE	
1. Type of Well			7. If Unit or CA, Agreement Designation
	Gas 🔲 Other Well		SW-907
2. Name of Operator			8. Well Name and No.
DEVON EN	IERGY CORPORATION (NEVA	ADA)	(please see below)
3. Address and Telepho	one No.		9. API Well No.
20 NORTH	BROADWAY, SUITE 1500, OK	(LAHOMA CITY, OKLAHOMA 73102 (405) 235-3611	(please see below)
4. Location of Well (Fo	otage. Sec., T., R., M., or Survey I	Description)	10. Field and Pool, or Exploratory Area
	1S-R26E (please see below		(please see below)
		·	11. County or Parish, State
			Eddy Cnty, NM
CHECK A	APPROPRIATE BOX(s) TO INDICATE NATURE OF NOTICE, REP	ORT, OR OTHER DATA
TYPE OF S	SUBMISSION	TYPE OF ACTION	
Notice of Intent		Abandonment	Change of Plans
		Recompletion	New Construction
Subsequent Report		Plugging Back	Non-Routine Fracturing
—		Casing Repair	Water Shut-Off
Final Abandonmen	t Notice	Altering Casing	Conversion to Injection
		Other <u>Commingling at surface</u>	(Note: Report results of multiple completion on Well
12 2 2 2 2 2 2 2 2 2 2 2 2 2 2 2 2 2 2			Completion or Recompletion Report and Log form.)
 Describe Proposed or C subsurface locations 	Completed Operations (Clearly state all s and measured and true vertical depths	pertinent details, and give pertinent dates, including estimated date of starting for all markers and zones pertinent to this work.)*	any proposed work. If well is directionally drilled, give
	· · · · ·	•	
Devon Energy	gy Corporation (Nevad	a) is requesting approval for surface comming	gling and off-lease storage and
		ction from the following wells. Please accept	
	<i>J</i> 1	999 Number 99-GH-1135.	I ····
NM-NM	0400877C	NM-NM84	
	7" Eadaral #1	Inovao "17" Foderal #2	

Inexco "17" Federal #1
1650' FSL & 1850' FWL
Unit K, Section 17-T21S-R26E
Eddy Cnty, NM
✓E. Catclaw Draw (Strawn) 🖂
API 30-015-21136

74400

NM-NM84 Inexco "17" Federal #2 SHL: 2300' FSL & 1800' FEL, Unit J BHL: 749' FNL & 1514' FEL, Unit B Section 17-T21S-R26E Eddy Cnty, NM X: Catclaw Draw (Morrow)

14. I hereby certify that the foregoing is true and correct		
	Candace R. Graham	
Signed Candace R. Alaham	Title Engineering Technician	Date <u>September 29, 1999</u>
(This space for Federal or State office use)		
Approved by	Title	Date
Conditions of approval, if any:		

Title 18 U.S.C. Section 1001, makes it a crime for any person knowingly and willfully to make to any department or agency of the United States any false, fictitious or fraudulent statements or representations to any matter within its jurisdiction.

by

Certified Mail - Return Receipt Requested Z 385 689 269

Hand Delivered Received



Number <u>99-GH-1135</u> Page **Z** of **Z**

UNITED STATES
DEPARTMENT OF THE INTERIOR
BUREAU OF LAND MANAGEMENT

	Identification	
١ſD	SW907	
Lease		
CA	NMNM71892	
Unit		
PA		

NOTICE OF INCIDENTS OF NONCOMPLIANCE

Address P O BOX 1778	J						
Address DO DOV 1779			DEVON EN	VERGY C	ORPORATION		
CARLSBAD NM_88220	Ad	ddress			AY SUITE 1500 0K 73102-8260		
Telephone	At	ttention					
505.887.6544			CA	NDY GR	AHAM		
Inspector Eugene Hunt	At	.m Ad 1500 M			20 NORTH BRO K 73102-8260	ADWAY	
Site Name Well or Facility	To	ownship	Range	Meridian	Section	1/4 1/4	
INEXCO 17 FED 2		21S	26E	NMP	17	NWSE	
Site Name Well or Facility	То	ownship	Range	Meridian	Section	1/4 1/4	
INEXCO 17 COM BATTERY		<u>21S</u>	26E	NMP	17	NESW	
THE FOLLOWING VIOLATION WAS FOUND BY BUREA	U OF LAND MANAGE	EMENT INSPE	CTORS ON THE	DATE AND	AT THE SITE LISTE	D ABOVE	
Date Time (24 - ho	ur clock)	Violation			Gravity of Violation		
08/26/1999 13:0	o	3164.1, O.O.#5,III.D.2			MINOR		
Corrective Action To Date Corr Be Completed By Date Corr	ected	Assessment for Noncompliance		e	Assessment Reference		
09/30/1999					43 CFR 316	63.1()	
Remarks WHEN FLOWING, THE GAS FROM THIS N APPROVAL. SUBMIT FOR APPROVAL OF LEASE. A SUGCESTED FORMAT FOR TH	OFF-LEASE CO	MMINGLIN	G.MEASURE	IED AND MENT AN	ID SALE OF GAS	SE WITHOUT	
						and the second second	
When violation is corrected, sign this notice and return to above address. Company Representative Title $FOREMAN$	Signature	- Cellas	eli.		Date 9-	24-99	
Company Comments <u>ApprovAL</u> , FOR OFF Les THE WORKS.	se Comeny	gling u	ILL FO,	116N,	THis It 1	IS IN	

WARNING

Incidents of Noncompliance correction and reporting timeframes begin upon receipt of this Notice or 7 business days after the date it is mailed, whichever is earlier. Each violation must be corrected within the prescribed time from receipt of this Notice and reported to the Bureau of Land Management office at the address shown above. Please note that you already may have been assessed for noncompliance (see amount under "Assessment for Noncompliance"). If you do not comply as noted above under "Corrective Action To Be Completed By" you may incur an additional assessment under (43 CFR 3163.1) and may also incur Civil Penalties (43 CFR 3163.2). All self-certified corrections must be postmarked no later than the next business day after the prescribed time for correction.

Section 109(d)(1) of the Federal Oil and Gas Royalty Management Act of 1982, as implemented by the applicable provisions of the operating regulations at Title 43 CFR 3163.2(1)(1), provides that any person who "knowingly or willfully" prepares, maintains, or submits, false, inaccurate, or misleading reports, notices, affidavits, record, data, or other written information required by this part shall be liable for a civil penalty of up to \$25,000 per violation for each day such violation continues, not to exceed a maximum of 20 days.

REVIEW AND APPEAL RIGHTS

A person contesting a violation shall request a State Director review of the Incidents of Noncompliance. This request must be filed within 20 working days of receipt of the Incidents of Noncompliance with the appropriate State Director (see 43 CFR 3165.3). The State Director review decision may be appealed to the Interior Board of Lands Appeals, 4015 Wilson Blvd., Arlington VA 22203 (see 43 CFR 3165.4). Contact the above listed Bureau of Land Management office for further information.

	nd Management Authorized Offic	er		B-26-94 Time 16-23
		FOR OFFICE USE	ONLY	
Number	Date	Assessment	Penalty	Termination
24				
Type of Inspection				
SS				

IDE (CDA)

APPLICATION FOR SURFACE COMMINGLING, OFF LEASE STORAGE AND MEASUREMENT APPROVAL

09-29-1999

To: Bureau of Land Management P.O. Box 1778 Carlsbad, New Mexico 88221-1778

Devon Energy Corporation (Nevada) is requesting approval for surface commingling and off-lease measurement of natural gas hydrocarbon production from the following formation and well on Federal lease No. NM-NM0400877C; Lease Name: Inexco "17" Federal

<u>Well No.</u>	Loc.	Sec.	<u>Twp.</u>	<u>Rng.</u>	Formation
1	NE/SW	17	21S	26E	Strawn

with natural gas hydrocarbon production from the following formation and well on Federal lease No. NM-NM84; Lease Name: Inexco "17" Federal

<u>Well No.</u>	Loc.	Sec.	<u>Twp.</u>	Rng.	Formation
2	NW/SE	17	21S	26E	Morrow

Production from the wells involved is as follows:

Well Name and No.	<u>BOPD</u>	Oil Gravity	<u>MCFGPD</u>
Inexco "17" Federal #1	0	N/A	50
Inexco "17" Federal #2	0	N/A	SI

Maps are enclosed (Attachments A and B) showing the lease numbers and location of all wells within the affected area. The Federal leases cover Section 17, T21S, R26E where the wells are located.

A schematic diagram (Attachment C) is attached which clearly identifies all equipment being utilized and shows flow path of production.

The storage and measuring facility is located in the SW/4 of Section 17, T21S, R26E on Federal Lease No. NM-NM0400877C, Eddy County, New Mexico. The BLM will be notified if there is any future change in the facility location.

Details of the method for allocating production to contributing sources are as follows:

The gas production from each well is commingled just in front of the sales meter. Each well has it's own allocation meter at the battery. If production is reinstated from the Inexco "17" Federal #2 then an oil bbl counter will be installed at the Inexco "17" Federal #2 production unit to allocate oil.

Application for Surface Commingling, Off Lease Measurement Approval Lease No. NM-NM0400877C (Inexco "17" Federal #1) & NM-NM84 (Inexco "17" Federal #2) Section 17-21S-26E, Eddy County, New Mexico September 29, 1999 Page Two

The working interest owner, ICA Energy, Inc. at Post Office Box 233 in Odessa, TX 79760-0233, has been notified of this proposal.

The proposed commingling of production is in the interest of efficiency and will not result in reduced royalty or improper measurement of production.

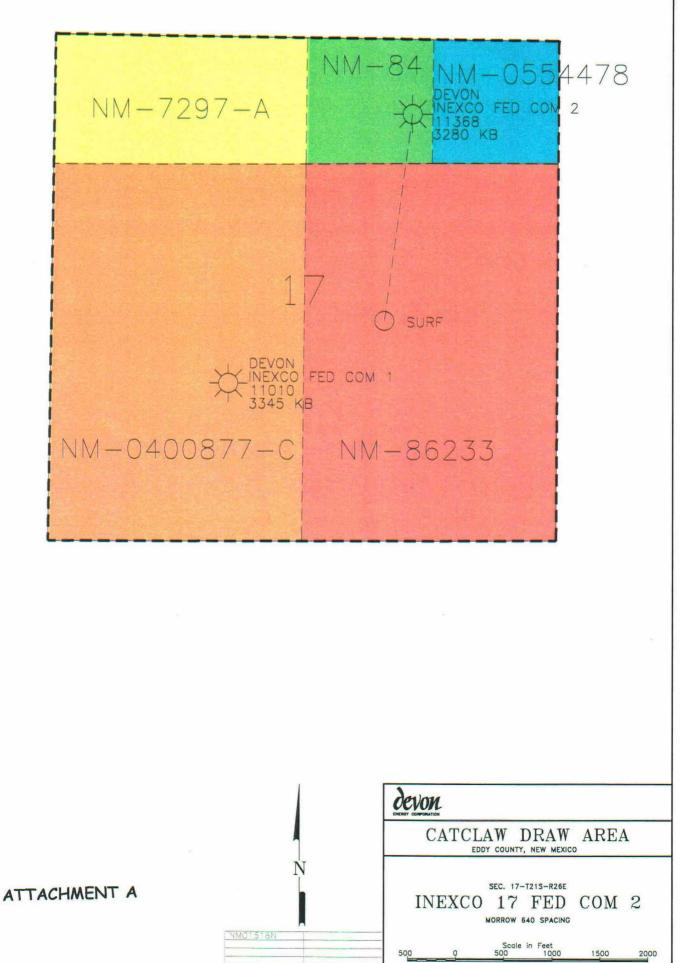
The proposed commingling is necessary for continued operation of the above referenced Federal leases.

Devon Energy Corporation (Nevada) understands that the requested approval will not constitute the granting of any right-of-way or construction rights not granted by the lease instrument. And, Devon Energy Corporation (Nevada) will submit within 30 days an application for right-of-way approval to the BLM's realty section in your office if we have not already done so.

Additional wells require additional commingling approvals.

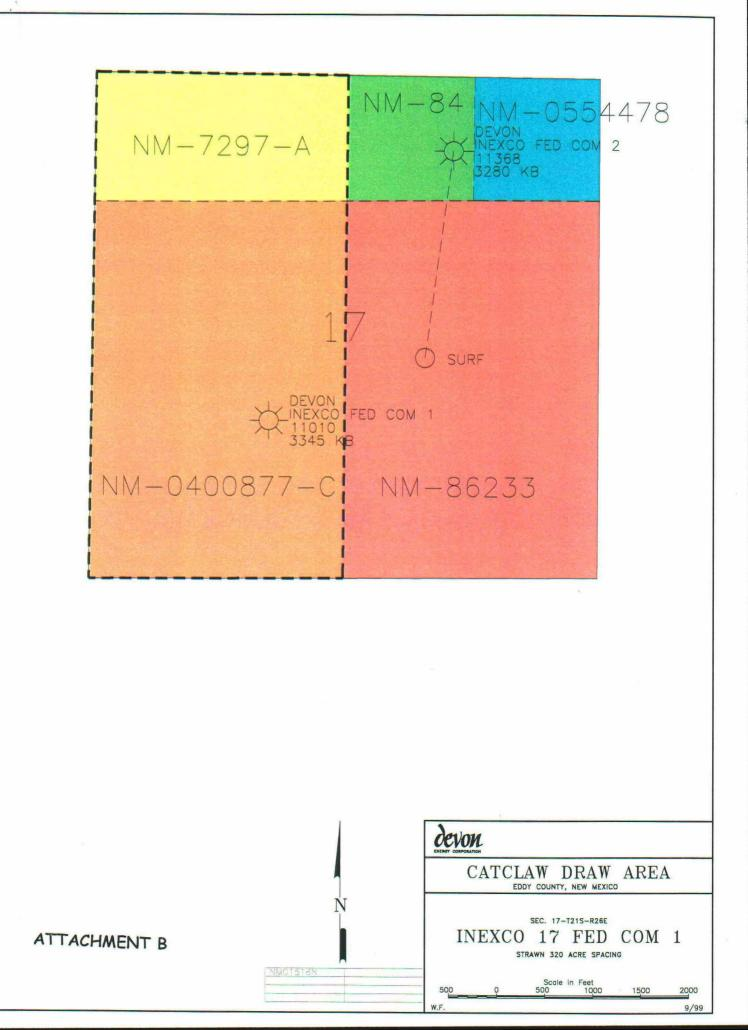
Devon Energy Corporation (Nevada) 20 North Broadway, Suite 1500 Oklahoma City, Oklahoma 73102-8260 (405) 235-3611 X4595

Signat	
Name:	Walter M. Frank
Title:	District Engineer
Date:	09-29-1999



WF

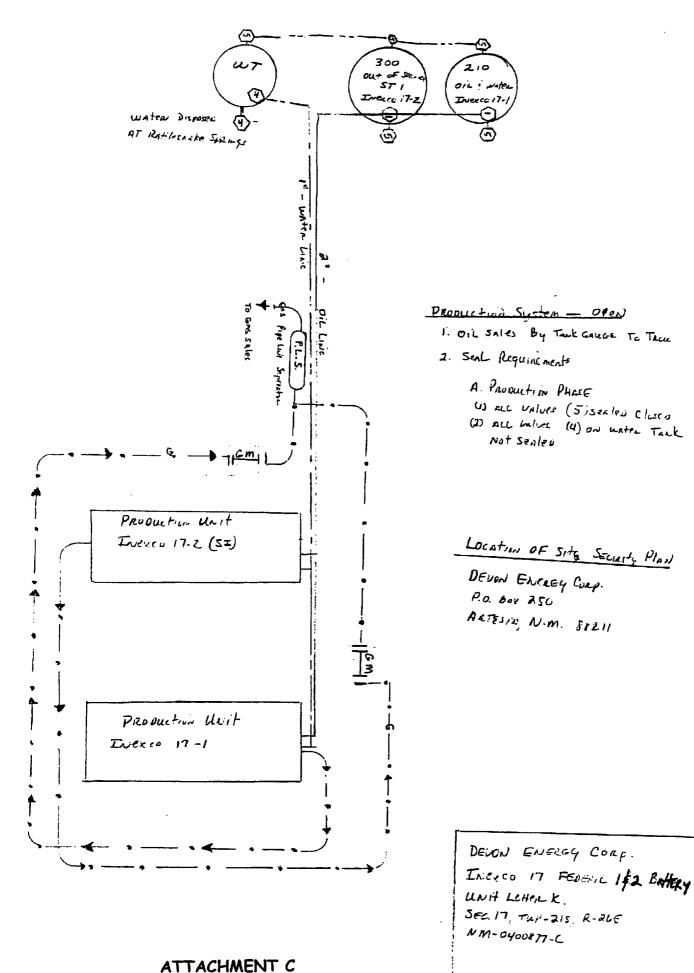
9/99



. . .

11011111





Devon ENERGY CORPORATION

20 North Broadway, Suite 1500 Oklahoma City, Oklahoma 73102-8260 Telephone 405/235-3611 FAX 405/552-4550

Candace R. Graham Telephone 405/552-4520 FAX 405/552-4621

September 29, 1999

Certified Mail Number P 164 789 011

ICA Energy, Inc. Post Office Box 233 Odessa, Texas 79760-0233

RE: Authorization to Commingle at Surface Inexco "17" Federal #1 E. Catclaw Draw (Strawn) Inexco "17" Federal #2 E. Catlcaw Draw (Morrow) Section 17-215-26E Eddy County, New Mexico

Gentlemen:

This is to inform you, per BLM regulations, of our intention to surface commingle gas production from the referenced pools. We have attached a copy of our application to the BLM and wish to call your attention to a few items. First, please note that the legal locations of all wells included in this commingling are itemized. Second, please note the planned method of allocating gas production from each of the wells. We have also notified the NMOCD of our intentions in this matter.

We anticipate commingled gas sales of about 50 MCFD. If you need additional information, please advise.

Sincerely,

DEVON ENERGY CORPORATION

milant

Walter M. Frank District Engineer

ENDER: Complete items 1 and/or 2 for additional services. Complete items 3, 4a, and 4b. Print your name and address on the reverse of this form so that w card to you. Atlanch this form to the front of the maliplece, or on the back if eps permit. Write "Return Receipt Requested" on the maliplece below the artis The Return Receipt will show to whom the article was delivered at delivered.	ce does not	I also wish to rec following service extra fee): 1. [] Address 2. [] Restricts Consult postmas	e (for an ee's Address id Delivery	pt Service.
3. Article Addressed to:		789 610		
NM OIL CONSERVATION DIV 2040 South Pacheco Santa FE NM 87505	4b. Service Register Express 21 Return Re 7. Date of D	red Mail ceipt for Merchandine	2 Certified Insured COD	u for unling Retur
. Received By: (Print Name)	8. Addresse and fee is	e's Address (Only s paid)	if requested	- <u>2</u> . - X-
5. Received By: (Print Name) 8. Signature: (Addressee or Agent)			if requested	-

1

1

٦

1

t

ENDER: Complete Nems 1 end/or 2 for additional services. Complete Nems 3, 4e, and 4b. Print your mems and addrese on the reverse of this form to that we can return this		I also wish to receive the following services (for an extra fee):		1	
	this form to the front of the mellpiece, or on the back II space does not		1. Addressee's Address		1
permit. • Write "Return Receipt Aequested" on the melipiece being the e				in the second se	
 The Return Receipt will show to whom the anticle was delivered delivered. 	and the date	Consult postmat	ster for fee.	¥.	
3. Article Addressed to:	4a. Article * P 164	lumber 789 613		Rece	
NM OIL CONSERVATION DIV	4b. Service	Туре	~ ~ · · · · · · ·	5	
DISTRICT II	Register	red	XXXCentified	ž	
811 SOUTH FIRST	Express	Mail	🔲 Insured	2	
ARTESIA NM 88210-2834		celpt for Merchandise		3	
	7. Date of I	Delivery		2	
5. Received By: (Print Name)	8. Address and fee	se's Address (Only s paid)	if requested		
6. Signature: (Addressee or Agent)	-1.			F	
X]			1	
PS Form 3811, December 1994	102595-98-8-0229	Domestic Ret	um Beceint	-	

,	 SENDER: a Complete items 1 and/or 2 for additional services. a Complete items 3, 4a, and 4b. a Print your name and addrese on the reverse of this form so that we can't to you. 	va cim ratum this	I also wish to receive the following services (for an extra fee):
ļ	a Attach this form to the front of the multiplece, or on the back if spe a Attach this form to the front of the multiplece, or on the back if spe a permit.	ce does not	1. Addressee's Address
	 Write "Return Receipt Requested" on the malipiece below the article The Return Receipt will show to whom the article was delivered a delivered. 	icle number. nd the date	2. Restricted Delivery Consult postmaster for fee.
	5 3. Article Addressed to:	4a. Article I	Vumber
	2	<u>P 16</u>	54 789 608
	BUREAU OF LAND MANAGEMENT	4b. Service	Туре
	CARLSBAD RESOURCE AREA	Register	red XXXCertified
	POST OFFICE BOX 1778	Express	Mail 🔲 Insured
	CARLSBAD, NM 88221-1778	KIXIX Return Re	sceipt for Merchandise 🔲 COD
	iday	7. Date of [Delivery
	5. Received By: (Print Name)	8. Address and fee	ee's Addrees (Only If requested ie paid)
	6. Signature: (Addressee or Agent)	-1	
	₹ x		

-

ENDER: Complete items 1 anti/or 2 for additional services. Complete items 3, 4a, and 4b. Part bouchains and address on the reverse of this form so that we Addact this form to the form of the matipiece, or on the back if space permit. Write "Revers Receipt Regulated" on the matipicos below the artic The Refurm Receipt will show to whom the article was delivered and delivered.	e does not le number.	I also wish to red following service extra fee): 1. Address 2. Restricte Consult postmas	e (for an ee's Address d Delivery	
). Article Addressed to;	4a. Article N P			
ICA ENERGY, INC. POST OFFICE BOX 233 ODESSA TEXAS 79760-0233	4b. Service Type Registered Express Mall XI Return Receipt for Merchandle 7. Date of Delivery) Certified insured COD	
Received By: (Print Name)	8. Addressee's Address (Only if requested and fee is paid)			
i. Signature: (Addressee or Agent) X				