CASE 7.20.43

Production United States



P.O. Box 552 Midland, Texas 79702 Telephone 915/682-1626

June 23, 1993

Oil Conservation Division State Land Office Building P.O. Box 2088 Santa Fe, New Mexico 87504-2088 Attn: Mr. David R. Catanach

RE: Surface Commingling - Indian Hills State Com Wells

Marathon, as operator of Indian Hills State Com Wells, South Dagger Draw Field, Eddy County, New Mexico respectfully requests administrative approval for surface commingling of production.

It is requested that surface commingling of "Upper Penn" production be approved for Indian Hills State Com wells, Section 36, T-20-S, R-24-E, Eddy County, New Mexico (State Leases E-10083 and L-5098). This request is being made in order to commingle production due to the varying overriding royalty and working interests in the wells located on these leases (see attached plat). communitized north-half of Section 36 will be commingled with the communitized south-half of Section 36.

Marathon proposes to surface commingle Upper Penn production at a central battery after separating and metering fluids through individual well production separators. Three-phase separators will be utilized to separate and meter oil, water, and gas, prior to delivering the oil and water to the central battery and delivering gas for processing. Attached drawing "IHSC-001" illustrates the typical individual well separation equipment. Drawing "IHSC-002" illustrates the existing production battery and flow scheme for liquids processed in this facility.

Marathon has made notification to all parties owning an interest in these leases, including the oil purchaser, of the intent to commingle production. Attached as part of this application is a copy of the letters submitted to each party, a copy of the certified mail returned receipts, and copies of returned approvals. To date, Marathon has received approvals from all parties with the exception of Columbia Gas Development Corporation which has not responded.

Marathon Oil Company respectfully requests administrative approval of this application for surface commingling of Upper Penn production. Should you require any further information concerning this application, please call me at (915) 687-8334. Thank you for your consideration of this request.

Sincerely,

Robert A. Biernbaum **Operations Superintendent**

Attachments:

RAB:HEG/002/ IB/E&HS/ENVILE

Upper Penn Commingling Application Indian Hill State Com South Dagger Draw Field Eddy County, New Mexico

Production Facilities - Well

Each well will be equipped with a three-phase production vessel to separate and meter oil, water, and gas production.

- * Oil production will be metered through a positive displacement (PD) meter. The non-resetting counter head will measure the fluid in barrels. Taps will be installed to accommodate meter proving. The meters will be installed between the separator and dump valve to maintain a constant head pressure on the meter.
- * Water production will be metered utilizing turbine meters.
- * Gas production will be measured using a three-inch gas meter run and three-pen chart recorder (static, differential, and temperature).

After separation, the oil will be combined with oil production from other wells and delivered to the central battery for further treatment through a common trunkline system. Water will be delivered to the central battery through a common water trunkline system. Gas will be compressed at the well site and processed at a gas processing plant.

Production Facilities - Central Battery

Oil production delivered to the central battery via the oil trunkline will be further processed through a heater-treater prior to storage at the tank battery.

Water production from the field separators is stored in tankage at the central facility and is pumped into a disposal system.

Production Allocation

Daily gross production for the battery will be based on daily oil sales and daily tank gauges.

Production = Oil Sales + (Tank Gauge Change)

Daily oil production will be allocated back to each communitized proration unit based on each well's daily oil meter readings, associated with that proration unit, and the gross daily battery production.

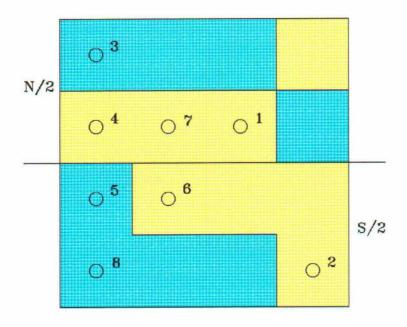
North-half Production = (sum of oil readings from north-half wells) X Gross Battery Production (sum of all oil readings)

South-half Production = (sum of oil readings from south-half wells) X Gross Battery Production (sum of all oil readings)

#6 J-36.205.24.E

INDIAN HILLS STATE COM LEASE

Section 36, T-20-S, R-24-E



North-half Communitized South-half Communitized

State Lease E-10083 (Royalty Interest - 12.5%)

State Lease L-5098 (Royalty Interest - 12.5%)

Well No. 1 - Upper Penn Well No. 2 - Morrow

Well No. 3 - Upper Penn

Well No. 4 - Upper Penn

Well No. 5 - Drilling (Upper Penn / Morrow)

Well No. 6 - Proposed Well No. 7 - Proposed

Well No. 8 - Proposed

Working Interest Ownership

North-half

Marathon - 50% Columbia - 25%

Southwest Royalty - 25%

South-half

Marathon - 50%

Columbia - 50%

Over-Riding Royalty Interest Owners

North-half

R.E. Chambers - 0.54687%

Alice Ann Hanks - 0.40032%

W.T. Probandt - 0.65625%

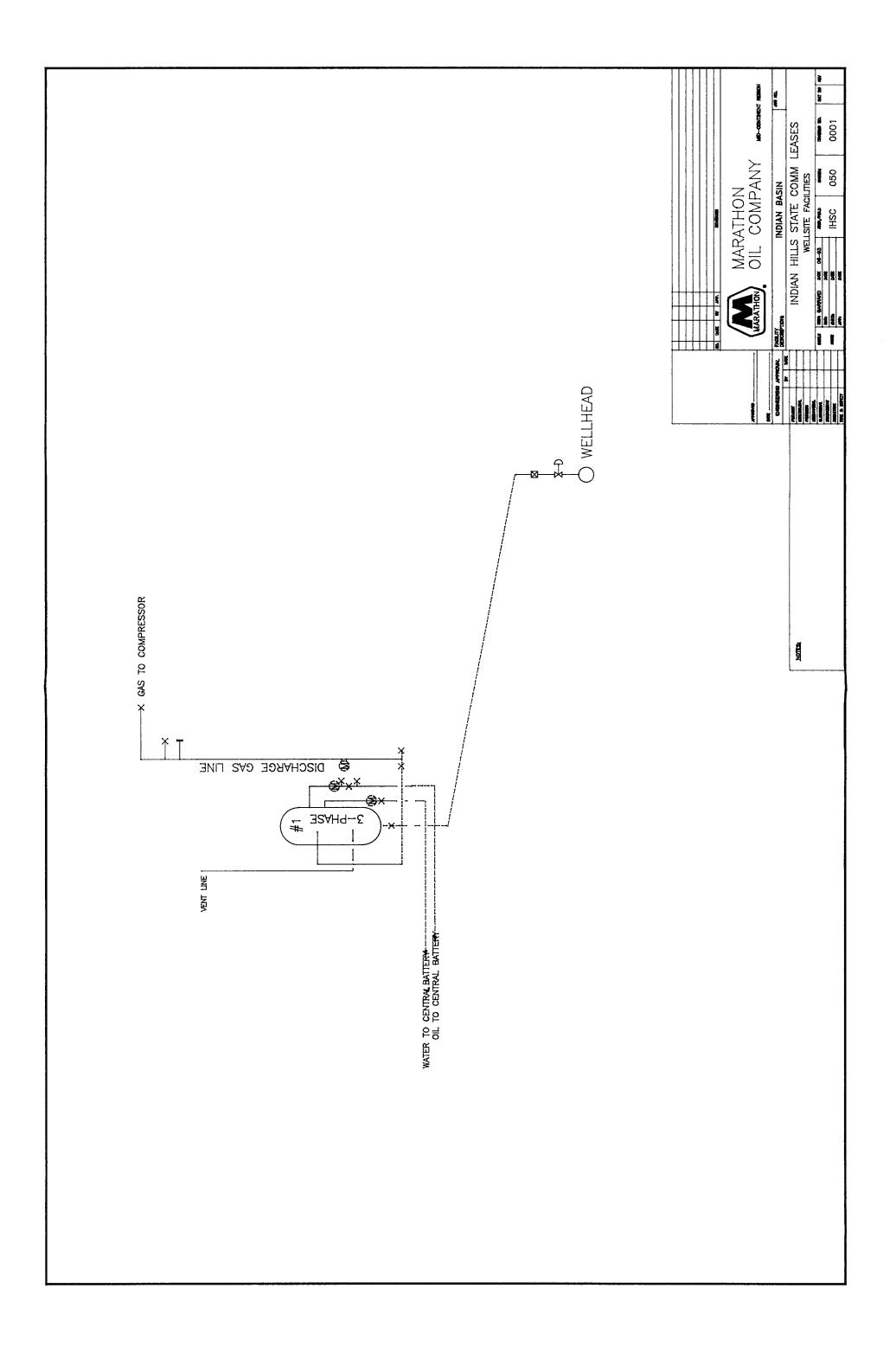
South-half

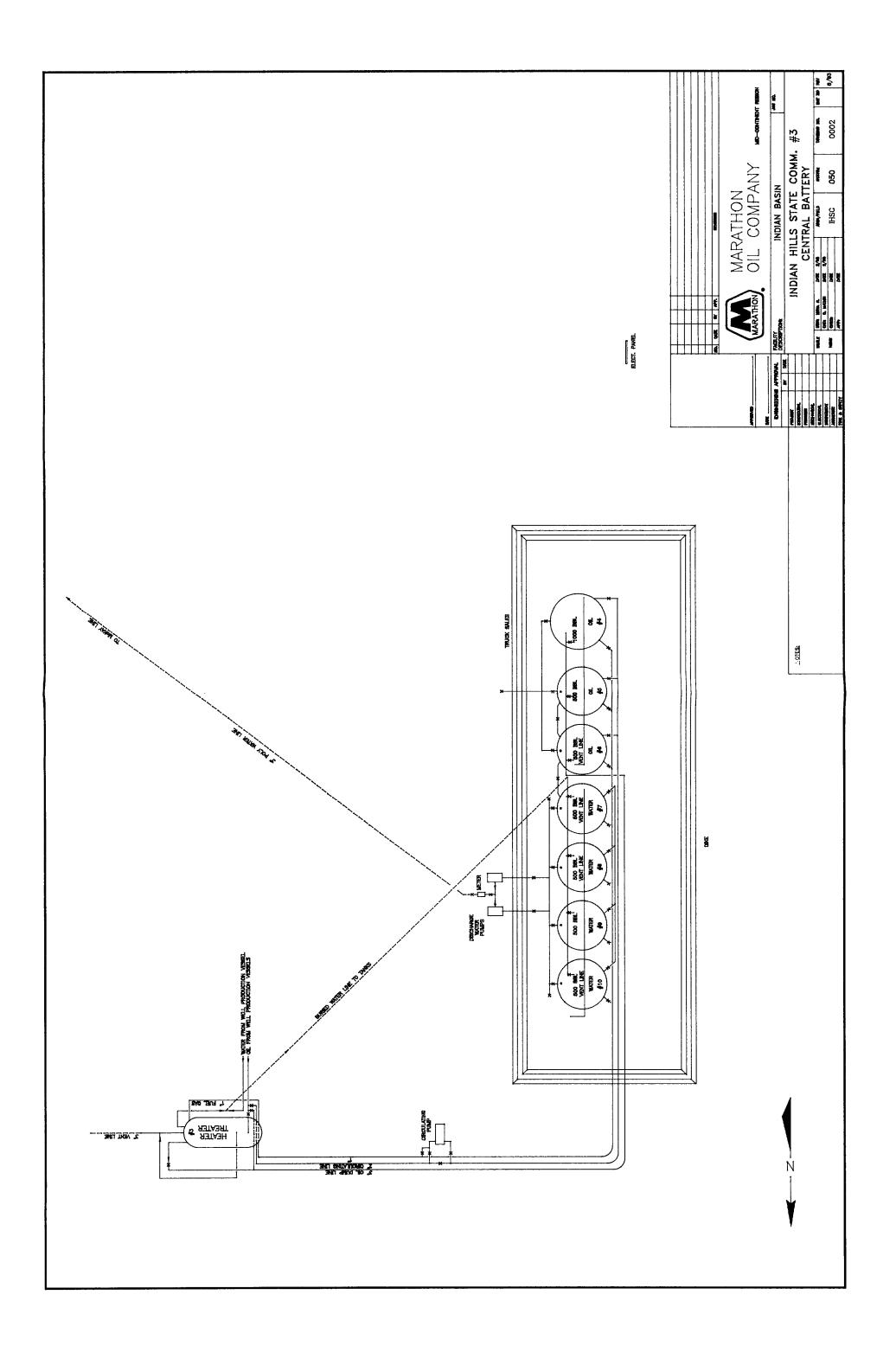
R.E. Chambers - 0.54687%

Alice Ann Hanks - 0.40032%

W.T. Probandt - 0.65625% Marathon OII Company - 4.645656%

Phillips Petroleum Company - 1.5625%







May 11, 1993

Mailing List Attached

Re: Surface Commingle - Indian Hills State Com Wells
Our Lease NM-4875 - State of New Mexico E-10083
NM-4879 - State of New Mexico L-5098
Section 36, T-20-S, R-24-E,
Eddy County, New Mexico

Gentlemen:

Marathon Oil Company is proposing to surface commingle the production from the wells located on the Indian Hills State Lease in Section 36, T-20-S, R-24-E, N.M.P.M., Eddy County, New Mexico, with all production being metered before commingling. Our records indicate that you are an interest owner in the subject wells and as such, pursuant to NMOCD rules and regulations, are required to provide your consent to the proposed commingling operations which Marathon believes will minimize operation costs and should be beneficial to all interest owners.

Please indicate your approval by signing in the space below and returning one (1) copy of this letter to this office in the enclosed envelope. The second copy is provided for your files. Your prompt reply will be deeply appreciated.

Very truly yours,

Randal P. Wilson, CPL/ESA Landman

RPW; mmc' Encl.

APPROVED THIS	day of	
By:		
Title:		
Company:		

Indian Hills State Com Wells Mailing List

R. E. Chambers c/o Lacy Armour Properties 1107 Oil & Gas Building Wichita Falls, Texas 76301

Alice Ann Hanks c/o Melburn Nutt P. O. Box 4143 Wichita Falls, Texas 76308-4143

W. T. Probandt 1608 Wilco Building Midland, Texas 79701

Phillips Petroleum Company 4001 Penbrook Odessa, Texas 79762 Attn: Land Department

Columbia Gas Development Corporation P. O. Box 1350 Houston, Texas 77251-1350 Attn: Mr. Ed Gordon, CPL

Southwest Royalties, Inc. 300 N. Big Spring Street Midland, Texas 79701 Attn: Mr. Jon Tate



May 11, 1993

Scurlock-Permian 3705 E. Hwy 158 Midland, Texas 79701

Re: Surface Commingle - Indian Hills State Com Wells
Our Lease NM-4875 - State of New Mexico E-10083
NM-4879 - State of New Mexico L-5098
Section 36, T-20-S, R-24-E,
Eddy County, New Mexico

Gentlemen:

Marathon Oil Company is proposing to surface commingle the production from the wells located on the Indian Hills State Lease in Section 36, T-20-S, R-24-E, N.M.P.M., Eddy County, New Mexico, with all production being metered before commingling. Our records indicate that you are the purchaser of the oil from the subject wells and as such, pursuant to NMOCD rules and regulations, are required to provide your consent to the proposed commingling operations which Marathon believes will minimize operation costs and should be beneficial to all interest owners.

Please indicate your approval by signing in the space below and returning one (1) copy of this letter to this office in the enclosed envelope. The second copy is provided for your files. Your prompt reply will be deeply appreciated.

Randal P. Wilson, CPL/ESA
Landman

APPROVED THIS _____ day of _____

Encl.

By:
Its:

	his will prevent this card being the card being to the card beinger of the card being the card b	3-14-14-14-14-1	Put your address in the "RETURE" from back to you. They tried they are the they are the they are they		
SENDER: - Complete lemm 3, and 4s & B. - First your name and dod't as on the manufacture, or on the back if special contains the card to you. - Area to the form to the manufacture, or on the back if special contains the card to you. - Area to the form and the card to the manufacture leaves to the state of the card to	S. Address (Only Prefuested and tee is paid)	for an every distribution of the second of t	5. Signature (Addressee) 8. Addresse (Only if requested and feed to be paid) 9. Signature (Agenti) 9. Signature	100 St. Ses Shut 1500 00 00 00 00 00 00 00 00 00 00 00 00	6. Signature (Addressee) 6. Addresse (Only if requested at and tee is paid) 6. Signature (Agenty) 7. Signature (Agenty) 8. Addresse (Only if requested at and tee is paid) 8. Addresse (Only if requested at and tee is paid)
	8. Addresse's Address (Only if requested and fee is paid) A.P.O.: 1902-507-550 DOMESTIC RETURN RECEIPT	Compare them 2, and 40 & b. This year name and doctors on the revenue of the form so that we can feel: Attack them to the front of the middle-of-the on the back if space 1. Addresses White them to the front of the middle-of-the on the back if space 1. Addresses 1. Addresses 1. Addresses 1. Addresses 1. Addresses 2. Bestricted 2. Bestricted 3. Addresses 4. Service Improve 4. Addresses 4. Add	Sprature Moember 1991 a Usaro: 1992 and fee is paid) Som 3811, December 1991 a Usaro: 1992 and fee is paid) Som 3811, December 1991 a Usaro: 1992 and fee is paid) Som 3811, December 1991 a Usaro: 1992 and fee is paid)	The write was determed and the day Committee of the day As Article Marghan As Services Type Registrand Registrand	8. Address (Orly It requested and tee is peld) S. Address (Orly It requested and tee is peld) S. Address (Orly It requested and tee is peld) S. Address (Orly It requested and tee is peld)

+ U.S. G.R.O. 1989-238-815

DOMESTIC RETURN RECEIPT

Always obtain signature of addresses or agent and DATE DELIVERED.

8. Addresse (ONLY if requested and fee paid)

PS Form 3811, Apr. 1989

Ceer & L YAM



May 11, 1993

Mailing List Attached

Re: Surface Commingle - Indian Hills State Com Wells

Our Lease NM-4875 - State of New Mexico E-10083

NM-4879 - State of New Mexico L-5098

Section 36, T-20-S, R-24-E,

Eddy County, New Mexico

Gentlemen:

Marathon Oil Company is proposing to surface commingle the production from the wells located on the Indian Hills State Lease in Section 36, T-20-S, R-24-E, N.M.P.M., Eddy County, New Mexico, with all production being metered before commingling. Our records indicate that you are an interest owner in the subject wells and as such, pursuant to NMOCD rules and regulations, are required to provide your consent to the proposed commingling operations which Marathon believes will minimize operation costs and should be beneficial to all interest owners.

Please indicate your approval by signing in the space below and returning one (1) copy of this letter to this office in the enclosed envelope. The second copy is provided for your files. Your prompt reply will be deeply appreciated.

Very truly yours,

Randal P. Wilson, CPL/ESA

Landman

RPW; mmc' Encl.

APPROVED THIS 18 day of May

1993.

By: Robert E. Chambers, Jr.

Title: Independent Executor

Company: Estate of Robert E. Chambers

RP



P.O. Box 552 Midland, TX 79702-0552 Telephone 915/682-1626

May 11, 1993

Mailing List Attached

Re: Surface Commingle - Indian Hills State Com Wells

Our Lease NM-4875 - State of New Mexico E-10083

NM-4879 - State of New Mexico L-5098

Section 36, T-20-S, R-24-E,

Eddy County, New Mexico

Gentlemen:

Marathon Oil Company is proposing to surface commingle the production from the wells located on the Indian Hills State Lease in Section 36, T-20-S, R-24-E, N.M.P.M., Eddy County, New Mexico, with all production being metered before commingling. Our records indicate that you are an interest owner in the subject wells and as such, pursuant to NMOCD rules and regulations, are required to provide your consent to the proposed commingling operations which Marathon believes will minimize operation costs and should be beneficial to all interest owners.

Please indicate your approval by signing in the space below and returning one (1) copy of this letter to this office in the enclosed envelope. The second copy is provided for your files. Your prompt reply will be deeply appreciated.

Very truly yours,

Randal P. Wilson, CPL/ESA

Landman

RPW; mmc' Encl.

DEGEINEL

MAY 20 1993

MARATHUN OIL COMPANY LAND DEPARTMENT MIDLAND, TEXAS APPROVED THIS 14th day of May.

1993.

Llanks

By: Title: Company:

A subsidiary of USX Corporation





May 11, 1993

Mailing List Attached

Re: Surface Commingle - Indian Hills State Com Wells

Our Lease NM-4875 - State of New Mexico E-10083

NM-4879 - State of New Mexico L-5098

Section 36, T-20-S, R-24-E,

Eddy County, New Mexico

Gentlemen:

Marathon Oil Company is proposing to surface commingle the production from the wells located on the Indian Hills State Lease in Section 36, T-20-S, R-24-E, N.M.P.M., Eddy County, New Mexico, with all production being metered before commingling. Our records indicate that you are an interest owner in the subject wells and as such, pursuant to NMOCD rules and regulations, are required to provide your consent to the proposed commingling operations which Marathon believes will minimize operation costs and should be beneficial to all interest owners.

Please indicate your approval by signing in the space below and returning one (1) copy of this letter to this office in the enclosed envelope. The second copy is provided for your files. Your prompt reply will be deeply appreciated.

Very truly yours,

Randal P. Wilson, CPL/ESA

Landman

RPW; mmc' Encl.

REGETVED

MAY 13 1993

MARATHON OIL COMPANY LAND DEPARTMENT MIDLAND, TEXAS APPROVED THIS 12th day of May

1993.

By: W. T. Probandt

Title:

Company: W. T. Probandt





RECEIVEL

MAY. 1 2 1993

May 11, 1993

AND SECTION PHILLIPS PETROLEUM CU ODESSA, TEXAS

Mailing List Attached

Surface Commingle - Indian Hills State Com Wells

Our Lease NM-4875 - State of New Mexico E-10083

NM-4879 - State of New Mexico L-5098

Section 36, T-20-S, R-24-E,

Eddy County, New Mexico

Gentlemen:

Marathon Oil Company is proposing to surface commingle the production from the wells located on the Indian Hills State Lease in Section 36, T-20-S, R-24-E, N.M.P.M., Eddy County, New Mexico, with all production being metered before commingling. Our records indicate that you are an interest owner in the subject wells and as such, pursuant to NMOCD rules and regulations, are required to provide your consent to the proposed commingling operations which Marathon believes will minimize operation costs and should be beneficial to all interest owners.

Please indicate your approval by signing in the space below and returning one (1) copy of this letter to this office in the enclosed envelope. The second copy is provided for your files. Your prompt reply will be deeply appreciated.

Very truly yours,

Randal P. Wilson, CPL/ESA

Landman

RPW; mmc' Encl.

JUN 0 1 1993

MARAIHUN OIL COMPANY LAND DEPARTMENT MIDLAND, TEXAS

APPROVED THIS Z4 day of May

Company:

PIULLES PETROLEUM CO



DECENVE

May 11, 1993

JUN 07 1993

MARATHON OIL CO.
Process & Construction
Midland, Texas

Mailing List Attached

Re: Surface Commingle - Indian Hills State Com Wells

Our Lease NM-4875 - State of New Mexico E-10083

NM-4879 - State of New Mexico L-5098

Section 36, T-20-S, R-24-E,

Eddy County, New Mexico

Gentlemen:

Marathon Oil Company is proposing to surface commingle the production from the wells located on the Indian Hills State Lease in Section 36, T-20-S, R-24-E, N.M.P.M., Eddy County, New Mexico, with all production being metered before commingling. Our records indicate that you are an interest owner in the subject wells and as such, pursuant to NMOCD rules and regulations, are required to provide your consent to the proposed commingling operations which Marathon believes will minimize operation costs and should be beneficial to all interest owners.

Please indicate your approval by signing in the space below and returning one (1) copy of this letter to this office in the enclosed envelope. The second copy is provided for your files. Your prompt reply will be deeply appreciated.

Very truly yours,

Randal P. Wilson, CPL/ESA

Landman

RPW; mmc' Encl.

APPROVED THIS

1993.

Ɓy: Jon P. Tate

Title: Vice President

Company: Southwest Royalties, Inc.





SCURLOCK PERMIAN CORPORATION ● 333 CLAYST. ● P.O. BOX 4648 ● HOUSTON, TX ● 77210-4648 ● (713) 646-4100

(713) 646-4261

Fax (713) 646-4216

JERIL R. BENEDICT

June 7, 1993

Randal P. Wilson, CPL Marathon Oil Company P. O. Box 552 Midland, Texas 79702-0552

RE: SPC No. 010-83670**Indian Hills State Com #3

SPC No. 010-84942**Indian Hills State Com #1

Eddy County, New Mexico

(Our File L596A.22)

Dear Mr. Wilson:

We acknowledge receipt of your letter of May 11, 1993 regarding the surface co-mingling of the production from the captioned wells.

We do not anticipate that this will be a problem, but Marathon, as operator, will have to provide us the monthly production allocation between the wells to enable us to make proper distribution of the sales proceeds. Please coordinate the changeover with our Philip Jasman, Supervisor of Lease Accounting, who may be reached at (713) 646-4456.

Thank you for your assistance and cooperation in this matter.

Buedist-

Very truly yours,

SCURLOCK PERMIAN CORPORATION

deril R. Benedict

cc:

J. D. Bradley (w/o att)

P. Jasman (w/ att)

bjy\june\1596a22.007\jrb8

BEGETVED

JUN 1 A 1993

MARAIHUN OIL COMPANY LAND DEPARTMENT MIDLAND, TEXAS

