Summary of Communications Bradley 30 Federal Com No. 3H

Monarch Oil & Gas, Inc.

:

- 1) Mailed well proposal letter with AFE via certified mail dated 7-26-2012.
- 2) Received green card signed by Viola A. Vigil.

The Kessler Family Trust

- 1) Mailed well proposal letter with AFE via certified mail dated 7-26-2012.
- 2) Received green card signed by Virginia Kessler.

The James K. Lusk and Martha L. Lusk

Trust uta dated 4-29-1992

- 1) Mailed well proposal letter with AFE via certified mail dated 7-26-2012.
- 2) Returned unclaimed.

Bernard Jones

- 1) Mailed well proposal letter with AFE via certified mail dated 7-26-2012.
- 2) Returned unclaimed.

Charles H. Robinson, Jr.

- 1) Mailed well proposal letter with AFE via certified mail dated 7-26-2012.
- 2) Received green card signed by C. Robinson.

Ron J. Green and Amie A. Green

- 1) Mailed well proposal letter with AFE via certified mail dated 7-26-2012.
- 2) Received green card signed by Kim Wood.

Oil Conserva	tion Division
Case NO.	
Exhibit No.	-

 SENDER: COMPLETE THIS SECTION Complete items 1, 2, and 3. Also complete item 4 if Restricted Delivery is desired. Print your name and address on the reverse so that we can return the card to you. Attach this card to the back of the mailpiece, or on the front if space permits. 1. Article Addressed to: 	A. Signature A. Addressee B. Received by (Printed Name) C. Date of Delivery Yiol 2 A. Yiiol 2 A. Yiiol 2 Yiol 2 A. Yiiol 2 Yiol 2 Yiol 3 B. delivery address different from item 1? Yes If YES, enter delivery address below: No	
302 W. Tilden Street Roswell, New Mexico 88203 Attn: Mr. Richard C. Taylor	3. Service Type Ø Certified Mail Express Mail Registered Return Receipt for Merchandise Insured Mail C.O.D. 4. Restricted Delivery? (Extra Fee) Yes	
2. Article Number (Transfer from service label) 7010 18	70 0001 6457 2713	
PS Form 3811, February 2004 Domestic Re	eturn Receipt 102595-02-M-1540	

· ·

•

۹

500 W. TEXAS, SUITE 1020 MIDLAND, TEXAS 79701

> (432) 682-3715 FAX (432) 685-4170

July 26, 2012

Via Certified Mail-Return Receipt No.2713

Monarch Oil & Gas, Inc. c/o May, Taylor & Co. 302 W. Tilden Street Roswell, New Mexico 88203 Attn: Mr. Richard C. Taylor

Re: Bradley "30" Federal Com No. 3H 1830' FNL & 150' FWL (SL) 1700' FNL & 330' FEL (BHL) Section 30, T18S, R30E Eddy County, New Mexico

Gentlemen:

Mewbourne Oil Company ("Mewbourne") as Operator hereby proposes to drill the captioned well at the above referenced surface location (SL) to the referenced bottom hole location (BHL). The proposed well will be drilled to an approximate true vertical depth (TVD) of 8,179 feet subsurface to evaluate the Second Bone Spring Sand interval for oil production. The proposed well will have a measured depth (MD) of approximately 12,677 feet. The S/2N/2 of the captioned Section 30 will be dedicated to the well as the oil proration unit.

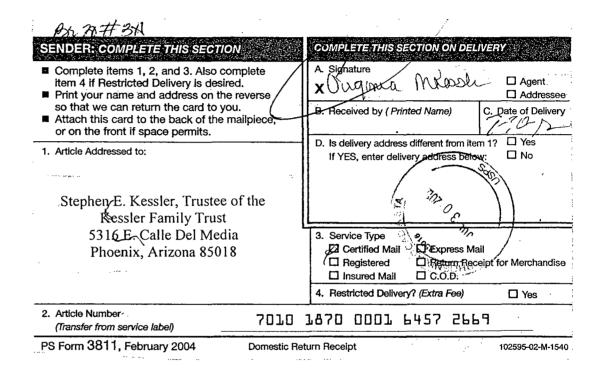
Regarding the above, enclosed for your further handling is our AFE dated July 24, 2012 for the captioned proposed well. In the event Monarch Oil & Gas, Inc. elects to participate in the captioned proposed well, please have the enclosed AFE signed and return to me within thirty (30) days.

Should you have any questions regarding the above, please email me at <u>cmitchell@mewbourne.com</u> or call me at (432) 682-3715.

Sincerely,

Covery mitchell

Corev Mitchell Landman



500 W. TEXAS, SUITE 1020 MIDLAND, TEXAS 79701

> (432) 682-3715 FAX (432) 685-4170

July 26, 2012

Via Certified Mail-Return Receipt No.2669

Stephen E. Kessler, Trustee of the Kessler Family Trust 5316 E. Calle Del Media Phoenix, Arizona 85018

Re: Bradley "30" Federal Com No. 3H 1830' FNL & 150' FWL (SL) 1700' FNL & 330' FEL (BHL) Section 30, T18S, R30E Eddy County, New Mexico

Dear Mr. Kessler:

Mewbourne Oil Company ("Mewbourne") as Operator hereby proposes to drill the captioned well at the above referenced surface location (SL) to the referenced bottom hole location (BHL). The proposed well will be drilled to an approximate true vertical depth (TVD) of 8,179 feet subsurface to evaluate the Second Bone Spring Sand interval for oil production. The proposed well will have a measured depth (MD) of approximately 12,677 feet. The S/2N/2 of the captioned Section 30 will be dedicated to the well as the oil proration unit.

Regarding the above, enclosed for your further handling is our AFE dated July 24, 2012 for the captioned proposed well. In the event you elect to participate in the captioned proposed well, please have the enclosed AFE signed and return to me within thirty (30) days.

Should you have any questions regarding the above, please email me at <u>cmitchell@mewbourne.com</u> or call me at (432) 682-3715.


Sincerely,

MEWBOURNE OIL COMPANY

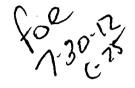
Com mitchell

Corey Mitchell Landman

500 W. TEXAS, SUITE 1020 MIDLAND, TEXAS 79701







James K. and Martha L. Lusk, Trustees of The James K. Lusk and Martha L. Lusk Trust UTA dated 4-29-1000 2115 Barnett Drive NIXIE Roswell, NM 88201

KIE 871 DE 1 00.07/31/12 RETURN TO SENDER NOT DELIVERABLE AS ADDRESSED UNABLE TO FORWARD 79701427970 *1110-10521-27-42 BC: 79701427970

8820324289 @4279

المحمد اللوميلية ليلابع الدابية والتليب ومنالل وروا والتعالي

500 W. TEXAS, SUITE 1020 MIDLAND, TEXAS 79701

> (432) 682-3715 FAX (432) 685-4170

July 26, 2012

Via Certified Mail-Return Receipt No.2683

James K. and Martha L. Lusk, Trustees of The James K. Lusk and Martha L. Lusk Trust UTA dated 4-29-1992 2115 Barnett Drive Roswell, NM 88201

Re: Bradley "30" Federal Com No. 3H 1830' FNL & 150' FWL (SL) 1700' FNL & 330' FEL (BHL) Section 30, T18S, R30E Eddy County, New Mexico

Ladies and Gentlemen:

Mewbourne Oil Company ("Mewbourne") as Operator hereby proposes to drill the captioned well at the above referenced surface location (SL) to the referenced bottom hole location (BHL). The proposed well will be drilled to an approximate true vertical depth (TVD) of 8,179 feet subsurface to evaluate the Second Bone Spring Sand interval for oil production. The proposed well will have a measured depth (MD) of approximately 12,677 feet. The S/2N/2 of the captioned Section 30 will be dedicated to the well as the oil proration unit.

Regarding the above, enclosed for your further handling is our AFE dated July 24, 2012 for the captioned proposed well. In the event you elect to participate in the captioned proposed well, please have the enclosed AFE signed and return to me within thirty (30) days.

Should you have any questions regarding the above, please email me at <u>cmitchell@mewbourne.com</u> or call me at (432) 682-3715.


Sincerely,

z mitcheel

Corey Mitchell Landman

MEWBOURNE OIL COMPANY 500 W. TEXAS, SUITE 1020

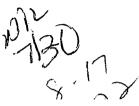
MIDLAND, TEXAS 79701





7010 1870 0001 6457 2515

Bernard Jones 21998 Road 36 Tulare, California 93274



NIXLE 913 SE 1 00 08/29/12 RETURN TO SENDER UNCLAIMED UNABLE TO FORWARD BC: 79701427970 72810-14107-27-36

932743646664279

~

. .

500 W. TEXAS, SUITE 1020 MIDLAND, TEXAS 79701

> (432) 682-3715 FAX (432) 685-4170

July 26, 2012

Via Certified Mail-Return Receipt No.2515

Bernard Jones 21998 Road 36 Tulare, California 93274

Re: Bradley "30" Federal Com No. 3H 1830' FNL & 150' FWL (SL) 1700' FNL & 330' FEL (BHL) Section 30, T18S, R30E Eddy County, New Mexico

Dear Mr. Jones:

Mewbourne Oil Company ("Mewbourne") as Operator hereby proposes to drill the captioned well at the above referenced surface location (SL) to the referenced bottom hole location (BHL). The proposed well will be drilled to an approximate true vertical depth (TVD) of 8,179 feet subsurface to evaluate the Second Bone Spring Sand interval for oil production. The proposed well will have a measured depth (MD) of approximately 12,677 feet. The S/2N/2 of the captioned Section 30 will be dedicated to the well as the oil proration unit.

Regarding the above, enclosed for your further handling is our AFE dated July 24, 2012 for the captioned proposed well. In the event you elect to participate in the captioned proposed well, please have the enclosed AFE signed and return to me within thirty (30) days.

Should you have any questions regarding the above, please email me at <u>cmitchell@mewbourne.com</u> or call me at (432) 682-3715.

Sincerely,

Covery mitcheel

Corev Mitchell Landman

	 SENDER: COMPLETE THIS SECTION Complete items 1, 2, and 3. Also complete item 4 if Restricted Delivery is desired. Print your name and address on the reverse so that we can return the card to you. Attach this card to the back of the mailpiece, or on the front if space permits. 1. Article Addressed to: Charles H. Robinson, Jr. 	A. Signature Agent X Agent B. Received by (<i>Printed Name</i>) C. Date of Delivery D. Is delivery address different from item 1? Yes If YES, enter delivery address below: No	
	3021 Bryn Mawr Dr. Dallas, Texas 75225-7819	3. Service Type Certified Mail Express Mail Registered Return Receipt for Merchandise Insured Mail C.O.D.	
`		4. Restricted Delivery? (Extra Fee)	
	2. Article Number (Transfer from service label)	1870 0001 6457 2539	
	PS Form 3811, February 2004 Domestic R	eturn Receipt 102595-02-M-1540	

500 W. TEXAS, SUITE 1020 MIDLAND, TEXAS 79701

> (432) 682-3715 FAX (432) 685-4170

July 26, 2012

Via Certified Mail-Return Receipt No.2539

Charles H. Robinson, Jr. 3021 Bryn Mawr Dr. Dallas, Texas 75225-7819

Re: Bradley "30" Federal Com No. 3H 1830' FNL & 150' FWL (SL) 1700' FNL & 330' FEL (BHL) Section 30, T18S, R30E Eddy County, New Mexico

Dear Mr. Robinson:

Mewbourne Oil Company ("Mewbourne") as Operator hereby proposes to drill the captioned well at the above referenced surface location (SL) to the referenced bottom hole location (BHL). The proposed well will be drilled to an approximate true vertical depth (TVD) of 8,179 feet subsurface to evaluate the Second Bone Spring Sand interval for oil production. The proposed well will have a measured depth (MD) of approximately 12,677 feet. The S/2N/2 of the captioned Section 30 will be dedicated to the well as the oil proration unit.

Regarding the above, enclosed for your further handling is our AFE dated July 24, 2012 for the captioned proposed well. In the event you elect to participate in the captioned proposed well, please have the enclosed AFE signed and return to me within thirty (30) days.

Should you have any questions regarding the above, please email me at <u>cmitchell@mewbourne.com</u> or call me at (432) 682-3715.

Sincerely,

Corey mitchell

Corey Mitchell Landman

	 SENDER: COMPLETETHIS SECTION Complete items 1, 2, and 3. Also complete item 4 if Restricted Delivery is desired. Print your name and address on the reverse so that we can return the card to you. Attach this card to the back of the mailpiece, or on the front if space permits. 	A. Signature A. Signature A. Signature A. Signature A. Signature A. Signature C. Date of Delivery C. Date of Delivery
	1. Article Addressed to:	 D. Is delivery address different from item 1? Yes If YES, enter delivery address below: No
	Ron J. Green and Amie A. Green 110 West County Club, Ste. 6	
· · · · · · · · · · · · · · · · · · ·	Roswell, New Mexico 88201	Service Type Generative Mail Certified Mail Express Mail Registered Return Receipt for Merchandise Insured Mail C.O.D.
		4. Restricted Delivery? (Extra Fee) Yes
	2. Article Number- (Transfer from service label) 7010	1870 0001 6457 2782
	PS Form 3811, February 2004 Domestic R	Return Receipt 102595-02-M-1540

· · · · ·

500 W. TEXAS, SUITE 1020 MIDLAND, TEXAS 79701

> (432) 682-3715 FAX (432) 685-4170

July 26, 2012

Via Certified Mail-Return Receipt No.2782

Ron J. Green and Amie A. Green 110 West County Club, Ste. 6 Roswell, New Mexico 88201

Re: Bradley "30" Federal Com No. 3H 1830' FNL & 150' FWL (SL) 1700' FNL & 330' FEL (BHL) Section 30, T18S, R30E Eddy County, New Mexico

Dear Mr. and Mrs. Green:

Mewbourne Oil Company ("Mewbourne") as Operator hereby proposes to drill the captioned well at the above referenced surface location (SL) to the referenced bottom hole location (BHL). The proposed well will be drilled to an approximate true vertical depth (TVD) of 8,179 feet subsurface to evaluate the Second Bone Spring Sand interval for oil production. The proposed well will have a measured depth (MD) of approximately 12,677 feet. The S/2N/2 of the captioned Section 30 will be dedicated to the well as the oil proration unit.

Regarding the above, enclosed for your further handling is our AFE dated July 24, 2012 for the captioned proposed well. In the event you elect to participate in the captioned proposed well, please have the enclosed AFE signed and return to me within thirty (30) days.

Should you have any questions regarding the above, please email me at <u>cmitchell@mewbourne.com</u> or call me at (432) 682-3715.

Sincerely,

MEWBOURNE OIL COMPANY

ivery mitchell

Corey Mitchell Landman