# Summary of Communications True Grit "8" B3BO Federal Com No. 1H

#### Karlos Bill Kothman

- 1) Mailed well proposal letter with AFE via certified mail dated 1-21-2014. Letter also contained option to lease interest in lieu of participating.
- 2) Received green card signed by Sheba Kothman.
- 3) 3-3-2014, Jim Bruce received a phone call from Ken Kothman (son of Karlos) inquiring about what was going on. Jim sent me an email requesting I get in touch with Mr. Kothman. I called Mr. Kothman and a lady answered the phone and said this property was being forwarded to an attorney for further handling. I have not heard anything since from Mr. Kothman or an attorney.

#### Shackelford Oil Properties, Inc.

- 1) Mailed well proposal letter with AFE via certified mail dated 1-21-2014. Letter also contained option to lease interest in lieu of participating.
- 2) Received green card signed by Sam Shackelford.
- 3) 1-28-2014, talked with Mr. Shackelford about our proposal. He said he would prefer to lease his interest but was concerned that our bonus amount was too low. I informed Mr. Shackelford that the bonus amount we were offering was the most we had paid in the area for a lease. He said he would do some research and get back to me when he got back to his office. I have not heard back from Shackelford.

#### Henry Clark and Burnetta Clark

- 1) Mailed well proposal letter with AFE via certified mail dated 1-21-2014. Letter also contained option to lease interest in lieu of participating.
- 2) Received green card signed by J. Clark.
- 3) 1-25-2014, received email from Frank Clark stating Henry and Burnetta Clark have passed away. He said him and his siblings would like to lease.
- 4) 1-27-2014, emailed Frank Clark back inquiring if his parents had a will. He emailed me back giving a brief history of his parents' estates.
- 5) 2-4-2014, I emailed Frank Clark a couple of Affidavits of Heirships to fill out.
- 6) 2-24-2014, I received the Affidavits of Frank Clark and requested a copy of his parents' will.
- 7) 3-6-2014, received copy of Henry and Burnetta Clark's will and other respective documents from Sadie L. Pickering.
- 8) I will send out oil and gas leases to be executed by the heirs of Henry and Burnetta Clark.

#### Sally Rodgers

- 1) Mailed well proposal letter with AFE via certified mail dated 1-21-2014.
- 2) Received green card signed by ???.

Oil Conservation Division
Case No. 2
Exhibit No. 2

#### C.H. Patterson

- 1) Unable to find valid address.
- 2) Last seen in the chain of title in 1991.
- 3) I tried to find a lead by talking with the other mineral owners, internet searches, county searches. Did not turn up any leads.

#### Lucille Hayes

- 1) Unable to find valid address.
- 2) Last seen in the chain of title in 1991.
- 3) I tried to find a lead by talking with the other mineral owners, internet searches, county searches. Did not turn up any leads.

#### Clifford Patterson

- 1) Unable to find valid address.
- 2) Last seen in the chain of title in 1991.
- I tried to find a lead by talking with the other mineral owners, internet searches, county searches. Did not turn up any leads.

#### Tom Tietjen

- 1) Mailed well proposal letter with AFE via certified mail dated 1-21-2014. Letter also contained option to acquire interest in lieu of participating.
- 2) Received green card signed by Christine Tietjen.

#### Dave Elkins

- 1) Mailed well proposal letter with AFE via certified mail dated 1-21-2014. Letter also contained option to acquire interest in lieu of participating.
- 2) Returned unclaimed.

#### Fred Elkins

- 1) Mailed well proposal letter with AFE via certified mail dated 1-21-2014. Letter also contained option to acquire interest in lieu of participating.
- 2) Returned unclaimed.

#### Hattie Elkins

- 1) Mailed well proposal letter with AFE via certified mail dated 1-21-2014. Letter also contained option to acquire interest in lieu of participating.
- 2) Returned unclaimed.

#### Mildred Elkins Allen

- 1) Mailed well proposal letter with AFE via certified mail dated 1-21-2014. Letter also contained option to acquire interest in lieu of participating.
- 2) Returned unclaimed.
- 3) 3-9-2014, I received an email from Joy Burns stating she is the daughter of Mildred Allen and she is deceased.
- 4) 3-10-2013, I emailed Mrs. Burns and requested a copy of her mother's will.
- 5) 3-25-2014, I received an email from Mrs. Burns stating she is getting the respective paperwork together. I have not received a copy of the will yet.

#### Louis Eugene Marable

- 1) Mailed well proposal letter with AFE via certified mail dated 1-21-2014. Letter also contained option to acquire interest in lieu of participating.
- 2) Returned unclaimed.

#### Tommy L. Elkins

- 1) Mailed well proposal letter with AFE via certified mail dated 1-21-2014. Letter also contained option to acquire interest in lieu of participating.
- 2) Received green card signed by ???.

#### Betty Harris

- 1) Mailed well proposal letter with AFE via certified mail dated 1-21-2014. Letter also contained option to acquire interest in lieu of participating.
- 2) Returned unclaimed.
- 3) 3-7-2014, received phone call from Tyra Van Belle stating she is the daughter of Betty Harris and she is deceased.
- 4) 3-11-2014, I emailed Tyra a couple of Affidavits of Heirship to fill out.
- 5) 3-23-2014, Tyra emailed me the completed Affidavits.
- 6) 3-24-2014, I emailed Tyra requesting the original Affidavits as well as a copy of the respective wills. She located one but was looking for the other. I am waiting to receive the respective wills in the mail.

#### Sheryl Tietjen Clawson

- 1) Mailed well proposal letter with AFE via certified mail dated 1-21-2014. Letter also contained option to acquire interest in lieu of participating.
- 2) Returned unclaimed.

#### Joe Tietjen

- 1) Mailed well proposal letter with AFE via certified mail dated 1-21-2014. Letter also contained option to acquire interest in lieu of participating.
- 2) Received green card signed by Julie Ledbetter.
- 3) 2-26-2014, received message from Lee Tietjen stating his father was Joe Tietjen and he deceased.
- 4) 3-4-2014, I called Mr. Tietjen back to discuss this interest. He did not answer and I left a message for him to call me back. I have not heard back from Mr. Tietjen.

#### Wayne Harris

- 1) Mailed well proposal letter with AFE via certified mail dated 1-21-2014. Letter also contained option to acquire interest in lieu of participating.
- 2) Received green card signed by ???.

#### Jim Elkins

- 1) Mailed well proposal letter with AFE via certified mail dated 1-21-2014. Letter also contained option to acquire interest in lieu of participating.
- 2) Returned unclaimed.
- 3) 3-7-2014, I received a phone call from Mr. Jim Elkins stating he had moved.
- 4) 3-12-2014, I talked with Mr. Elkins and he gave me his new address.

5) 3-12-2014, Mailed well proposal letter with AFE via certified mail to his new address. Letter also contained option to acquire interest in lieu of participating.

#### Mark Elkins, Jr.

- 1) Mailed well proposal letter with AFE via certified mail dated 1-21-2014. Letter also contained option to acquire interest in lieu of participating.
- 2) Received green card signed by Mark Elkins.
- 3) 2-19-2013, received email from Thelma Elkins requesting I call her to discuss this interest. I talked to Thelma and she stated she is the daughter of Mark Elkins, Jr. and he is deceased.
- 4) 2-24-2013, I emailed Thelma an Affidavit of Heirship to fill out. I have not received this Affidavit back yet.
- 5) 3-6-2014, receive phone call from Thelma Elkins stating she may be able to help me locate the other owners.
- 6) 3-6-2014, I emailed Thelma the other owners that I have unable to get in touch with to see if she could help me out.

#### Jack Elkins

- 1) Mailed well proposal letter with AFE via certified mail dated 1-21-2014. Letter also contained option to acquire interest in lieu of participating.
- 2) Received green card signed by Bert Robison.

#### Keith Elkins

- 1) Mailed well proposal letter with AFE via certified mail dated 1-21-2014. Letter also contained option to acquire interest in lieu of participating.
- 2) Received green card signed by Cynthia Elkins.
- 3) 3-7-2014, I received a phone call from Mrs. Debbie Truby stating she is the daughter of Keith Elkins and he is deceased. She gave me a new address to send correspondence to.
- 4) 3-12-2014, Mailed well proposal letter with AFE via certified mail to the new address. Letter also contained option to acquire interest in lieu of participating.

#### Kin Elkins

- 1) Mailed well proposal letter with AFE via certified mail dated 1-21-2014. Letter also contained option to acquire interest in lieu of participating.
- 2) Received green card signed by Kin Elkins.

#### D.J. Elkins

- 1) Mailed well proposal letter with AFE via certified mail dated 1-21-2014. Letter also contained option to acquire interest in lieu of participating.
- 2) Received green card signed by Gwen Elkins.

#### Lynn Elkins

- 1) Mailed well proposal letter with AFE via certified mail dated 1-21-2014. Letter also contained option to acquire interest in lieu of participating.
- 2) Received green card signed by Lynn Elkins.



True Grit 8-1
jamesbruc
to:
cmitchell
03/03/2014 11:19 AM
Hide Details
From: jamesbruc@aol.com

To: cmitchell@Mewbourne.com

History: This message has been replied to.

Corey: I got a call from Ken Kothman, the son of Karlos Bill Kotham (deceased) and wife Sheba Kothman. I explained what was going on, and I think he would like to lease (on behalf of his mother and estate). He said there was a probate done on his father's estate.

His phone number is 432-345-6781, and his e-mail is <a href="helicoptergypsies@yahoo.com">helicoptergypsies@yahoo.com</a>. Why don't you contact him. He asked about the amount of the interest, but I said I didn't know. I said it was probably a small unleased interest.

Jim



Date: January 25, 2014

Simple Certified:

The following is in response to your January 25, 2014 request for delivery information on your Certified Mail™/RRE item number 9414810699945003748809. The delivery record shows that this item was delivered on January 24, 2014 at 12:16 pm in MASON, TX 76856. The scanned image of the recipient information is provided below.

Signature of Recipient:

Address of Recipient:

Thank you for selecting the Postal Service for your mailing needs.

If you require additional assistance, please contact your local Post Office or postal representative.

Sincerely, United States Postal Service

> Karlos Bill Kithman PO Box 1017 Mason, TX 76856

Reference #: Ture Grit 8 Prospect cm

500 W. TEXAS, SUITE 1020 MIDLAND, TEXAS 79701

> (432) 682-3715 FAX (432) 685-4170

January 21, 2014

Via Certified Mail

Karlos Bill Kothman P.O. Box 1017 Mason, Texas 76856

Re: True Grit "8" Prospect
True Grit "8" B3BO Fed Com No. 1H
439' FNL & 2004' FEL (SL)
330' FSL & 1980' FEL (BHL)
Section 8, T22S, R25E
Eddy County, New Mexico

Dear Mr. Kothman:

Mewbourne Oil Company ("Mewbourne") as Operator is interested in drilling one or more wells under the captioned Section 8.

In reference to the above, Mewbourne as Operator hereby proposes to drill the captioned well at the referenced surface location (SL) to the referenced bottom hole location (BHL). The proposed well will be drilled to a true vertical depth ("TVD") of approximately 7,620 feet subsurface to evaluate the Third Bone Spring Sand in the Bone Spring formation for oil production. The proposed well will have a horizontal measured depth ("MD") of approximately 11,900 feet. The W/2E/2 of the captioned Section 8 will be dedicated to the well as the pooled oil proration unit and project area.

Regarding the above, enclosed for your further handling is our AFE dated January 16, 2014 for the captioned proposed well. In the event you elect to participate in the proposed well, please execute the enclosed AFE and return to me within thirty (30) days. Upon my receipt of same, I'll forward you our Operating Agreement for consideration and execution.

If you do not wish to participate in the drilling of the above captioned well, Mewbourne hereby offers you \$200.00 per net acre for a three (3) year paid-up Oil and Gas lease providing for a 1/4 royalty interest covering your undivided 4.166667% mineral interest (6.666667 net mineral acres) in the SE/4 of the captioned Section 8.

The above offer is subject to your acceptance and Mewbourne's approval of title and lease form. If you would like to lease your interest, please get in touch with me by phone or email as soon as possible and I will forward you an Oil and Gas Lease for review and execution.

Karlos Bill Kothman True Grit "8" Prospect January 21, 2014 Page 2 of 2

Should you have any questions regarding the above, please email me at <a href="mailto:cmitchell@mewbourne.com">cmitchell@mewbourne.com</a> or call me at (432) 682-3715.

Sincerely,

MEWBOURNE OIL COMPANY

Corey Mitchell Landman



Date: January 28, 2014

Simple Certified:

The following is in response to your January 28, 2014 request for delivery information on your Certified Mail™/RRE item number 9414810699945003748113. The delivery record shows that this item was delivered on January 28, 2014 at 8:57 am in RUIDOSO, NM 88345. The scanned image of the recipient information is provided below.

Signature of Recipient:

SAM L. SHACHELEOUS

Address of Recipient:

NOG MECHEN ON

Thank you for selecting the Postal Service for your mailing needs.

If you require additional assistance, please contact your local Post Office or postal representative.

Sincerely, United States Postal Service

> Shackleford Oil Properties, Inc. 1096 MECHEM DR RUIDOSO, NM 88345 Reference #: True Grit 8 Prospect cm

500 W. TEXAS, SUITE 1020 MIDLAND, TEXAS 79701

> (432) 682-3715 FAX (432) 685-4170

January 21, 2014

Via Certified Mail

Shackelford Oil Properties, Inc. 1096 Mechem Drive Ruidoso, New Mexico 88345

Re: True Grit "8" Prospect
True Grit "8" B3BO Fed Com No. 1H
439' FNL & 2004' FEL (SL)
330' FSL & 1980' FEL (BHL)
Section 8, T22S, R25E
Eddy County, New Mexico

#### Gentlemen:

Mewbourne Oil Company ("Mewbourne") as Operator is interested in drilling one or more wells under the captioned Section 8.

In reference to the above, Mewbourne as Operator hereby proposes to drill the captioned well at the referenced surface location (SL) to the referenced bottom hole location (BHL). The proposed well will be drilled to a true vertical depth ("TVD") of approximately 7,620 feet subsurface to evaluate the Third Bone Spring Sand in the Bone Spring formation for oil production. The proposed well will have a horizontal measured depth ("MD") of approximately 11,900 feet. The W/2E/2 of the captioned Section 8 will be dedicated to the well as the pooled oil proration unit and project area.

Regarding the above, enclosed for your further handling is our AFE dated January 16, 2014 for the captioned proposed well. In the event you elect to participate in the proposed well, please execute the enclosed AFE and return to me within thirty (30) days. Upon my receipt of same, I'll forward you our Operating Agreement for consideration and execution.

If you do not wish to participate in the drilling of the above captioned well, Mewbourne hereby offers you \$200.00 per net acre for a three (3) year paid-up Oil and Gas lease providing for a 1/4 royalty interest covering your undivided 1.041667% mineral interest (1.666666 net mineral acres) in the SE/4 of the captioned Section 8.

The above offer is subject to your acceptance and Mewbourne's approval of title and lease form. If you would like to lease your interest, please get in touch with me by phone or email as soon as possible and I will forward you an Oil and Gas Lease for review and execution.

Shackelford Oil Properties, Inc.
True Grit "8" Prospect
January 21, 2014
Page 2 of 2

Should you have any questions regarding the above, please email me at <a href="mailto:cmitchell@mewbourne.com">cmitchell@mewbourne.com</a> or call me at (432) 682-3715.

Sincerely,

MEWBOURNE OIL COMPANY

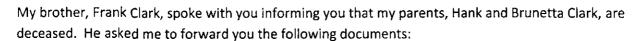
Corey Mitchell Landman March 6, 2014

To:

Melbourne Oil Company

500 W. Texas, Suite 1020

Midland, Texas 79701



- 1. Death Certificate for Henry Franklin Clark (H. F. Clark)
- 2. Death Certificate for Brunetta Clark
- 3. Last Will and Testament of Henry Franklin Clark (H.F.Clark)
- 4. Probate Certificate for estate of Henry Franklin Clark
- 5. Copy of Mineral Deed of Personal Representative for another oil lease divided between the four heirs of Henry Clark

I hope this is the information you require. The addresses of the four heirs are as follows:

Sadie Lou Pickering, 2928 Cotton Boll Cove, Germantown, TN 38138 901-754-9058


James Russell Clark, 18207 Sagegrove, Houston, TX, 77084

Franklin Augustus Clark, P O Box 231, Monte Vista, CO 81144

Reginna Kaye Burns, 9540 Purcell Drive, Potomac, MD 20854

Sincerely,

Sadie L Pickering





Re: clark oil lease Corey Mitchell to: FACCOMPANY

02/25/2014 07:52 AM

Frank.

We will need them to confirm the distribution of the respective estates. Thanks. Have a great day.

Corey Mitchell Land Department Mewbourne Oil Company 500 West Texas, Suite 1020 Midland, TX 79701 Bus. (432) 682-3715 Fax (432) 685-4170

FACCOMPANY

i would have to get those from my sister in mem... 02/24/2014 06:16:27 PM

From: To:

FACCOMPANY@aol.com cmitchell@Mewbourne.com

Date:

02/24/2014 06:16 PM

Subject:

Re: clark oil lease

i would have to get those from my sister in memphis as she was the executor, if you have to have them it will take awhile so let me know.

In a message dated 2/24/2014 3:44:07 P.M. Mountain Standard Time, cmitchell@Mewbourne.com writes: Frank.

I received the executed Affidavits today. Thanks for getting these to me. Do you happen to have a copy of the Will for Bernetta Clark and a copy of the Probate Proceedings for Henry Clark that you could send me? Thanks. Have a great day.

Corey Mitchell Land Department Mewbourne Oil Company 500 West Texas, Suite 1020 Midland, TX 79701 Bus. (432) 682-3715 Fax (432) 685-4170

From: Corey Mitchell/Mewbourne To: FACCOMPANY@aol.com Date: 02/04/2014 04:21 PM Subject: Re: clark oil lease

Frank.

Sorry I am just now getting back to you on this. I have attached a couple of Affidavits below. Please review and have them filled out by a disinterested party. Maybe a family friend that is familiar with the

history of Henry and Bernetta Clark. This should get us started in the right direction. Let me know if you have any questions. Thanks for your time and help. Have a great day.

[attachment "Bernetta Clark Affidavit.doc" deleted by Corey Mitchell/Mewbourne] [attachment "Henry Clark Affidavit.doc" deleted by Corey Mitchell/Mewbourne)

Corey Mitchell Land Department Mewbourne Oil Company 500 West Texas, Suite 1020 Midland, TX 79701 Bus. (432) 682-3715 Fax (432) 685-4170

From: FACCOMPANY@aol.com To: cmitchell@mewbourne.com Date: 01/25/2014 10:02 AM

Subject: clark oil lease

mr mitchell, henry and burnetta clark are deceased. my brother and two sisters inherited their estate, we would be interested in leasing the minerals you have captioned in your letter, however, we are unfamiliar with new mexico mineral rights, we would appreciate your help in directing us to someone who could transfer ownership to us so we could execute the lease with you, you can e-mail me at faccompany@aol.com or call my cell at 719-580-0732, the po box is a valid mailing address looking forward to working with you, frank a. clark.



Re: clark oil lease FACCOMPANY

to: cmitchell 01/27/2014 06:09 PM

Hide Details

From: FACCOMPANY@aol.com

To: cmitchell@Mewbourne.com

mother passed in 1997 and the roll over will left everything to dad, he passed in 2004 and left everything equally to the four children, the lawyer who handled everything passed in 2007, my sister might have copies of the will but the affidavit of heirship sounds like the easiest way to go, if it is one document we all need to sign or four separate documents if you will send them to me i will forward them to the other with a letter, i don't know if we have the actual legal description of the minerals so if you have that please send it also, mail to frank a clark, cpa, p.o. box 231, monte vista, co 81144, thanks for the help

In a message dated 1/27/2014 7:25:07 A.M. Mountain Standard Time, cmitchell@Mewbourne.com writes:

#### Frank,

Thanks for getting in touch with me. Did Henry and/or Brunetta have a will? If not, I can send you an Affidavit of Heirship to help get things moving forward. Let me know what you find out. Thanks again. Have a great day.

Corey Mitchell Land Department Mewbourne Oil Company 500 West Texas, Suite 1020 Midland, TX 79701 Bus. (432) 682-3715 Fax (432) 685-4170

From: FACCOMPANY@aol.com
To: cmitchell@mewbourne.com
Date: 01/25/2014 10:02 AM
Subject: clark oil lease

mr mitchell, henry and burnetta clark are deceased. my brother and two sisters inherited their estate. we would be interested in leasing the minerals you have captioned in your letter. however, we are unfamiliar with new mexico mineral rights. we would appreciate your help in directing us to someone who could transfer ownership to us so we could execute the lease with you. you can e-mail me at faccompany@aol.com or call my cell at 719-580-0732. the po box is a valid mailing address looking forward to working with you. frank a. clark.



Date: January 25, 2014

Simple Certified:

The following is in response to your January 25, 2014 request for delivery information on your Certified Mail™/RRE item number 9414810699945003749028. The delivery record shows that this item was delivered on January 24, 2014 at 4:16 pm in MONTE VISTA, CO 81144. The scanned image of the recipient information is provided below.

Signature of Recipient:

Address of Recipient:

more U.Sto. Co

Thank you for selecting the Postal Service for your mailing needs.

If you require additional assistance, please contact your local Post Office or postal representative.

Sincerely, United States Postal Service

> Henry Clark and Bernetta Clark PO BOX 231 MONTE VISTA, CO 81144 Reference #: Ture Grit 8 Prospect cm

500 W. TEXAS, SUITE 1020 MIDLAND, TEXAS 79701

(432) 682-3715 FAX (432) 685-4170

January 21, 2014

Via Certified Mail

Henry Clark and Bernetta Clark P.O. Box 231 Monte Vista, Colorado 81144

Re: True Grit "8" Prospect
True Grit "8" B3BO Fed Com No. 1H
439' FNL & 2004' FEL (SL)
330' FSL & 1980' FEL (BHL)
Section 8, T22S, R25E
Eddy County, New Mexico

Dear Mr. and Mrs. Clark:

Mewbourne Oil Company ("Mewbourne") as Operator is interested in drilling one or more wells under the captioned Section 8.

In reference to the above, Mewbourne as Operator hereby proposes to drill the captioned well at the referenced surface location (SL) to the referenced bottom hole location (BHL). The proposed well will be drilled to a true vertical depth ("TVD") of approximately 7,620 feet subsurface to evaluate the Third Bone Spring Sand in the Bone Spring formation for oil production. The proposed well will have a horizontal measured depth ("MD") of approximately 11,900 feet. The W/2E/2 of the captioned Section 8 will be dedicated to the well as the pooled oil proration unit and project area.

Regarding the above, enclosed for your further handling is our AFE dated January 16, 2014 for the captioned proposed well. In the event you elect to participate in the proposed well, please execute the enclosed AFE and return to me within thirty (30) days. Upon my receipt of same, I'll forward you our Operating Agreement for consideration and execution.

If you do not wish to participate in the drilling of the above captioned well, Mewbourne hereby offers you \$200.00 per net acre for a five (5) year paid-up Oil and Gas lease providing for a 3/16 royalty interest covering your undivided 1.041667% mineral interest (1.666666 net mineral acres) in the SE/4 of the captioned Section 8.

The above offer is subject to your acceptance and Mewbourne's approval of title and lease form. If you would like to lease your interest, please get in touch with me by phone or email as soon as possible and I will forward you an Oil and Gas Lease for review and execution.

Henry and Bernetta Clark
True Grit "8" Prospect
January 21, 2014
Page 2 of 2

Should you have any questions regarding the above, please email me at <u>cmitchell@mewbourne.com</u> or call me at (432) 682-3715.

Sincerely,

MEWBOURNE OIL COMPANY

Coney Mitchell
Corey Mitchell

Landman




Date: January 25, 2014


Simple Certified:

The following is in response to your January 25, 2014 request for delivery information on your Certified Mail™/RRE item number 9414810699945003748137. The delivery record shows that this item was delivered on January 23, 2014 at 10:31 am in SANTA FE, NM 87508. The scanned image of the recipient information is provided below.

Signature of Recipient:



Address of Recipient:



Thank you for selecting the Postal Service for your mailing needs.

If you require additional assistance, please contact your local Post Office or postal representative.

Sincerely, United States Postal Service

> Sally Rodgers 152 ARROYO HONDO RD SANTA FE, NM 87508 Reference #: True Grit 8 Prospect cm

500 W. TEXAS, SUITE 1020 MIDLAND, TEXAS 79701

> (432) 682-3715 FAX (432) 685-4170

January 21, 2014

<u>Via Certified Mail</u>

Sally Rodgers 152 Arroyo Hondo Road Santa Fe, New Mexico 87505

Re:

True Grit "8" Prospect
True Grit "8" B3BO Fed Com No. 1H
439' FNL & 2004' FEL (SL)
330' FSL & 1980' FEL (BHL)
Section 8, T22S, R25E
Eddy County, New Mexico

Dear Ms. Rodgers:

Mewbourne Oil Company ("Mewbourne") as Operator is interested in drilling one or more wells under the captioned Section 8. Apparently, you own 0.416667% mineral interest (0.666666 net acres) in the SE/4 of the captioned Section 8.

In reference to the above, Mewbourne as Operator hereby proposes to drill the captioned well at the referenced surface location (SL) to the referenced bottom hole location (BHL). The proposed well will be drilled to a true vertical depth ("TVD") of approximately 7,620 feet subsurface to evaluate the Third Bone Spring Sand in the Bone Spring formation for oil production. The proposed well will have a horizontal measured depth ("MD") of approximately 11,900 feet. The W/2E/2 of the captioned Section 8 will be dedicated to the well as the pooled oil proration unit and project area.

Regarding the above, enclosed for your further handling is our AFE dated January 16, 2014 for the captioned proposed well. In the event you elect to participate in the proposed well, please execute the enclosed AFE and return to me within thirty (30) days. Upon my receipt of same, I'll forward you our Operating Agreement for consideration and execution.

Should you have any questions regarding the above, please email me at <a href="mailto:cmitchell@mewbourne.com">cmitchell@mewbourne.com</a> or call me at (432) 682-3715.

Sincerely,

MEWBOURNE OIL COMPANY

Covery Mitchell
Landman



Date: January 28, 2014

Simple Certified:

The following is in response to your January 28, 2014 request for delivery information on your Certified Mail™/RRE item number 9414810699945003748014. The delivery record shows that this item was delivered on January 27, 2014 at 1:51 pm in HOMER, AK 99603. The scanned image of the recipient information is provided below.

Signature of Recipient:

Thristine Tietien

Address of Recipient:

53125 Est Ind Rd Homer AT 99603

Thank you for selecting the Postal Service for your mailing needs.

If you require additional assistance, please contact your local Post Office or postal representative.

Sincerely, United States Postal Service

> Tom Tietjen 53125 E END RD HOMER, AK 99603

Reference #: True Grit 8 Prospect cm

500 W. TEXAS, SUITE 1020 MIDLAND, TEXAS 79701

> (432) 682-3715 FAX (432) 685-4170

January 21, 2014

Via Certified Mail

Tom Tietjen 53125 E. End Road Homer Alaska 99603

Re: True Grit "8" Prospect
True Grit "8" B3BO Fed Com No. 1H
439' FNL & 2004' FEL (SL)
330' FSL & 1980' FEL (BHL)
Section 8, T22S, R25E
Eddy County, New Mexico

Dear Mr. Tietjen:

Mewbourne Oil Company ("Mewbourne") as Operator is interested in drilling one or more wells under the captioned Section 8.

In reference to the above, Mewbourne as Operator hereby proposes to drill the captioned well at the referenced surface location (SL) to the referenced bottom hole location (BHL). The proposed well will be drilled to a true vertical depth ("TVD") of approximately 7,620 feet subsurface to evaluate the Third Bone Spring Sand in the Bone Spring formation for oil production. The proposed well will have a horizontal measured depth ("MD") of approximately 11,900 feet. The W/2E/2 of the captioned Section 8 will be dedicated to the well as the pooled oil proration unit and project area.

Regarding the above, enclosed for your further handling is our AFE dated January 16, 2014 for the captioned proposed well. In the event you elect to participate in the proposed well, please execute the enclosed AFE and return to me within thirty (30) days. Upon my receipt of same, I'll forward you our Operating Agreement for consideration and execution.

If you do not wish to participate in the drilling of the above captioned well, Mewbourne hereby offers you \$50.00 to acquire your undivided 0.181090% mineral interest (0.289744 net mineral acres) in the SE/4 of the captioned Section 8.

The above offer is subject to your acceptance and Mewbourne's approval of title and deed form. If you would like to sell your interest, please get in touch with me by phone or email as soon as possible and I will forward you a Mineral Deed for review and execution.

Tom Tietjen
True Grit "8" Prospect
January 21, 2014
Page 2 of 2

Should you have any questions regarding the above, please email me at <u>cmitchell@mewbourne.com</u> or call me at (432) 682-3715.

Sincerely,

MEWBOURNE OIL COMPANY

Corey Mitchell
Landman

## WEIGHTHE DEWALD

Mewbourne Oil Company Corey Mitchell 500 West Texas Ave Ste 1020 MIDLAND TX 79701-4279 Ture Grit 8 Prospect cm

US POSTAGE AND FEES PAID

FIRST CLASS
Jan 21 2014
Mailed from ZIP 79701
1 oz First Class Mail
Flats Rate
CID: 55133



071800534813

. USPS CERTIFIED MAIL



NIXIE

873173004-1N

02/11/14

RETURN TO SENDER
UNCLAIMED
UNABLE TO FORWARD
RETURN TO SENDER

500 W. TEXAS, SUITE 1020 MIDLAND, TEXAS 79701

> (432) 682-3715 FAX (432) 685-4170

January 21, 2014

Via Certified Mail

Dave Elkins P.O. Box 100 Gamerco, New Mexico 87317

Re: True Grit "8" Prospect
True Grit "8" B3BO Fed Com No. 1H
439' FNL & 2004' FEL (SL)
330' FSL & 1980' FEL (BHL)
Section 8, T22S, R25E
Eddy County, New Mexico

Dear Mr. Elkins:

Mewbourne Oil Company ("Mewbourne") as Operator is interested in drilling one or more wells under the captioned Section 8.

In reference to the above, Mewbourne as Operator hereby proposes to drill the captioned well at the referenced surface location (SL) to the referenced bottom hole location (BHL). The proposed well will be drilled to a true vertical depth ("TVD") of approximately 7,620 feet subsurface to evaluate the Third Bone Spring Sand in the Bone Spring formation for oil production. The proposed well will have a horizontal measured depth ("MD") of approximately 11,900 feet. The W/2E/2 of the captioned Section 8 will be dedicated to the well as the pooled oil proration unit and project area.

Regarding the above, enclosed for your further handling is our AFE dated January 16, 2014 for the captioned proposed well. In the event you elect to participate in the proposed well, please execute the enclosed AFE and return to me within thirty (30) days. Upon my receipt of same, I'll forward you our Operating Agreement for consideration and execution.

If you do not wish to participate in the drilling of the above captioned well, Mewbourne hereby offers you \$50.00 to acquire your undivided 0.170673% mineral interest (0.273077 net mineral acres) in the SE/4 of the captioned Section 8.

The above offer is subject to your acceptance and Mewbourne's approval of title and deed form. If you would like to sell your interest, please get in touch with me by phone or email as soon as possible and I will forward you a Mineral Deed for review and execution.

Dave Elkins
True Grit "8" Prospect
January 21, 2014
Page 2 of 2

Should you have any questions regarding the above, please email me at <u>cmitchell@mewbourne.com</u> or call me at (432) 682-3715.

Sincerely,

MEWBOURNE OIL COMPANY

Corey Mitchell

Corey Mitchell

Landman

## USPS CERTIFIED MAIL!

Mewbourne Oil Company Corey Mitchell 500 West Texas Ave Ste 1020 MIDLAND TX 79701-4279

Ture Grit 8 Prospect cm

US POSTAGE AND FEES PAID

FIRST CLASS
Jan 21 2014
Mailed from ZIP 79701
1 oz First Class Mail
Flats Rate
CID: 56133




071S00534813

**USPS CERTIFIED MAIL** 



9414 8106 9994 5003 7490 66

Fred Elkins PO Box 62 GRANTS NM 87020-0062



լկլնելիկորդերկայիկությունինիկորդերինի

500 W. TEXAS, SUITE 1020 MIDLAND, TEXAS 79701

> (432) 682-3715 FAX (432) 685-4170

January 21, 2014

Via Certified Mail

Fred Elkins P.O. Box 62 Grants, New Mexico 87020

Re: True Grit "8" Prospect

True Grit "8" B3BO Fed Com No. 1H

439' FNL & 2004' FEL (SL) 330' FSL & 1980' FEL (BHL)

Section 8, T22S, R25E Eddy County, New Mexico

#### Dear Mr. Elkins:

Mewbourne Oil Company ("Mewbourne") as Operator is interested in drilling one or more wells under the captioned Section 8.

In reference to the above, Mewbourne as Operator hereby proposes to drill the captioned well at the referenced surface location (SL) to the referenced bottom hole location (BHL). The proposed well will be drilled to a true vertical depth ("TVD") of approximately 7,620 feet subsurface to evaluate the Third Bone Spring Sand in the Bone Spring formation for oil production. The proposed well will have a horizontal measured depth ("MD") of approximately 11,900 feet. The W/2E/2 of the captioned Section 8 will be dedicated to the well as the pooled oil proration unit and project area.

Regarding the above, enclosed for your further handling is our AFE dated January 16, 2014 for the captioned proposed well. In the event you elect to participate in the proposed well, please execute the enclosed AFE and return to me within thirty (30) days. Upon my receipt of same, I'll forward you our Operating Agreement for consideration and execution.

If you do not wish to participate in the drilling of the above captioned well, Mewbourne hereby offers you \$50.00 to acquire your undivided 0.170673% mineral interest (0.273077 net mineral acres) in the SE/4 of the captioned Section 8.

The above offer is subject to your acceptance and Mewbourne's approval of title and deed form. If you would like to sell your interest, please get in touch with me by phone or email as soon as possible and I will forward you a Mineral Deed for review and execution.

Fred Elkins
True Grit "8" Prospect
January 21, 2014
Page 2 of 2

Should you have any questions regarding the above, please email me at <u>cmitchell@mewbourne.com</u> or call me at (432) 682-3715.

Sincerely,

MEWBOURNE OIL COMPANY

Coney Mitchell
Landman

## USPSOERTIFEDMAIL

Mewbourne Oil Company Corey Mitchell 500 West Texas Ave Ste 1020 MIDLAND TX 79701-4279 US POSTAGE AND FEES PAID FIRST CLASS Jan 21 2014

Mailed from ZIP 79701 1 oz First Class Mail Flats Rate CID: 56133




071S00534813

**USPS CERTIFIED MAIL** 



9414 8106 9994 5003 7490 35

Hattie Elkins PO Box 62 GRANTS NM 87020-0062



1թվ<u>իկին ի</u>նենինըիրկերը անկականին այն հերանրա

500 W. TEXAS, SUITE 1020 MIDLAND, TEXAS 79701

(432) 682-3715 FAX (432) 685-4170

January 21, 2014

Via Certified Mail

Hattie Elkins P.O. Box 62 Grants, New Mexico 87020

Re: True Grit "8" Prospect
True Grit "8" B3BO Fed Com No. 1H
439' FNL & 2004' FEL (SL)
330' FSL & 1980' FEL (BHL)
Section 8, T22S, R25E
Eddy County, New Mexico

Dear Ms. Elkins:

Mewbourne Oil Company ("Mewbourne") as Operator is interested in drilling one or more wells under the captioned Section 8.

In reference to the above, Mewbourne as Operator hereby proposes to drill the captioned well at the referenced surface location (SL) to the referenced bottom hole location (BHL). The proposed well will be drilled to a true vertical depth ("TVD") of approximately 7,620 feet subsurface to evaluate the Third Bone Spring Sand in the Bone Spring formation for oil production. The proposed well will have a horizontal measured depth ("MD") of approximately 11,900 feet. The W/2E/2 of the captioned Section 8 will be dedicated to the well as the pooled oil proration unit and project area.

Regarding the above, enclosed for your further handling is our AFE dated January 16, 2014 for the captioned proposed well. In the event you elect to participate in the proposed well, please execute the enclosed AFE and return to me within thirty (30) days. Upon my receipt of same, I'll forward you our Operating Agreement for consideration and execution.

If you do not wish to participate in the drilling of the above captioned well, Mewbourne hereby offers you \$50.00 to acquire your undivided 0.170673% mineral interest (0.273077 net mineral acres) in the SE/4 of the captioned Section 8.

The above offer is subject to your acceptance and Mewbourne's approval of title and deed form. If you would like to sell your interest, please get in touch with me by phone or email as soon as possible and I will forward you a Mineral Deed for review and execution.

Hattie Elkins True Grit "8" Prospect January 21, 2014 Page 2 of 2

Should you have any questions regarding the above, please email me at <u>cmitchell@mewbourne.com</u> or call me at (432) 682-3715.

Sincerely,

MEWBOURNE OIL COMPANY

Corey Mitchell
Corey Mitchell
Landman



#### Re: True Grit "8" Prospect 🗟 Corey Mitchell to: joy burns

03/25/2014 10:50 AM

Joy,

Thanks for the attachment. An attachment of her will and probate proceedings will suffice. Thanks. Have a great day.

Corey Mitchell Land Department Mewbourne Oil Company 500 West Texas, Suite 1020 Midland, TX 79701 Bus. (432) 682-3715 Fax (432) 685-4170

From:

joy burns <jlb1361@gmail.com>

To:

Corey Mitchell <cmitchell@mewbourne.com>

Date:

03/25/2014 07:10 AM

Subject:

Re: True Grit "8" Prospect

You did not say if you need a hard copy or if an attachment will do...Copy of court order attached, but if you need a hard copy let me know. Joy Burns

On Mon, Mar 10, 2014 at 9:34 AM, Corey Mitchell <a href="mailto:cmitchell@mewbourne.com">cmitchell@mewbourne.com</a> wrote: Joy,

Thanks for getting in touch with me. Because the interest is in your mother's name of record in Eddy County, New Mexico, I will need a copy of her will and any probate proceedings that were done regarding her estate. This will help with tracking out her interest to the proper heirs. Please provide me a copy of her will and/or probate proceeding at your earliest convenience. Thanks for your time and help. Have a great day.

Corey Mitchell Land Department Mewbourne Oil Company 500 West Texas, Suite 1020 Midland, TX 79701 Bus. (432) 682-3715 Fax (432) 685-4170

From: joy burns < jlb1361@gmail.com>

To: <u>cmitchell@mewbourne.com</u>
Date: 03/09/2014 11:14 PM

Subject: True Grit "8" Prospect

Mr. Mitchell,

I understand from a cousin that you are attempting to locate heirs of Mildred Joan Elkins (Allen). I am her daughter / Personal Representative. If you will be contacting me by phone, please call before 8am or after 4:30 pm NM time.

Joy Burns

505-240-2418

JLB1361@gmail.com

1361 Sara Way SE, Rio Rancho, NM 87124

## USPS CERTIFIED NAIL

Mewbourne Oil Company 500 West Texas Ave Ste 1020 MIDLAND TX 79701-4279

Ture Grit 8 Prospect cm

Aldread No Address

Alternation No Address

Alternation No Address

Alternation No Address

Alternation Number

Description Number

Description Number

Description Number

Description Number

Description Number

US POSTAGE AND FEES PAID FIRST CLASS Jan 21 2014 Mailed from ZIP 79701 1 oz First Class Mail Flats Rate CID: 56133



071S00534813

**USPS CERTIFIED MAIL** 



9414 8106 9994 5003 7491 72

Mildred Elkins Allen Madero 3332 GRANTS NM 87020

նոյլելը (իկեն են իրանի արդերին ին իրանին ինկերին

500 W. TEXAS, SUITE 1020 MIDLAND, TEXAS 79701

> (432) 682-3715 FAX (432) 685-4170

January 21, 2014

Via Certified Mail

Mildred Elkins Allen Madero 3332 Grants, New Mexico 87020

Re: True Grit "8" Prospect
True Grit "8" B3BO Fed Com No. 1H
439' FNL & 2004' FEL (SL)
330' FSL & 1980' FEL (BHL)
Section 8, T22S, R25E
Eddy County, New Mexico

Dear Ms. Allen:

Mewbourne Oil Company ("Mewbourne") as Operator is interested in drilling one or more wells under the captioned Section 8.

In reference to the above, Mewbourne as Operator hereby proposes to drill the captioned well at the referenced surface location (SL) to the referenced bottom hole location (BHL). The proposed well will be drilled to a true vertical depth ("TVD") of approximately 7,620 feet subsurface to evaluate the Third Bone Spring Sand in the Bone Spring formation for oil production. The proposed well will have a horizontal measured depth ("MD") of approximately 11,900 feet. The W/2E/2 of the captioned Section 8 will be dedicated to the well as the pooled oil proration unit and project area.

Regarding the above, enclosed for your further handling is our AFE dated January 16, 2014 for the captioned proposed well. In the event you elect to participate in the proposed well, please execute the enclosed AFE and return to me within thirty (30) days. Upon my receipt of same, I'll forward you our Operating Agreement for consideration and execution.

If you do not wish to participate in the drilling of the above captioned well, Mewbourne hereby offers you \$50.00 to acquire your undivided 0.170673% mineral interest (0.273077 net mineral acres) in the SE/4 of the captioned Section 8.

Mildred Elkins Allen True Grit "8" Prospect January 21, 2014 Page 2 of 2

Should you have any questions regarding the above, please email me at <a href="mailto:cmitchell@mewbourne.com">cmitchell@mewbourne.com</a> or call me at (432) 682-3715.

Sincerely,

MEWBOURNE OIL COMPANY

Corey Mitchell
Landman


FIRST CLASS

1 oz First Class Mail Flats Rate CID: 56133

Mailed from ZIP 79701

Jan 21 2014

Mewbourne Oil Company Corey Mitchell 500 West Texas Ave Ste 1020 MIDLAND TX 79701-4279 Ture Grit 8 Prospect cm



**USPS CERTIFIED MAIL** 



9414 8106 9994 5003 7493 70

Louis Eugene Marable PO Box 1232 GRANTS NM 87020-1232

հրիկիրդենիրի մարկայիկանիր հերիկիր հույիներին և

500 W. TEXAS, SUITE 1020 MIDLAND, TEXAS 79701

> (432) 682-3715 FAX (432) 685-4170

January 21, 2014

Via Certified Mail

Louis Eugene Marable P.O. Box 1232 Grants, New Mexico 87020

Re: True Grit "8" Prospect

True Grit "8" B3BO Fed Com No. 1H

439' FNL & 2004' FEL (SL) 330' FSL & 1980' FEL (BHL)

Section 8, T22S, R25E Eddy County, New Mexico

Dear Mr. Marable:

Mewbourne Oil Company ("Mewbourne") as Operator is interested in drilling one or more wells under the captioned Section 8.

In reference to the above, Mewbourne as Operator hereby proposes to drill the captioned well at the referenced surface location (SL) to the referenced bottom hole location (BHL). The proposed well will be drilled to a true vertical depth ("TVD") of approximately 7,620 feet subsurface to evaluate the Third Bone Spring Sand in the Bone Spring formation for oil production. The proposed well will have a horizontal measured depth ("MD") of approximately 11,900 feet. The W/2E/2 of the captioned Section 8 will be dedicated to the well as the pooled oil proration unit and project area.

Regarding the above, enclosed for your further handling is our AFE dated January 16, 2014 for the captioned proposed well. In the event you elect to participate in the proposed well, please execute the enclosed AFE and return to me within thirty (30) days. Upon my receipt of same, I'll forward you our Operating Agreement for consideration and execution.

If you do not wish to participate in the drilling of the above captioned well, Mewbourne hereby offers you \$50.00 to acquire your undivided 0.160256% mineral interest (0.256410 net mineral acres) in the SE/4 of the captioned Section 8.

Louis Eugene Marable True Grit "8" Prospect January 21, 2014 Page 2 of 2

Should you have any questions regarding the above, please email me at <a href="mailto:cmitchell@mewbourne.com">cmitchell@mewbourne.com</a> or call me at (432) 682-3715.

Sincerely,

MEWBOURNE OIL COMPANY

Corey Mitchell

Landman




Date: January 28, 2014

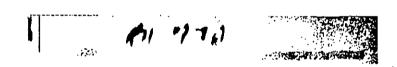
Simple Certified:

The following is in response to your January 28, 2014 request for delivery information on your Certified Mail™/RRE item number 9414810699945003748007. The delivery record shows that this item was delivered on January 27, 2014 at 9:32 am in GAMERCO, NM 87317. The scanned image of the recipient information is provided below.

Signature of Recipient:



Address of Recipient:



Thank you for selecting the Postal Service for your mailing needs.

If you require additional assistance, please contact your local Post Office or postal representative.

Sincerely, United States Postal Service

> Tommy L. Elkins PO BOX 930 GAMERCO, NM 87317

Reference #: True Grit 8 Prospect cm

500 W. TEXAS, SUITE 1020 MIDLAND, TEXAS 79701

> (432) 682-3715 FAX (432) 685-4170

January 21, 2014

Via Certified Mail

Tommy L. Elkins P.O. Box 930 Gamerco, New Mexico 87317

Re: True Grit "8" Prospect
True Grit "8" B3BO Fed Com No. 1H
439' FNL & 2004' FEL (SL)
330' FSL & 1980' FEL (BHL)
Section 8, T22S, R25E
Eddy County, New Mexico

Dear Mr. Elkins:

Mewbourne Oil Company ("Mewbourne") as Operator is interested in drilling one or more wells under the captioned Section 8.

In reference to the above, Mewbourne as Operator hereby proposes to drill the captioned well at the referenced surface location (SL) to the referenced bottom hole location (BHL). The proposed well will be drilled to a true vertical depth ("TVD") of approximately 7,620 feet subsurface to evaluate the Third Bone Spring Sand in the Bone Spring formation for oil production. The proposed well will have a horizontal measured depth ("MD") of approximately 11,900 feet. The W/2E/2 of the captioned Section 8 will be dedicated to the well as the pooled oil proration unit and project area.

Regarding the above, enclosed for your further handling is our AFE dated January 16, 2014 for the captioned proposed well. In the event you elect to participate in the proposed well, please execute the enclosed AFE and return to me within thirty (30) days. Upon my receipt of same, I'll forward you our Operating Agreement for consideration and execution.

If you do not wish to participate in the drilling of the above captioned well, Mewbourne hereby offers you \$50.00 to acquire your undivided 0.160256% mineral interest (0.256410 net mineral acres) in the SE/4 of the captioned Section 8.

Tommy L. Elkins True Grit "8" Prospect January 21, 2014 Page 2 of 2

above, please email Should you have any questions regarding the cmitchell@mewbourne.com or call me at (432) 682-3715.

Sincerely,

MEWBOURNE OIL COMPANY

Corey Mitchell

Landman



### Re: True Grit 8 Prospect - Betty & Phillip Harris Affidavits 🖺

Corey Mitchell to: Tyra van Belle

03/24/2014 01:48 PM

Thanks Tyra. Please send a copy of the respective documents with the original Affidavits. I think some of the pages were cut off when you scanned them in. Thanks again for your time and help. Have a great day.

Corev Mitchell Land Department Mewbourne Oil Company 500 West Texas, Suite 1020 Midland, TX 79701 Bus. (432) 682-3715 Fax (432) 685-4170

Tyra van Belle

have located the following will, I can ask aroun....

03/24/2014 01:05:26 PM

From:

Tyra van Belle <tyra.vanbelle@gmail.com> Corey Mitchell <cmitchell@mewbourne.com>

To: Date:

03/24/2014 01:05 PM

Subject: .

Re: True Grit 8 Prospect - Betty & Phillip Harris Affidavits

#### I have located the following will ,I can ask around to see if I can locate the other

#### Tyra van Belle

Dimmick Realty 505-325-8863 office 505-320-0560 cell tyra@realtor.com

On Mon, Mar 24, 2014 at 7:45 AM, Corey Mitchell < cmitchell@mewbourne.com > wrote: Thanks Tyra. Please send me the originals so I can have recorded in Eddy County, New Mexico. Also, do you have a copy of Betty's and Phillip's respective Will you can send me? Thanks again. Have a great day.

Corey Mitchell Land Department Mewbourne Oil Company 500 West Texas, Suite 1020 Midland, TX 79701 Bus. (432) 682-3715 Fax (432) 685-4170

From: Tyra van Belle <tyra.vanbelle@gmail.com>

To: Corey Mitchell < cmitchell@mewbourne.com>

Date: 03/23/2014 07:54 AM

Subject: Re: True Grit 8 Prospect - Betty & Phillip Harris Affidavits

completed paperwork Thanks Tyra

Tyra van Belle
Dimmick Realty
505-325-8863 office
505-320-0560 cell
tyra@realtor.com

On Tue, Mar 11, 2014 at 9:09 AM, Corey Mitchell < <a href="mailto:cmitchell@mewbourne.com">cmitchell@mewbourne.com</a> wrote:

Tyra,

Pursuant to our conversation, I have attached an Affidavit of Heirship below for Betty Harris and Phillip Harris. Please review and have filled out by a disinterested party. Maybe a family friend that is familiar with the history of the family. This should get us started in the right direction. Let me know if you have any questions. Thanks for your time and help. Have a great day.


(See attached file: Betty Harris Affidavit.doc)(See attached file: Phillip Harris Affidavit.doc)

Corey Mitchell
Land Department
Mewbourne Oil Company
500 West Texas, Suite 1020
Midland, TX 79701
Bus. (432) 682-3715
Fax (432) 685-4170
[attachment "Affidavit of heirship.PDF" deleted by Corey
Mitchell/Mewbourne] [attachment "Affidavit page 2.PDF" deleted by Corey
Mitchell/Mewbourne]

## ELECTION OF THE PROPERTY OF TH

sciorage de

Mewbourne Oil Company Corey Mitchell 500 West Texas Ave Ste 1020 MIDLAND TX 79701-4279 Ture Grit 8 Prospect cm



US POSTAGE AND FEES PAID

FIRST CLASS
Jan 21 2014
Mailed from ZIP 79701
1 oz First Class Mail
Flats Rate
CID: 56133



071S00534813

**USPS CERTIFIED MAIL** 



9414 8106 9994 5003 7491 27

Betty Harris 2503 RIDGEVIEW DR FARMINGTON NM 87401-3243

յելիելելելիկելելիկելելելելենինիկելելեներեւից

500 W. TEXAS, SUITE 1020 MIDLAND, TEXAS 79701

> (432) 682-3715 FAX (432) 685-4170

January 21, 2014

Via Certified Mail

Betty Harris 2503 Ridgeview Drive Farmington, New Mexico 87401

Re: True Grit "8" Prospect

True Grit "8" B3BO Fed Com No. 1H

439' FNL & 2004' FEL (SL) 330' FSL & 1980' FEL (BHL)

Section 8, T22S, R25E Eddy County, New Mexico

Dear Ms. Harris:

Mewbourne Oil Company ("Mewbourne") as Operator is interested in drilling one or more wells under the captioned Section 8.

In reference to the above, Mewbourne as Operator hereby proposes to drill the captioned well at the referenced surface location (SL) to the referenced bottom hole location (BHL). The proposed well will be drilled to a true vertical depth ("TVD") of approximately 7,620 feet subsurface to evaluate the Third Bone Spring Sand in the Bone Spring formation for oil production. The proposed well will have a horizontal measured depth ("MD") of approximately 11,900 feet. The W/2E/2 of the captioned Section 8 will be dedicated to the well as the pooled oil proration unit and project area.

Regarding the above, enclosed for your further handling is our AFE dated January 16, 2014 for the captioned proposed well. In the event you elect to participate in the proposed well, please execute the enclosed AFE and return to me within thirty (30) days. Upon my receipt of same, I'll forward you our Operating Agreement for consideration and execution.

If you do not wish to participate in the drilling of the above captioned well, Mewbourne hereby offers you \$50.00 to acquire your undivided 0.041667% mineral interest (0.066667 net mineral acres) in the SE/4 of the captioned Section 8.

Betty Harris True Grit "8" Prospect January 21, 2014 Page 2 of 2

Should you have any questions regarding the above, please email me at <u>cmitchell@mewbourne.com</u> or call me at (432) 682-3715.

Sincerely,

MEWBOURNE OIL COMPANY

Coney milanels

Corey Mitchell Landman

# USPS GERTIFIED WALL

Mewbourne Oil Company Corey Mitchell 500 West Texas Ave Ste 1020 MIDLAND TX 79701-4279 True Grit 8 Prospect cm US POSTAGE AND FEES PAID FIRST CLASS Jan 21 2014 Mailed from ZIP 79701 1 oz First Class Mail Flats Rate CID: 56133



071S00534813

**USPS CERTIFIED MAIL** 



9414 8106 9994 5003 7480 69

Sheryl Tietjen C

NIXIE

873212054-1N

01/25/14

RETURN TO SENDER
ATTEMPTED - NOT KNOWN
UNABLE TO FORWARD
RETURN TO SENDER

500 W. TEXAS, SUITE 1020 MIDLAND, TEXAS 79701

> (432) 682-3715 FAX (432) 685-4170

January 21, 2014

Via Certified Mail

Sheryl Tietjen Clawson Box 163 Ramah, New Mexico 87321

Re: True Grit "8" Prospect
True Grit "8" B3BO Fed Com No. 1H
439' FNL & 2004' FEL (SL)
330' FSL & 1980' FEL (BHL)
Section 8, T22S, R25E
Eddy County, New Mexico

Dear Ms. Clawson:

Mewbourne Oil Company ("Mewbourne") as Operator is interested in drilling one or more wells under the captioned Section 8.

In reference to the above, Mewbourne as Operator hereby proposes to drill the captioned well at the referenced surface location (SL) to the referenced bottom hole location (BHL). The proposed well will be drilled to a true vertical depth ("TVD") of approximately 7,620 feet subsurface to evaluate the Third Bone Spring Sand in the Bone Spring formation for oil production. The proposed well will have a horizontal measured depth ("MD") of approximately 11,900 feet. The W/2E/2 of the captioned Section 8 will be dedicated to the well as the pooled oil proration unit and project area.

Regarding the above, enclosed for your further handling is our AFE dated January 16, 2014 for the captioned proposed well. In the event you elect to participate in the proposed well, please execute the enclosed AFE and return to me within thirty (30) days. Upon my receipt of same, I'll forward you our Operating Agreement for consideration and execution.

If you do not wish to participate in the drilling of the above captioned well, Mewbourne hereby offers you \$50.00 to acquire your undivided 0.020833% mineral interest (0.033333 net mineral acres) in the SE/4 of the captioned Section 8.

Sheryl Tietjen Clawson True Grit "8" Prospect January 21, 2014 Page 2 of 2

Should you have any questions regarding the above, please email me at <a href="mailto:cmitchell@mewbourne.com">cmitchell@mewbourne.com</a> or call me at (432) 682-3715.

Sincerely,

MEWBOURNE OIL COMPANY

Corey Mitchell

Landman



Date: January 27, 2014

Simple Certified:

The following is in response to your January 27, 2014 request for delivery information on your Certified Mail™/RRE item number 9414810699945003748960. The delivery record shows that this item was delivered on January 25, 2014 at 12:05 pm in PERALTA, NM 87042. The scanned image of the recipient information is provided below.

Signature of Recipient:

Address of Recipient:

1455 Caballo Ln

8-066

Scolpath.

Thank you for selecting the Postal Service for your mailing needs.

If you require additional assistance, please contact your local Post Office or postal representative.

Sincerely, United States Postal Service

> Joe Tietjen 1455 CABALLO LN BOSQUE FARMS, NM 87068 Reference #: Ture Grit 8 Prospect cm

500 W. TEXAS, SUITE 1020 MIDLAND, TEXAS 79701

> (432) 682-3715 FAX (432) 685-4170

January 21, 2014

Via Certified Mail

Joe Tietjen 1455 Caballo Lane Bosque Farms, New Mexico 87068

Re: True Grit "8" Prospect
True Grit "8" B3BO Fed Com No. 1H
439' FNL & 2004' FEL (SL)
330' FSL & 1980' FEL (BHL)
Section 8, T22S, R25E
Eddy County, New Mexico

Dear Mr. Tietjen:

Mewbourne Oil Company ("Mewbourne") as Operator is interested in drilling one or more wells under the captioned Section 8.

In reference to the above, Mewbourne as Operator hereby proposes to drill the captioned well at the referenced surface location (SL) to the referenced bottom hole location (BHL). The proposed well will be drilled to a true vertical depth ("TVD") of approximately 7,620 feet subsurface to evaluate the Third Bone Spring Sand in the Bone Spring formation for oil production. The proposed well will have a horizontal measured depth ("MD") of approximately 11,900 feet. The W/2E/2 of the captioned Section 8 will be dedicated to the well as the pooled oil proration unit and project area.

Regarding the above, enclosed for your further handling is our AFE dated January 16, 2014 for the captioned proposed well. In the event you elect to participate in the proposed well, please execute the enclosed AFE and return to me within thirty (30) days. Upon my receipt of same, I'll forward you our Operating Agreement for consideration and execution.

If you do not wish to participate in the drilling of the above captioned well, Mewbourne hereby offers you \$50.00 to acquire your undivided 0.020833% mineral interest (0.033333 net mineral acres) in the SE/4 of the captioned Section 8.

Joe Tietjen True Grit "8" Prospect January 21, 2014 Page 2 of 2

Should you have any questions regarding the above, please email me at <a href="mailto:cmitchell@mewbourne.com">cmitchell@mewbourne.com</a> or call me at (432) 682-3715.

Sincerely,

MEWBOURNE OIL COMPANY

Corey Mitchell
Landman

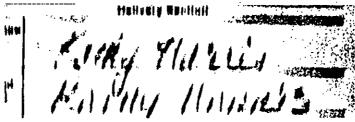


Date: January 25, 2014

Simple Certified:

The following is in response to your January 25, 2014 request for delivery information on your Certified Mail™/RRE item number 9414810699945003747642. The delivery record shows that this item was delivered on January 24, 2014 at 1:48 pm in THOREAU, NM 87323. The scanned image of the recipient information is provided below.

Signature of Recipient:



Address of Recipient:



Thank you for selecting the Postal Service for your mailing needs.

If you require additional assistance, please contact your local Post Office or postal representative.

Sincerely, United States Postal Service

> Wayne Harris PO Box 780 Thoreau, NM 87323 Reference #: True Grit 8 Prospect cm

500 W. TEXAS, SUITE 1020 MIDLAND, TEXAS 79701

(432) 682-3715 FAX (432) 685-4170

January 21, 2014

Via Certified Mail

Wayne Harris P O. Box 780 Thoreau, New Mexico 87323

Re: True Grit "8" Prospect
True Grit "8" B3BO Fed Com No. 1H
439' FNL & 2004' FEL (SL)
330' FSL & 1980' FEL (BHL)
Section 8, T22S, R25E
Eddy County, New Mexico

Dear Mr. Harris:

Mewbourne Oil Company ("Mewbourne") as Operator is interested in drilling one or more wells under the captioned Section 8.

In reference to the above, Mewbourne as Operator hereby proposes to drill the captioned well at the referenced surface location (SL) to the referenced bottom hole location (BHL). The proposed well will be drilled to a true vertical depth ("TVD") of approximately 7,620 feet subsurface to evaluate the Third Bone Spring Sand in the Bone Spring formation for oil production. The proposed well will have a horizontal measured depth ("MD") of approximately 11,900 feet. The W/2E/2 of the captioned Section 8 will be dedicated to the well as the pooled oil proration unit and project area.

Regarding the above, enclosed for your further handling is our AFE dated January 16, 2014 for the captioned proposed well. In the event you elect to participate in the proposed well, please execute the enclosed AFE and return to me within thirty (30) days. Upon my receipt of same, I'll forward you our Operating Agreement for consideration and execution.

If you do not wish to participate in the drilling of the above captioned well, Mewbourne hereby offers you \$50.00 to acquire your undivided 0.016667% mineral interest (0.026667 net mineral acres) in the SE/4 of the captioned Section 8.

Wayne Harris True Grit "8" Prospect January 21, 2014 Page 2 of 2

Should you have any questions regarding the above, please email me at <a href="mailto:cmitchell@mewbourne.com">cmitchell@mewbourne.com</a> or call me at (432) 682-3715.

Sincerely,

MEWBOURNE OIL COMPANY

Covery mitchell

Corey Mitchell Landman

500 W. TEXAS, SUITE 1020 MIDLAND, TEXAS 79701

> (432) 682-3715 FAX (432) 685-4170

March 12, 2014

Jim Elkins P.O. Box 21 Blue Water, NM 87005

Re:

True Grit "8" Prospect Section 8, T22S, R25E Eddy County, New Mexico

Dear Mr. Elkins:

Pursuant to your voice message, please see attached well proposal letter dated January 21, 2014 I sent to your address in Macon MS, which I now understand to be an invalid address. Please review and let me know if you have any questions.

Should you have any questions regarding the above, please email me at <u>cmitchell@mewbourne.com</u> or call me at (432) 682-3715.

Sincerely,

MEWBOURNE OIL COMPANY

Corey Mitchell Landman

Mewbourne Oil Company Corey Mitchell 500 West Texas Ave Ste 1020 MIDLAND TX 79701-4279 Ture Grit 8 Prospect cm US POSTAGE AND FEES PAID

FIRST CLASS
Jan 21 2014
Mailed from ZIP 79701
1 oz First Class Mail
Flats Rate
CID: 56133



071\$00534813

**USPS CERTIFIED MAIL** 



9414 8106 9994 5003 7489 77

Jim Elkins

NIXIE

393413231-1N

01/27/14

RETURN TO SENDER UNABLE TO FORWARD UNABLE TO FORWARD RETURN TO SENDER

સિન્સીનેએસિન્સીસિન્સીસિન્સીસિન્સીસિન્સીસિન્સીસિન્સીસિન્સીર તાલુકાના વાલા વેલા વાલા વાલા વાલા વાલા તાલુકાના તાલુકાના તેલુકા તાલુકા તાલુકા તેલુકા તેલુકા તેલુકા તેલુકા તેલ W.F.

500 W. TEXAS, SUITE 1020 MIDLAND, TEXAS 79701

> (432) 682-3715 FAX (432) 685-4170

January 21, 2014

Via Certified Mail

Jim Elkins P.O. Box 444 Macon, MS 39341

Re: True Grit "8" Prospect
True Grit "8" B3BO Fed Com No. 1H
439' FNL & 2004' FEL (SL)
330' FSL & 1980' FEL (BHL)
Section 8, T22S, R25E
Eddy County, New Mexico

Dear Mr. Elkins:

Mewbourne Oil Company ("Mewbourne") as Operator is interested in drilling one or more wells under the captioned Section 8.

In reference to the above, Mewbourne as Operator hereby proposes to drill the captioned well at the referenced surface location (SL) to the referenced bottom hole location (BHL). The proposed well will be drilled to a true vertical depth ("TVD") of approximately 7,620 feet subsurface to evaluate the Third Bone Spring Sand in the Bone Spring formation for oil production. The proposed well will have a horizontal measured depth ("MD") of approximately 11,900 feet. The W/2E/2 of the captioned Section 8 will be dedicated to the well as the pooled oil proration unit and project area.

Regarding the above, enclosed for your further handling is our AFE dated January 16, 2014 for the captioned proposed well. In the event you elect to participate in the proposed well, please execute the enclosed AFE and return to me within thirty (30) days. Upon my receipt of same, I'll forward you our Operating Agreement for consideration and execution.

If you do not wish to participate in the drilling of the above captioned well, Mewbourne hereby offers you \$50.00 to acquire your undivided 0.014881% mineral interest (0.023810 net mineral acres) in the SE/4 of the captioned Section 8.

Jim Elkins True Grit "8" Prospect January 21, 2014 Page 2 of 2

Should you have any questions regarding the above, please email me at <a href="mailto:cmitchell@mewbourne.com">cmitchell@mewbourne.com</a> or call me at (432) 682-3715.

Sincerely,

MEWBOURNE OIL COMPANY

Corey Mitchell
Landman



# Re: True Grit "8" Prospect Corey Mitchell to: THELMA ELKINS

03/06/2014 04:26 PM

Thelma.

Pursuant to our conversation, below are the parties that are currently unleased. I am not sure if the addresses I have are correct or not. Thanks for your help and time with this. Let me know if you have any questions. Have a great day.

Betty Harris 2503 Ridgeview Drive Farmington, New Mexico 87401

Dave Elkins P.O. Box 100 Gamerco, New Mexico 87317

D.J. Elkins 146 Road 3050 Aztec, NM 87410

Fred Elkins P.O. Box 62 Grants, New Mexico 87020

Jack Elkins 1243 Sunflower Ct. Belen, NM 87002

Jim Elkins P.O. Box 444 Macon, MS 39341

Hattie Elkins P.O. Box 62 Grants, New Mexico 87020

Henry Elkins 1328 North First Street Grants, New Mexico 87020

Kin Elkins P.O. Box 817 Gamerco, New Mexico 87317

Keith Elkins P.O. Box 1304 Flora Vista, NM 87415

Joe Tietjen 1455 Caballo Lane Bosque Farms, New Mexico 87068

Wayne Harris P O. Box 780 Thoreau, New Mexico 87323

Mark Elkins, Jr. P.O. Box 1854 Grants, New Mexico 87020

Lynn Elkins P.O. Box 50 Prewitt, New Mexico 87045

Louis Eugene Marable . P.O. Box 1232 Grants, New Mexico 87020

Tommy L. Elkins P.O. Box 930 Gamerco, New Mexico 87317

Tom Tietjen 53125 E. End Road Homer Alaska 99603

Sheryl Tietjen Clawson Box 163 Ramah, New Mexico 87321

Mildred Elkins Allen Madero 3332 Grants, New Mexico 87020

Corey Mitchell Land Department Mewbourne Oil Company 500 West Texas, Suite 1020 Midland, TX 79701 Bus. (432) 682-3715 Fax (432) 685-4170



Re: True Grit "8" Prospect 
Corey Mitchell to: THELMA ELKINS

02/24/2014 01:33 PM

Thelma,

Pursuant to our conversation, I have attached an Affidavit of Heirship below. Please review and have filled out by a disinterested party. Maybe a family friend that is familiar with the history of the family. This should get us started in the right direction. Let me know if you have any questions. Thanks for your time and help. Have a great day.



Elkins Affidavit.doc

Corey Mitchell Land Department Mewbourne Oil Company 500 West Texas, Suite 1020 Midland, TX 79701 Bus. (432) 682-3715 Fax (432) 685-4170

THELMA ELKINS

Dear Mr. Mitchell,

:02/19/2014 03:02:35 PN

From:

THELMA ELKINS <tjelkins@yahoo.com>

To:

"cmitchell@mewbourne.com" <cmitchell@mewbourne.com>

Date:

02/19/2014 03:02 PM

Subject:

True Grit "8" Prospect

Dear Mr. Mitchell,

I have recieved the letter that was mailed on January 21,2014 in reference to drilling on Section 8. I would like to ask you few questions if possible. My phone number is 505-240-2465. I can be reached at this number anytime. The letter was sent to my father Mark Elkins Jr.

Thank You, Thelma Jo Elkins



Date: January 25, 2014

Simple Certified:

The following is in response to your January 25, 2014 request for delivery information on your Certified Mail™/RRE item number 9414810699945003748472. The delivery record shows that this item was delivered on January 24, 2014 at 4:51 pm in GRANTS, NM 87020. The scanned image of the recipient information is provided below.

Wark

Signature of Recipient:

Address of Recipient:

P8 BOX 1854 Corands NM 870000

Thank you for selecting the Postal Service for your mailing needs.

If you require additional assistance, please contact your local Post Office or postal representative.

Sincerely, United States Postal Service

> Mark Elkins, Jr PO Box 1854 Grants, NM 87020 Reference #: Mark Elkins Jr

500 W. TEXAS, SUITE 1020 MIDLAND, TEXAS 79701

> (432) 682-3715 FAX (432) 685-4170

January 21, 2014

Via Certified Mail

Mark Elkins, Jr. P.O. Box 1854 Grants, New Mexico 87020

Re: True Grit "8" Prospect

True Grit "8" B3BO Fed Com No. 1H

439' FNL & 2004' FEL (SL) 330' FSL & 1980' FEL (BHL)

Section 8, T22S, R25E Eddy County, New Mexico

Dear Mr. Elkins:

Mewbourne Oil Company ("Mewbourne") as Operator is interested in drilling one or more wells under the captioned Section 8.

In reference to the above, Mewbourne as Operator hereby proposes to drill the captioned well at the referenced surface location (SL) to the referenced bottom hole location (BHL). The proposed well will be drilled to a true vertical depth ("TVD") of approximately 7,620 feet subsurface to evaluate the Third Bone Spring Sand in the Bone Spring formation for oil production. The proposed well will have a horizontal measured depth ("MD") of approximately 11,900 feet. The W/2E/2 of the captioned Section 8 will be dedicated to the well as the pooled oil proration unit and project area.

Regarding the above, enclosed for your further handling is our AFE dated January 16, 2014 for the captioned proposed well. In the event you elect to participate in the proposed well, please execute the enclosed AFE and return to me within thirty (30) days. Upon my receipt of same, I'll forward you our Operating Agreement for consideration and execution.

If you do not wish to participate in the drilling of the above captioned well, Mewbourne hereby offers you \$50.00 to acquire your undivided 0.014881% mineral interest (0.023810 net mineral acres) in the SE/4 of the captioned Section 8.

Mark Elkins, Jr.
True Grit "8" Prospect
January 21, 2014
Page 2 of 2

Should you have any questions regarding the above, please email me at <u>emitchell@mewbourne.com</u> or call me at (432) 682-3715.

Sincerely,

MEWBOURNE OIL COMPANY

Corey Mitchell
Landman



Date: January 25, 2014

Simple Certified:

The following is in response to your January 25, 2014 request for delivery information on your Certified Mail™/RRE item number 9414810699945003748984. The delivery record shows that this item was delivered on January 23, 2014 at 10:25 am in BELEN, NM 87002. The scanned image of the recipient information is provided below.

Signature of Recipient:

Bett Robison
Bett Robison

Address of Recipient:

1243 Sinflower

Thank you for selecting the Postal Service for your mailing needs.

If you require additional assistance, please contact your local Post Office or postal representative.

Sincerely, United States Postal Service

> Jack Elkins 1243 Sunflower Ct Belen, NM 87002

Reference #: Ture Grit 8 Prospect cm

500 W. TEXAS, SUITE 1020 MIDLAND, TEXAS 79701

> (432) 682-3715 FAX (432) 685-4170

January 21, 2014

Via Certified Mail

Jack Elkins 1243 Sunflower Ct. Belen, NM 87002

Re: True Grit "8" Prospect

True Grit "8" B3BO Fed Com No. 1H

439' FNL & 2004' FEL (SL) 330' FSL & 1980' FEL (BHL)

Section 8, T22S, R25E Eddy County, New Mexico

Dear Mr. Elkins:

Mewbourne Oil Company ("Mewbourne") as Operator is interested in drilling one or more wells under the captioned Section 8.

In reference to the above, Mewbourne as Operator hereby proposes to drill the captioned well at the referenced surface location (SL) to the referenced bottom hole location (BHL). The proposed well will be drilled to a true vertical depth ("TVD") of approximately 7,620 feet subsurface to evaluate the Third Bone Spring Sand in the Bone Spring formation for oil production. The proposed well will have a horizontal measured depth ("MD") of approximately 11,900 feet. The W/2E/2 of the captioned Section 8 will be dedicated to the well as the pooled oil proration unit and project area.

Regarding the above, enclosed for your further handling is our AFE dated January 16, 2014 for the captioned proposed well. In the event you elect to participate in the proposed well, please execute the enclosed AFE and return to me within thirty (30) days. Upon my receipt of same, I'll forward you our Operating Agreement for consideration and execution.

If you do not wish to participate in the drilling of the above captioned well, Mewbourne hereby offers you \$50.00 to acquire your undivided 0.010417% mineral interest (0.016667 net mineral acres) in the SE/4 of the captioned Section 8.

Jack Elkins
True Grit "8" Prospect
January 21, 2014
Page 2 of 2

Should you have any questions regarding the above, please email me at <a href="mailto:cmitchell@mewbourne.com">cmitchell@mewbourne.com</a> or call me at (432) 682-3715.

Sincerely,

Landman

MEWBOURNE OIL COMPANY

Coney Mitchell
Corey Mitchell

500 W. TEXAS, SUITE 1020 MIDLAND, TEXAS 79701

> (432) 682-3715 FAX (432) 685-4170

March 12, 2014

Debbie Truby P.O. Box 816 Thoreau, NM 87323

Re:

True Grit "8" Prospect Section 8, T22S, R25E Eddy County, New Mexico

Dear Mrs. Truby:

Pursuant to our conversation, please see attached well proposal letter dated January 21, 2014 I sent to Mr. Keith Elkins, which I now understand to be deceased. Please review and let me know if you have any questions.

Should you have any questions regarding the above, please email me at <a href="mailto:cmitchell@mewbourne.com">cmitchell@mewbourne.com</a> or call me at (432) 682-3715.

Sincerely,

MEWBOURNE OIL COMPANY

Corey Mitchell Landman



Date: January 25, 2014

Simple Certified:

The following is in response to your January 25, 2014 request for delivery information on your Certified Mail™/RRE item number 9414810699945003748786. The delivery record shows that this item was delivered on January 24, 2014 at 2:41 pm in FLORA VISTA, NM 87415. The scanned image of the recipient information is provided below.

Signature of Recipient:

ynthia Elkins Ynthia Elkins

Address of Recipient:

Thank you for selecting the Postal Service for your mailing needs.

If you require additional assistance, please contact your local Post Office or postal representative.

Sincerely, **United States Postal Service** 

> Keith Elkins PO Box 1304 Flora Vista, NM 87415

Reference #: Ture Grit 8 Prospect cm

500 W. TEXAS, SUITE 1020 MIDLAND, TEXAS 79701

> (432) 682-3715 FAX (432) 685-4170

January 21, 2014

Via Certified Mail

Keith Elkins P.O. Box 1304 Flora Vista, NM 87415

Re: True Grit "8" Prospect
True Grit "8" B3BO Fed Com No. 1H

439' FNL & 2004' FEL (SL) 330' FSL & 1980' FEL (BHL) Section 8, T22S, R25E

Eddy County, New Mexico

Dear Mr. Elkins:

Mewbourne Oil Company ("Mewbourne") as Operator is interested in drilling one or more wells under the captioned Section 8.

In reference to the above, Mewbourne as Operator hereby proposes to drill the captioned well at the referenced surface location (SL) to the referenced bottom hole location (BHL). The proposed well will be drilled to a true vertical depth ("TVD") of approximately 7,620 feet subsurface to evaluate the Third Bone Spring Sand in the Bone Spring formation for oil production. The proposed well will have a horizontal measured depth ("MD") of approximately 11,900 feet. The W/2E/2 of the captioned Section 8 will be dedicated to the well as the pooled oil proration unit and project area.

Regarding the above, enclosed for your further handling is our AFE dated January 16, 2014 for the captioned proposed well. In the event you elect to participate in the proposed well, please execute the enclosed AFE and return to me within thirty (30) days. Upon my receipt of same, I'll forward you our Operating Agreement for consideration and execution.

If you do not wish to participate in the drilling of the above captioned well, Mewbourne hereby offers you \$50.00 to acquire your undivided 0.010417% mineral interest (0.016667 net mineral acres) in the SE/4 of the captioned Section 8.

Keith Elkins True Grit "8" Prospect January 21, 2014 Page 2 of 2

Should you have any questions regarding the above, please email me at <u>cmitchell@mewbourne.com</u> or call me at (432) 682-3715.

Sincerely,

MEWBOURNE OIL COMPANY

Coney Mitchell
Corey Mitchell
Landman



Date: January 27, 2014


Simple Certified:

The following is in response to your January 27, 2014 request for delivery information on your Certified Mail™/RRE item number 9414810699945003748779. The delivery record shows that this item was delivered on January 25, 2014 at 10:08 am in GAMERCO, NM 87317. The scanned image of the recipient information is provided below.

Signature of Recipient:



Address of Recipient:



Thank you for selecting the Postal Service for your mailing needs.

If you require additional assistance, please contact your local Post Office or postal representative.

Sincerely, United States Postal Service

> Kin Elkins PO BOX 817 GAMERCO, NM 87317 Reference #: Ture Grit 8 Prospect cm

500 W. TEXAS, SUITE 1020 MIDLAND, TEXAS 79701

> (432) 682-3715 FAX (432) 685-4170

January 21, 2014

Via Certified Mail

Kin Elkins P.O. Box 817 Gamerco, New Mexico 87317

Re: True Grit "8" Prospect
True Grit "8" B3BO Fed Com No. 1H
439' FNL & 2004' FEL (SL)
330' FSL & 1980' FEL (BHL)
Section 8, T22S, R25E
Eddy County, New Mexico

Dear Mr. Elkins:

Mewbourne Oil Company ("Mewbourne") as Operator is interested in drilling one or more wells under the captioned Section 8.

In reference to the above, Mewbourne as Operator hereby proposes to drill the captioned well at the referenced surface location (SL) to the referenced bottom hole location (BHL). The proposed well will be drilled to a true vertical depth ("TVD") of approximately 7,620 feet subsurface to evaluate the Third Bone Spring Sand in the Bone Spring formation for oil production. The proposed well will have a horizontal measured depth ("MD") of approximately 11,900 feet. The W/2E/2 of the captioned Section 8 will be dedicated to the well as the pooled oil proration unit and project area.

Regarding the above, enclosed for your further handling is our AFE dated January 16, 2014 for the captioned proposed well. In the event you elect to participate in the proposed well, please execute the enclosed AFE and return to me within thirty (30) days. Upon my receipt of same, I'll forward you our Operating Agreement for consideration and execution.

If you do not wish to participate in the drilling of the above captioned well, Mewbourne hereby offers you \$50.00 to acquire your undivided 0.010417% mineral interest (0.016667 net mineral acres) in the SE/4 of the captioned Section 8.

Kin Elkins True Grit "8" Prospect January 21, 2014 Page 2 of 2

Should you have any questions regarding the above, please email me at <a href="mailto:cmitchell@mewbourne.com">cmitchell@mewbourne.com</a> or call me at (432) 682-3715.

Sincerely,

MEWBOURNE OIL COMPANY

Coney Mitchell
Corey Mitchell
Landman



Date: January 25, 2014

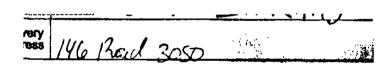
Simple Certified:

The following is in response to your January 25, 2014 request for delivery information on your Certified Mail™/RRE item number 9414810699945003749080. The delivery record shows that this item was delivered on January 23, 2014 at 2:47 pm in AZTEC, NM 87410. The scanned image of the recipient information is provided below.

Signature of Recipient:

ted a cen EIKing

Address of Recipient:



Thank you for selecting the Postal Service for your mailing needs.

If you require additional assistance, please contact your local Post Office or postal representative.

Sincerely, United States Postal Service

> D.J. Elkins 146 Road 3050 Aztec, NM 87410

Reference #: Ture Grit 8 Prospect cm

500 W. TEXAS, SUITE 1020 MIDLAND, TEXAS 79701

> (432) 682-3715 FAX (432) 685-4170

January 21, 2014

<u> Via Certified Mail</u>

D.J. Elkins 146 Road 3050 Aztec, NM 87410

Re: True Grit "8" Prospect

True Grit "8" B3BO Fed Com No. 1H

439' FNL & 2004' FEL (SL) 330' FSL & 1980' FEL (BHL)

Section 8, T22S, R25E Eddy County, New Mexico

Dear Mr. Elkins:

Mewbourne Oil Company ("Mewbourne") as Operator is interested in drilling one or more wells under the captioned Section 8.

In reference to the above, Mewbourne as Operator hereby proposes to drill the captioned well at the referenced surface location (SL) to the referenced bottom hole location (BHL). The proposed well will be drilled to a true vertical depth ("TVD") of approximately 7,620 feet subsurface to evaluate the Third Bone Spring Sand in the Bone Spring formation for oil production. The proposed well will have a horizontal measured depth ("MD") of approximately 11,900 feet. The W/2E/2 of the captioned Section 8 will be dedicated to the well as the pooled oil proration unit and project area.

Regarding the above, enclosed for your further handling is our AFE dated January 16, 2014 for the captioned proposed well. In the event you elect to participate in the proposed well, please execute the enclosed AFE and return to me within thirty (30) days. Upon my receipt of same, I'll forward you our Operating Agreement for consideration and execution.

If you do not wish to participate in the drilling of the above captioned well, Mewbourne hereby offers you \$50.00 to acquire your undivided 0.010417% mineral interest (0.016667 net mineral acres) in the SE/4 of the captioned Section 8.

D.J. Elkins True Grit "8" Prospect January 21, 2014 Page 2 of 2

Should you have any questions regarding the above, please email me at <a href="mailto:cmitchell@mewbourne.com">cmitchell@mewbourne.com</a> or call me at (432) 682-3715.

Sincerely,

MEWBOURNE OIL COMPANY

Coney mitchell

Corey Mitchell Landman



Date: February 7, 2014

Simple Certified:

The following is in response to your February 7, 2014 request for delivery information on your Certified Mail™/RRE item number 9414810699945003748687. The delivery record shows that this item was delivered on February 7, 2014 at 12:23 pm in PREWITT, NM 87045. The scanned image of the recipient information is provided below.

Signature of Recipient:

MARIO

Address of Recipient



Thank you for selecting the Postal Service for your mailing needs.

If you require additional assistance, please contact your local Post Office or postal representative.

Sincerely, United States Postal Service

> Lynn Elkins PO Box 50 Prewitt, NM 87045

Reference #: True Grit 8 Prospect cm

500 W. TEXAS, SUITE 1020 MIDLAND, TEXAS 79701

> (432) 682-3715 FAX (432) 685-4170

January 21, 2014

Via Certified Mail

Lynn Elkins P.O. Box 50 Prewitt, New Mexico 87045

Re: True Grit "8" Prospect

True Grit "8" B3BO Fed Com No. 1H

439' FNL & 2004' FEL (SL) 330' FSL & 1980' FEL (BHL)

Section 8, T22S, R25E Eddy County, New Mexico

Dear Ms. Elkins:

Mewbourne Oil Company ("Mewbourne") as Operator is interested in drilling one or more wells under the captioned Section 8.

In reference to the above, Mewbourne as Operator hereby proposes to drill the captioned well at the referenced surface location (SL) to the referenced bottom hole location (BHL). The proposed well will be drilled to a true vertical depth ("TVD") of approximately 7,620 feet subsurface to evaluate the Third Bone Spring Sand in the Bone Spring formation for oil production. The proposed well will have a horizontal measured depth ("MD") of approximately 11,900 feet. The W/2E/2 of the captioned Section 8 will be dedicated to the well as the pooled oil proration unit and project area.

Regarding the above, enclosed for your further handling is our AFE dated January 16, 2014 for the captioned proposed well. In the event you elect to participate in the proposed well, please execute the enclosed AFE and return to me within thirty (30) days. Upon my receipt of same, I'll forward you our Operating Agreement for consideration and execution.

If you do not wish to participate in the drilling of the above captioned well, Mewbourne hereby offers you \$50.00 to acquire your undivided 0.010416% mineral interest (0.016666 net mineral acres) in the SE/4 of the captioned Section 8.

Lynn Elkins True Grit "8" Prospect January 21, 2014 Page 2 of 2

Should you have any questions regarding the above, please email me at cmitchell@mewbourne.com or call me at (432) 682-3715.

Sincerely,

MEWBOURNE OIL COMPANY

Coney Mitchell
Corey Mitchell

Landman