- Engineering Bureau -1220 South St. Francis Drive, Santa Fe, NM 87505

Case 13546

ABOVE THIS LINE FOR DIVISION USE ONLY

#### ADMINISTRATIVE APPLICATION CHECKLIST

THIS CHECKLIST IS MANDATORY FOR ALL ADMINISTRATIVE APPLICATIONS FOR EXCEPTIONS TO DIVISION RULES AND REGULATIONS
WHICH REQUIRE PROCESSING AT THE DIVISION LEVEL IN SANTA FE

Application Acronyms:		
[NSL-Non-Standard Location] [NSP-No	n-Standard Proration Unit]	[SD-Simultaneous Dedication]
[DHC-Downhole Commingling	] [CTB-Lease Comming!	ling] [PLC-Pool/Lease Commingling]
[PC-Pool Commingling]	[OLS - Off-Lease Storage]	OLM-Off-Lease Measurement
[WFX-Waterflood E	xpansion] [PMX-Pressu	re Maintenance Expansion]
[SWD-Salt Wa	ter Disposal] [IPI-Injecti	on Pressure increase]
<del>-</del>		[PPR-Positive Production Response]

	[WFX-Waterflood Expansion] [PMX-Pressure Maintenance Expansion] [SWD-Salt Water Disposal] [IPI-Injection Pressure Increase] [EOR-Qualified Enhanced Oil Recovery Certification] [PPR-Positive Production Response]
[1]	TYPE OF APPLICATION - Check Those Which Apply for [A]  [A] Location Spacing Unit - Simultaneous Dedication  NSL NSP SD XTO's  Florance D 18
	Check One Only for [B] or [C]  [B] Commingling - Storage - Measurement DHC CTB PLC PC OLS OLM  [C] Injection - Disposal - Pressure Increase - Enhanced Oil Recovery WFX PMX SWD IPI EOR PPR
[2]	NOTIFICATION REQUIRED TO: - Check Those Which Apply, or _ Does Not Applied Fc, NM 8750S. St. Francis Division  Working, Royalty or Overriding Royalty Interest Owners  Oli Conservation Division  Oli Conservation
r <b>o</b> 1	[F] Waivers are Attached

- [3] SUBMIT ACCURATE AND COMPLETE INFORMATION REQUIRED TO PROCESS THE TYPE OF APPLICATION INDICATED ABOVE.
- [4] **CERTIFICATION:** I hereby certify that the information submitted with this application for administrative approval is **accurate** and **complete** to the best of my knowledge. I also understand that **no action** will be taken on this application until the required information and notifications are submitted to the Division.

Note: Statement must be completed by an individual with managerial and/or supervisory capacity.

Print or Type Name

Signature

Title

Date

BRIAN WOOD (505) 466-8120 FAX 466-9682

1 Stalon

CONSULTANT

7-15-05

e-mail Address

brian@permitswest.com



Case 13546

# REQUEST FOR ADMINISTRATIVE APPROVAL FOR NONSTANDARD LOCATION FOR XTO ENERGY INC.

#### FLORANCE D 18

595' FSL & 520' FEL SEC. 20, T. 27 N., R. 8 W., SAN JUAN COUNTY, NM

- I. The well is on BLM surface and on BLM oil and gas lease (NMNM-0 003380). The proposed location is nonstandard for the Blanco Pictured Cliffs South and Blanco Mesa Verde due to topography. A standard location must be at least 660' from the quarter line. This well is staked 65' further south and 140' further east than is standard. (Closest standard location would be 660' FSL and 660' FEL.) The APD cover sheet is attached as EXHIBIT A.
- II. A C-102 showing the well location and pro ration units (SE4 Sec. 20 for Pictured Cliffs and E2 Sec. 20 for Mesa Verde) is attached (EXHIBIT B). The BLM oil and gas lease (2,400.96 acres) boundary is marked as a solid line on the attached (EXHIBIT C) copy of the Fresno Canyon USGS topo map.

The well encroaches on the SW4 Section 21, NW4 Section 28, and NE4 Section 29. Closest wells (all XTO operated) in those 3 quarter sections are:

<b>Quarter Section</b>	<u>Well</u>	Zone(s)	<u>Distance</u>
SW4 Section 21	Florance D LS 14	PC & MV	2,547'
NW4 Section 28	Bolack C LS 11-A	MV	2,146'
NE4 Section 29	Bolack C LS 12	PC & MV	1,491'

Pictured Cliffs acreage dedications (quarter sections) and Mesa Verde dedications (half sections) are shown on Exhibit D.

III. According to NM Oil Conservation Division records, the closest existing or planned Pictured Cliffs or Mesa Verde well is XTO's Bolack C LS 12, an existing Pictured Cliffs and Mesa Verde well which is 1,491' south at 820' FNL & 990' FEL 29-27n-8w. EXHIBIT D shows the proposed NSL well site, Pictured Cliffs and Mesa Verde dedicated spacing units, and Pictured Cliffs and Mesa Verde wells (circled on map) within those dedications.

Registered letters were sent on July 15, 2005 to all of the offset interest owners. Copies of the postal receipts and letters are attached.

- IV. A copy of the USGS map is attached (EXHIBIT E). The proposed well site is marked. Pro ration unit (dashed line) for the Blanco Pictured Cliffs South gas is the 160.00 acre southeast quarter of Section 20, Township 27 North, Range 8 West, San Juan County, NM. Pro ration unit (solid line) for the Blanco Mesa Verde gas is the 320.00 acre east half of Section 20, Township 27 North, Range 8 West, San Juan County, NM.
- V. The nonstandard location is due to topography. The well was initially staked at 660' FSL & 660' FEL, a standard location. However, that location was rejected by BLM due to its location below a pour off. A rain storm would have created a water fall onto the pad and into the reserve pit. The well was then moved 154' southeast to 595' FSL & 520' FEL. This is not only away from the pour off, but it also reduced the height of the cuts. The standard location had an average cut of 17'. The non standard location has an average cut of 10'. Copies of the cut and fill diagrams are in EXHIBIT F.
- VI. Archaeology is not an issue.
- VII. See item V. above and attached map (EXHIBIT F) for a description of the surface conditions.
- VIII. Directional drilling is not feasible because it is not cost effective.
- IX. I hereby certify notice (see attached EXHIBIT G) has been sent to the following lessees, lessors, operators of existing spacing units, or owners of undrilled leases which adjoin the applicant's spacing unit on one or more of the two sides or the single closest corner to the proposed well and that the information is current and correct.

BLM
BP America Production Co.
Burlington Resources Oil and Gas Company
ConocoPhillips Co.
Rio Arriba Investment LLC Co.



Bilon		7-15-05
Brian Wood, Consultant		
STATE OF NEW MEXICO	) ) SS:	
COUNTY OF SANTA FE	)	

The foregoing instrument was acknowledged before me this 15th day of July, 2005 by Brian Wood. Witness my hand and official seal.

**Notary Public** 

My Commission Expires: 12/11/2005

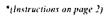
Business Address: 37 VERANO LOOP, SANTA FE, NM 87508

cc: Aztec OCD, Vaughan

OFFICIAL SEAL
Charles Gregory Klein
NOTARY PUBLIC



Form 3160-3 (April 2004)			OMB No.	.PPROVED . 1004-0137 arch 31, 20	,
UNITED STATES DEPARTMENT OF THE I BUREAU OF LAND MAN			5. Lease Serial No. NMNM-0 0033		
APPLICATION FOR PERMIT TO I		6. If Indian, Allotec or Tribe Name N/A			
la. Type of work: DRILL REENTE	R		7 If Unit or CA Agree	ement, Na	me and No.
lb. Type of Well: Oil Well Gas Well Other	Single Zone Multip	le Zone	8. Lease Name and V FLORAANCE		
2. Name of Operator XTO ENERGY INC			9. API Well No. 30-045-		
3a. Address 2700 FARMINGTON AVE., BLDG. K-1 FARMINGTON, NM 87401	3b. Phone No. (include area code) (505) 324-1090		10. Field and Pool, or I BLANCO PC	•	•
4. Location of Well (Report location clearly and in accordance with an	y State requirements.*)		11. Sec., T. R. M. or B	lk.and Su	rvey or Area
At surface 595 FSL & 520 FEL At proposed prod. zone SAME			20-27N-8W N	мРМ	
14. Distance in miles and direction from nearest town or post office*  13 AIR MILES SOUTHEAST OF BLANCO			12. County or Parish SAN JUAN		13. State NM
15. Distance from proposed* location to nearest property or lease line, ft. (Also to nearest drig. unit line, if any)  595'	16. No. of acres in lease 2,400.96		g Unit dedicated to this u		VERDE: E2
18. Distance from proposed location* to nearest well, drilling, completed, applied for, on this lease, ft.  1,816' (Flor. D LS 4A)	19. Proposed Depth <b>5,200</b> °		WBIA Bond No. on file M NATIONWIDE 57 91 73		
21. Elevations (Show whether DF, KDB, RT, GL, etc.) 6,257' GL	22. Approximate date work will sta 12/01/2004	rt*	23. Estimated duration 6 WEEKS	ก	
	24. Attachments				
The following, completed in accordance with the requirements of Onsho	re Oil and Gas Order No.1, shall be a	ttached to th	is form:		
<ol> <li>Well plat certified by a registered surveyor.</li> <li>A Drilling Plan.</li> <li>A Surface Use Plan (if the location is on National Forest System SUPO shall be filed with the appropriate Forest Service Office).</li> </ol>	Lands, the ltem 20 above). 5. Operator certification of the site states above.	cation specific inf	ns unless covered by an	_	
25. Signature	authorized offi Name (Printed/Typed) BRIAN WOOD	сет.		Date 10	/29/2004
Title	PHONE: (505) 466-8120	FA	X: (505) 466-9682		
Approved by (Signature)	Name (Printed/Typed)			Date	
Title	Office			1	
Application approval does not warrant or certify that the applicant hol conduct operations thereon. Conditions of approval, if any, are attached.	l ds legal or equitable title to those rig	hts in the su	bject lease which would	entitle the	applicant to
Title 18 U.S.C. Section 1001 and Title 43 U.S.C. Section 1212, make it a States any false, fictitious or fraudulent statements or representations as	crime for any person knowingly and to any matter within its jurisdiction.	willfully to	make to any department	or agency	y of the United





DISTRICT I 1625 N. French Dr., Hobbs, N.M. 88240

DISTRICT II 1301 W. Grand Ave., Artesia, N.M. 88210

DISTRICT III 1000 Rio Brazon Rd., Aztec, N.M. 87410

## State of New Mexico Energy, Minerals & Natural Resources Department

OIL CONSERVATION DIVISION 1220 South St. Francis Dr. Santa Fe, NM 87505 Form C-102 Revised June 10, 2003

Submit to Appropriate District Office

State Lease — 4 Copies Fee Lease — 3 Copies

. AMENDED REPORT

DISTRICT IV 1220 South St. Francis Dr., Santa Fe, NM 87505

### WELL LOCATION AND ACREAGE DEDICATION PLAT

<sup>1</sup> API Number	<sup>2</sup> Pool Code 72439 & 72319	<sup>3</sup> Pool Name BLANCO PC SOUTH & BLANCO ME	ESA VERDE
<sup>4</sup> Property Code	<sup>6</sup> Prop	orty Name	<sup>4</sup> Well Number
•	• FLOR	ANCE D .	18
<sup>′осяр</sup> №7067	<sup>®</sup> Oper	ator Name	<sup>6</sup> Elevation
167067	• XTO EN	ERGY INC.	6257

<sup>10</sup> Surface Location

-	UL or lot no.	Section	Township	Range	Lot Idn	Feet from the	North/South line	Feet from the	East/West line	County
-	Р•	20	27-N	8-W	٠.	595	SOUTH	- 520-	• EAST •	SAN JUAN

"Bottom Hole Location If Different From Surface

UL or lot no.	Section	Township	Range	Lot Idn	Feet from the	North/South line	Feet from the	East/West line	County
te Dedicated Acres	l	L	<sup>13</sup> Joint or I	n fili	<sup>14</sup> Consolidation C	ode	16 Order No.		
160	<b>&amp;</b> 32	0							

NO ALLOWABLE WILL BE ASSIGNED TO THIS COMPLETION UNTIL ALL INTERESTS HAVE BEEN CONSOLIDATED OR A NON-STANDARD UNIT HAS BEEN APPROVED BY THE DIVISION

	OR A NON-STANL	JARD UNIT HAS B	DEEN APPROVE	וסט	THE DIVISION
16				100	17 OPERATOR CERTIFICATION I hereby certify that the information contained herein is true and complete to the best of my knowledge and bellef
		/			Signature PRIANTINGOS
	20	)	Φ QTR. CC Φ FD 3 1/4 > B.LM.	4" BC	Printed Name CONSULTANT Title OCT. 29, 2004
		LAT: 36'33'15" N. LONG: 107'41'53.5"	(NAD 27) W. (NAD 27)	03-39-03 E 2672.5' (M)	18 SURVEYOR CERTIFICATION  I hereby certify that the well location shown on this plat was plotted from field notes of actual surveys made by me or under my supervision, and that the same is true and correct to the left of
		Pic.	Cliff I CORNER	520°	Signature on Sea Profession of Sea 14881
	QTR. CORNER FD 3 1/4" BC B.L.M. 1955	N 89-20-48 W 2454.2' (M)	595'		14831 Cartificate Number



Scale: 1 inch equals 2000 feet


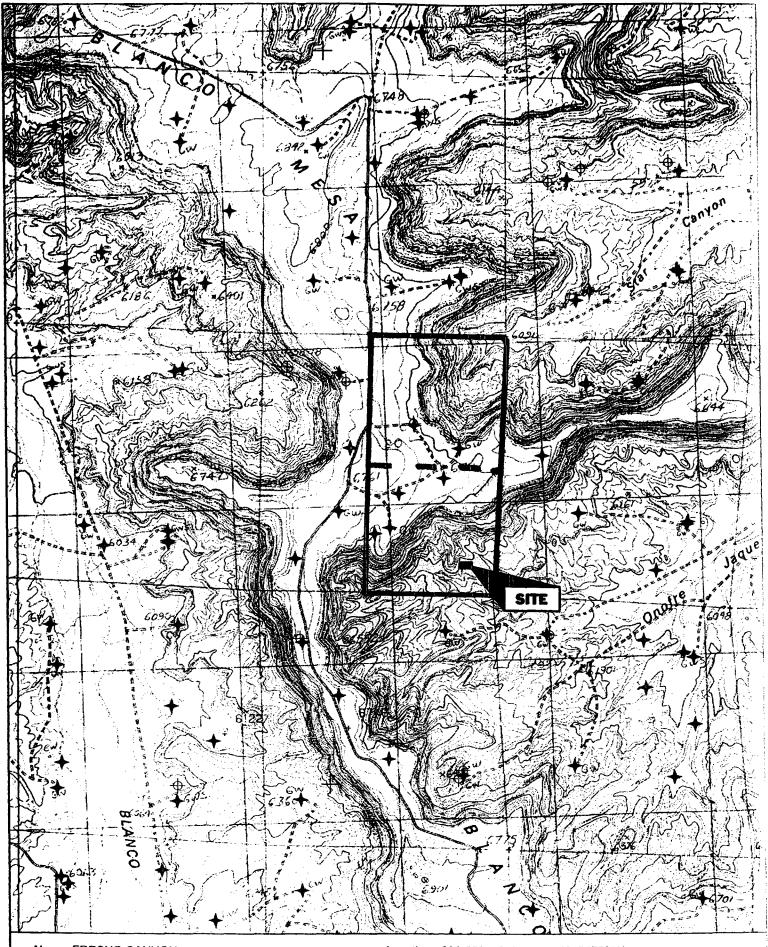


EXHIBIT D



Name: FRESNO CANYON Date: 9/9/2004

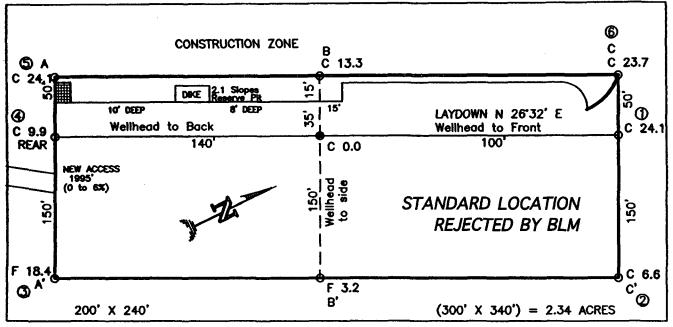
Scale: 1 inch equals 2000 feet

Location: 036.5594537° N 107.7047575° W Caption: 20, 27N-8W

EXHIBIT E

XTO ENERGY INC. 660' FSL 660' FEL FLORANCE D #18, SECTION 20, T27N, R8W, N.M.P.M., SAN JUAN COUNTY, N. M. GROUND ELEVATION: 6260'. DATE: JANUARY 12, 2004

LAT. = 36'33'16" N. LONG. = 107'41'55" **NAD 27** 



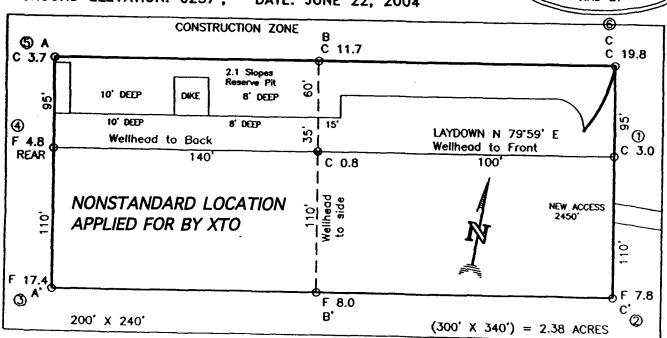
RESERVE PIT DIKE: TO BE 8' ABOVE DEEP SIDE (OVERFLOW - 3' WIDE AND 1' ABOVE SHALLOW SIDE). BLOW PIT: OVERFLOW PIPE HALFWAY BETWEEN TOP AND BOTTOM AND TO EXTEND OVER PLASTIC LINER AND INTO BLOW PIT.

NOTE:

DAGGETT ENTERPRISES, INC. IS NOT LIABLE FOR UNDERGROUND UTILITIES OR PIPELINES. NEW ME ONE CALL TO BE NOTIFIED 48 HOURS PRIOR TO EXCAVATION OR CONSTRUCTION. NEW MEXICO

XTO ENERGY INC. FLORANCE D #18, 595' FSL 520' FEL SECTION 20, T27N, R8W, N.M.P.M., SAN JUAN COUNTY, N. M. GROUND ELEVATION: 6257', DATE: JUNE 22, 2004

LAT. = 36'33'15" N. LONG. = 107'41'53.5' **NAD 27** 



RESERVE PIT DIKE: TO BE 8' ABOVE DEEP SIDE (OVERFLOW - 3' WIDE AND 1' ABOVE SHALLOW SIDE).
BLOW PIT: OVERFLOW PIPE HALFWAY BETWEEN TOP AND BOTTOM AND TO EXTEND OVER PLASTIC LINER AND INTO BLOW P

NOTE:

DAGGETT ENTERPRISES, INC. IS NOT LIABLE FOR UNDERGROUND UTILITIES OR PIPELINES. NEW MEXICO ONE CALL TO BE NOTIFIED 48 HOURS PRIOR TO EXCAVATION OR CONSTRUCTION.

ELFV.



**BLM** 1235 LaPlata Highway Farmington, NM 87401

As required by New Mexico Oil Conservation Division Rules, I am notifying you of the following nonstandard location (NSL) for a well. This letter is a notice only. No action is needed unless you have questions or objections.

XTO Energy Inc. is applying to drill its Florance D 18 gas well. The minimum state distance for such a gas well is 660' from a guarter section line. The proposed well is 65' further south and is 140' further east than is standard. Thus, it is a nonstandard location. The NSL is due to topography.

Well Name: Florance D 18

Total Depth: 5,200'

Proposed NSL Zones: Blanco Pictured Cliffs South & Blanco Mesa Verde

NSL Acreage Dedication: 160 acres (= SE4) and 320 acres (= E2)

Location: 595' FSL & 520' FEL Sec. 20, T. 27 N., R. 8 W.,

San Juan County, NM on Federal lease NMNM-0 003380

Approximate Location: ≈13 air miles southeast of Blanco, NM


Applicant Name: XTO Energy Inc.

(505) 324-1090

Applicant's Address: 2700 Farmington Blvd, Bldg. K-1, Farmington, NM 87401

Submittal Information: Application for a nonstandard location will be filed with the NM Oil Conservation Division. If they determine the application complies with the applicable regulations, then it will be approved. The New Mexico Oil Conservation Division address is 1220 South St. Francis Dr. Santa Fe, NM 87505. Their phone number is (505) 476-3440.

Please call me if you have any questions.



Sincerely.





BP America Production Co. P. O. Box 3092 Houston, TX 77253-3092

As required by New Mexico Oil Conservation Division Rules, I am notifying you of the following nonstandard location (NSL) for a well. This letter is a notice only. No action is needed unless you have questions or objections.

XTO Energy Inc. is applying to drill its Florance D 18 gas well. The minimum state distance for such a gas well is 660' from a quarter section line. The proposed well is 65' further south and is 140' further east than is standard. Thus, it is a nonstandard location. The NSL is due to topography.

Well Name: Florance D 18

Total Depth: 5,200'

Proposed NSL Zones: Blanco Pictured Cliffs South & Blanco Mesa Verde

NSL Acreage Dedication: 160 acres (= SE4) and 320 acres (= E2)

Location: 595' FSL & 520' FEL Sec. 20, T. 27 N., R. 8 W.,

San Juan County, NM on Federal lease NMNM-0 003380


Approximate Location: ≈13 air miles southeast of Blanco, NM

Applicant Name: XTO Energy Inc. (505) 324-1090

Applicant's Address: 2700 Farmington Blvd, Bldg. K-1, Farmington, NM 87401

<u>Submittal Information:</u> Application for a nonstandard location will be filed with the NM Oil Conservation Division. If they determine the application complies with the applicable regulations, then it will be approved. The New Mexico Oil Conservation Division address is 1220 South St. Francis Dr. Santa Fe, NM 87505. Their phone number is (505) 476-3440.

Please call me if you have any questions.



Sincerely,

Brian Wood

EXHIBIT 6

OH TIPO JOGS SHAIO BIES



Burlington Resources Oil and Gas Company P. O. Box 4289 Farmington, NM 87499

As required by New Mexico Oil Conservation Division Rules, I am notifying you of the following nonstandard location (NSL) for a well. This letter is a notice only. No action is needed unless you have questions or objections.

XTO Energy Inc. is applying to drill its Florance D 18 gas well. The minimum state distance for such a gas well is 660' from a quarter section line. The proposed well is 65' further south and is 140' further east than is standard. Thus, it is a nonstandard location. The NSL is due to topography.

Well Name: Florance D 18

Total Depth: 5,200'

Proposed NSL Zones: Blanco Pictured Cliffs South & Blanco Mesa Verde

NSL Acreage Dedication: 160 acres (= SE4) and 320 acres (= E2)

Location: 595' FSL & 520' FEL Sec. 20, T. 27 N., R. 8 W.,

San Juan County, NM on Federal lease NMNM-0 003380


Approximate Location: ≈13 air miles southeast of Blanco, NM

Applicant Name: XTO Energy Inc. (505) 324-1090

Applicant's Address: 2700 Farmington Blvd, Bldg. K-1, Farmington, NM 87401

<u>Submittal Information:</u> Application for a nonstandard location will be filed with the NM Oil Conservation Division. If they determine the application complies with the applicable regulations, then it will be approved. The New Mexico Oil Conservation Division address is 1220 South St. Francis Dr. Santa Fe, NM 87505. Their phone number is (505) 476-3440.

Please call me if you have any questions.



4910

2000

1,160

Sincerely,





ConocoPhillips Co. P. O. Box 7500 Bartlesville, OK 74005

As required by New Mexico Oil Conservation Division Rules, I am notifying you of the following nonstandard location (NSL) for a well. This letter is a notice only. No action is needed unless you have questions or objections.

XTO Energy Inc. is applying to drill its Florance D 18 gas well. The minimum state distance for such a gas well is 660' from a quarter section line. The proposed well is 65' further south and is 140' further east than is standard. Thus, it is a nonstandard location. The NSL is due to topography.

Well Name: Florance D 18

Total Depth: 5,200'

Proposed NSL Zones: Blanco Pictured Cliffs South & Blanco Mesa Verde

NSL Acreage Dedication: 160 acres (= SE4) and 320 acres (= E2)

Location: 595' FSL & 520' FEL Sec. 20, T. 27 N., R. 8 W.,

San Juan County, NM on Federal lease NMNM-0 003380


Approximate Location: ≈13 air miles southeast of Blanco, NM

Applicant Name: XTO Energy Inc.

(505) 324-1090

Applicant's Address: 2700 Farmington Blvd, Bldg. K-1, Farmington, NM 87401

Submittal Information: Application for a nonstandard location will be filed with the NM Oil Conservation Division. If they determine the application complies with the applicable regulations, then it will be approved. The New Mexico Oil Conservation Division address is 1220 South St. Francis Dr. Santa Fe, NM 87505. Their phone number is (505) 476-3440.



6.10

4410

コロママ

estions.

Sincerely,





Rio Arriba Investment LLC Co. 82 East Devonshire St. Boston, MA 02109

As required by New Mexico Oil Conservation Division Rules, I am notifying you of the following nonstandard location (NSL) for a well. This letter is a notice only. No action is needed unless you have questions or objections.

XTO Energy Inc. is applying to drill its Florance D 18 gas well. The minimum state distance for such a gas well is 660' from a quarter section line. The proposed well is 65' further south and is 140' further east than is standard. Thus, it is a nonstandard location. The NSL is due to topography.

Well Name: Florance D 18

Total Depth: 5,200'

Proposed NSL Zones: Blanco Pictured Cliffs South & Blanco Mesa Verde

NSL Acreage Dedication: 160 acres (= SE4) and 320 acres (= E2)

Location: 595' FSL & 520' FEL Sec. 20, T. 27 N., R. 8 W.,

San Juan County, NM on Federal lease NMNM-0 003380

Approximate Location: ≈13 air miles southeast of Blanco, NM

Applicant Name: XTO Energy Inc.

(505) 324-1090

Applicant's Address: 2700 Farmington Blvd, Bldg. K-1, Farmington, NM 87401

<u>Submittal</u> <u>Information:</u> Application for a nonstandard location will be filed with the NM Oil Conservation Division. If they determine the application complies with the applicable regulations, then it will be approved. The New Mexico Oil Conservation Division address is 1220 South St. Francis Dr. Santa Fe, NM 87505. Their phone number is (505) 476-3440.

.n 6334	(Domestic Mail O	ervice™ MAIL™ REC nly; No Insurance C tion visit our website	overage Provided)	;. 
1970	55	2 7 7	s the state of the	1
<b>=</b>	Postage	\$ 3/		
000	Certified Fee	230	Here SAM	N.
	Return Reciept Fee (Endorsement Required)	175		DY4.
1,160	Restricted Delivery Fee (Endorsement Required)		. 15	
	Total Postage & Fees	\$ 442	(Sp., 25)	8
10.4	Sent To D	Arriba I	CO.	1
700/	Street, Apt. No.; 82	E- Deve		
	City, State, ZIP+4	ston MA	00109	•
	PS Form 3800, June 20	2 0 2 0 0 m	See Reverse for Instructions	_

Sincerely,

