


Latigo Petroleum, Inc., Marine '19' Federal #1

Location: Lot 2, Sec. 19, Township 25 South, Range 27 East, NMPM

Completed 10/23/05 in the Bone Spring formation.

Top of perforations: 7706'.




Mack Energy Corporation, Boa State # 1

Location: Unit D, Sec. 36, Township 19 South, Range 23 East, NMPM

Completed 9/30/05 in the Wolfcamp formation.

Top of perforations: 4735'.




Yates Petroleum Corporation, Luke 'BAV' Federal Com. # 1

Location: Unit J, Sec. 3, Township 21 South, Range 22 East, NMPM


Completed 5/20/05 in the Upper Pennsylvanian formation.

Top of perforations: 7849'.



Mewbourne Oil Company, Mosley Canyon '4' State Com. # 1 Location: Lot 4, Sec. 4, Township 24 South, Range 25 East, NMPM Completed 11/11/05 in the Atoka formation.

Top of perforations: 9960'.




Yates Petroleum Corporation, Padron' BGM' State Com. #1

Location: Unit C, Sec. 9, Township 25 South, Range 27 East, NMPM

Completed 10/17/05 in the Atoka formation.


Top of perforations: 11,758'.



Yates Petroleum Corporation, Antongiovanni 'MJ' Federal # 1 Location: Unit O, Sec. 1, Township 20 South, Range 28 East, NMPM

Completed 10/07/05 the Atoka formation.

Top of perforations: 10,724'.

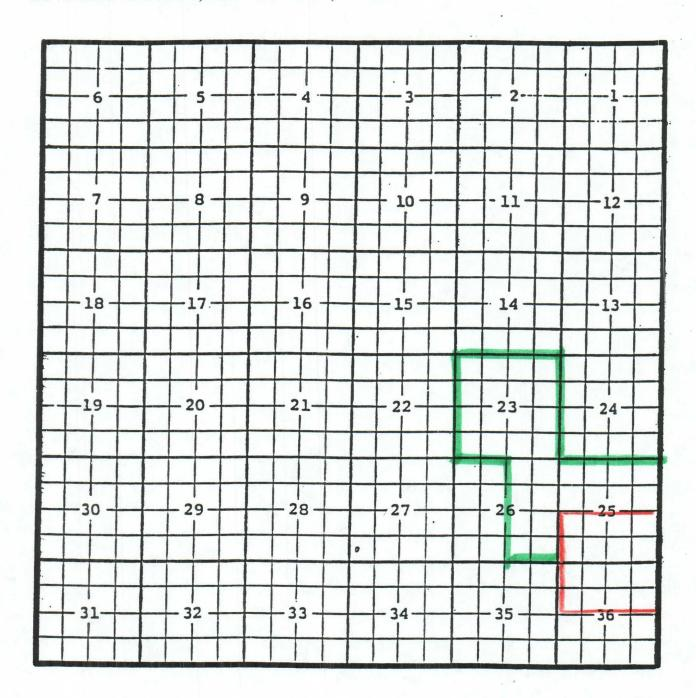


COG Operating LLC, Hanson '33' Federal # 4

Location: Unit D, Sec. 33, Township 20 South, Range 27 East, NMPM

Completed 8/29/05 in the Atoka formation.

Top of perforations: 9995'.

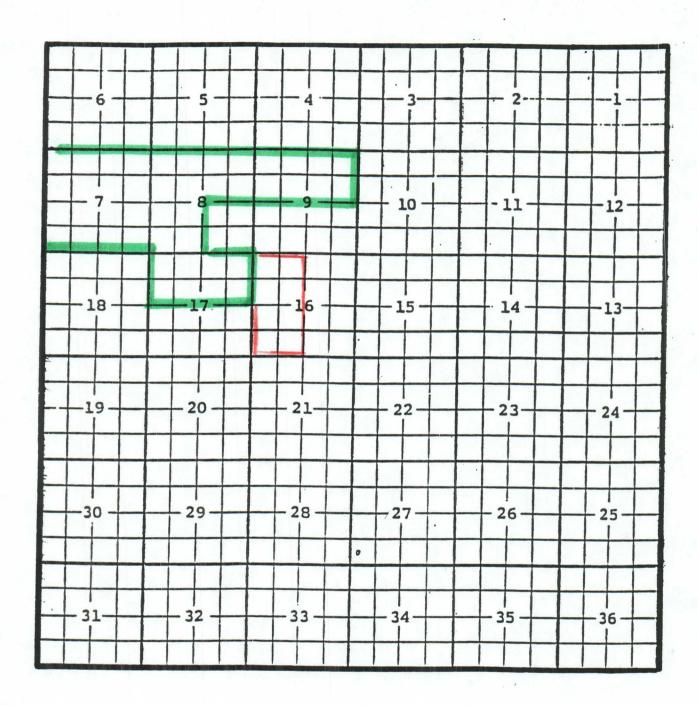


Marathon Oil Company, Indian Hills State Com. #4

Location: Unit E, Sec. 36, Township 20 South, Range 24 East, NMPM

Completed 06/03/05 in the Wolfcamp formation.

Top of perforations: 6622'.

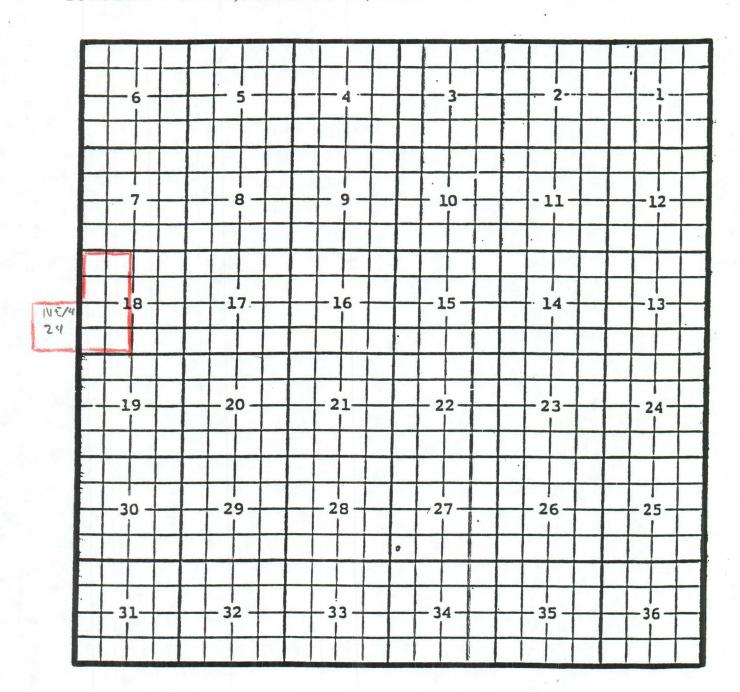


Yates Petroleum Company, Barrel 'BFK' State Com. #1

Location: Unit D, Sec. 16, Township 25 South, Range 26 East, NMPM

Completed 09/11/05 in the Morrow formation.

Top of perforations: 11,352'.



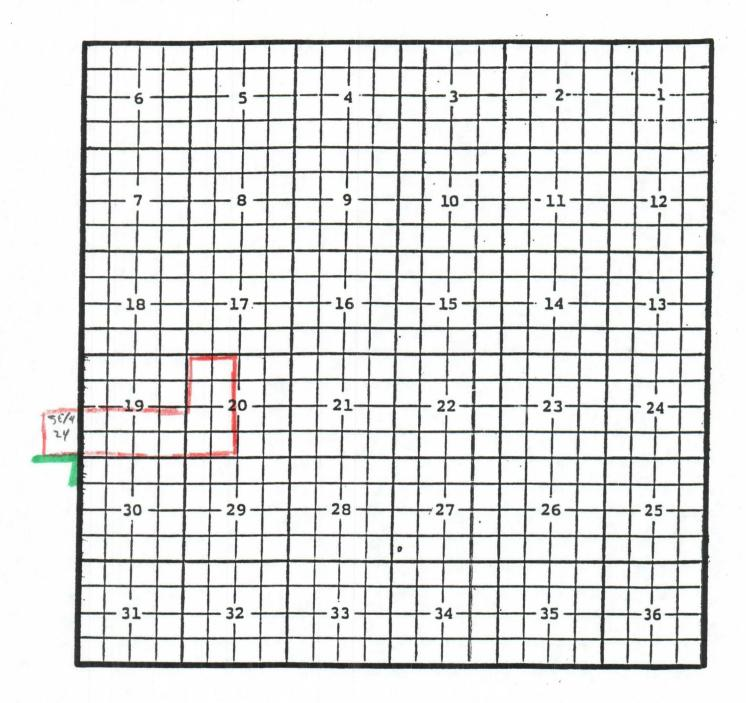
EOG Resources, Inc., Yukon '18' Federal Com. # 1H

Location: Unit M, Sec. 18, Township 17 South, Range 25 East, NMPM

(Bottom Hole Location)

Completed 11/03/05 the Wolfcamp formation.

Top of perforations: 5425'.



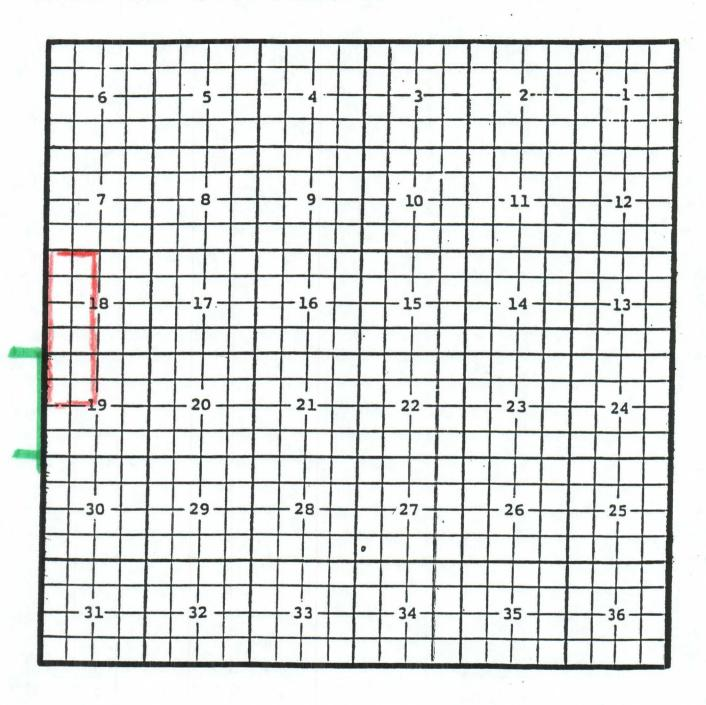
Yates Petroleum Corporation, Gasby 'BCD' State Com. #1

Location: Unit D, Sec. 20, Township 10 South, Range 27 East, NMPM

Completed 08/02/05 in the Siluro-Devonian formation.

Top of perforations: 6438'.

Eddy County, New Mexico Cottonwood Draw; Morrow Gas Pool TOWNSHIP 25 SOUTH, RANGE 27 EAST, NMPM

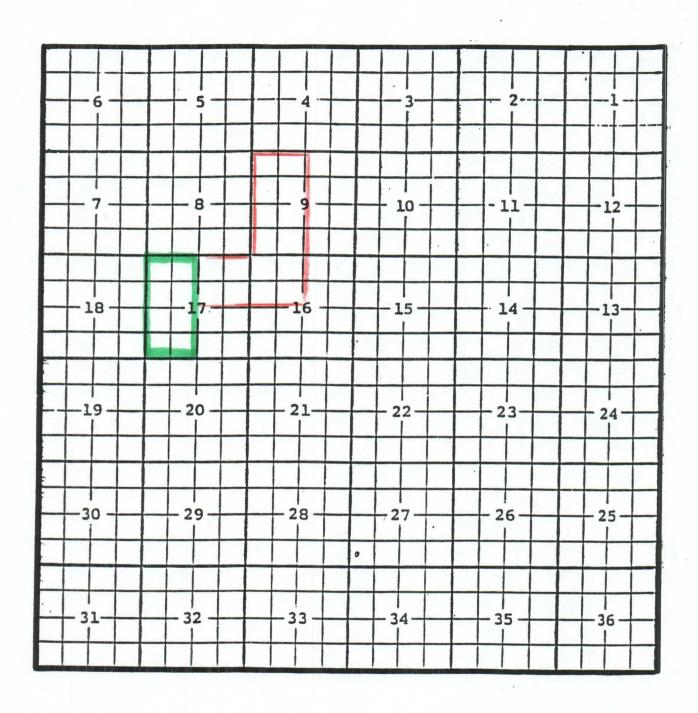


Gruy Petroleum Corporation, Galdwell '18' Federal Com. #1

Location: Unit C, Sec. 18, Township 25 South, Range 27 East, NMPM

Completed 08/28/05 in the Morrow formation.

Top of perforations: 11,585'.

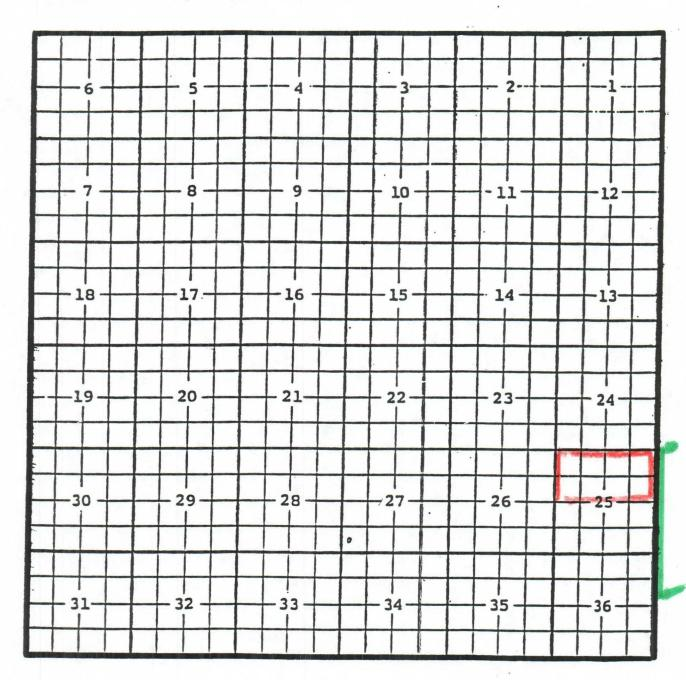


Yates Petroleum Company, Brick State Unit #1

Location: Unit D, Section 9, Township 8 South, Range 27 East, NMPM

Completed 09/06/05 in the Siluro-Devonian formation.

Top of perforations: 6624'.

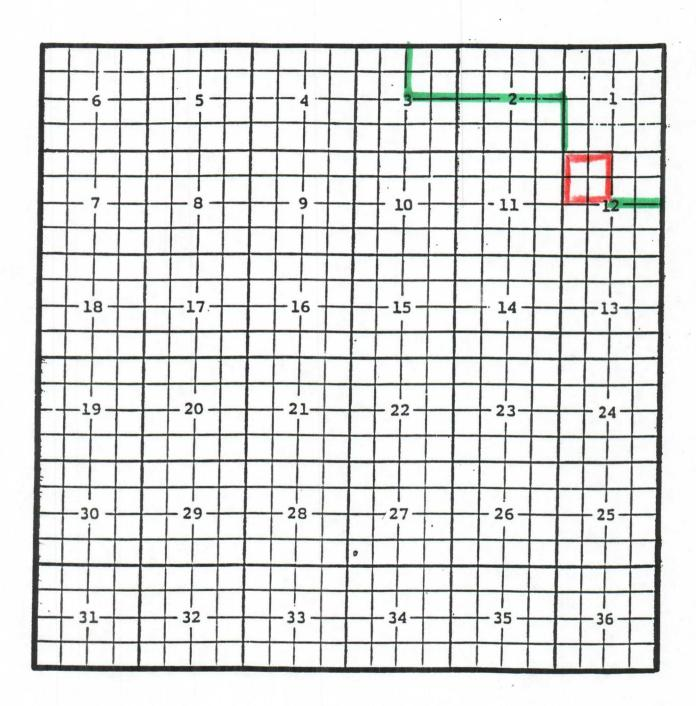


Chi Operating, Inc., Peacekeeper #1

Location: Unit A, Sec. 25, Township 19 South, Range 29 East, NMPM.

Completed 9/28/05 in the Morrow formation.

Top of perforations: 11,595'.

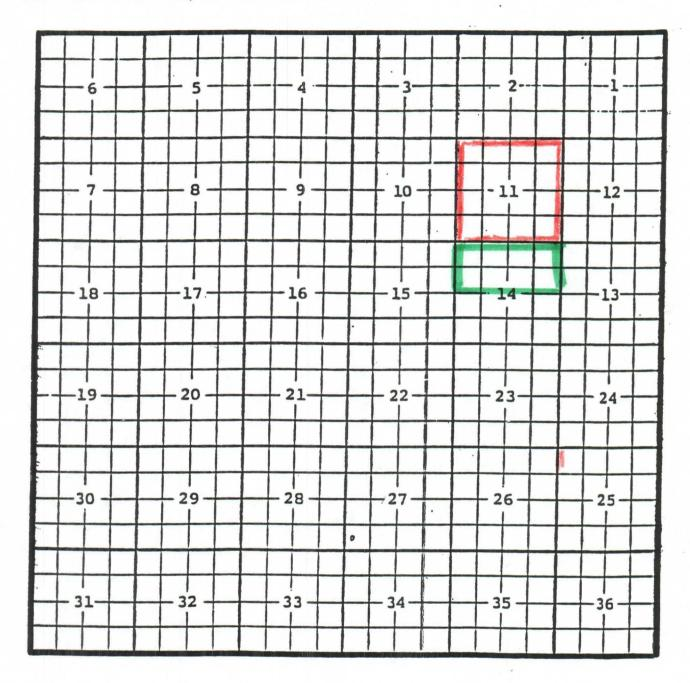


Range Operating new Mexico, Inc., Teledyne '12' Federal # 1

Location: Unit M, Sec. 12, Township 23 South, Range 28 East, NMPM

Completed 0709/05 in the Delaware formation.

Top of perforations: 5866'.

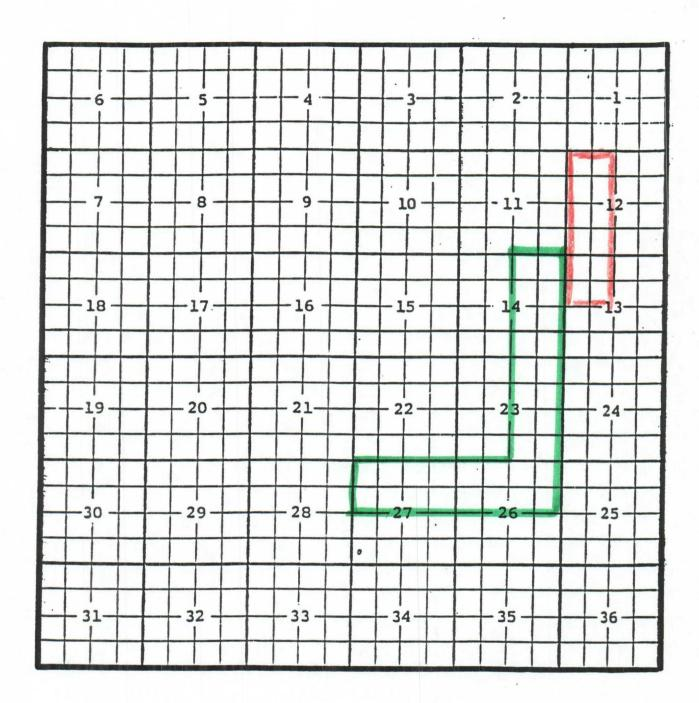


Yates Petroleum Corporation, Imperial Stout 'AXL' #1

Location: Unit G, Sec. 11, Township 17 South, Range 26 East, NMPM

Completed 10/14/05 in the Strawn formation

Top of perforations: 7986'.




Devon Energy Production Company, Delta 'M' Fee: 12 4 7

Location: Unit M, Sec. 12, Township 22 South, Range 27 East, NMPM

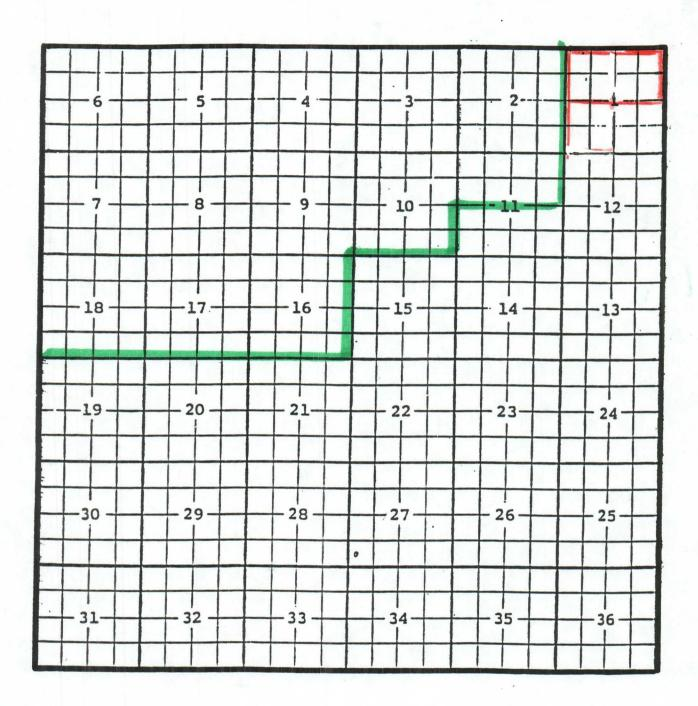
Completed 09/24/05 in the Atoka formation.

Top of perforations: 10,866'.

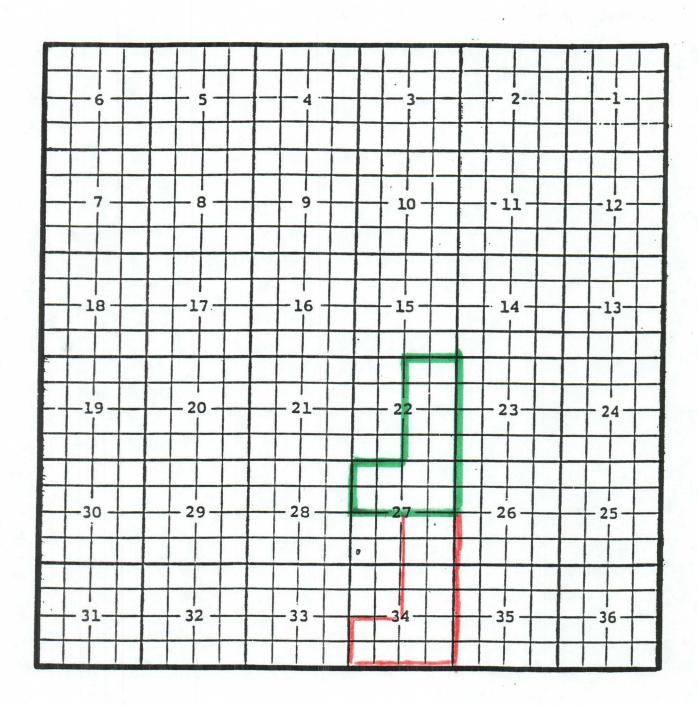


Devon Energy Production Company, LP, Cotton Draw Unit #81 Location: Unit L, Sec. 2, Township 25 South, Range 31 East, NMPM Completed 2/17/05 in the Bone Spring formation.

Top of perforations: 8725'.



Yates Petroleum Corporation, Whitbread 'BFG' Federal Com. # 1 Location: Unit E, Section 1, Township 22 South, Range 24 East. NMPM Completed on 9/29/05 in the Upper Pennsylvanian formation. Top of perforations: 7922'.

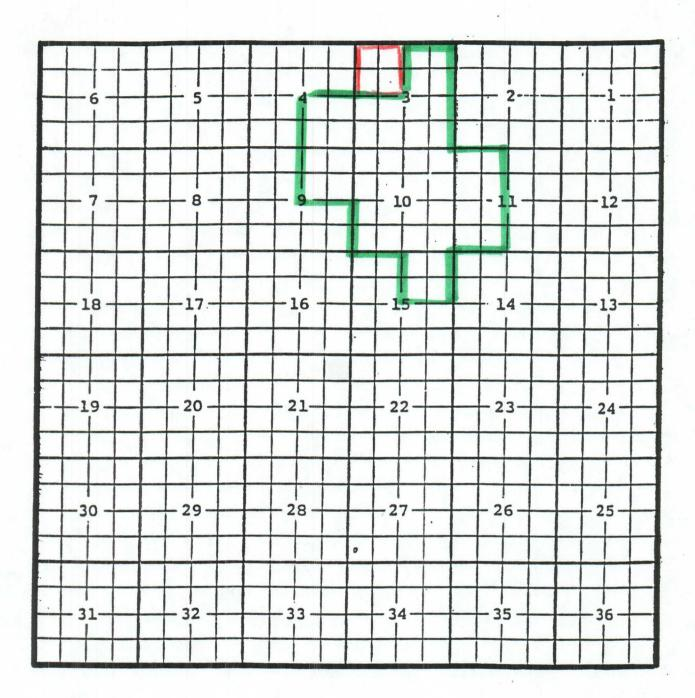


Marbob Energy Corporation, Sagebrush Federal Com. #1

Location: Unit J, Section 34, Township 18 South, Range 27 East. NMPM

Completed on 9/16/05 in the Upper Pennsylvanian formation.

Top of perforations: 8728'.



Marbob Energy Corporation, Sly Hawk State #4

Location: Lot 3, Sec. 3, Township 25 South, Range 28 East, NMPM

Completed 09/21/05 in the Delaware formation

Top of perforations: 5257'.