The undersigned owner of a royalty interest, or other interest in production, in the unitized area for the West Loco Hills Grayburg #4 Sand Unit Area, Eddy County, New Mexico, consents to the inclusion of (his/her/its) interest in the Unit Area, and expressly ratifies, approves, and adopts the Amended Unit Agreement for the Development and Operation of the West Loco Hills Grayburg #4 Sand Unit Area, and agrees that the terms of any lease given by the undersigned, or under which the undersigned claims an interest, is extended and modified to the extent necessary to make the same conform to the terms of the Amended Unit Agreement.

The unit area covers the:

SW/4SW/4 Section 35; S/2SW/4 Section 36, Township 17 South, Range 29 East;

S/2SE/4 & W/2 Section 1; all Sections 2, 3, 10, 11 & 12; E/2SE/4 Section 4; E/2 Section 9; NW/4, W/2NE/4, NE/4NE/4 Section 15; NE/4 Section 13, Township 18 South, Range 29 East:

W/2, W/2SE/4, SE/4SE/4 Section 7; NW/4, W/2NE/4, NE/4SW/4, N/2SE/4 Section 18, Township 18 South, Range 30 East

This instrument shall be binding upon the undersigned and (his/her/its) successors and assigns.

Executed this <u>9</u>th day of <u>December</u>, 200<u>8</u>.

Name:

By:

Oil Conservation Division Case No. Exhibit No

Title:

STATE OF Texas)	
COUNTY OF Lubbock)	
The foregoing instrument was acknowledged before December, 2008 by Robert Stephen Heins	
TONI L. DAVIS Notary Public, State of Texas My Commission Expires Morch 07, 2012	e Davis.

My commission expires:

3-7-2012

ACKOWLEDGEMENT FOR CORPORATION

STATE OF)
) ss.
COUNTY OF)

The foregoing instrument was acknowledged before me this ____ day of ______, 200___ by ______, _____ of ______ of ______, a_______ corporation, on behalf of the corporation.

Notary Public

The undersigned owner of a royalty interest, or other interest in production, in the unitized area for the West Loco Hills Grayburg #4 Sand Unit Area, Eddy County, New Mexico, consents to the inclusion of (his/her/its) interest in the Unit Area, and expressly ratifies, approves, and adopts the Amended Unit Agreement for the Development and Operation of the West Loco Hills Grayburg #4 Sand Unit Area, and agrees that the terms of any lease given by the undersigned, or under which the undersigned claims an interest, is extended and modified to the extent necessary to make the same conform to the terms of the Amended Unit Agreement.

The unit area covers the:

SW/4SW/4 Section 35; S/2SW/4 Section 36, Township 17 South, Range 29 East;

S/2SE/4 & W/2 Section 1; all Sections 2, 3, 10, 11 & 12; E/2SE/4 Section 4; E/2 Section 9; NW/4, W/2NE/4, NE/4NE/4 Section 15; NE/4 Section 13, Township 18 South, Range 29 East;

W/2, W/2SE/4, SE/4SE/4 Section 7; NW/4, W/2NE/4, NE/4SW/4, N/2SE/4 Section 18, Township 18 South, Range 30 East

This instrument shall be binding upon the undersigned and (his/her/its) successors and assigns.

Executed this 8 day of le , 200

Name:

By:

Title:

Julia M. Mark owner Royalty outher.

STATE OF COUNTY OF Investor) The foregoing instrument was acknowledged before me this December, 200 & by Shannon E. Lege day of

My commission expires:

1

11/01/10

ACKOWLEDGEMENT FOR CORPORATION

STATE OF)
) ss.
COUNTY OF)

T	he	foregoi	ng	instru	ment	was	acknowledged	before	me	this		day	of
<u></u>		,	200	00	by			,					of
				, a			corporatio	n, on bel	nalf o	f the c	orporatio	on.	

The undersigned owner of a royalty interest, or other interest in production, in the unitized area for the West Loco Hills Grayburg #4 Sand Unit Area, Eddy County, New Mexico, consents to the inclusion of (his/her/its) interest in the Unit Area, and expressly ratifies, approves, and adopts the Amended Unit Agreement for the Development and Operation of the West Loco Hills Grayburg #4 Sand Unit Area, and agrees that the terms of any lease given by the undersigned, or under which the undersigned claims an interest, is extended and modified to the extent necessary to make the same conform to the terms of the Amended Unit Agreement.

The unit area covers the:

SW/4SW/4 Section 35; S/2SW/4 Section 36, Township 17 South, Range 29 East;

S/2SE/4 & W/2 Section 1; all Sections 2, 3, 10, 11 & 12; E/2SE/4 Section 4; E/2 Section 9; NW/4, W/2NE/4, NE/4NE/4 Section 15; NE/4 Section 13, Township 18 South, Range 29 East;

W/2, W/2SE/4, SE/4SE/4 Section 7; NW/4, W/2NE/4, NE/4SW/4, N/2SE/4 Section 18, Township 18 South, Range 30 East

This instrument shall be binding upon the undersigned and (his/her/its) successors and assigns.

Executed this <u>3</u> day of <u>December</u>, 200<u>8</u>.

Name:

For Carton Breache

Title:

By:

ACKOWLEDGEMENT FOR INDIVIDUAL

STATE OF <u>Celifornia</u>)) ss. COUNTY OF <u>Los Angla</u>)

The	foregoing	instrument	was	acknowledged	before	me	this	3-1	day	of
Dianbi	, 200	😰 by 🗾 🖌	Roge	- Carlton	Boese	che				,

la la

My commission expires:

09/22/2010

ACKOWLEDGEMENT FOR CORPORATION

STATE OF)
) ss.
COUNTY OF)

	The	foregoing	instrur	nent	was	acknowledged	before	me	this		day	of
		, 20	0	by								of
,a					corporatio	n, on bel	nalf o	f the c	orporatio	on.		

Notary Public

My commission expires:

.

Please see attached Acknowledgment / Jurat Payam Ayazi (Notary Public)



STATE OFCALIFORNIACOUNTY OFLOS ANGELES

On December 3, 2008 before me, PAYAM AYAZI (Notary Public)

personally appeared, <u>Roger Carlton Boesche</u> who proved to me on the basis of satisfactory evidence to be the person(s) whose name(s) Sare subscribed to the within instrument and acknowledged to me that be she/they executed the same in his her/their authorized capacity(ies), and that by his her/their signature(s) on the instrument the person(s), or the entity upon behalf of which the person(s) acted, executed the instrument.

I certify under PENALTY OF PERJURY under the laws of the State of California that the forgoing paragraph is true and correct.

otary Public)

WITNESS my hand and official seal.



Signature _

Place Notary Seal Above

♦ OPTIONAL INFORMATION ♦♦

Title of Type of Document _	Rotificatio			
Date of Document		Number of Pages	2	
Signer(s) Other Than Named	Above none			

FRC 925 FRC 926 FRC 927 FRC 928

RATIFICATION

The undersigned owner of a royalty interest, or other interest in production, in the unitized area for the West Loco Hills Grayburg #4 Sand Unit Area, Eddy County, New Mexico, consents to the inclusion of (his/her/its) interest in the Unit Area, and expressly ratifies, approves, and adopts the Amended Unit Agreement for the Development and Operation of the West Loco Hills Grayburg #4 Sand Unit Area, and agrees that the terms of any lease given by the undersigned, or under which the undersigned claims an interest, is extended and modified to the extent necessary to make the same conform to the terms of the Amended Unit Agreement.

The unit area covers the:

SW/4SW/4 Section 35; S/2SW/4 Section 36, Township 17 South, Range 29 East;

S/2SE/4 & W/2 Section 1; all Sections 2, 3, 10, 11 & 12; E/2SE/4 Section 4; E/2 Section 9; NW/4, W/2NE/4, NE/4NE/4 Section 15; NE/4 Section 13, Township 18 South, Range 29 East;

W/2, W/2SE/4, SE/4SE/4 Section 7; NW/4, W/2NE/4, NE/4SW/4, N/2SE/4 Section 18, Township 18 South, Range 30 East

This instrument shall be binding upon the undersigned and (his/her/its) successors and assigns.

Executed this <u>4th</u> day of <u>December</u>, 2008.

Name:

By:

Title:


First Roswell Company Thomas E. President

ACKNOWLEDGEMENT FOR CORPORATION

STATE OF NEW MEXICO SS COUNTY OF CHAVES }

The foregoing instrument was acknowledged before me this 4th day of December 2008 by Thomas E. Jennings, President of FIRST ROSWELL COMPANY, a New Mexico corporation, on behalf of said corporation.

My commission expires: 6 May 2009



Kate Ediger, Notary Public

The undersigned owner of a royalty interest, overriding royalty interest or other interest in production, in the unitized area for the West Loco Hills Grayburg #4 Sand Unit Area, Eddy County, New Mexico, consents to the inclusion of (his/her/its) interest in the Unit Area, and expressly ratifies, approves, and adopts the Amended Unit Agreement for the Development and Operation of the West Loco Hills Grayburg #4 Sand Unit Area, and agrees that the terms of any lease given by the undersigned, or under which the undersigned claims an interest, is extended and modified to the extent necessary to make the same conform to the terms of the Amended Unit Agreement.

The unit area covers the:

Township 17 South, Range 29 East: SW/4SW/4 Section 35; S/2SW/4 Section 36

Township 18 South, Range 29 East:

S/2SE/4 & W/2 Section 1; all Sections 2, 3, 10, 11 & 12; E/2SE/4 Section 4; E/2 Section 9; NW/4, W/2NE/4, NE/4NE/4 Section 15; NE/4 Section 13

Township 18 South, Range 30 East:

W/2, W/2SE/4, SE/4SE/4 Section 7; NW/4, W/2NE/4, NE/4SW/4, N/2SE/4 Section 18

This instrument shall be binding upon the undersigned and (his/her/its) successors and assigns.

Executed this <u>3</u> day of <u>Pecein Silv</u>, 2008.

I & L Development Co.

Bv: Its:

Sam Lett Testamentary Trust

Trustee

Thomas W. Lett

STATE OF TEXAS	§	
COUNTY OF DOLLAS	§	_
This instrument was acknowledge	ed before me on this He day	of DECEMBEL, 2008 by
DEVELOPMENT CO a Tava	a provide an hohalf of goid	

DEVELOPMENT CO., a Texas corporation, on behalf of said corporation.

IN WITNESS WHEREOF, I have hereunto set my hand and official seal on the day and year first above written.

Notary Public in and for the State of Texas

STACY M. BUYS My Cor Public, State of Texa Commission Expires 05-10-10

STATE OF TEXAS

COUNTY OF DALLAS

This instrument was acknowledged before me on this $\frac{24}{14000}$ day of $\frac{2008}{14000}$, 2008 by THOMAS W. LEFT, Trustee of the Sam Lett Testamentary Trust.

δ

IN WITNESS WHEREOF, I have hereunto set my hand and official seal on the day and year first above written.

Notary Public in and for the State of Texas

My Commission Expires STACY M. BUYS Notary Public, State of Texas My Commission Expires 05-10-10

STATE OF TEXAS §
COUNTY OF DALLAS §

This instrument was acknowledged before me on this <u>and</u> day of <u>December</u>, 2008 by Thomas W. Lett.

IN WITNESS WHEREOF, I have hereunto set my hand and official seal on the day and year first above written.

Notary Public in and for the State of Texas

2

STACY M. BUYS Notary Public, State of Texas My Commission Expires 05-10-10

The undersigned owner of a royalty interest, or other interest in production, in the unitized area for the West Loco Hills Grayburg #4 Sand Unit Area, Eddy County, New Mexico, consents to the inclusion of (his/her/its) interest in the Unit Area, and expressly ratifies, approves, and adopts the Amended Unit Agreement for the Development and Operation of the West Loco Hills Grayburg #4 Sand Unit Area, and agrees that the terms of any lease given by the undersigned, or under which the undersigned claims an interest, is extended and modified to the extent necessary to make the same conform to the terms of the Amended Unit Agreement.

The unit area covers the:

SW/4SW/4 Section 35; S/2SW/4 Section 36, Township 17 South, Range 29 East;

S/2SE/4 & W/2 Section 1; all Sections 2, 3, 10, 11 & 12; E/2SE/4 Section 4; E/2 Section 9; NW/4, W/2NE/4, NE/4NE/4 Section 15; NE/4 Section 13, Township 18 South, Range 29 East;

W/2, W/2SE/4, SE/4SE/4 Section 7; NW/4, W/2NE/4, NE/4SW/4, N/2SE/4 Section 18, Township 18 South, Range 30 East

This instrument shall be binding upon the undersigned and (his/her/its) successors and assigns.

Executed this 25 t day of Movember, 200 8.

Name:

By:

Title:

ACKC. LOGER

STATE OF New Mexico)) ss. COUNTY OF Ris and ba The foregoing instrument was acknowledged before me this $2l^{\frac{1}{2}}$ day of Wender, 200 B by Jack C. Rogers, M OFFICIAL SEAL precotarcie. Dorea Garcia OTARY PUBLIC Commission

The undersigned owner of a royalty interest, or other interest in production, in the unitized area for the West Loco Hills Grayburg #4 Sand Unit Area, Eddy County, New Mexico, consents to the inclusion of (his/her/its) interest in the Unit Area, and expressly ratifies, approves, and adopts the Amended Unit Agreement for the Development and Operation of the West Loco Hills Grayburg #4 Sand Unit Area, and agrees that the terms of any lease given by the undersigned, or under which the undersigned claims an interest, is extended and modified to the extent necessary to make the same conform to the terms of the Amended Unit Agreement.

The unit area covers the:

SW/4SW/4 Section 35; S/2SW/4 Section 36, Township 17 South, Range 29 East;

S/2SE/4 & W/2 Section 1; all Sections 2, 3, 10, 11 & 12; E/2SE/4 Section 4; E/2 Section 9; NW/4, W/2NE/4, NE/4NE/4 Section 15; NE/4 Section 13, Township 18 South, Range 29 East:

W/2, W/2SE/4, SE/4SE/4 Section 7; NW/4, W/2NE/4, NE/4SW/4, N/2SE/4 Section 18, Township 18 South, Range 30 East

This instrument shall be binding upon the undersigned and (his/her/its) successors and assigns.

Executed this day of , 200.

Name:

By:

Kathum a. Stephens Kathum a. Stephen

Title:


STATE OF <u>Accordine</u>)) ss. COUNTY OF <u>Kariton</u>)

∩ The	foregoing	instrumenț	was	acknowledged	before	me	this	352	day	of
Decemb	<u>ket</u> , 200_	<u>8</u> by <u>Ka</u>	<u>the</u>	in a Ste	plana	ر 				

Dian R'Alure

My commission expires:

3-17-2012



ACKOWLEDGEMENT FOR CORPORATION

STATE OF)
) ss.
COUNTY OF)

The foregoing instrument was acknowledged before me this ____ day of _____, 200___ by _____, of _____, a _____ corporation, on behalf of the corporation.

Notary Public

The undersigned owner of a royalty interest, or other interest in production, in the unitized area for the West Loco Hills Grayburg #4 Sand Unit Area, Eddy County, New Mexico, consents to the inclusion of (his/her/its) interest in the Unit Area, and expressly ratifies, approves, and adopts the Amended Unit Agreement for the Development and Operation of the West Loco Hills Grayburg #4 Sand Unit Area, and agrees that the terms of any lease given by the undersigned, or under which the undersigned claims an interest, is extended and modified to the extent necessary to make the same conform to the terms of the Amended Unit Agreement.

The unit area covers the:

SW/4SW/4 Section 35; S/2SW/4 Section 36, Township 17 South, Range 29 East;

S/2SE/4 & W/2 Section 1; all Sections 2, 3, 10, 11 & 12; E/2SE/4 Section 4; E/2 Section 9; NW/4, W/2NE/4, NE/4NE/4 Section 15; NE/4 Section 13, Township 18 South, Range 29 East;

W/2, W/2SE/4, SE/4SE/4 Section 7; NW/4, W/2NE/4, NE/4SW/4, N/2SE/4 Section 18, Township 18 South, Range 30 East

This instrument shall be binding upon the undersigned and (his/her/its) successors and assigns.

Executed this <u>2</u> day of <u>Dec</u>., 200<u>8</u>.

Name:

Katherine & Menig

By:

Title:

ACKOWLEDGEMENT FOR INDIVIDUAL

STATE OF 1542) COUNTY OF Appandors) ss.

_Qec	The foregoing instr Mylen, 2008 by	ument was v <u>Katheru</u>	acknowledged	before	me	this	2nd a	lay 	of
7-				, Abid					
	Still a	HEIDI KELLER	0050	WAIL	LN		/\		

My commission expires:

10/16/2011

ACKOWLEDGEMENT FOR CORPORATION

The foregoing instrument was acknowledged before me this ____ day of _____, 200___ by _____, ____ of _____ of _____, a _____ corporation, on behalf of the corporation.

Notary Public

The undersigned owner of a royalty interest, or other interest in production, in the unitized area for the West Loco Hills Grayburg #4 Sand Unit Area, Eddy County, New Mexico, consents to the inclusion of (his/her/its) interest in the Unit Area, and expressly ratifies, approves, and adopts the Amended Unit Agreement for the Development and Operation of the West Loco Hills Grayburg #4 Sand Unit Area, and agrees that the terms of any lease given by the undersigned, or under which the undersigned claims an interest, is extended and modified to the extent necessary to make the same conform to the terms of the Amended Unit Agreement.

The unit area covers the:

SW/4SW/4 Section 35; S/2SW/4 Section 36, Township 17 South, Range 29 East;

S/2SE/4 & W/2 Section 1; all Sections 2, 3, 10, 11 & 12; E/2SE/4 Section 4; E/2 Section 9; NW/4, W/2NE/4, NE/4NE/4 Section 15; NE/4 Section 13, Township 18 South, Range 29 East;

W/2, W/2SE/4, SE/4SE/4 Section 7; NW/4, W/2NE/4, NE/4SW/4, N/2SE/4 Section 18, Township 18 South, Range 30 East

This instrument shall be binding upon the undersigned and (his/her/its) successors and assigns.

Executed this 13 day of DECEMBER, 2008.


Name:

By:

Title:

STATE OF <u>Jeran</u>) () ss. (COUNTY OF <u>Kleberg</u>)

The		instrument	was	ackn	owledged	before	me	this	12	day	of
December	r, 200	<u>{</u> by	Mary	Ē.	Swaff	ord					



nornelfean Whithington

My commission expires:

7-11-2011

1

ACKOWLEDGEMENT FOR CORPORATION

 STATE OF _____)

) ss.

 COUNTY OF _____)

	The	foregoing	instru	nent	was	acknowledged	before	me	this		day	of
		, 20	00	by			,	<u> </u>				of
, a					corporatio	n, on bel	half o	f the c	orporati	on.		

Notary Public

The undersigned owner of a royalty interest, or other interest in production, in the unitized area for the West Loco Hills Grayburg #4 Sand Unit Area, Eddy County, New Mexico, consents to the inclusion of (his/her/its) interest in the Unit Area, and expressly ratifies, approves, and adopts the Amended Unit Agreement for the Development and Operation of the West Loco Hills Grayburg #4 Sand Unit Area, and agrees that the terms of any lease given by the undersigned, or under which the undersigned claims an interest, is extended and modified to the extent necessary to make the same conform to the terms of the Amended Unit Agreement.

The unit area covers the:

SW/4SW/4 Section 35; S/2SW/4 Section 36, Township 17 South, Range 29 East;

S/2SE/4 & W/2 Section 1; all Sections 2, 3, 10, 11 & 12; E/2SE/4 Section 4; E/2 Section 9; NW/4, W/2NE/4, NE/4NE/4 Section 15; NE/4 Section 13, Township 18 South, Range 29 East:

W/2, W/2SE/4, SE/4SE/4 Section 7; NW/4, W/2NE/4, NE/4SW/4, N/2SE/4 Section 18, Township 18 South, Range 30 East

This instrument shall be binding upon the undersigned and (his/her/its) successors and assigns.

Executed this <u>11 TH</u> day of **SECENBER**, 2008.

STAG-NER, L Name MANAGING MEMBERS Title:

ACKOWLEDGEMENT FOR INDIVIDUAL

STATE OF NEW MEXICO

COUNTY OF ______) ss.

The foregoing instrument was acknowledged before me this 11th day of December, 2008 by LOUISE S. WILSON AND MARY V. WALKER.

Emida Melter

Notary Public

My commission expires:

3-10-10

ACKOWLEDGEMENT FOR CORPORATION

STATE OF)
) ss.
COUNTY OF)

The	foregoing	instrument	was	acknowledged	before	me	this		day	of
	, 20	00 by			,,					of
		_, a		corporatio	n, on bel	half o	f the c	orporatio	on.	

The undersigned owner of a royalty interest, or other interest in production, in the unitized area for the West Loco Hills Grayburg #4 Sand Unit Area, Eddy County, New Mexico, consents to the inclusion of (his/her/its) interest in the Unit Area, and expressly ratifies, approves, and adopts the Amended Unit Agreement for the Development and Operation of the West Loco Hills Grayburg #4 Sand Unit Area, and agrees that the terms of any lease given by the undersigned, or under which the undersigned claims an interest, is extended and modified to the extent necessary to make the same conform to the terms of the Amended Unit Agreement.

The unit area covers the:

SW/4SW/4 Section 35: S/2SW/4 Section 36. Township 17 South, Range 29 East;

S/2SE/4 & W/2 Section 1; all Sections 2, 3, 10, 11 & 12; E/2SE/4 Section 4; E/2 Section 9; NW/4, W/2NE/4, NE/4NE/4 Section 15; NE/4 Section 13, Township 18 South, Range 29 East:

W/2, W/2SE/4, SE/4SE/4 Section 7; NW/4, W/2NE/4, NE/4SW/4, N/2SE/4 Section 18, Township 18 South, Range 30 East

This instrument shall be binding upon the undersigned and (his/her/its) successors and assigns.

Executed this <u>25th</u> day of <u>November</u>, 200<u>8</u>.

Name:

Title:

JoHN W. GATES, LLC Manganet J. Gates Managing Member By:

STATE OF New Mexico)) ss. COUNTY OF Eddy)

The foregoing instrument was acknowledged before me this 25^{th} day of Margaret J Galls.

Cherry A Bartlett

OFFICIAL SEAL CHERYL A. BARTLETT NOTARY PUBLIC-STATE OF NEW MEXICO My commission expires: <u>4-29-2012</u>
My commission expires:

The undersigned owner of a royalty interest, or other interest in production, in the unitized area for the West Loco Hills Grayburg #4 Sand Unit Area, Eddy County, New Mexico, consents to the inclusion of (his/her/its) interest in the Unit Area, and expressly ratifies, approves, and adopts the Amended Unit Agreement for the Development and Operation of the West Loco Hills Grayburg #4 Sand Unit Area, and agrees that the terms of any lease given by the undersigned, or under which the undersigned claims an interest, is extended and modified to the extent necessary to make the same conform to the terms of the Amended Unit Agreement.

The unit area covers the:

SW/4SW/4 Section 35; S/2SW/4 Section 36, Township 17 South, Range 29 East;

S/2SE/4 & W/2 Section 1; all Sections 2, 3, 10, 11 & 12; E/2SE/4 Section 4; E/2 Section 9; NW/4, W/2NE/4, NE/4NE/4 Section 15; NE/4 Section 13, Township 18 South, Range 29 East;

W/2, W/2SE/4, SE/4SE/4 Section 7; NW/4, W/2NE/4, NE/4SW/4, N/2SE/4 Section 18, Township 18 South, Range 30 East

This instrument shall be binding upon the undersigned and (his/her/its) successors and assigns.

Executed this 10th day of December, 2008.

Name:

By:

Title:

STATE OF <u>le Yas</u>)	
COUNTY OF <u>Ector</u>) ss.	
The foregoing instrument was acknowledged December , 2008 by John P. Sarls	before me this <u>10th</u> day of
JANIE STEVENS Notary Public, State of Texas My Commission Exp. 10-25-2009	Janie Stevens

<u>RATIFICATION</u>

The undersigned owner of a royalty interest, or other interest in production, in the unitized area for the West Loco Hills Grayburg #4 Sand Unit Area, Eddy County, New Mexico, consents to the inclusion of (his/her/its) interest in the Unit Area, and expressly ratifies, approves, and adopts the Amended Unit Agreement for the Development and Operation of the West Loco Hills Grayburg #4 Sand Unit Area, and agrees that the terms of any lease given by the undersigned, or under which the undersigned claims an interest, is extended and modified to the extent necessary to make the same conform to the terms of the Amended Unit Agreement.

The unit area covers the:

SW/4SW/4 Section 35; S/2SW/4 Section 36, Township 17 South, Range 29 East;

S/2SE/4 & W/2 Section 1; all Sections 2, 3, 10, 11 & 12; E/2SE/4 Section 4; E/2 Section 9; NW/4, W/2NE/4, NE/4NE/4 Section 15; NE/4 Section 13, Township 18 South, Range 29 East;

W/2, W/2SE/4, SE/4SE/4 Section 7; NW/4, W/2NE/4, NE/4SW/4, N/2SE/4 Section 18, Township 18 South, Range 30 East

This instrument shall be binding upon the undersigned and (his/her/its) successors and assigns.

Executed this 9th day of December ,2008.

Name:

By:

<u>H & S</u> 0il, LLC Herbert R. Spencer

dav of

Managing Member

Title:

STATE OF _____)) ss. COUNTY OF _____)

The foregoing instrument was acknowledged before me this ______, 200 by

My commission expires:

ACKOWLEDGEMENT FOR CORPORATION

STATE OF <u>New Mexico</u>)) ss. COUNTY OF <u>Eddy</u>)

The foregoing instrument was acknowledged before me this <u>9th</u> day of <u>December</u>, 200<u>8</u> by <u>Herbert R. Spencer</u>, <u>Managing Member</u> of <u>H & S 0il, LLC</u>, a <u>New Mexico</u> corporation, on behalf of the corporation.

Ketta La Lue Pinson Jotary Public

My commission expires:

Sept. 26, 2011