

J. SCOTT HALL RECEIVED

Cell:

(505) 670-7362

Email:

shall@montanticong PM 1 29

Reply To: Santa Fe Office

www.montand.com

January 12, 2010

Mark E. Fesmire, Director NM Oil Conservation Division 1220 S. St. Francis Drive Santa Fe, NM 87505

Case 14439

Re:

Application of Cimarex Energy Co. of Colorado

Administrative Approval of Unorthodox Well Location

Poseidon "3" Fed. Well No. 3.

250' FSL & 1330' FWL Sec. 3, T17S R30E NMPM Eddy County, New Mexico

Dear Mr. Fesmire:

This firm represents COG Operating LLC, ("COG"). COG is an offset operator whose interests will be adversely affected by the proposed unorthodox location for the referenced well and therefore objects. Pursuant to the provisions of 19.15.13 E, COG respectfully requests that the application be dismissed or set for examiner hearing.

Very truly yours,

1. I win dall

J. Scott Hall

JSH:kw

cc: James Bruce, Esq. 00152465

REPLY TO:

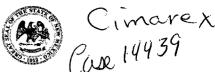
325 Paseo de Peralta Santa Fe. New Mexico 87501 Telephone (505) 982-3873 • Fax (505) 982-4289

Post Office Box 2307 Santa Fe. New Mexico 87504-2307 6301 Indian School Road NE, Suite 400 Albuquerque, New Mexico 87110 Telephone (505) 884-4200 • Fax (505) 888-8929

Post Office Box 36210 Albuquerque, New Mexico 87176-6210 ABOVE THIS LINE FOR DIVISION USE ONLY

NEW MEXICO OIL CONSERVATION DIVISION

- Engineering Bureau -



1220 South St. Francis Drive, Santa Fe, NM 87505 ADMINISTRATIVE APPLICATION CHECKLIST THIS CHECKLIST IS MANDATORY FOR ALL ADMINISTRATIVE APPLICATIONS FOR EXCEPTIONS TO DIVISION RULES AND REGULATIONS WHICH REQUIRE PROCESSING AT THE DIVISION LEVEL IN SANTA FE 30-05-36823 Application Acronyms: [NSL-Non-Standard Location] [NSP-Non-Standard Proration Unit] [SD-Simultaneous Dedication] [DHC-Downhole Commingling] [CTB-Lease Commingling] [PLC-Pool/Lease Commingling] [OLS - Off-Lease Storage] [OLM-Off-Lease Measurement] [PC-Pool Comminaling] [WFX-Waterflood Expansion] [PMX-Pressure Maintenance Expansion] [SWD-Salt Water Disposal] [IPI-Injection Pressure Increase] [EOR-Qualified Enhanced Oil Recovery Certification] [PPR-Positive Production Response] TYPE OF APPLICATION - Check Those Which Apply for [A] [1] Location - Spacing Unit - Simultaneous Dedication NSL NSP SD Check One Only for [B] or [C] Commingling - Storage - Measurement DHC CTB PLC PC Injection - Disposal - Pressure Increase - Enhanced Oil Recovery [C] ☐ WFX ☐ PMX ☐ SWD ☐ IPI ☐ EOR ☐ PPR [D] Other: Specify [2] NOTIFICATION REQUIRED TO: - Check Those Which Apply, or Does Not Apply Working, Royalty or Overriding Royalty Interest Owners Offset Operators, Leaseholders or Surface Owner [B] Application is One Which Requires Published Legal Notice [C] Notification and/or Concurrent Approval by BLM or SLO [D] U.S. Bureau of Land Management - Commissioner of Public Lands, State Land Office For all of the above, Proof of Notification or Publication is Attached, and/or, [E] [F]Waivers are Attached SUBMIT ACCURATE AND COMPLETE INFORMATION REQUIRED TO PROCESS THE TYPE [3] OF APPLICATION INDICATED ABOVE. **CERTIFICATION:** I hereby certify that the information submitted with this application for administrative approval is accurate and complete to the best of my knowledge. I also understand that no action will be taken on this application until the required information and notifications are submitted to the Division. Note:...Statement must be completed by an iɪˌˈdi̪vidual with managerial and/or supervisory capacity.

James Bruce P.O. Box 1056 Santa Fe, New Mexico 87504

jamesbruc@aol.com

e-mail Address

JAMES BRUCE ATTORNEY AT LAW

POST OFFICE BOX 1056 SANTA FE, NEW MEXICO 87504

369 MONTEZUMA, NO. 213 SANTA FE, NEW MEXICO 87501

(505) 982-2043 (Phone) (505) 660-6612 (Cell) (505) 982-2151 (Fax)

jamesbruc@aol.com

January 8, 2010

Mark E. Fesmire, P.E. Oil Conservation Division 1220 South St. Francis Drive Santa Fe, New Mexico 87505

Dear Mr. Fesmire:

Pursuant to Division Rule NMAC 19.15.15.13, Cimarex Energy Co. of Colorado applies for approval of an unorthodox oil well location for the following horizontal well:

Well name: Poseidon "3" Fed. Well No. 3
Location: 250 feet FSL & 1330 feet FWL

Well unit (project area): SE¹/₄SW¹/₄ of Section 3, Township 17 South, Range 30

East, N.M.P.M., Eddy County, New Mexico

30-015-36823

The well is in the Loco Hills Glorieta-Yeso Pool, which is an oil pool. Under Oil Conservation Division regulations, wells in the pool are spaced on 40 acres, with wells to be no closer than 330 feet to a quarter-quarter section line. A Form C-102 is attached as **Exhibit A**.

The unorthodox location is based on engineering and topographic reasons. Operators have found that one Glorieta-Yeso well will not adequately drain a well unit, so they often drill 2 or more wells in a well unit, locating the wells at the corners of the quarter-quarter sections. This minimizes any potential interference between wells, and places wells at proper locations for potential waterflood operations. Applicant desired to place the proposed well at an orthodox location in the southwest portion of the well unit, but the Bureau of Land Management required the location be moved to avoid sand dunes.

The well unit SW¼ of Section 3 is covered by Federal Lease LC 060524, **Exhibit B**, so the interest owners in the SW¼SW¼ of Section 3 were not notified of this application. The offset operator in the Glorieta-Yeso formation in the N½NW¼ of Section 10 is COG Operating LLC, **Exhibit C**, which has been sent notice of this application. **Exhibit D**.

Please call me if you have any questions concerning this application.

Very truly yours,

James Bruce

Attorney for Cimarex Energy Co. of Colorado

DISTRICT I 1825 N. French Dr., Hobbs, NM 88240 DISTRICT II

State of New Mexico Energy, Minerals and Natural Resources Department

Form C-102 Revised October 12, 2005

Submit to Appropriate District Office

Stato Lease - 4 Copies Fee Lease - S Copies

1801 V. Grand Avenue, Artesia, NK 88810 DISTRICT III

1000 Rio Brazos Rd., Axtec, NM 67410

DISTRICT IV 1220 S. St. Francis Dr., Santa Fe, NM 87505

OIL CONSERVATION DIVISION 1220 South St. Francis Dr.

Santa Fe, New Mexico 87505

WELL LOCATION AND ACREAGE DEDICATION PLAT

☐ AMENDED REPORT

API Number	Pool Code 96718	Pool Namo Loco Hills; Glorieta	-Yeso
Property Code	Property Name POSEIDON "3" FE		Well Number
OGRID No. 162683	Operator Name CIMAREX ENERGY CO. C		Hoveton 3709'

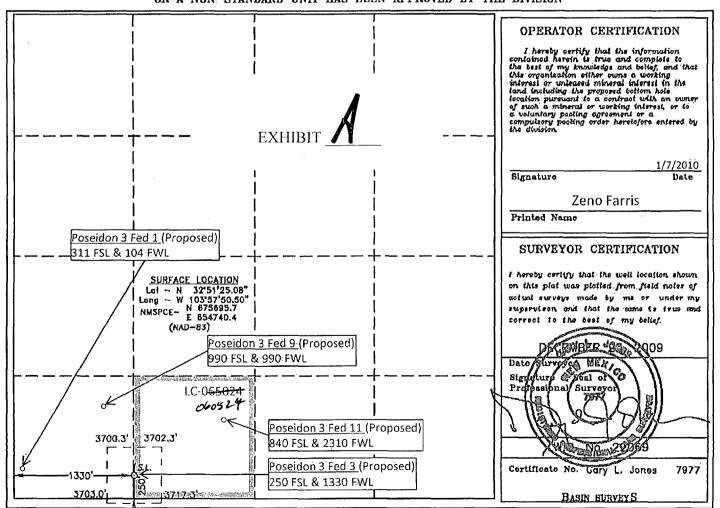
Surface Location

UL or lot No.	Section	Township	Range	Lot Idn	Peet from the	North/South line	Peet from the	East/West line	County
N	3	17 S	30 E		250	SOUTH	1330	WEST	EDDY

Bottom Hole Location If Different From Surface

UL or lot No.	Section	Township	Renge	Lot Idn	Feet from the	North/South line	Feet from the	East/West line	County
Dedicated Acres	Joint o	r Infill Co	naolidation (Code Or	der No.				
40									

NO ALLOWABLE WILL BE ASSIGNED TO THIS COMPLETION UNTIL ALL INTERESTS HAVE BEEN CONSOLIDATED OR A NON-STANDARD UNIT HAS BEEN APPROVED BY THE DIVISION



DEPARTMENT OF THE INTERIOR **BUREAU OF LAND MANAGEMENT CASE RECORDATION** (MASS) Serial Register Page

RunDate/Time: 01/07/10 03:31 PM

Case Type 310771: O&G EXCHANGE LEASE - PD

Commodity 459: OIL & GAS Case Disposition: AUTHORIZED

01 02-25-1920;041STAT0437;30USC226

Total Acres

240.000

Serial Number NMLC-- 0 060524

Name & Address

Serial Number: NMLC-- 0 060524

		Int F	tel % Interest
PO BOX 2236	MIDLAND TX 79702	OPERATING RIGHTS	0.000000000
PO BOX 7500	BARTLESVILLE OK 74005	LESSEE	100.000000000
815 W 10TH ST	FORT WORTH TX 76102	OPERATING RIGHTS	0.000000000
214 WEST TEXAS #900	MIDLAND TX 79701	OPERATING RIGHTS	0.000000000
#6 DESTA DR #2100	MIDLAND TX 79705	OPERATING RIGHTS	0.000000000
BOX 3531	MIDLAND TX 79702	OPERATING RIGHTS	0.000000000
PO BOX 352	MIDLAND TX 797020352	OPERATING RIGHTS	0.000000000
	PO BOX 7500 815 W 10TH ST 214 WEST TEXAS #900 #6 DESTA DR #2100 BOX 3531	PO BOX 7500 BARTLESVILLE OK 74005 815 W 10TH ST FORT WORTH TX 76102 214 WEST TEXAS #900 MIDLAND TX 79701 #6 DESTA DR #2100 MIDLAND TX 79705 BOX 3531 MIDLAND TX 79702	PO BOX 2236 MIDLAND TX 79702 OPERATING RIGHTS PO BOX 7500 BARTLESVILLE OK 74005 LESSEE 815 W 10TH ST FORT WORTH TX 76102 OPERATING RIGHTS 214 WEST TEXAS #900 MIDLAND TX 79701 OPERATING RIGHTS #6 DESTA DR #2100 MIDLAND TX 79705 OPERATING RIGHTS BOX 3531 MIDLAND TX 79702 OPERATING RIGHTS

Serial Number: NMLC-- 0 060524

Mer Twp Rng Sec	Rng Sec STyp SNr Suff Subdivision District/Resource Area		County	Mgmt Agency	
23 0170S 0300E 003	ALIC	SW;	CARLSBAD FO	EDDY	BUREAU OF LAND MGMT
23 0170S 0300E 009	ALIC	W2NW;	CARLSBAD FO	EDDY	BUREAU OF LAND MGMT

Relinquished/Withdrawn Lands

01/27/1994

02/10/1994

974

974

AUTOMATED RECORD VERIF

AUTOMATED RECORD VERIF

Serial Number: NMLC-- 0 060524 BUREAU OF LAND 23 0170S 0300E 703 FF SE SEGR; CARLSBAD FO EDDY CARLSBAD FO EDDY **BUREAU OF LAND** 23 0170S 0300E 710 FF SE SEGR;

Serial Number: NMLC-- 0 060524

			Serra	I Number. Nime 0 000.
Act Date	Code	Action	Action Remarks	Pending Office
09/21/1942	124	APLN RECD		
10/01/1942	237	LEASE ISSUED		
10/01/1942	496	FUND CODE	05;145003	
10/01/1942	533	RLTY STEP 12.5-32%		2
10/01/1942	868	EFFECTIVE DATE		\boldsymbol{D}
10/07/1952	650	HELD BY PROD - ACTUAL		EXHIBIT _
10/07/1952	658	MEMO OF 1ST PROD-ACTUAL		
11/19/1956	102	NOTICE SENT-PROD STATUS		
03/05/1959	700	LEASE SEGREGATED	INTO NMNM074937;	
03/06/1959	232	LEASE COMMITTED TO UNIT	SQUARE LAKE DEEP	
01/26/1984	817	MERGER RECOGNIZED	GEN AMER/PHILLIPS C	IL
08/05/1985	932	TRF OPER RGTS FILED		
09/16/1985	817	MERGER RECOGNIZED	PHILLIPS OIL/PETRO	
07/03/1986	932	TRF OPER RGTS FILED		
09/23/1986	933	TRF OPER RGTS APPROVED	EFF 08/01/86;	
09/23/1986	933	TRF OPER RGTS APPROVED	EFF 09/01/85;	
05/01/1987	963	CASE MICROFILMED	CNUM 101,483	DS
04/01/1988	909	BOND ACCEPTED	EFF 04/01/88;ES0128	
08/31/1988	974	AUTOMATED RECORD VERIF	AT/	JR
08/27/1990	932	TRF OPER RGTS FILED	PHILLIPS/SW RLTYS	
09/27/1990	933	TRF OPER RGTS APPROVED	EFF 09/01/90;	
09/27/1990	974	AUTOMATED RECORD VERIF	GLC/	MT
11/07/1991	909	BOND ACCEPTED	EFF 10/28/91;NM1936	
01/01/1993	621	RLTY RED-STRIPPER WELL	1.3%;/1/	
04/05/1993	625	RLTY REDUCTION APPV	/1/	
05/19/1993	974	AUTOMATED RECORD VERIF		JS

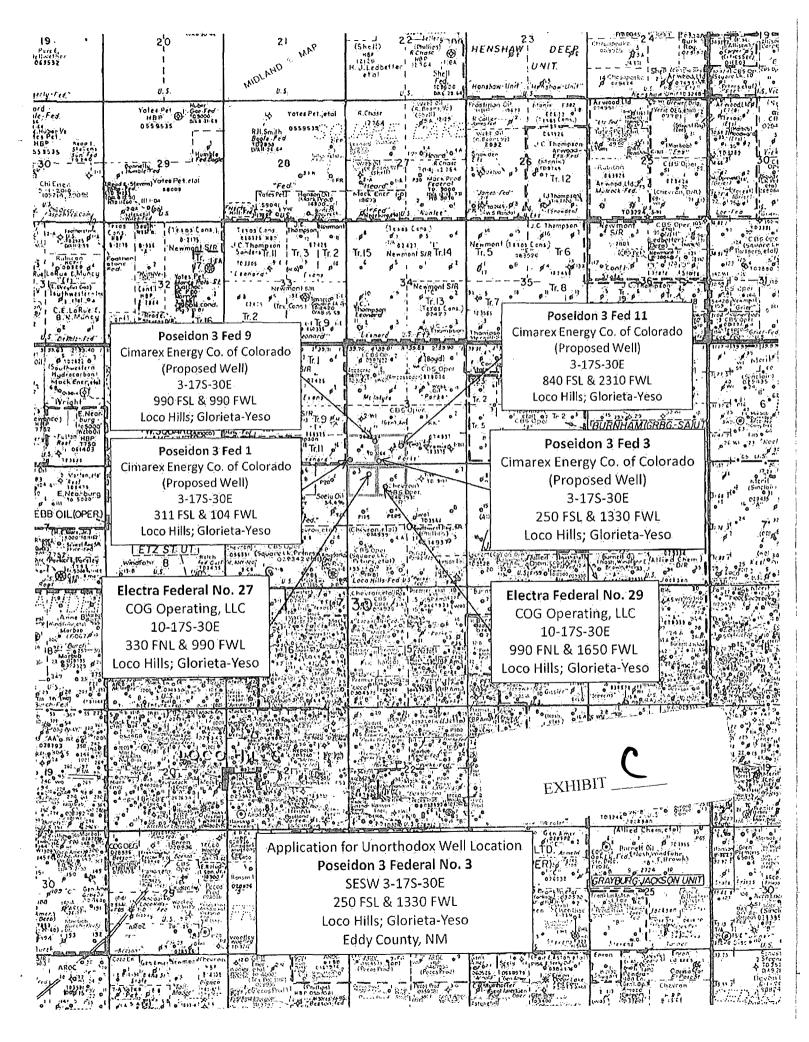
NO WARRANTY IS MADE BY BLM FOR USE OF THE DATA FOR **PURPOSES NOT INTENDED BY BLM** VHG

KRP

Page 1 of 2

DEPARTMENT OF THE INTERIOR BUREAU OF LAND MANAGEMENT CASE RECORDATION (MASS) Serial Register Page

RunDate/Time:	01/0	07/10 03:31 PM	(IVIASS) Serial	Register Page			Page 2 of 2
10/23/1995	932	TRF OPER RGTS FILE	ED	ANADARKO/XERIC O&G			
12/13/1995	933	TRF OPER RGTS APP	ROVED	EFF 11/01/95;			
12/13/1995	974	AUTOMATED RECORD V	VERIF	ANN			
09/23/1996	899	TRF OF ORR FILED					
08/21/1997	932	TRF OPER RGTS FILE	ED	XERIC/SQUARE LAKE			
09/10/1997	932	TRF OPER RGTS FILE	ED	EFF 09/01/97;			
09/10/1997	974	AUTOMATED RECORD V	VERIF	ANN			
09/14/1998	084	RENTAL RECEIVED BY	Y MMS	\$240.00;21/000000063			
12/10/1998	909	BOND ACCEPTED		EFF 09/28/98; NM2683			
12/15/1998	932	TRF OPER RGTS FILE	ED	SW ROY/SHIFFLETT			
01/08/1999	933	TRF OPER RGTS APP	ROVED	EFF 01/01/99;			
01/08/1999	974	AUTOMATED RECORD V	VERIF	ANN			
08/23/1999	084	RENTAL RECEIVED BY		\$240.00;21/000000076			
09/28/2000	084	RENTAL RECEIVED BY	Y MMS	\$240.00;21/93			
02/08/2001	932	TRF OPER RGTS FILE	ED	RIP OIL/SEELY OIL			
03/16/2001	933	TRF OPER RGTS APPI	ROVED	EFF 03/01/01;			
03/16/2001	974	AUTOMATED RECORD '	VERIF	JLV			
09/04/2001	084	RENTAL RECEIVED BY	Y MMS	\$240.00;21/107			
11/18/2002	932	TRF OPER RGTS FILE	ED	SQUARE LAKE/CBS			
01/16/2003	817	MERGER RECOGNIZED		CONOCO/CONOCOPHILLIPS			
03/24/2003	932	TRF OPER RGTS FILE	ED	WELLER ENE/CBS PTNRS			
05/30/2003	933	TRF OPER RGTS APPI	ROVED	EFF 12/01/02;			
05/30/2003	974	AUTOMATED RECORD	VERIF	MV			
06/06/2003	933	TRF OPER RGTS APP	ROVED	EFF 04/01/03;			
06/06/2003	974	AUTOMATED RECORD	VERIF	LR			
05/01/2004	621	RLTY RED-STRIPPER		1.3%;/2/			
12/01/2004	625	RLTY REDUCTION AP	PV	/2/			
12/10/2004	974	AUTOMATED RECORD	VERIF	BCO			
07/01/2005	621	RLTY RED-STRIPPER	WELL	1.3%;/3/			
09/22/2006	625	RLTY REDUCTION API	PV	/3/			
11/15/2006	974	AUTOMATED RECORD	VERIF	ANN			
10/01/2009	932	TRF OPER RGTS FILE	ED	CONOCOPHI/MAGNUM HU;1		FLUIDS TEAM	
12/04/2009	932	TRF OPER RGTS FILE	ED	CONOCOPHI/MAGNUM HU;1		FLUIDS TEAM	
Line Nr	Remar	ks		Serial Number:	NMLC	0 060524	
0002	05/30/	2003 - BONDED LESSE	EE				
0004	PHILLI	PS PETROLEUM CO ESC	0048/NW				
0005	BONDED	O OPERATORS - PER AI	FMSS				
0006	06/06/	'2003 - GP II ENERGY	Y INC - NM1913 - S/W;				
0007		SEELY OIL CO	o - NM1816 - S/W;				
0008	BONDED	LESSEE - PER ABSS					
0009	06/06/	2003 - CONOCOPHILL	IPS CO - ES0085 - N/W	;			



JAMES BRUCE ATTORNEY AT LAW

POST OFFICE BOX 1056 SANTA FE, NEW MEXICO 87504

369 MONTEZUMA, NO. 213 SANTA FE, NEW MEXICO 87501

(505) 982-2043 (Phone) (505) 660-6612 (Cell) (505) 982-2151 (Fax)

jamesbruc@aol.com

January 8, 2010

Certified Mail - Return Receipt Requested

Read & Stevens, Inc. P.O. Box 1518 Roswell, New Mexico 88202

Attention: Robert Watson

Ladies and gentlemen:

Cimarex Energy Co. of Colorado has filed an application with the New Mexico Oil Conservation Division seeking an unorthodox oil well location in the SE¼SW¼ of Section 3, Township 17 South, Range 30 East, N.M.P.M., Eddy County, New Mexico. A copy of the application is enclosed. If you object to the application, you must notify the Division in writing no later than 20 days from the date of this letter (the Division's address is 1220 South St. Francis Drive, Santa Fe, New Mexico 87505). Failure to object will preclude you from contesting this matter at a later date.

Very truly yours,

ames Bruce

Attorney for Cimarex Energy Co. of Colorado

EXHIBIT D

Brooks, David K., EMNRD

From:

Brooks, David K., EMNRD

Sent:

Monday, January 11, 2010 11:46 AM

To:

'jamesbruc@aol.com'

Subject:

Cimarex Energy Co. of Colordo - Poseidon 3 Federal Well #3; NSL Application

Dear Jim

The initial paragraph of your letter application regarding this proposed well refers to "the following horizontal well," and identifies a 40-acre "Well unit (project area)." However, nothing else in the application (including the C-102, which does not identify a bottom-hole location) seems consistent with this being a horizontal well.

If this is indeed intended to be a horizontal well, please provide the location of the "point of penetration" and "terminus." Otherwise, I will process it as an application for approval of a vertical well at the stated surface location.

Sincerely,

David

Brooks, David K., EMNRD

From:

iamesbruc@aol.com

Sent:

Monday, January 11, 2010 11:57 AM

To:

Brooks, David K., EMNRD

Subject:

Re: Cimarex Energy Co. of Colordo - Poseidon 3 Federal Well #3; NSL Application

Attachments:

cimarex-adapp-uol-poseidon.docx

David: I cribbed it from another application. Here is a corrected application, which I will also send to the offset. It is a vertical well.

Jim

----Original Message-----

From: Brooks, David K., EMNRD <david.brooks@state.nm.us>

To: jamesbruc@aol.com

Sent: Mon. Jan 11, 2010 11:46 am

Subject: Cimarex Energy Co. of Colordo - Poseidon 3 Federal Well #3; NSL Application

Dear Jim

The initial paragraph of your letter application regarding this proposed well refers to "the following horizontal well," and identifies a 40-acre "Well unit (project area)." However, nothing else in the application (including the C-102, which does not identify a bottom-hole location) seems consistent with this being a horizontal well.

If this is indeed intended to be a horizontal well, please provide the location of the "point of penetration" and "terminus." Otherwise, I will process it as an application for approval of a vertical well at the stated surface location.

Sincerely,

David

Confidentiality Notice: This e-mail, including all attachments is for the sole use of the intended recipient(s) and may contain confidential and privileged information. Any unauthorized review, use, disclosure or distribution is prohibited unless specifically provided under the New Mexico Inspection of Public Records Act. If you are not the intended recipient, please contact the sender and destroy all copies of this message. -- This email has been scanned by the Sybari - Antigen Email System.

Confidentiality Notice: This e-mail,including all attachments is for the sole use of the intended recipient(s) and may contain confidential and privileged information. Any unauthorized review, use, disclosure or distribution is prohibited unless specifically provided under the New Mexico Inspection of Public Records Act. If you are not the intended recipient, please contact the sender and destroy all copies of this message.

This email has been scanned using Webroot Email Security.

This inbound email has been scanned for malicious software and transmitted safely to you using Webroot Email Security.